Yahara Chain of Lakes Lake Management Quarterly Update December 7, 2022

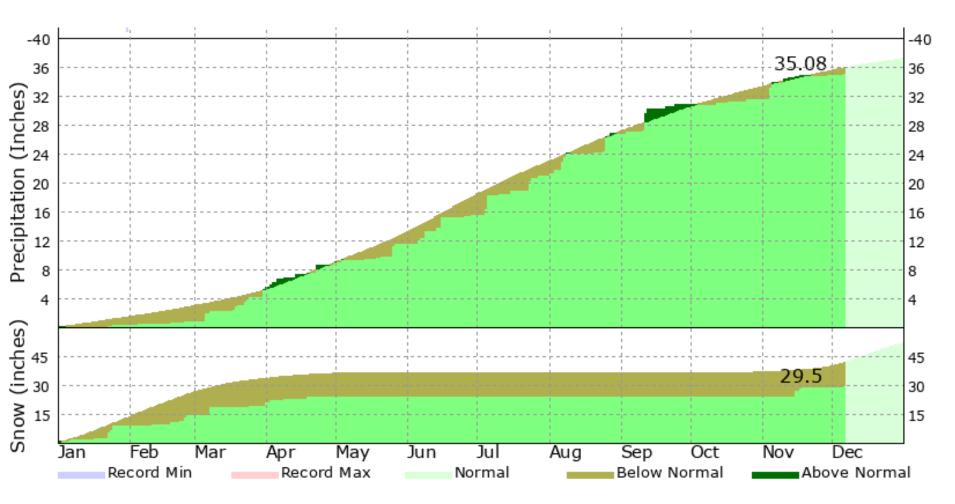
Current Water Levels

Lake	Date	Lake Level	Summer Min	Summer Max	Winter Min
Mendota	12/7/2022	849.16	849.60	850.10	848.20
Monona	12/7/2022	844.62	844.70	845.20	842.20
Waubesa	12/7/2022	844.25	844.50	845.00	842.00
Kegonsa	12/7/2022	842.88	843.00	843.50	841.85

https://lwrd.countyofdane.com/Lake-Levels



Annual Precipitation 2022



Number of Days within Summer Minimum and Maximum Levels Year to Date

March 1 – October 31 (245 days)						
Lake	Average Past 10 Years (2012-2021)	2021	2022			
Mendota	97	201	138			
Monona	79	148	108			
Waubesa	89	152	125			
Kegonsa	112	190	152			
Stoughton Dam	-	241	243			

Slow No Wake Status



Slow-no-wake Restriction Map

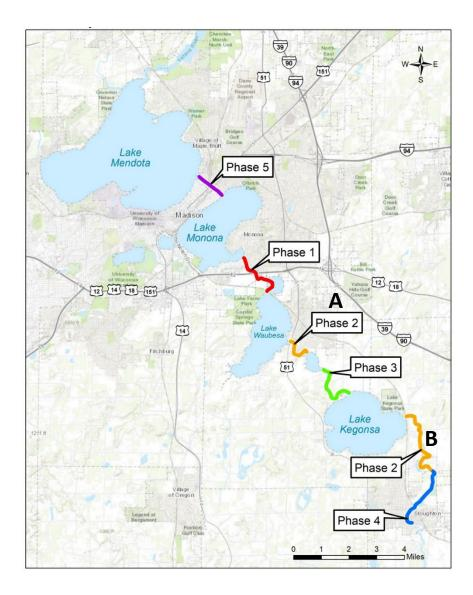
Green Lake = Normal Slow-no-wake Restrictions

Yellow Lake = Emergency Order: slow-no-wake within 500 feet of shore

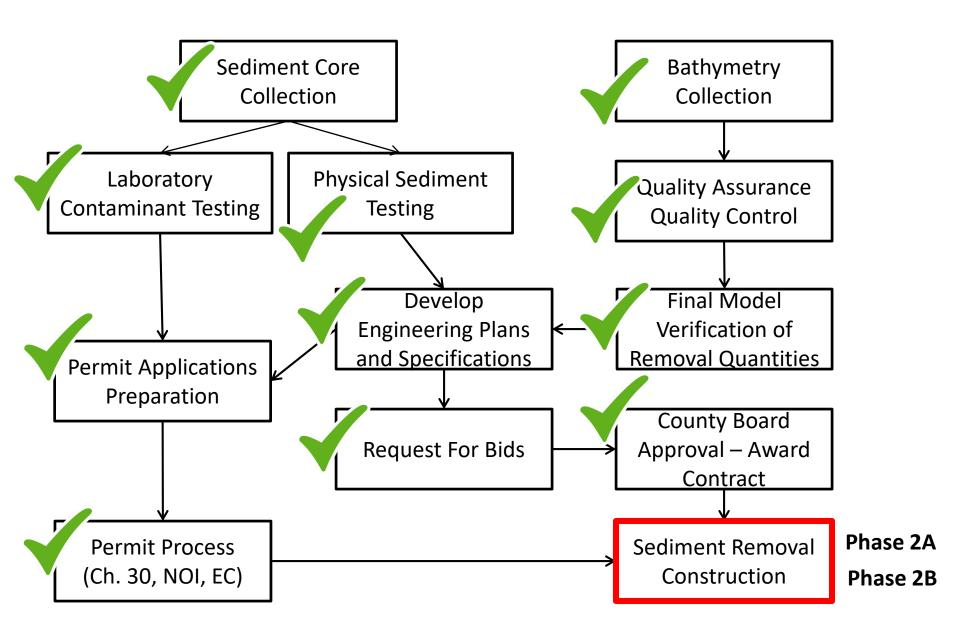
Red Lake = Emergency Order: slow-no-wake entire surface area

https://lwrd.countyofdane.com/slownowake#

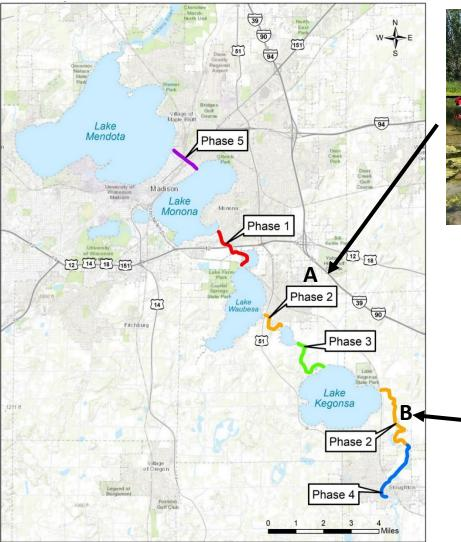
Sediment Removal Update



Phase 2 Status



Sediment Removal Update: 2022 Recap



Dane County Work: Sediment Removal



Hydraulic

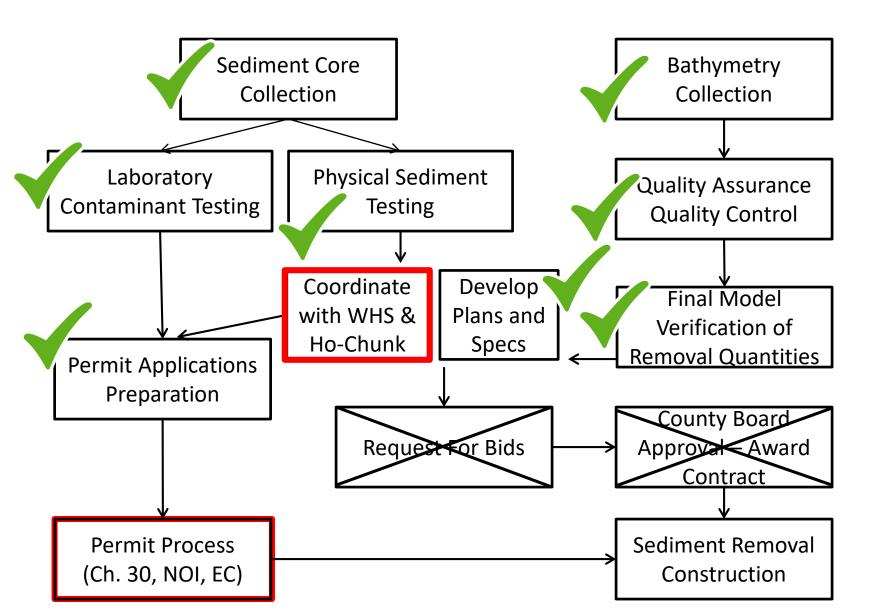


Mechanical

Contractor Work: Sediment Pond Construction



Phase 3 Status



Questions?