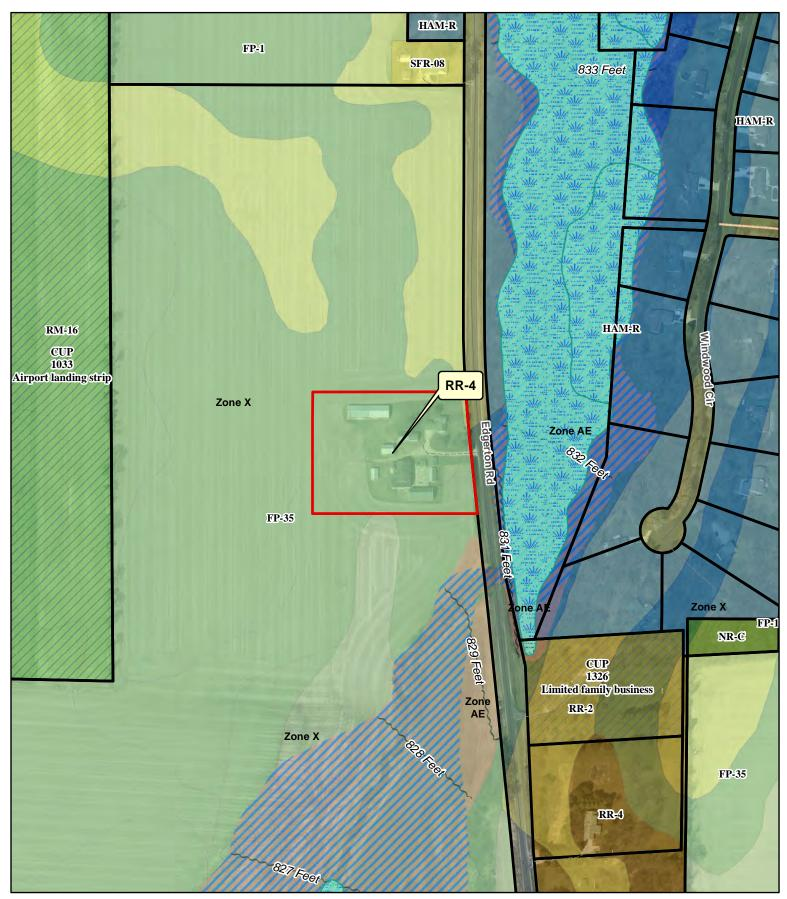
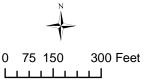
Dane County Rezone Petition					Appl	ication Date	Petition Number		
-						/14/2022			
					Public Hearing Date DCPREZ-2022-11		EZ-2022-118	41	
					06/28/2022				
OWNER INFORMATION					AG	ENT INFORM	IATION		
OWNER NAME CRAZY ACRES INC			PHONE (with Code) (608) 295	E (with Area AGENT NAME 295-6159 AGENT NAME COMBS AND ASSO		OCIATES	PHONE (wit Code) (608) 75		
BILLING ADDRESS (Number & Street) 720 HILLSIDE RD					ADDRESS (Number & Street) 109 W. MIWAUKEE STREET				
(City, State, Zip) EDGERTON, WI 53534					(City, State, Zip) Janesville, WI 53548				
E-MAIL ADDRESS rmcombs@combssurvey.com					E-MAIL ADDRESS rmcombs@combssurvey.com				
ADDRESS/L	OCAT	ION 1	AD	DRESS/L	OCATI	ION 2	ADDR	ESS/LOCATIO	N 3
ADDRESS OR LOCATION OF REZONE			ADDRESS OR LOCATION OF REZONE			ADDRESS C	ADDRESS OR LOCATION OF REZONE		
425 Edgerton Road									
TOWNSHIP ALBION		SECTION 1 27	TOWNSHIP SECTION		ECTION	TOWNSHIP	SECT	ION	
PARCEL NUMBE	ERS INV	OLVED	PARCEL NUMBERS INVOLVED			PARCEL NUMBERS INVOLVED			
0512-272	-9070	-5							
			RE	ASON FO	R REZ(	ONE			
SEPARATING EXISTING RESIDENCE FROM FARMLAND									
FR		TRICT:			TO DISTRICT:				ACRES
FP-35 Farmland Preservation District				RR-4 Rural Residential District			4.0		
C.S.M REQUIRED?	PLA	T REQUIRED?		STRICTION JIRED?	IN	INSPECTOR'S INITIALS		(Owner or Agent)	
🗹 Yes 🗌 No	🗆 Y	es 🗌 No	Yes	🗹 No		RWL1			
Applicant Initials Applicant Initials Applicant Initials			als	-		PRINT NAME	:		
COMMENTS: THE RR-4 HAS A MAXIMUM 10% BUILDING COVERAGE REQUIREMENT. SURVEYOR SHALL PROVIDE INFORMATION REGARDING				6					
THE TOTAL AMOUNT OF BUILDINGS ON THE PROPERTY.				DATE:					

Form Version 04.00.00



## Legend





# Petition 11841 CRAZY ACRES INC



Dane County

Department of Planning and Development Zoning Division Room 116, City-County Building 210 Martin Luther King Jr. Blvd.

210 Martin Luther King Jr. Blvd Madison, Wisconsin 53703 (608) 266-4266

General:	\$395
Farmland Preservation:	\$495
Commercial:	\$545

ZONING AT 608-266-4266 FOR MORE INFORMATION.

## **REZONE APPLICATION**

	APPLICANT	NFORMATION		
Property Owner Name:	CRAZY ACRES INC	Agent Name:	COMBS & ASSOCIATES INC	
Address (Number & Street):	781 HILLSIDE RD.	Address (Number & Street):	109 W. MILWAUKEE ST.	
Address (City, State, Zip):	EDGERTON, WI 53534	Address (City, State, Zip):	JANESVILLE, WI 53548	
Email Address:	RMCOMBS@COMBSSURVEY.COM	Email Address:	RMCOMBS@COMBSSURVEY.COM	
Phone#:	608-295-6159	Phone#:	608-752-0575	

### **PROPERTY INFORMATION**

Township:	5	Parcel Number(s):	002/0512-272-9070-5
Section:	27	Property Address or Location:	425 EDGERTON RD. EDGERTON, WI 53534

### **REZONE DESCRIPTION**

**Reason for the request.** In the space below, please provide a brief but detailed explanation of the rezoning request. Include both current and proposed land uses, number of parcels or lots to be created, and any other relevant information. For more significant development proposals, attach additional pages as needed.

Is this application being submitted to correct a violation? Yes No

CREATE A 4 ACRE PARCEL TO SEPERATE FROM AG LAND.

Existing Zoning District(s)	Proposed Zoning District(s)	Acres
FP-35	RR-4	4.00

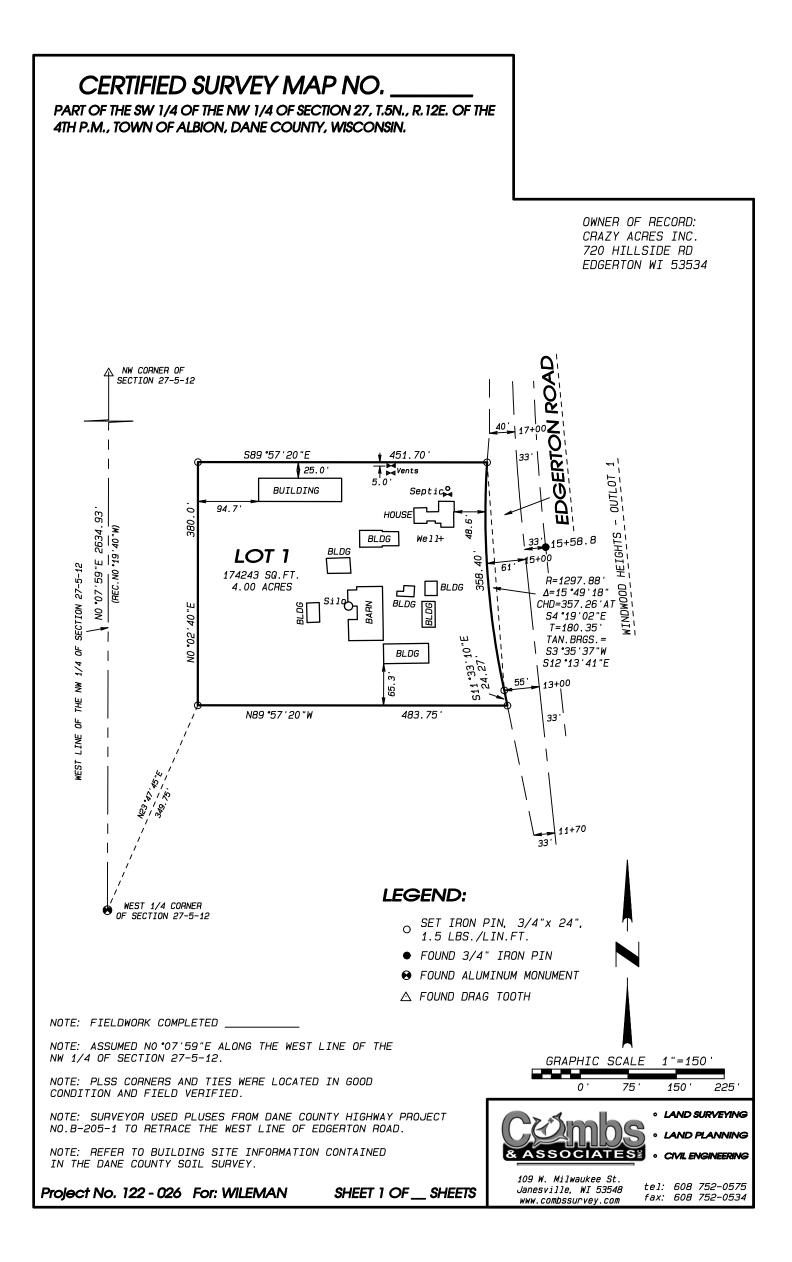
Applications will not be accepted until the applicant has contacted the town and consulted with department staff to determine that all necessary information has been provided. <u>Only complete applications will be accepted</u>. All information from the checklist below must be included. Note that additional application submittal requirements apply for commercial development proposals, or as may be required by the Zoning Administrator.

Scaled drawing of proposed property boundaries	Legal description	Information for	Pre-application	Application fee ( <b>non-</b>
	of zoning	commercial development	consultation with town	<b>refundable</b> ), payable to
	boundaries	(if applicable)	and department staff	the Dane County Treasurer

I certify by my signature that all information provided with this application is true and correct to the best of my knowledge and understand that submittal of false or incorrect information may be grounds for denial. Permission is hereby granted for Department staff to access the property if necessary to collect information as part of the review of this application. Any agent signing below verifies that he/she has the consent of the owner to file the application.

**Owner/Agent Signature** 

Date





Land Surveying
Land Planning
Civil Engineering

DATE: April 13, 2022

TO: Crazy Acres, Inc

RE: Description for Rezone

PART OF THE SW 1/4 OF THE NW 1/4 OF SECTION 27, T.5N., R.12E. OF THE 4TH P.M. TOWN OF ALBION, DANE COUNTY, WISCONSIN.

DESCRIBED AS FOLLOWS: Commencing at an aluminum monument at the West 1/4 Corner of said Section; thence N23°47′45″E 349.75 feet to the place of beginning for the land to be herein described; thence N0°02′40″E 380.0 feet; thence S89°57′20″E 451.70 feet to the curving West Line of Edgerton Road; thence Southerly along a curve to the left, 358.40 feet, having a radius of 1297.88 feet and a chord bearing S4°19′02″E 357.26 feet; thence S11°33′10″E continuing along said West Line, 24.27 feet; thence N89°57′20″W 483.75 feet to the place of beginning. Containing 4.00 Acres.

Project No. 122-036 For: Crazy Acres, Inc