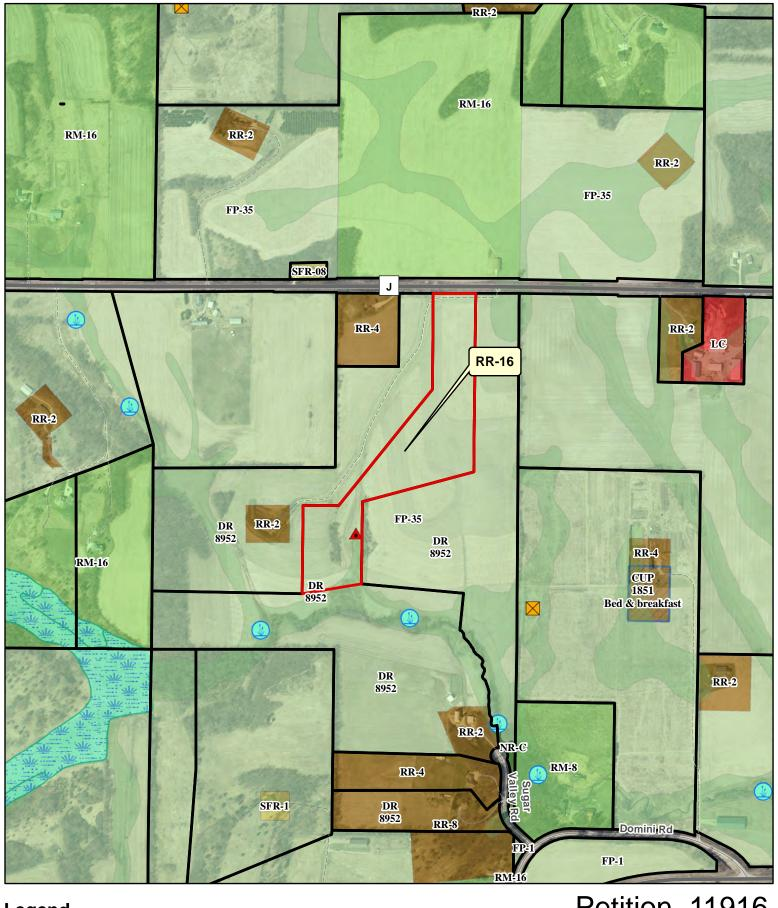
## **Dane County Rezone Petition**

Application Date	Petition Number
11/14/2022	
Public Hearing Date	DCPREZ-2022-11916
01/16/2023	

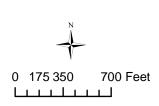
OWNER INFORMATION				AGENT INFORMATION			
OWNER NAME WILLIAM AND SUSA	NAME AM AND SUSAN LAUFENBERG PHONE (with A Code) (608) 575-		IT/	AGENT NAME TALARCZYK LAND SURVEYS LLC		PHONE (with Code) (608) 527	
BILLING ADDRESS (Number & Street) 3320 SUGAR VALLEY RD			ADDRESS (Number & Street) 517 2ND AVENUE				
(City, State, Zip) MT HOREB, WI 53572			(City, State, Zip) New Glarus, WI 53574				
E-MAIL ADDRESS lauf4@tds.net				-MAIL ADDRESS ames@talarczyksu	rveys.com		
ADDRESS/L	OCATION 1	ADI	DRESS/LO	DCATION 2	ADDRESS/L	OCATION	V 3
ADDRESS OR LOCA	TION OF REZONE	ADDRES	DDRESS OR LOCATION OF REZONE		ADDRESS OR LOCATION OF REZ		EZONE
East of 4541 County	Highway J						
TOWNSHIP CROSS PLAINS		TOWNSHIP		SECTION	TOWNSHIP	SECTI	ION
PARCEL NUMBE	PARCEL NUMBERS INVOLVED PAR		EL NUMBER	EL NUMBERS INVOLVED PARCE		CEL NUMBERS INVOLVED	
0707-321	-8050-0						
		RE	ASON FOR	REZONE			
FROM DISTRICT:				TO DISTRICT:			
FP-35 Farmland Preservation District			RR-16 Rural Residential District			_	21.03
C.S.M REQUIRED?	PLAT REQUIRED?	_	STRICTION JIRED?	INSPECTOR'S INITIALS	SIGNATURE:(Owner	or Agent)	
☑ Yes ☐ No	☐ Yes ☑ No	☑ Yes	☐ No	RUH1			
Applicant Initials	Applicant Initials	Applicant Initials			PRINT NAME:		
COMMENTS: PROF SHORELAND-WETI							
					DATE:		

Form Version 04.00.00









Petition 11916 WILLIAM AND SUSAN LAUFENBERG



# Dane County Department of Planning and Development

Zoning Division Room 116, City-County Building 210 Martin Luther King Jr. Blvd. Madison, Wisconsin 53703 (608) 266-4266

Application	Fees
General:	\$395
Farmland Preservation:	\$495
Commercial:	\$545

PERMIT FEES DOUBLE FOR VIOLATIONS

11/8/22

#### REZONE APPLICATION

Address (Number & Street): 3320 Address (City, State, Zip): Mt. F Email Address: lauf4 Phone#: 608-  Township: Cross Plains Section: 32, T7N, R7E  Reason for the request. In the s	am and Susar Sugar Valley loreb, WI 535 @tds.net 575-5607	n Laufenberg v Road		New Glaru	venue us, WI 53574 larczyksurveys.com	
Address (Number & Street): 3320 Address (City, State, Zip): Mt. F Email Address: lauf4 Phone#: 608-  Township: Cross Plains Section: 32, T7N, R7E  Reason for the request. In the s	Sugar Valley loreb, WI 535 @tds.net 575-5607	PROPERTY IN	Address (Number & Street): Address (City, State, Zip): Email Address: Phone#:	517 2nd A New Glaru james@ta	venue us, WI 53574 larczyksurveys.com	
Address (City, State, Zip): Mt. F Email Address: lauf4 Phone#: 608-  Township: Cross Plains Section: 32, T7N, R7E  Reason for the request. In the s	loreb, WI 535 @tds.net 575-5607	PROPERTY IN	Address (City, State, Zip): Email Address: Phone#: IFORMATION	New Glaru james@ta	ıs, WI 53574 Iarczyksurveys.com	
Email Address: lauf4 Phone#: 608- Township: Cross Plains Section: 32, T7N, R7E  Reason for the request. In the s	@tds.net 575-5607	PROPERTY IN	Email Address: Phone#: IFORMATION	james@ta	larczyksurveys.com	
Phone#: 608- Township: Cross Plains Section: 32, T7N, R7E  Reason for the request. In the s	575-5607		Phone#: IFORMATION			
Township: Cross Plains  Section: 32, T7N, R7E  Reason for the request. In the s			IFORMATION	608-527-5	216	
Section: 32, T7N, R7E  Reason for the request. In the s	Prop					
Section: 32, T7N, R7E  Reason for the request. In the s	Prop	Parcel Number(s):				
Section: 32, T7N, R7E  Reason for the request. In the s	Prop	raicei ivuilibei (5).	070732180500			
Reason for the request, in the s	1000	erty Address or Location:	140			
		Ti fotanski.	a abush sto			
		REZONE DE				
relevant information. For more	d proposed land	uses, number of parcels o	or lots to be created, and a	ny other	Is this application being submitted to correct a violation?  Yes No	
Existing Zonin	8	Prop	posed Zoning		Acres	
District(s)		C	District(s)			
FP-35		RR-16			21.03	
to determine that all neinformation from the requirements apply for  Scaled drawing of Leg	cessary info checklist be	rmation has been pr elow must be in	covided. Only comple cluded. Note that ils, or as may be requi	te applica addition red by the	ted with department staff itions will be accepted. All application submittal Zoning Administrator.  Application fee (non-refundable), payable to	
	ndaries	(if applicable)	and departme		the Dane County Treasure	

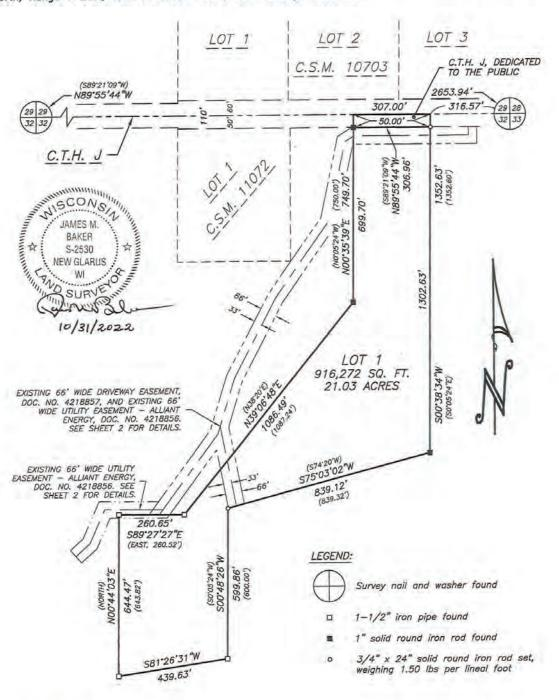
Department staff to access the property if necessary to collect information as part of the review of this application. Any

agent signing below verifies that he/she has the consent of the owner to file the application.

ADDITIONAL FEES MAY APPLY. CONTACT DANE COUNTY ZONING AT 608-266-4266 FOR MORE INFORMATION.


# CERTIFIED SURVEY MAP NO.

Part of the Northeast, Southeast and Southwest 1/4s of the Northeast 1/4 of Section 32, Town 7 North, Range 7 East, Town of Cross Plains, Dane County, Wisconsin.



PREPARED FOR: Susan M. Laufenberg 3320 Sugar Valley Road Mt. Horeb, WI 53572 (608) 575-5607

JOB NO. 22156
POINTS 17126
DRWG. 22156\_t
DRAWN BY JMB



TALARCZYK

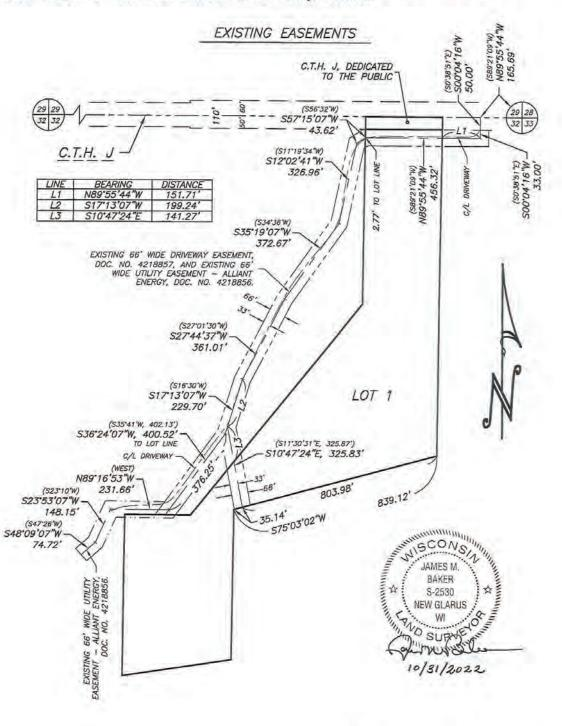
517 2nd Avenue New Glarus, WI 53574 608-527-5216

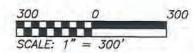
SHEET 1 OF 4

www.talarczyksurveys.com

## CERTIFIED SURVEY MAP NO.

Part of the Northeast, Southeast and Southwest 1/4s of the Northeast 1/4 of Section 32, Town 7 North, Range 7 East, Town of Cross Plains, Dane County, Wisconsin.







517 2nd Avenue New Glarus, WI 53574 608-527-5216 www.talarczyksurveys.com

JOB NO. 22156
POINTS 17126
DRWG. 22156\_1
DRAWN BY \_\_\_\_JMB

SHEET 2 OF 4

### CERTIFIED SURVEY MAP NO.

That part of the Northeast, Southeast and Southwest 1/4s of the Northeast 1/4 of Section 32, Town 7 North, Range 7 East, Town of Cross Plains, Dane County, Wisconsin, bounded and described as follows: Commencing at the Northeast corner of said Section 32; thence N89°55'44"W along the North line of Section 32, 316.57' to the point of beginning; thence S00°38'34"W, 1352.63'; thence S75°03'02"W, 839.12'; thence S00°48'26"W, 599.86'; thence S81°26'31'W, 439.63'; thence N00°44'03"E, 644.47'; thence S89°27'27"E, 260.65'; thence N39°06'48"E, 1086.49'; thence N00°35'39"E, 749.70' to the North line of Section 32; thence S89°55'44"E, 307.00' to the point of beginning; subject to a public road right of way as shown and to any and all easements of record.

I hereby certify that this survey is in compliance with Section 236.34 of the Wis. Statutes and the subdivision regulations of the Town of Cross Plains and Dane County; and that I have surveyed, monumented, and mapped the lands described hereon; and that this map is a correct representation thereof in accordance with the information provided.

October 31, 2022

James M. Baker, P.L.S.

JAMES M.

JAMES M.

BAKER

\$-2530

WI

OSURVE

#### NOTES:

- 1.) Bearings are referenced to the Wisconsin County Coordinate System, Dane County Zone, NAD83 (2011), in which the North line of the Northeast 1/4 of Section 32 bears N89'55'44"W.
- 2.) Recorded data, when different than measured, is shown in parenthesis.
- 3.) All PLSS witness monuments were found and verified.
- 4.) Lot 1 is subject to and benefits from a utility easement to Alliant Energy recorded as Document No. 4218856. Refer to document for terms and conditions.
- 5.) Lot 1 is subject to and benefits from a shared driveway easement recorded as Document No. 4218857. Refer to document for terms and conditions.

OWNER'S CERTIFICATE OF DEDICATION:

As owners, we hereby certify that we caused the land described on this Certified Survey Map to be surveyed, divided, mapped and dedicated as represented hereon. We also certify that this map is required by s.236.10 or s.236.12 Wisconsin Statutes and S.75.17(1)(a), Dane County Code of Ordinances to be submitted to the following for approval or objection: The Town of Cross Plains, The Dane County Zoning and Land Regulation Committee.

WITNESS the hand and seal of said owners this \_\_\_\_\_ day of \_\_\_\_\_\_, 20\_\_\_\_.

In the presence of:

William G. Laufenberg

Susan M. Laufenberg

STATE OF WISCONSIN)

\_\_ COUNTY) SS

Personally came before me this \_\_\_\_\_\_ day of \_\_\_\_\_\_ 20\_\_\_\_ the above named William G. and Susan M. Laufenberg to me known to be the same persons who executed the foregoing instrument and acknowledged the same.

My commission expires \_\_\_\_\_



517 2nd Avenue New Glarus, WI 53574 608-527-5216

www.talarczyksurveys.com

JOB NO. 22156
POINTS 17126
DRWG. 22156\_1
DRAWN BY JMB

SHEET 3 OF 4

# CERTIFIED SURVEY MAP

Part of the Northeast, Southeast and Southwest 1/4s of the Northeast 1/4 of Section 32, Town 7 North, Range 7 East, Town of Cross Plains, Dane County, Wisconsin.

		ap and the public dedication shown hereon is approve
or recording this	day of	, 20 by the Town of Cross Plains.
		Town Clerk
		er Dane County Zoning and Land Regulation Committee
ction of	Бу	
		Authorized Representative
PECISTER OF DEEDS CE	ERTIFICATE: Received for	or record this day of
	o'clockM.,	and recorded in Vol of Certified Survey
A1 11 200 100 10	3	
	MISCONO IN	Kristi Chlebowski, Register of Deeds
	JAMES M. BAKER S-2530 NEW GLARUS WI OSURVE	××iiiiiiiiiiiiiiiiiiiiiiiiiiiiiiiiiiii
	NEW GLARUS WILL OF SURVEY	
	(2) 10 mg	TALARCZYK

10/31/2022

SHEET 4 OF 4

JOB NO. \_

POINTS 17126

DRWG. 22156\_1

DRAWN BY \_\_\_JMB

LAND SURVEYS LLE

517 2nd Avenue

608-527-5216

New Glarus, WI 53574

www.talarczyksurveys.com

#### FP-35 to RR-16

That part of the Northeast, Southeast and Southwest 1 /4s of the Northeast 1 /4 of Section 32, Town 7 North, Range 7 East, Town of Cross Plains, Dane County, Wisconsin, bounded and described as follows: Commencing at Northeast corner of said Section 32; thence N89°55'44"W along the North line of Section 32, 316.57' to the point of beginning; thence S00°38'34"W, 1352.63'; thence S75°03'02"W, 839.12'; thence S00°48'26"W, 599.86'; thence S81°26'31 'W, 439.63'; thence N00°44'03"E, 644.47'; thence S89°27'27"E, 260.65'; thence N39°06'48"E, 1086.49'; thence N00° 35'39"E, 749.70' to the North line of Section 32; thence S89°55'44"E, 307.00' to the point of beginning.