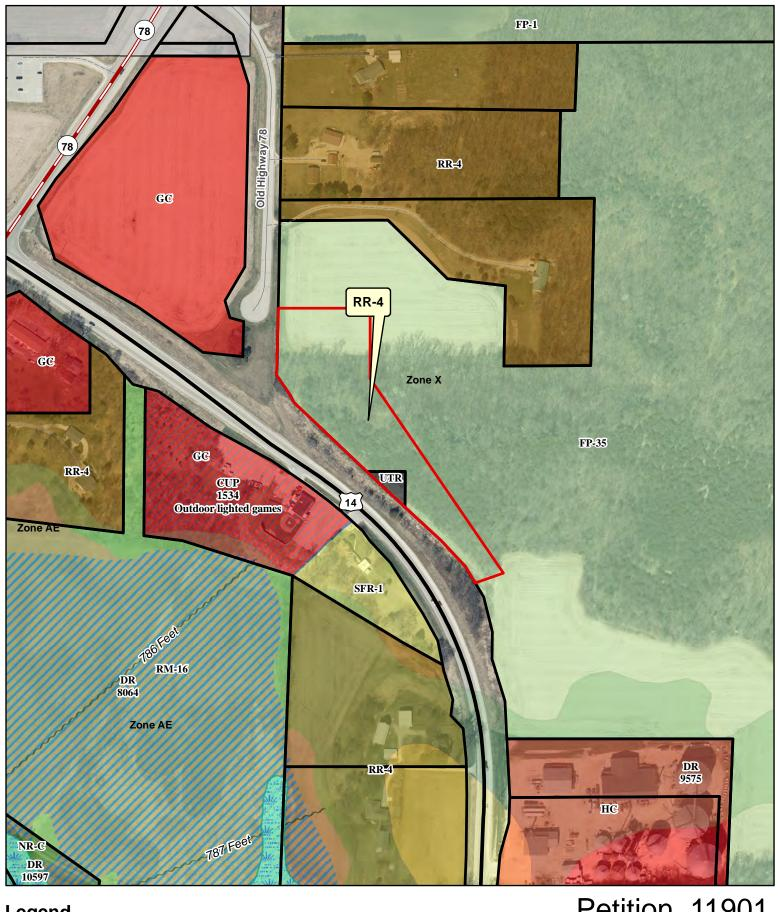
Dane County Rezone Petition


Application Date	Petition Number
08/31/2022	
Public Hearing Date	DCPREZ-2022-11901
11/15/2022	

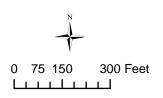
OWNER INFORMATION				AGENT INFORMATION				
OWNER NAME DIANNE ROELKE		PHONE (with Code) (608) 795	lD	AGENT NAME DIANNE ROELKE		Code	NE (with Are) 3) 795-47	
BILLING ADDRESS (Number 8780 FRAME RD	r & Street)	ADDRESS (Number & St 8780 FRAME RD			eet)			
(City, State, Zip) BLUE MOUNDS, WI	53517		(City, State, Zip) BLUE MOUNDS, W		WI 5	/I 53517		
E-MAIL ADDRESS DDOER@CENTUR	YTEL.NET		E-MAIL ADDRESS DDOER@CENTURYTEL.NET			 ΓEL.NET		
ADDRESS/L	OCATION 1	AD	DRESS/LC	DCATION 2		ADDRESS/LOCA	TION 3	
ADDRESS OR LOCA	TION OF REZONE	ADDRESS OR LOCATION OF REZONE			ADDRESS OR LOCATION OF REZONE			
south of 5706 Old Hi	ghway 78							
TOWNSHIP MAZOMANIE	SECTION T	OWNSHIP		SECTION	TC	DWNSHIP	SECTION	
PARCEL NUMBE	RS INVOLVED	PARC	CEL NUMBER	RS INVOLVED		PARCEL NUMBERS IN	IVOLVED	
0806-153	-8415-0	<u> </u>	0806-153-	9501-0		0806-154-900	1-0	
		REASON FOR REZONE						
FR.	OM DISTRICT:		TO DISTRICT:			A	CRES	
FP-35 Farmland Preservation District			RR-4 Rural Residential District			5.2	23	
UTR Utility, Transpo	rtation and ROW Dis	trict	RR-4 Rural Residential Distri		strict		0.1	15
C.S.M REQUIRED?	PLAT REQUIRED?		STRICTION JIRED?	INSPECTOR'S INITIALS		SIGNATURE:(Owner or Ag	ent)	
☑ Yes ☐ No	☐ Yes ☑ No	Yes	☑ No	RUH1				
Applicant Initials	Applicant Initials	Applicant Initials				PRINT NAME:		
						DATE:		

Form Version 04.00.00



Legend





Petition 11901 DIANNE ROELKE



Dane County Department of Planning and Development

Zoning Division Room 116, City-County Building 210 Martin Luther King Jr. Blvd. Madison, Wisconsin 53703 (608) 266-4266

Application	Fees
General:	\$395
Farmland Preservation:	\$495
Commercial:	\$545

ADDITIONAL FEES MAY APPLY, CONTACT DANE COUNTY ZONING AT 608-266-4266 FOR MORE INFORMATION.

Date August 31,2022

REZONE APPLICATION

			ILLEOIAL A	LICATION			
		2		NFORMATION			
Property Owner Name: Dianne Roelke, Donna Puhr,		Agent Name:	Dianne Roelke				
Address (Nu	mber & Street):			Address (Number & Street):	Dianne Roelle 11: 8780 Frame Rd		
Address (Cit	y, State, Zip):	- 1		Address (City, State, Zip):	Blue Mounds WI 535		
Email Addre	ss:	doore centurytel. net		Email Address:	door o centurytel net		
Phone#:		608-795-		Phone#:	808-795-4739		
				NFORMATION		7 I V	
	1			1001 167 - 0141	- 0	0811-154-9001-0	
Township:	Mazon	ianie	Parcel Number(s):	0806-153-8415-0, 0806-154-9001-0 0806-154-8502-4, 0806-153-9501-0			
Section:	15	Pro	operty Address or Location:				
			REZONE D	ESCRIPTION		<i>y</i>	
request. In	clude both curi	ent and proposed la	lease provide a brief but det nd uses, number of parcels elopment proposals, attach	or lots to be created, and ar	ny other	Is this application being submitted to correct a violation?	
	Existing	Zoning	Pro	posed Zoning		Acres	
District(s)			District(s)				
FP-35 RR-4			5.38				
					-		
to deter	mine that a ion from t	all necessary inf the checklist	ormation has been p below must be in	rovided. <u>Only comple</u> icluded. Note that	te applica addition	ted with department staff ations will be accepted. All hal application submittal accepted Administrator.	
Scaled of propose boundar	d property	Legal description of zoning boundaries	☐ Information for commercial develop (if applicable)	oment Pre-application was and departme	vith town	Application fee (non- refundable), payable to the Dane County Treasurer	
			the state of the s			to the best of my knowledge ermission is hereby granted for	

Department staff to access the property if necessary to collect information as part of the review of this application. Any

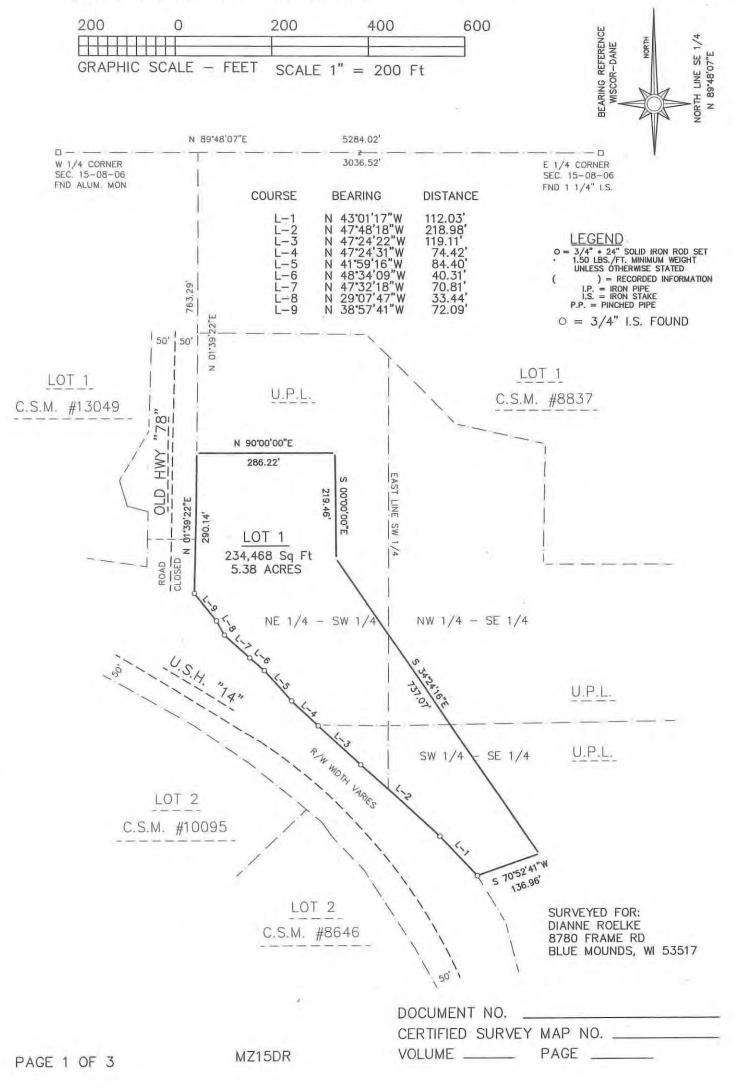
agent signing below verifies that he/she has the consent of the owner to file the application.

Owner/Agent Signature /

CERTIFIED SURVEY MAP

WALKER SURVEYING INC. 5964 LINDA CT. MAZOMANIE, WI. 53560

PART OF THE SE 1/4 AND PART OF THE SW 1/4, SECTION 15, TO8N, R06E, TOWN OF MAZOMANIE, DANE COUNTY, WISCONSIN.



CERTIFIED SURVEY MAP

WALKER SURVEYING INC. 5964 LINDA CT. MAZOMANIE, WI. 53560

SURVEYOR'S CERTIFICATE

I, Anthony J. Walker, hereby certify that this survey is in compliance with Chapter 236.34 of Wisconsin Statutes. I also certify that I have surveyed and mapped the lands described hereon and that the map is a correct representation of all exterior boundaries of the land surveyed and the division of that land in accordance with the information provided. I also certify that this survey was done under the direction of Dianne L. Roelke

Anthony J. Walker, Registered Land Surveyor No. S-1957

LEGAL DESCRIPTION

Part of the NE 1/4 of the SW 1/4 the SE 1/4 of the SW 1/4 the NW 1/4 of the SE 1/4 and the SW 1/4 of the SE 1/4, Section 15, TOBN, R06E, Town of Mazomanie, Dane County, Wisconsin more fully described as follows:

Commencing at the E 1/4 corner of said Section 15

THENCE South 89 degrees 48 minutes 07 seconds West for a distance of 3036.52 feet along the North line of said SE 1/4 to the East Right-of-way Old H.W.Y "78"

THENCE South 01 degrees 39 minutes 22 seconds West for a distance of 763.29 feet along said Right-of-way to the point of

THENCE North 90 degrees 00 minutes 00 seconds East for a distance of 286.22 feet

THENCE South 00 degrees 00 minutes 00 seconds East for a

distance of 219.46 feet
THENCE South 34 degrees 24 minutes 16 seconds East for a distance of 737.07 feet
THENCE South 70 degrees 52 minutes 41 seconds West for a

distance of 136.96 feet to the North Right-of-way S.T.H. "14" THENCE North 43 degrees 01 minutes 17 seconds West for a

distance of 112.03 feet along said Right-of-way
THENCE North 47 degrees 48 minutes 18 seconds West for a
distance of 218.98 feet along said Right-of-way
THENCE North 47 degrees 24 minutes 27 seconds West for a

THENCE North 47 degrees 24 minutes 27 seconds West for a distance of 119.11 feet along said Right—of—way
THENCE North 47 degrees 24 minutes 23 seconds West for a distance of 74.42 feet along said Right—of—way
THENCE North 44 degrees 06 minutes 51 seconds West for a distance of 124.53 feet along said Right—of—way
THENCE North 47 degrees 32 minutes 18 seconds West for a distance of 70.81 feet along said Right—of—way
THENCE North 29 degrees 07 minutes 47 seconds West for a distance of 33.44 feet along said Right—of—way
THENCE North 38 degrees 57 minutes 41 seconds West for a

THENCE North 38 degrees 57 minutes 41 seconds West for a distance of 72.09 feet along said Right—of—way
THENCE North 01 degrees 39 minutes 22 seconds East for a

distance of 290.14 feet along the east Right-of-way of said Old Hwy "78" to the point of beginning

DOCUMENT	NO			
CERTIFIED	SURVEY	MAP	NO.	
VOLUME _		PAGE		