Greater Madison grows together



REGIONAL DEVELOPMENT FRAMEWORK



About CARPC

MISSION

Strengthen the region by engaging communities through planning, collaboration and assistance

VISION

A region where communities create exceptional quality of life for all by working together to solve regional challenges

ABOUT CARPC

Governance Structure



Dane County Executive (3)

Mayor of Madison (4)

Dane County Towns Assn. (3)

Dane County Cities & Villages Assn. (3)

ABOUT CARPC What CARPC Does

- Brings communities together to collaborate on land use and water quality plans
- Develops a long-range Regional Development Framework that looks ahead 20–30 years.
- Administers regional Water Quality
 Management Planning Program for
 DNR

- Conducts watershed planning, and future urban development plans
- Provides planning, mapping and data assistance to local communities

ABOUT CARPC What CARPC Does NOT Do

- Regulate land use
- Establish ordinances or issue permits
- Conduct transportation, housing, or economic development planning

Discussion Questions

How does the Regional Development Framework compare to your community's future development plans?

What do you think is the best way to implement the framework – both in your community and regionally? What key challenges may exist?

Over 9,000 people surveyed identified desires, challenges and their highest priorities.





TOP PRIORITIES





Reduce climate change, reduce risk of flooding.



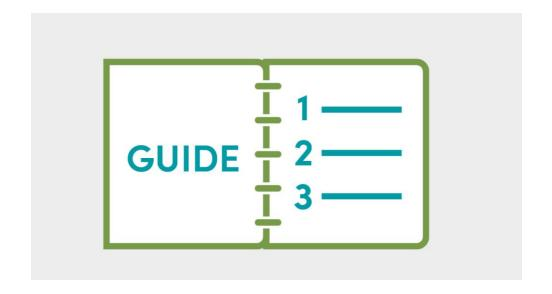
Increase access to opportunity for all.



Conserve tax, natural and agricultural resources.



THE CHALLENGE OF HOW WE GROW



A guide for local communities, regional agencies and private sector partners – Greater Madison grows together

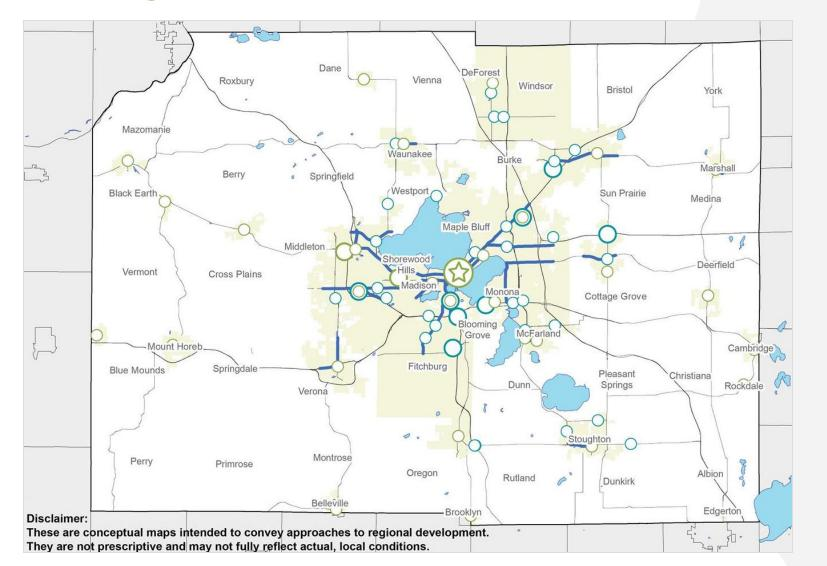


Joint effort between CARPC (physical development) and MPO (transportation)



STRATEGY1 | HOW & WHERE TO GROW

Focus growth in centers & corridors



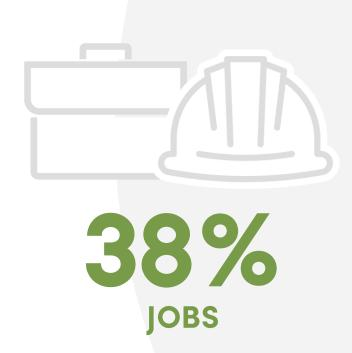


Data Sources: CARPC GIS, CARPC Staff analysis, Dane County GIS, UrbanFootprint, USDA, USGS, WDNR and WDOA.

STRATEGY1 | HOW & WHERE TO GROW

Focus growth in centers & corridors





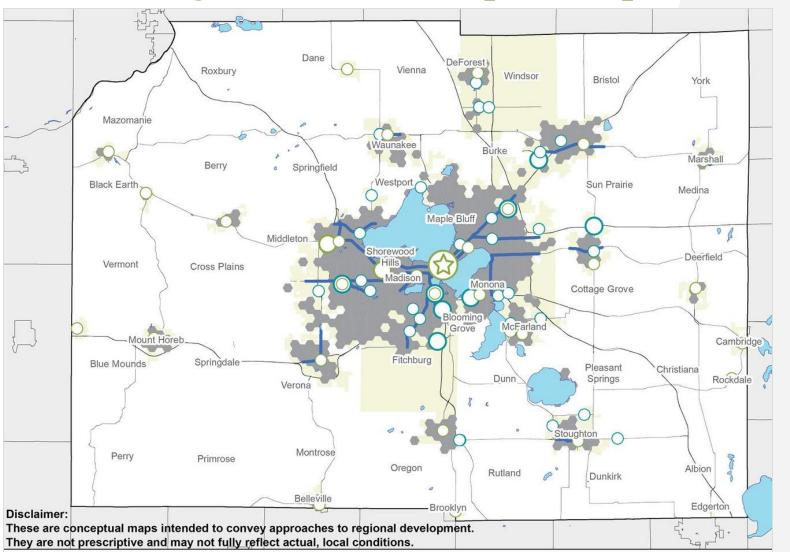
STRATEGY 2

Prioritize growth in already developed areas



STRATEGY 2 | HOW & WHERE TO GROW

Prioritize growth in already developed areas

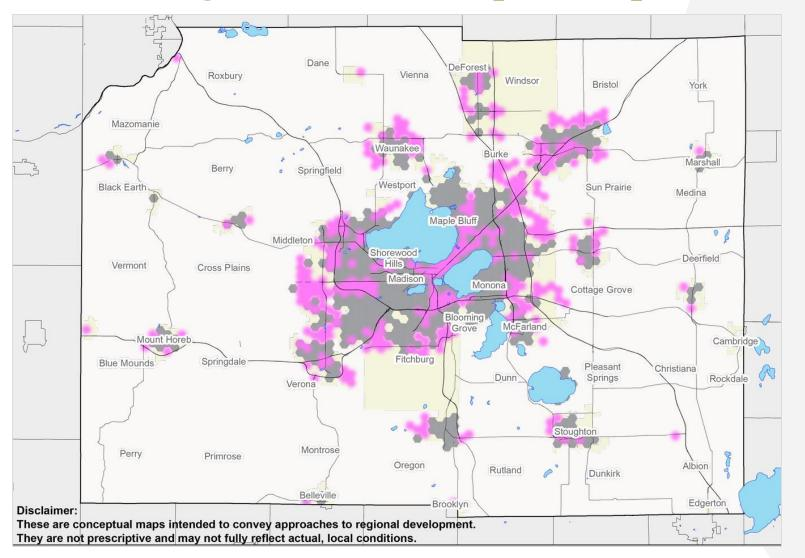




Data Sources: CARPC GIS, CARPC Staff analysis, Dane County GIS, UrbanFootprint, USDA, USGS, WDNR and WDOA.

STRATEGY 2 | HOW & WHERE TO GROW

Prioritize growth in already developed areas



developed areas
future urban development

Data Sources: CARPC GIS, CARPC Staff analysis, Dane County GIS, UrbanFootprint, USDA, USGS, WDNR and WDOA.

STRATEGY 2 | HOW & WHERE TO GROW

Prioritize development in already developed areas





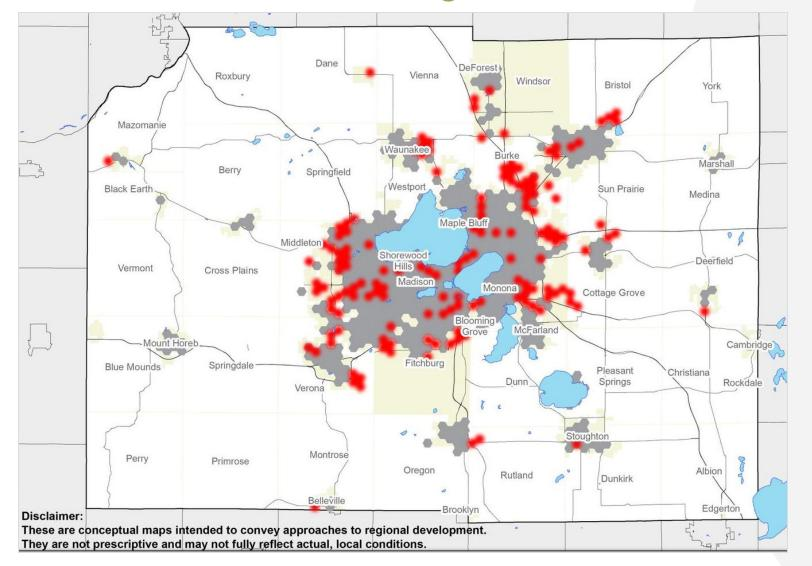
STRATEGY 3

Plan areas for quality business growth



STRATEGY 3 | HOW & WHERE TO GROW

Plan areas for business growth



employment districts

Data Sources: CARPC GIS, CARPC Staff analysis, Dane County GIS, UrbanFootprint, USDA, USGS, WDNR and WDOA.



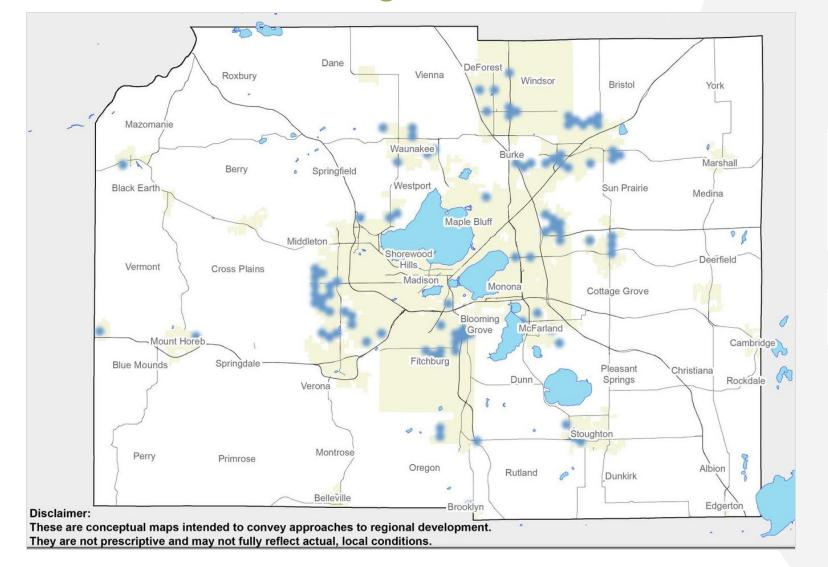






STRATEGY 4 | HOW & WHERE TO GROW

Plan traditional neighborhoods



cities and villages

potential TND

Data Sources: CARPC GIS, CARPC Staff analysis, Dane County GIS, UrbanFootprint, USDA, USGS, WDNR and WDOA.





FROM 2020 – 2050
9% REDUCTION

Average household greenhouse gas emission



FROM 2020 – 2050
7% REDUCTION

How and where to minimize growth and enhance resources



STRATEGY 5 | HOW & WHERE TO MINIMIZE GROWTH To protect important natural resources



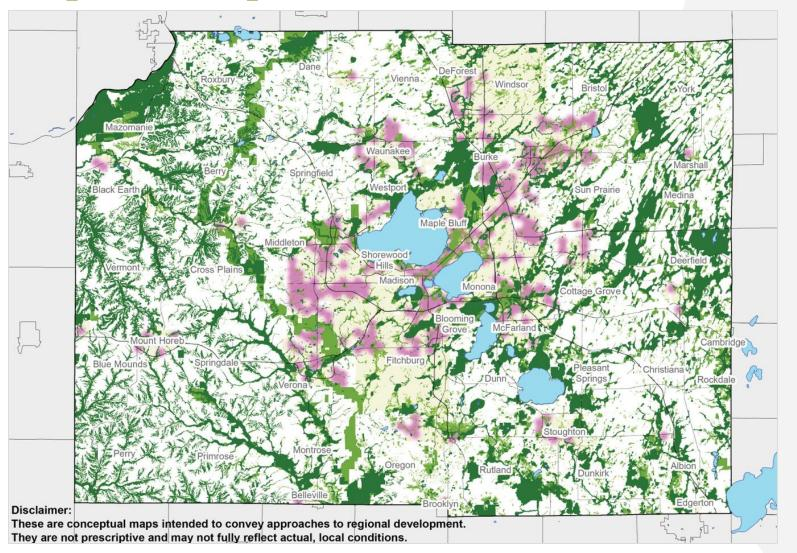
Avoid protected resource areas



Enhance stewardship areas

STRATEGY 5 | HOW & WHERE TO MINIMIZE GROWTH

To protect important natural resources



resource protection areas
resource stewardship areas
cities and villages

Data Sources: CARPC GIS, CARPC Staff analysis, Dane County GIS, UrbanFootprint, USDA, USGS, WDNR and WDOA.

future urban development

STRATEGY 6 | HOW & WHERE TO MINIMIZE GROWTH

To preserve farming areas



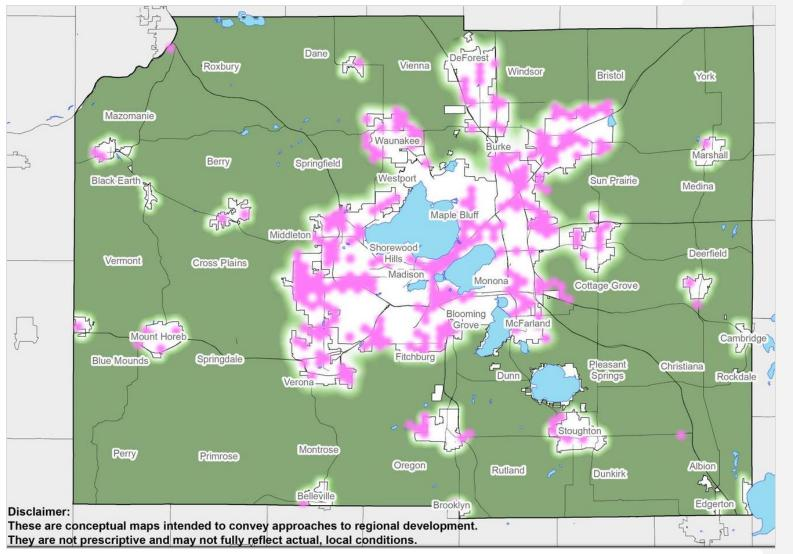
Minimize development in long-term farmland preservation areas



Coordinate urban expansion in agricultural transition areas

STRATEGY 5 | HOW & WHERE TO MINIMIZE GROWTH

To preserve farming areas



cities and villages
farmland preservation areas
farmland transition areas

future urban development

Data Sources: CARPC GIS, CARPC Staff analysis, Dane County GIS, UrbanFootprint, USDA, USGS, WDNR and WDOA.

PERFORMANCE

Urban development | Additional acres



04

Making it happen



MAKING IT HAPPEN

Local communities

Local plans & development policies



Private sector

Coordinate market demand with local planning



CARPC



01

02







Tracking and reporting progress

Dane County Housing Initiative

Housing policy is critical to achieving regional access to opportunity goal



Connect Greater Madison 2050



Transportation is critical to achieving regional greenhouse gas and access goals:



Reducing transportation greenhouse gases



Connecting people to jobs and resources



Discussion Questions

How does the Regional Development Framework compare to your community's future development plans?

What do you think is the best way to implement the framework – both in your community and regionally? What key challenges may exist?

Thank you

MORE INFORMATION AT CAPITALAREARPC.ORG

