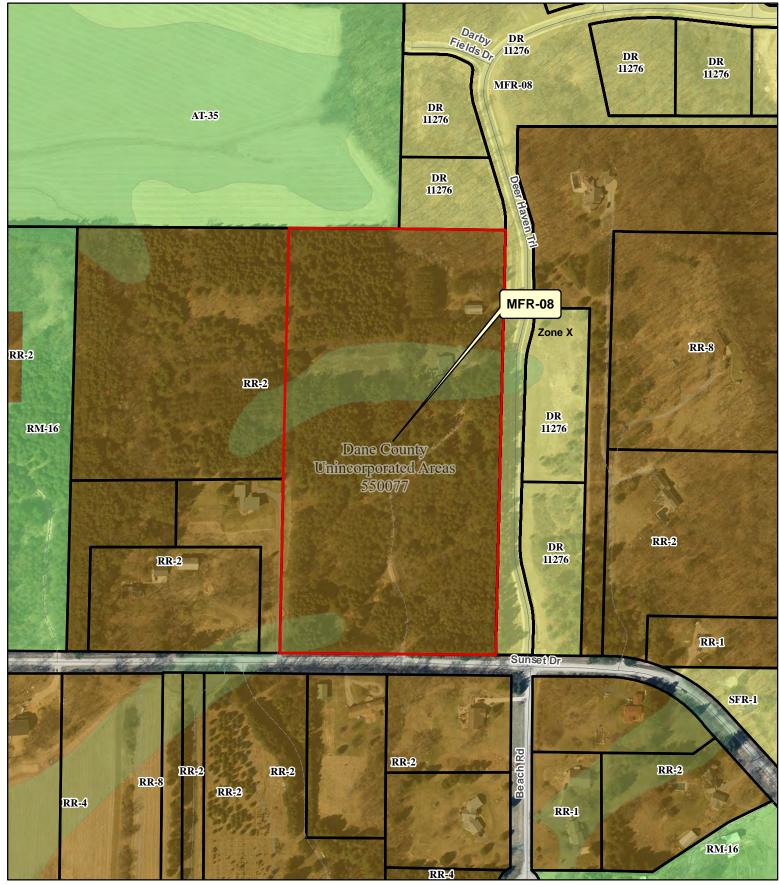
Dane County Rezone Petition			Application Date	Petition Number			
				10/22/2021			
				Public Hearing Date	DCPREZ-2	021-117	79
				12/28/2021			
OWNER INFORMATION				AGENT INFORMATION			
OWNER NAME WARREN AND MARY AN	IN OLSEN	PHONE (with Code) (608) 845		GENT NAME D'ONOFRIO, KOTT	TKE & ASSOCIATES		
BILLING ADDRESS (Number & Stree 6466 SUNSET DR	et)			ADDRESS (Number & Street) 7530 WESTWARD WAY			
(City, State, Zip) VERONA, WI 53593				(City, State, Zip) MADISON, WI 53717			
E-MAIL ADDRESS wolsen@chorus.net				E-MAIL ADDRESS RKLAAS@DONOFRIO.CC			
ADDRESS/LOCAT	TION 1	AD	DRESS/LO	DCATION 2	ADDRESS/L	OCATION	13
ADDRESS OR LOCATION	DF REZONE	ADDRES	ADDRESS OR LOCATION OF REZONE		ADDRESS OR LOCATION OF REZONE		ZONE
6466 Sunset Drive							
TOWNSHIP VERONA	SECTION T	FOWNSHIP		SECTION	TOWNSHIP	SECTI	ON
PARCEL NUMBERS IN	VOLVED	PAR	PARCEL NUMBERS INVOLVED PARCEL NUMBERS		ERS INVOLV	'ED	
0608-361-9100	)-7		0608-361-9190-9 0608-362-9500-2		2-9500-2		
		RE	EASON FOR	R REZONE			
CREATING A CONDOMI	NIUM PLAT FC	JR 4 SING	LE-FAMIL	Y HOUSES ON OF	NELOI		
FROM DI	STRICT:			TO DISTRICT:			ACRES
RR-2 Rural Residential District MFR-08 Mult		Multi-Family Residential District			21		
C.S.M REQUIRED? PLA	AT REQUIRED?		STRICTION JIRED?	INSPECTOR'S INITIALS	SIGNATURE:(Owner	or Agent)	
Yes 🗹 No	Yes 🗹 No	🗹 Yes	No No	RWL1			
Applicant Initials Applica	Applicant Initials Applicant Initials Applicant Initials			PRINT NAME:			

Form Version 04.00.00



## Legend

Male -	Wetland	Significant Soils	
	Floodplain		Class 1
			Class 2



0 100 200 400 Feet

# Petition 11779 WARREN AND MARY ANN OLSEN

**Dane County** 

(608) 266-4266

210 Martin Luther King Jr. Blvd.

Madison, Wisconsin 53703

**Department of Planning and Development Zoning Division** Room 116, City-County Building

**Application Fees** General: \$395 **Farmland Preservation:** \$495 \$545 Commercial: • PERMIT FEES DOUBLE FOR VIOLATIONS.

 ADDITIONAL FEES MAY APPLY. CONTACT DANE COUNTY ZONING AT 608-266-4266 FOR MORE INFORMATION.

### **REZONE APPLICATION**

Property Owner Name:	Agent Name:	
Address (Number & Street):	Address (Number & Street):	
Address (City, State, Zip):	Address (City, State, Zip):	
Email Address:	Email Address:	
Phone#:	Phone#:	

#### **PROPERTY INFORMATION**

Township:	Parcel Number(s):	
Section:	Property Address or Location:	

#### **REZONE DESCRIPTION**

Reason for the request. In the space below, please provide a brief but detailed explanation of the rezoning request. Include both current and proposed land uses, number of parcels or lots to be created, and any other relevant information. For more significant development proposals, attach additional pages as needed.

Is this application being submitted to correct a violation? Yes No

Existing Zoning District(s)	Proposed Zoning District(s)	Acres

Applications will not be accepted until the applicant has contacted the town and consulted with department staff to determine that all necessary information has been provided. Only complete applications will be accepted. All information from the checklist below must be included. Note that additional application submittal requirements apply for commercial development proposals, or as may be required by the Zoning Administrator.

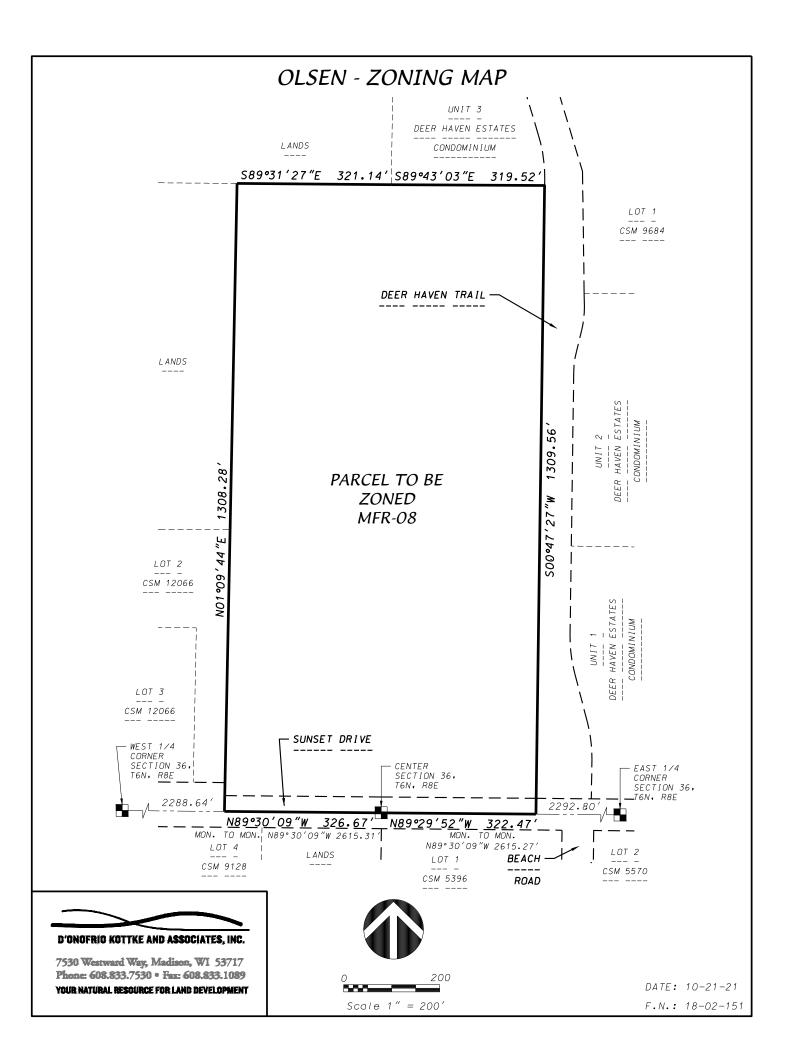
□ Scaled drawing of proposed property boundaries bound		Pre-application consultation with town and department staff	Application fee (non- refundable), payable to the Dane County Treasurer
--	--	---	---

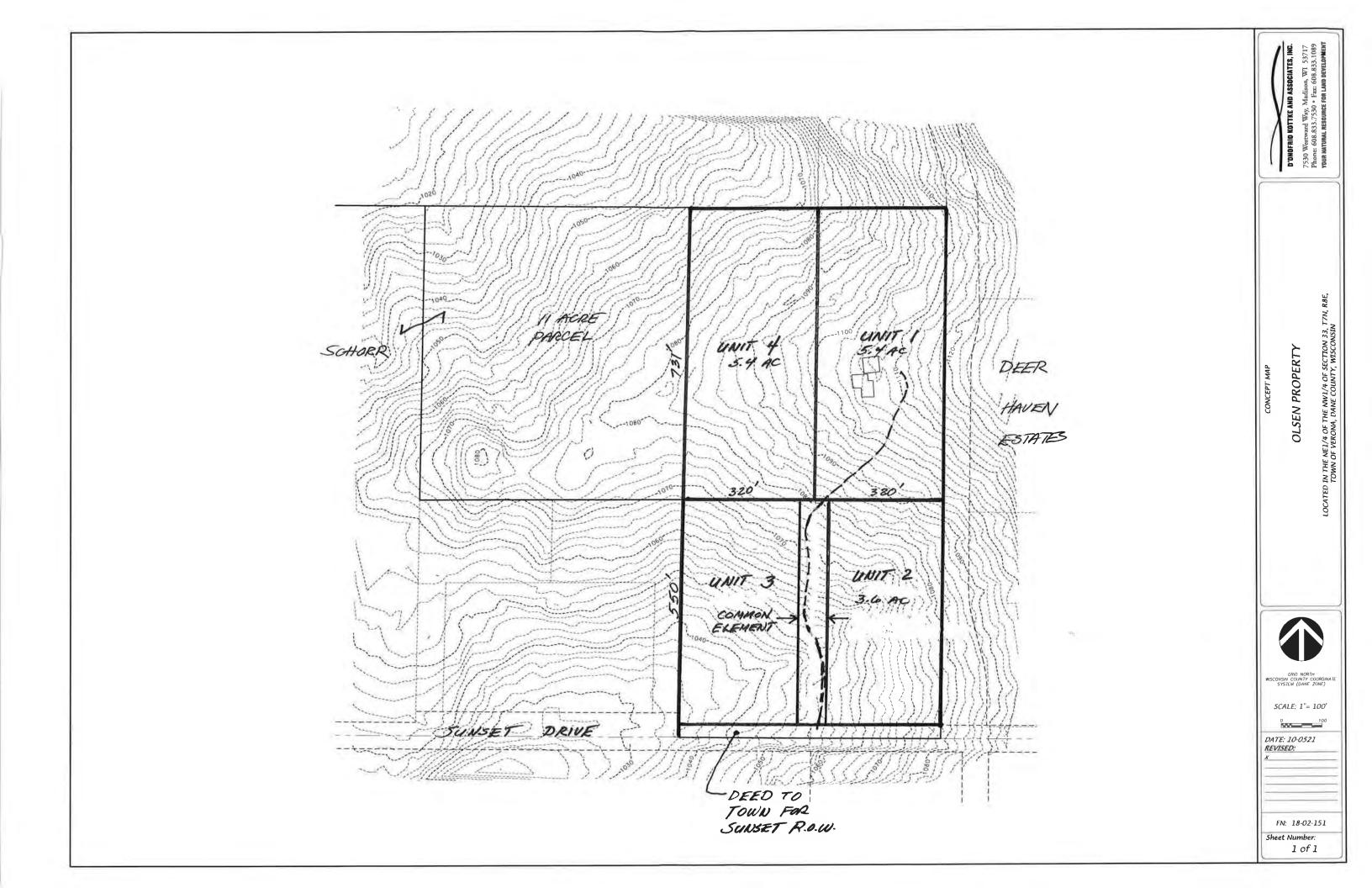
I certify by my signature that all information provided with this application is true and correct to the best of my knowledge and understand that submittal of false or incorrect information may be grounds for denial. Permission is hereby granted for Department staff to access the property if necessary to collect information as part of the review of this application. Any agent signing below verifies that he/she has the consent of the owner to file the application.

Owner/Agent Signature

Date \_\_\_\_\_







#### ZONING DESCRIPTION

#### PARCEL TO BE ZONED MFR-08

A parcel of land located in the SW1/4 of the NE1/4 and the SE1/4 of the NW1/4 of Section 36, T6N, R8E, Town of Verona, Dane County, Wisconsin to-wit:

Commencing at the East 1/4 corner of said Section 36; thence N89°29'52"W, 2615.27 feet along the South line of said NE1/4 to the point of beginning; thence N89°29'52"W, 322.47 feet along said South line to the Center of said Section 36; thence N89°30'09"W, 326.67 feet along the South line of said NW1/4; thence N01°09'44"E, 1308.28 feet along the East line of Lot 2, Certified Survey Map No. 12066 and the Northerly extension thereof to a point on the North line of said SE1/4 of the NW1/4; thence S89°31'27"E, 321.14 feet to the Southwest corner of Unit 3, Deer Haven Estates Condominium; thence S89°43'03"E, 319.52 feet to the Southeast corner of said Unit 3; thence S00°47'27"W, 1309.56 feet along the West line of Deer Haven Trail and the Southerly extension thereof to the point of beginning. Containing 843,901 square feet (19.373 acres).