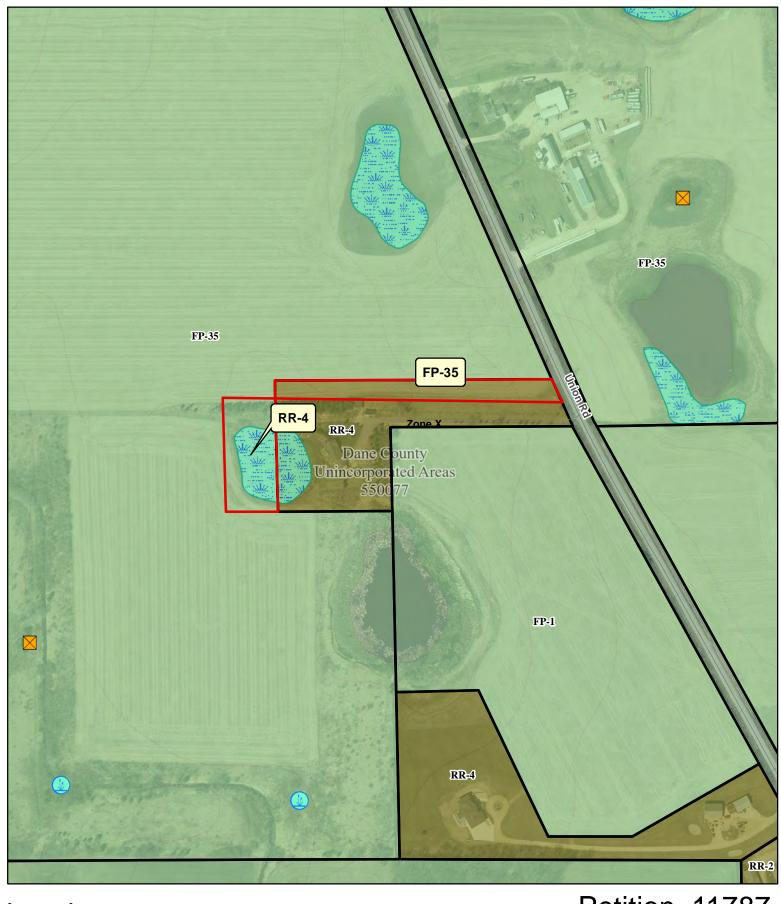

Dane County Rezone Petition

ON	AGENT INFORMATION							
OWNER NAME DANIEL MARSHALL	PHONE (with Code) (608) 225	LAWRENCE GLUSI		SMAN	PHONE (with Area Code) (414) 225-1488			
BILLING ADDRESS (Number 253 UNION RD	r & Street)			ADDRESS (Number & Street) 111 E KILBOURN AVENUE, SUITE 1400				
(City, State, Zip) BROOKLYN, WI 535		(City, State, Zip) Milwaukee, WI 53202				_		
E-MAIL ADDRESS		E-MAIL ADDRESS Iglusman@dkattorneys.com						
ADDRESS/L	OCATION 1	AD	DRESS/LC	OCATION 2	ADDRES	S/LOCATION 3		
ADDRESS OR LOCATION OF REZONE		ADDRESS OR LOCATION OF REZONE		ADDRESS OR LOCATION OF REZONE				
253 Union Road								
TOWNSHIP OREGON	SECTION TO 35	OWNSHIP		SECTION	TOWNSHIP	SECTION		
PARCEL NUMBE	RS INVOLVED	PARCEL NUMBERS INVOLVED			PARCEL NUMBERS INVOLVED			
0509-351	-8510-0		0509-351-8	8501-1	0509-3	0509-351-9001-0		
FR	OM DISTRICT:		TO DISTRICT:			ACRES		
FP-35 Farmland Preservation District			RR-4 Rural Residential District			1.27		
RR-4 Rural Residential District			FP-35 Far	mland Preservation	on District	1.27		
C.S.M REQUIRED?	PLAT REQUIRED?		STRICTION JIRED?	INSPECTOR'S INITIALS	SIGNATURE:(Ow	ner or Agent)		
☑ Yes ☐ No	☐ Yes ☑ No	Yes	☑ No	RWL1				
Applicant Initials Applicant Initials Applicant Ini					PRINT NAME:			
	COND LOT WILL NE PERTY BEING TAKE							
CERTIFIED SURVE	T MAP.				DATE:			


Form Version 04.00.00



Legend



Petition 11787 DANIEL MARSHALL





Dane County Department of Planning and Development

Zoning Division Room 116, City-County Building 210 Martin Luther King Jr. Blvd. Madison, Wisconsin 53703 (608) 266-4266

Application	Fees
General:	\$395
Farmland Preservation:	\$495
Commercial:	\$545

- ADDITIONAL FEES MAY APPLY. CONTACT DANE COUNTY ZONING AT 608-266-4266 FOR MORE INFORMATION.

REZONE APPLICATION **APPLICANT INFORMATION**

Property Owner Name:		Daniel Marshall		Agent Name:	Lawrence Glusman, Davis Kuelthau s.c.				
Address (Number & Street): 235 Unio		235 Union Roa	ad	Address (Number & Street):	111 E. Kil	bourn Avenue, Suite 1400			
Address (City, State, Zip): Brooklyn, WI 53521		3521	Address (City, State, Zip):	Milwauke	e, WI 53202				
Email Address: none			Email Address:	lglusman@dkattorneys.com					
Phone#: 608-225-425		608-225-4250		Phone#:	414-225-1488				
			PROPERTY IN	IFORMATION					
Township: Oregon/T05N, R09E		Parcel Number(s):	0509-351-8510-0; 0509-351-8501-1; 0509-351-9001-0						
Section:	ection: 35		Property Address or Location:	235 Union Road, Brooklyn, WI 53521					
			REZONE DI	ESCRIPTION					
Reason for the request. In the space below, please provide a brief but detailed explanation of the rezoning request. Include both current and proposed land uses, number of parcels or lots to be created, and any other relevant information. For more significant development proposals, attach additional pages as needed. Is this application being submitted to correct a viol Yes No									
		5 all as shown of arcel to be crea		Exhibit. The current p	oposed la	nd uses will remain the same,			
Existing Zoning District(s)			posed Zoning District(s)		Acres				
FP-35			RR-4		1.2719				
RR-4				FP-35		1.2349			
Applications will not be accepted until the applicant has contacted the town and consulted with department staff to determine that all necessary information has been provided. Only complete applications will be accepted. All information from the checklist below must be included. Note that additional application submittal requirements apply for commercial development proposals, or as may be required by the Zoning Administrator.									
Scaled description of the scale	d property	Legal descripti of zoning boundaries	on ☐ Information for commercial develop (if applicable)	Pre-application consultation and departm	with town	Application fee (non- refundable), payable to the Dane County Treasurer			

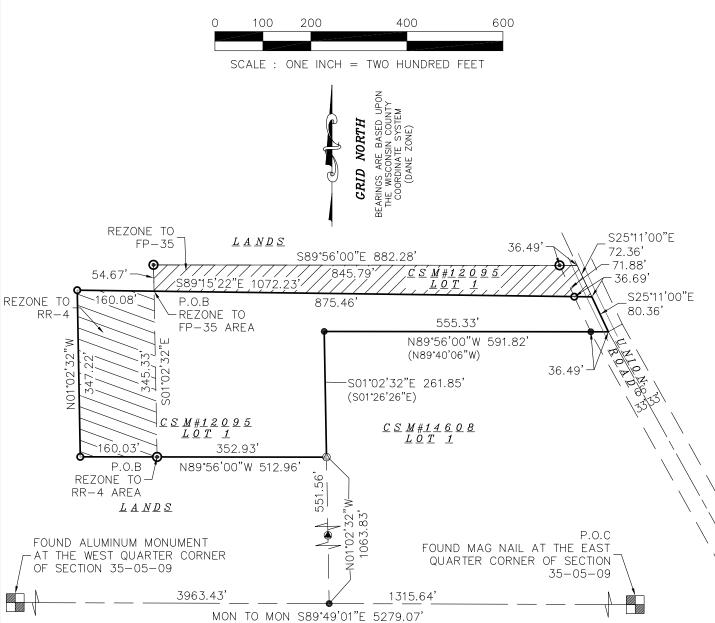
I certify by my signature that all information provided with this application is true and correct to the best of my knowledge and understand that submittal of false or incorrect information may be grounds for denial. Permission is hereby granted for Department staff to access the property if necessary to collect information as part of the review of this application. Any agent signing below verifies that he/she has the consent of the owner to file the application.

Owner/Agent Signature

Date 11/3/21

REZONE EXHIBIT

PART OF LOT 1, CERTIFIED SURVEY MAP NUMBER 12095, AS RECORDED IN VOLUME 74 OF CERTIFIED SURVEYS, ON PAGES 286 AND 287, AS DOCUMENT NUMBER 4291566, DANE COUNTY REGISTRY AND PART OF THE NW AND SW QUARTERS OF THE NE QUARTER OF SECTION 35, TOWNSHIP 05 NORTH, RANGE 09 EAST, TOWN OF OREGON, DANE COUNTY, WISCONSIN



NOTES:

1) REZONE AREAS:

RR-4=55,404 SQ. FT. OR 1.2719 AC. FP-35=53,792 SQ. FT. OR 1.2349 AC.

SURVEYED FOR:

DANIEL MARSHALL

SURVEYED BY:

Burse

www.bursesurveyengr.com

surveying & engineering

280 | International Lane, Suite | 0 | Madison, WI 53704 | 608.250.9263 | Fax: 608.250.9266 | email: mburse@bse-inc.net

LEGEND

- □ 1-1/4" IRON PIPE FOUND
- 3/4" SOLID IRON ROD FOUND
- 1" IRON PIPE FOUND
- 3/4" SOLID IRON ROD WITH CAP FOUND
- 3/4" X 18" SOLID IRON RE-ROD SET, WT. 1.50 lbs./ft.
- () INDICATES RECORDED AS

Date: November 03, 2021 Plot View: REZONE EXHIBIT

 $\verb|BSE2495| dwg \\ Survey \\ BSE2495 \\ REZONEv2018. dwg$

SHEET 1 OF 2

REZONE EXHIBIT

PART OF LOT 1, CERTIFIED SURVEY MAP NUMBER 12095, AS RECORDED IN VOLUME 74 OF CERTIFIED SURVEYS, ON PAGES 286 AND 287, AS DOCUMENT NUMBER 4291566, DANE COUNTY REGISTRY AND PART OF THE NW AND SW QUARTERS OF THE NE QUARTER OF SECTION 35, TOWNSHIP 05 NORTH, RANGE 09 EAST, TOWN OF OREGON, DANE COUNTY, WISCONSIN

REZONE TO RR-4:

Part of the Northwest and Southwest Quarters of the Northeast Quarter of Section 35, Township 05 North, Range 09 East, Town of Oregon, Dane County, Wisconsin, more fully described as follows:

Commencing at the East quarter corner of said Section 35; thence North 89 degrees 49 minutes 01 second West along the south line of said Northeast Quarter of Section 35, 1315.64 feet;

thence North 01 degree 02 minutes 32 seconds West, 1063.83 feet to the most southerly southeast corner of Lot 1, Certified Survey Map 12095;

thence North 89 degrees 56 minutes 00 seconds West, along the south line of said Lot 1, 352.93 feet to the Southwest corner of said Lot 1 and the Point of Beginning; thence, along the westerly extension of said south line, North 89 degrees 56 minutes 00 seconds West, 160.03 feet;

thence North 01 degree 02 minutes 32 seconds West, 347.22 feet; thence South 89 degrees 15 minutes 22 seconds East, 160.08 feet to the west line of said Lot 1; thence South 01 degree 02 minutes 32 seconds East, along said West line, 345.33 feet to the Point of

This description contains 55,403.7755 square feet or 1.2719 acres, more or less.

REZONE TO FP-35:

Part of Lot 1, Certified Survey Map Number 12095, as recorded in Volume 74 of Certified Surveys, on pages 286 and 287, as Document Number 4291566, Dane County Registry, being located in the Northwest and Southwest Quarters of the Northeast Quarter of Section 35, Township 05 North, Range 09 East, Town of Oregon, Dane County, Wisconsin, more fully described as follows:

Commencing at the East quarter corner of said Section 35;

thence North 89 degrees 49 minutes 01 second West along the south line of said Northeast Quarter of Section 35, 1315.64 feet;

thence North 01 degree 02 minutes 32 seconds West, 1063.83 feet to the most southerly southeast corner of Lot 1, Certified Survey Map 12095;

thence North 89 degrees 56 minutes 00 seconds West, along the south line of said Lot 1, 352.93 feet to the Southwest corner of said Lot 1;

thence North 01 degree 02 minutes 32 seconds west, along the west line of said Lot 1, 345.33 feet to the Point of Beginning;

thence, continuing along said west line, North 01 degree 02 minutes 32 seconds West, 54.67 feet to the northwest corner of said Lot 1;

thence South 89 degrees 56 minutes 00 seconds East, along the north line of said Lot 1, 882.28 feet to the

center line of Union Road; thence South 25 degrees 11 minutes 00 seconds East, along said centerline, 72.36 feet; thence North 89 degrees 15 minutes 22 seconds West 912.15 feet to the Point of Beginning.

This description contains 53,792.1533 square feet or 1.2349 acres, more or less

SURVEYED BY:

surveying \ engineering \

2801 International Lane, Suite 101 Madison, WI 53704 608.250.9263 Fax: 608.250.9266

email: mburse@bse-inc.net www.bursesurvevenar.com

Date: November 03, 2021 Plot View: REZONE EXHIBIT \BSE2495\dwg\Survey\BSE2495_REZONEv2018.dwg