Dane County Rezone Petition

 Application Date
 Petition Number

 08/23/2021
 DCPREZ-2021-11761

 10/26/2021
 DCPREZ-2021-11761

OW	NER INFORMA	TION		A	GENT INFORMAT	ION	
OWNER NAME VINEY ACRES LLC		PHONE (with Code) (608) 628	lв	GENT NAME SIRRENKOTT SUF	RVEYING INC	PHONE (with Area Code) (608) 837-7463	
BILLING ADDRESS (Number & Street) 2093 US HIGHWAY 12&18				ADDRESS (Number & Street) 1677 N. BRISTOL STREET			
(City, State, Zip) COTTAGE GROVE,	WI 53527		(City, State, Zip) Sun Prairie, WI 53590				
E-MAIL ADDRESS viney.marilyn@gmai			MAIL ADDRESS	enkottsurveying.com			
ADDRESS/LO	AD	DRESS/LC	OCATION 2	ADDRESS	S/LOCATION 3		
ADDRESS OR LOCA	TION OF REZONE	ADDRESS OR LOCA		TION OF REZONE	ADDRESS OR LOCATION OF REZONE		
1834 Schadel Road							
TOWNSHIP COTTAGE GROV	/E SECTION 36	TOWNSHIP		SECTION	TOWNSHIP	SECTION	
PARCEL NUMBE	RS INVOLVED	PAR	CEL NUMBER	RS INVOLVED	PARCEL NUM	MBERS INVOLVED	
0711-363	-9245-0		0711-363-	9215-0			
		RI	EASON FOR	R REZONE			
					ISTRICT:	Lagra	
RR-4 Rural Resident	om district:		RR-1 Rura	1.3			
				a			
RM-8 Rural Mixed-U	se District		RR-1 Rura	0.5			
RM-8 Rural Mixed-U	se District		RR-2 Rura	2.0			
RR-4 Rural Resident		FP-1 Farm	3.65				
RM-8 Rural Mixed-U	se District		FP-1 Farm	nland Preservation	6.8		
C.S.M REQUIRED?	PLAT REQUIRED		STRICTION JIRED?	INSPECTOR'S INITIALS	SIGNATURE:(Owi	ner or Agent)	
☑ Yes ☐ No	☑ Yes ☐ N	o 🔽 Yes	□ No RWL1				
Applicant Initials	Applicant Init			PRINT NAME:			
COMMENTS: EXIST IDENTIFIED. THE SEXISTING HOUSE.							
LAIGHING HOUSE.					DATE:		



Dane County Department of Planning and Development

Zoning Division Room 116, City-County Building 210 Martin Luther King Jr. Blvd. Madison, Wisconsin 53703 (608) 266-4266

Application	Fees
General:	\$395
Farmland Preservation:	\$495
Commercial:	\$545

- PERMIT FEES DOUBLE FOR VIOLATIONS.
- ADDITIONAL FEES MAY APPLY. CONTACT DANE COUNTY ZONING AT 608-266-4266 FOR MORE INFORMATION.

REZONE APPLICATION

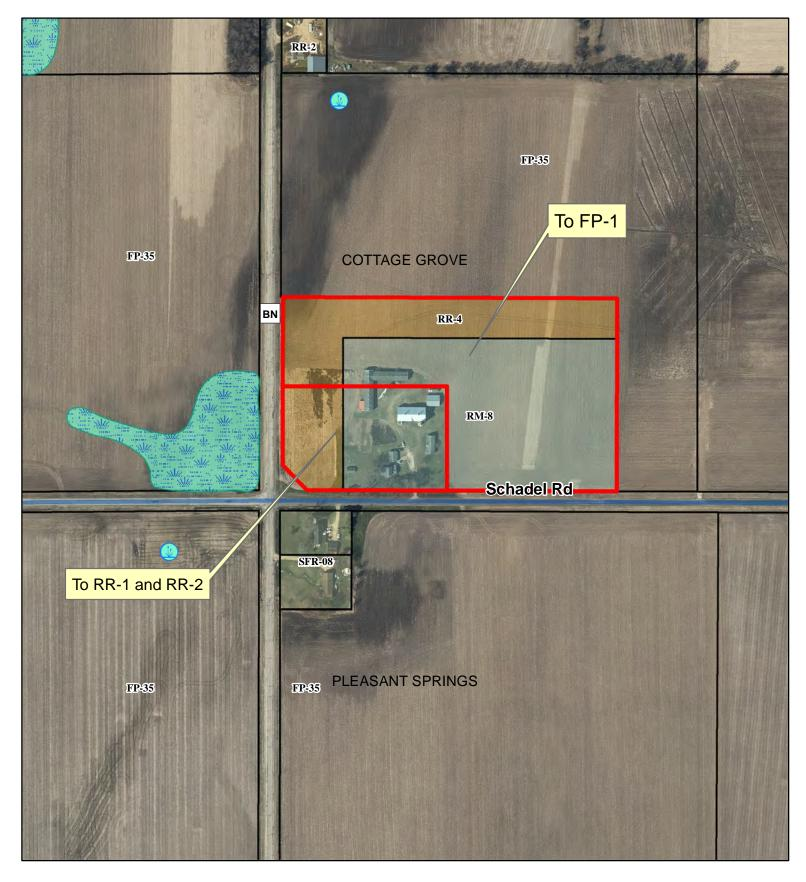
			ILLEOINE AI	LICATION			
			APPLICANT II	NFORMATION			
Property Owner Name: Viney Acres LLC			LC .	Agent Name:	Birrenkott Surveying, Inc.		
Address (Nun	Idress (Number & Street): 2093 U.S. Highway 12 & 18		Address (Number & Street):	to the second of			
Address (City	, State, Zip):	Cottage Grove	e, WI 53527	Address (City, State, Zip):	Sun Prairie, WI 53590		
Email Addres	Email Address: viney.marilyn@gmail.com		gmail.com	Email Address:	mpynnonen@birrenkottsurveying.com		
Phone#:		608-628-4653		Phone#:	608-837	-7463	
			PROPERTY IN	IFORMATION			
Township:	Cottage G	rove	Parcel Number(s):	0711-363-9215-0, 0	711-363-9	245-0	
Section:	36	Property Address or Location:					
			REZONE DE	SCRIPTION			
						Is this application being submitted to correct a violation? Yes No	
	Existing	Zoning	Prop	posed Zoning		Acres	
District(s)			District(s)	***			
RR-4			P-1, RR-1	3.655, 1.344			
	RM	I-8 FP-1, RR-1, RR-2				6.804, 0.493, 2.056	
to deterr informati requirem	nine that a on from t ents apply	all necessary in the checklist for commercia	formation has been pr below must be in I development proposa	ovided. Only comple cluded. Note that ls, or as may be requi	te applica addition red by the	Zoning Administrator.	
Scaled di proposed boundari	property	 Legal description of zoning boundaries 	n ☐ Information for commercial develop (if applicable)	☐ Pre-application ment consultation w and departme	ith town	☐ Application fee (non- refundable), payable to the Dane County Treasurer	
	The state of the s					t to the best of my knowledge ermission is hereby granted fo	

Owner/Agent Signature_

agent signing below verifies that he/she has the consent of the owner to file the application.

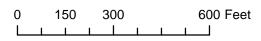
Department staff to access the property if necessary to collect information as part of the review of this application. Any

Date 8/19/21



Legend





Petition 11761 Viney Acres LLC





ZONING MAP

0 200 400 Scale: 1" = 200'

August 19, 2021



West ¼ Corner Section 36-7-11 Found Railroad Spike

33133

Lot 1

80,041 S.F. 1.837 Acres

RR-4 to RR-1 (1.344) Acres RM-8 to RR-1 (0.493) Acres Lot 2

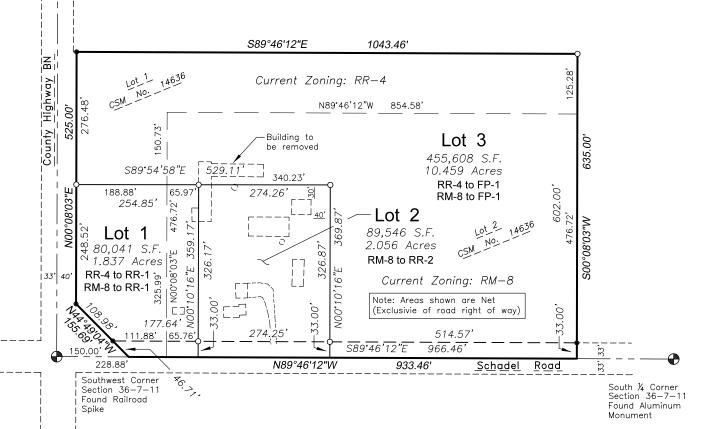
89,546 S.F. 2.056 Acres

RM-8 to RR-2 (2.056) Acres

Lot 3

455,608 S.F. 10.459 Acres

RR-4 to FP-1 (3.655) Acres RM-8 to FP-1 (6.804) Acres



Prepared for:

Viney Acres LLC 2093 U.S. Highway 12 & 18 Cottage Grove, WI 53527

Description (RR-4 to FP-1):

Part of Lot 1, Certified Survey Map No. 14636, as recorded in Volume 101 on Pages 233-234 of Certified Survey Maps of Dane County, located in the Southwest ¼ of the Southwest ¼, Section 36, T7N, R11E, Town of Cottage Grove, Dane County, Wisconsin, described as follows: Commencing at the Southwest Corner of said Section 36; thence S89°46'12"E, 150.00 feet along the South line of said Southwest ¼; thence N44°49'04"W, 155.69 feet; thence N00°08'03"E, 248.52 feet along the East right-of-way line of County Highway BN to the point of beginning; thence continuing along said right-of-way line N00°08'03"E, 276.48 feet; thence S89°46'12"E, 1043.46 feet; thence S00°08'03"W, 125.28 feet; thence N89°46'12"W, 854.58 feet; thence S00°08'03"W, 150.73 feet; thence N89°54'58"W, 188.88 feet to the point of beginning; Containing 159,237 square feet, or 3.655 acres.

Description (RM-8 to FP-1):

Part of Lot 2, Certified Survey Map No. 14636, as recorded in Volume 101 on Pages 233-234 of Certified Survey Maps of Dane County, located in the Southwest ¼ of the Southwest ¼, Section 36, T7N, R11E, Town of Cottage Grove, Dane County, Wisconsin, described as follows: Commencing at the Southwest Corner of said Section 36; thence S89°46'12"E, 288.88 feet along the South line of said Southwest ¼; thence N00°08'03"E, 359.00 feet to the point of beginning; thence continuing N00°08'03"E, 150.73 feet; thence S89°46'12"E, 854.58 feet; thence S00°08'03"W, 476.72 feet; thence N89°46'13"W, 514.57 feet along the North right-of-way line of Schadel Road; thence N00°10'16"E, 326.87 feet; thence N89°54'58"W, 340.23 feet to the point of beginning; Containing 296,371 square feet, or 6.804 acres.

Description (RM-8 to RR-2):

Part of Lot 2, Certified Survey Map No. 14636, as recorded in Volume 101 on Pages 233-234 of Certified Survey Maps of Dane County, located in the Southwest ¼ of the Southwest ¼, Section 36, T7N, R11E, Town of Cottage Grove, Dane County, Wisconsin, described as follows: Commencing at the Southwest Corner of said Section 36; thence S89°46'12"E, 294.61 feet along the South line of said Southwest ¼; thence N00°10'16"E, 33.00 feet to the North right-of-way line of Schadel Road and the point of beginning; thence continuing N00°10'16"E, 326.17 feet; thence S89°54'58"E, 274.26 feet; thence S00°10'26"W, 326.87 feet to said right-of-way line; thence N89°46'12"W, 274.25 feet along said right-of-way line to the point of beginning; Containing 89,549 square feet, or 2.056 acres.

Description (RM-8 to RR-1):

Part of Lot 2, Certified Survey Map No. 14636, as recorded in Volume 101 on Pages 233-234 of Certified Survey Maps of Dane County, located in the Southwest ¼ of the Southwest ¼, Section 36, T7N, R11E, Town of Cottage Grove, Dane County, Wisconsin, described as follows: Commencing at the Southwest Corner of said Section 36; thence S89°46'12"E, 228.88 feet along the South line of said Southwest ¼; thence N00°08'03"E, 33.00 feet to the North right-of-way line of Schadel Road and the point of beginning; thence continuing N00°08'03"E, 325.99 feet; thence S89°54'58"E, 65.97 feet; thence S00°10'16"W, 326.17 feet; thence N89°46'13"W, 65.76 feet along said right-of-way line to the point of beginning; Containing 21,477 square feet, or 0.493 acres.

Description (RR-4 to RR-1):

Part of Lot 1, Certified Survey Map No. 14636, as recorded in Volume 101 on Pages 233-234 of Certified Survey Maps of Dane County, located in the Southwest ¼ of the Southwest ¼, Section 36, T7N, R11E, Town of Cottage Grove, Dane County, Wisconsin, described as follows: Commencing at the Southwest Corner of said Section 36; thence S89°46'12"E, 150.00 feet along the South line of said Southwest ¼; thence N44°49'04"W, 46.71 feet to the North right-of-way line of Schadel Road and the point of beginning; thence N44°49'04"W, 108.98 feet; thence N00°08'03"E, 248.52 feet along the East right-of-way line of County Highway BN; thence S89°54'58"E, 188.88 feet; thence S00°08'02"W, 325.99 feet; thence N89°46'13"W, 111.88 feet along said North right-of-way line to the point of beginning; Containing 58,564 square feet, or 1.344 acres.