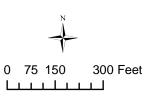
Dane County Rezone Petition]	Application Date Petition Nu			
			ľ	03/26/2022			
				Public Hearing Date	DCPREZ-2022-118	337	
				06/28/2022			
ОИ	NER INFORMATIO	NC		AC	GENT INFORMATION		
OWNER NAME BALLWEG LIVING T	RUST	PHONE (with Code) (608) 516	A	GENT NAME	PHONE (w Code) (608) 57		
BILLING ADDRESS (Number 7614 RAULS RD	r & Street)			ADDRESS (Number & Street) 7614 RAULS ROAD			
(City, State, Zip) DANE, WI 53529				(City, State, Zip) Dane, WI 53529			
E-MAIL ADDRESS ballwega@tds.net				MAIL ADDRESS allwega@tds.net			
ADDRESS/LO	OCATION 1	AD	DRESS/LC	DCATION 2	ADDRESS/LOCATIO	N 3	
ADDRESS OR LOCA	TION OF REZONE	ADDRES	ADDRESS OR LOCATION OF REZONE		ADDRESS OR LOCATION OF REZONE		
7462 Rauls Road							
TOWNSHIP DANE	SECTION 32	TOWNSHIP		SECTION	TOWNSHIP SEC	TION	
PARCEL NUMBE	RS INVOLVED	PAR		RS INVOLVED	PARCEL NUMBERS INVOL	VED	
0908-324-	-9001-6						
		RE	EASON FOR	REZONE			
SEPARATING EXIS	TING RESIDENCE	FROM FAI	RMLAND				
FR	OM DISTRICT:			TO DI	STRICT:	ACRES	
FP-35 Farmland Preservation District			RR-2 Rural Residential District 2.3				
C.S.M REQUIRED?	PLAT REQUIRED?		STRICTION JIRED?	INSPECTOR'S INITIALS	SIGNATURE:(Owner or Agent)	1	
🗹 Yes 🗌 No	🗌 Yes 🛛 No	Yes	🗹 No	RWL1			
Applicant Initials	Applicant Initials	_ Applicant Initi	ials		PRINT NAME:		
					DATE:		

Form Version 04.00.00

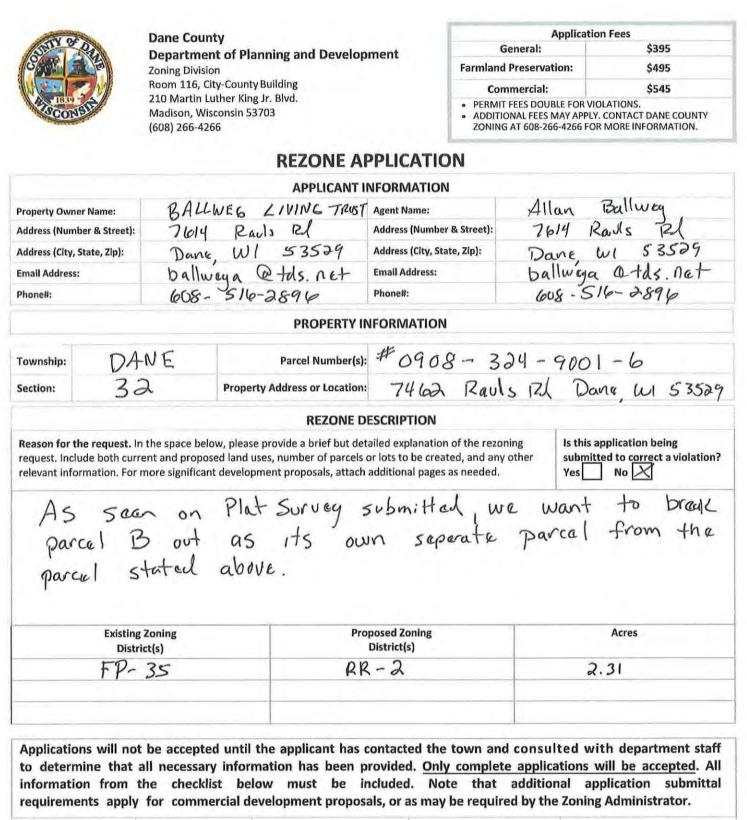


Legend

Wetland	Significant Soils		
Floodplain		Class 1	
		Class 2	



Petition 11837 BALLWEG LIVING TRUST

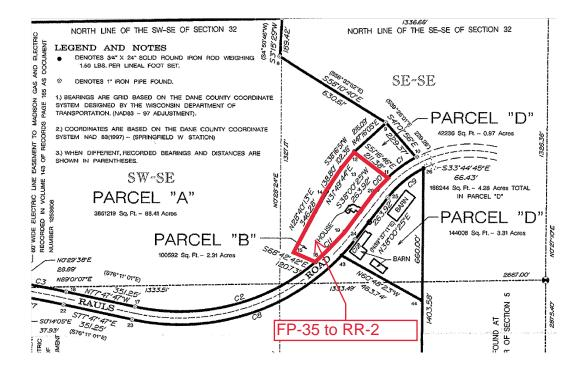


proposed property	Legal description	 Information for	Pre-application	Application fee (non-
	of zoning	commercial development	consultation with town	refundable), payable to
	boundaries	(if applicable)	and department staff	the Dane County Treasurer

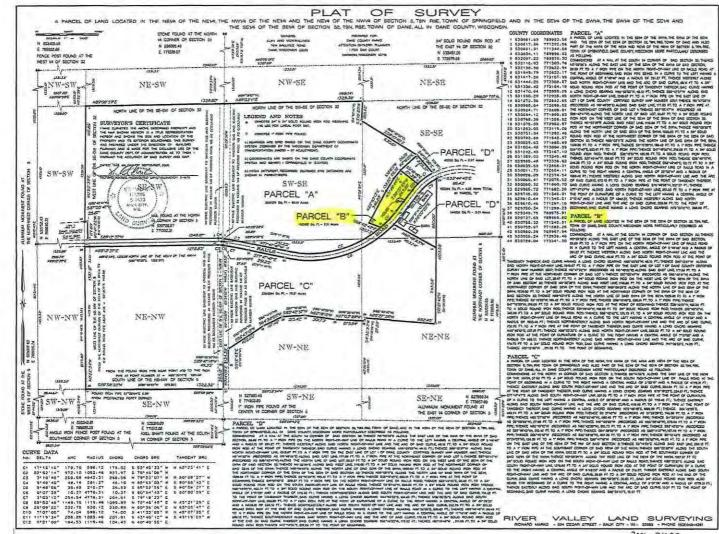
I certify by my signature that all information provided with this application is true and correct to the best of my knowledge and understand that submittal of false or incorrect information may be grounds for denial. Permission is hereby granted for Department staff to access the property if necessary to collect information as part of the review of this application. Any agent signing below verifies that he/she has the consent of the owner to file the application.

Owner/Agent Signature Allen Ballwey

Date 3-16-22



10	38	529349.75	769975.91	PARCEL "B"
2	39	530737.69	769966.80	
8	40	530755.32	771245.51	A PARCEL OF LAND LOCATED IN THE SE1/4 OF THE SE1/4 OF SECTION 32, T9N, R8E,
	41	530752.67	771282.25	TOWN OF DANE, DANE COUNTY, WISCONSIN MORE PARTICULARLY DESCRIBED AS
	42	530980.39	769967.94	FOLLOWS:
1	43	530955.24	772936.46	COMMENCING AT A NAIL AT THE SOUTH 1/4 CORNER OF SAID SECTION 32; THENCE
	44	530729.04	773341.30	N0*29'38"E ALONG THE EAST LINE OF THE SE14 OF THE SW14 OF SAID SECTION, 28.89 FT, TO A 1" IRON PIPE ON THE NORTH RIGHT-OF-WAY LINE OF RAULS ROAD
675.40				IN A CURVE TO THE LEFT HAVING A CENTRAL ANGLE OF 9*48'40" AND A RADIUS OF 281.27 FT; THENCE WESTERLY ALONG SAD NORTH RIGHT-OF-WAY LINE AND THE
5				ARC OF SAID CURVE, 48.16 FT. TO A 3/4" SOLID ROUND IRON ROD AT THE POINT OF
Q	TAN	GENCY THEREOF	SAID CURVE HA	WING A LONG CHORD BEARING N85°53'03"W, 48,10 FT.; THENCE S89°12'37"W ALONG
	SAID	NORTH RIGHT-	-OF-WAY LINE, 124	48.67 FT. TO A 1" IRON PIPE ON THE EAST LINE OF LOT 1 OF DANE COUNTY CERTIFIED
				NO*47'22"W (RECORDED AS NO *49'35"E) ALONG SAID EAST LINE, 177.60 FT. TO A
	1" IR	ION PIPE AT THI	E NORTHEAST CO	DRNER OF SAID LOT 1; THENCE \$87°05'47*W (RECORDED AS \$88°42'41"W) ALONG THE
	NOR	ATH LINE OF SAI	ID LOT, 25.67 FT.	TO A 34" SOLID ROUND IRON ROD ON THE WEST LINE OF THE SE1/4 OF THE SW1/4
	OF	SAID SECTION 3	2; THENCE NOº22	'39"E ALONG SAID WEST LINE, 1116.86 FT. TO A 3/4" SOLID ROUND IRON ROD AT THE
	NOR	THWEST CORNE	R OF SAID SE1/4	OF THE SWIV4; THENCE N89º08'59'E ALONG THE NORTH LINE OF SAID SE14 OF THE
	2000			OUND IRON ROD AT THE NORTHWEST CORNER OF THE SW1/4 OF THE SE1/4 OF
	SAID	SECTION 32; TI	HENCE N89 *03'11"	'E ALONG THE NORTH LINE OF SAID SWI4 OF THE SEI14, 1329.36 FT. TO A 1' IRON
	PIPE	THENCE S3º15	29"W, 189.42 FT. TO	D A 1" IRON PIPE; THENCE 858 "10'40"E, 630.61 FT. TO A 1" IRON PIPE; THENCE
	S47°	16'05 W, 216.09 F	T.TO A 34 SOL	ID ROUND IRON ROD AT THE POINT OF BEGINNING; THENCE \$38*16'51"W, 102.36 FT.
	TO	A SOUD ROUND	IRON ROD; THE	NCE \$31º49'44"W, 138.80 FT. TO 34" SOLID ROUND IRON ROD; THENCE \$28°40'13"W,
	346.2	28 FT. TO A 3/4"	SOLID ROUND I	RON ROD; THENCE \$68'42'42"E, 120.73 FT. TO A 34" SOLID ROUND IRON ROD ON THE
	NOR	TH RIGHT-OF-W	AY LINE OF RAU	LS ROAD IN A CURVE TO THE LEFT HAVING A CENTRAL ANGLE OF 11*19'34" AND A
	RAD	US OF 1053.46 F	FT.; THENCE NOR	THEASTERLY ALONG SAID NORTH RIGHT-OF-WAY LINE AND THE ARC OF SAID CURVE,
	208.2	25 FT. TO A 1" IF	RON PIPE AT THE	E POINT OF TANGENCY THEREOF, SAID CURVE HAVING A LONG CHORD BEARING
	N43°	40'12"E, 207,91 FT	T.; THENCE N38"0	0'25"E ALONG SAID NORTH RIGHT-OF-WAY LINE, 263,92 FT. TO A 34" SOLID ROUND
	IRON	N ROD AT THE	POINT OF CURVA	TURE OF A CURVE TO THE RIGHT HAVING A CENTRAL ANGLE OF 7"0700" AND A
	RAD	IUS OF 596.12; T	HENCE NORTHEA	STERLY ALONG SAID NORTH RIGHT-OF-WAY LINE AND THE ARC OF SAID CURVE,
	179.7	70 FT. TO A 34"		RON ROD, SAID CURVE HAVING A LONG CHORD BEARING N411"33'55"E, 74.00 FT;
			SOLID ROUND IF	
	THE	NCE N51"16"46"W		THE POINT OF BEGINNING,



The set of A 1' INCH

2006-01298