Dane County Rezone Petition

 Application Date
 Petition Number

 08/02/2022
 DCPREZ-2022-11888


 10/25/2022
 DCPREZ-2022-11888


OW	NER INFORMATIO	N		AGENT INFORMATION			
OWNER NAME OREGON, TOWN C	F	PHONE (with Code) (608) 835	lт	AGENT NAME TALARCZYK LAND SURVEYS PHONE (with Area Code) (608) 527-52			
BILLING ADDRESS (Numbe	r & Street)			ADDRESS (Number & Street) 517 2ND AVENUE			
(City, State, Zip) OREGON, WI 53575	5			City, State, Zip) Iew Glarus, WI 535	74		
E-MAIL ADDRESS jhanson@town.oreg	on.wi.us			-MAIL ADDRESS ob@talarczyksurve	ys.com		
ADDRESS/L	OCATION 1	AD	DRESS/LC	DCATION 2	ADDRESS/LC	OCATION 3	
ADDRESS OR LOCA	TION OF REZONE	ADDRES	S OR LOCAT	ION OF REZONE	ADDRESS OR LOCAT	ION OF REZONE	
East of 5900 County	Hwy A						
TOWNSHIP OREGON	SECTION TO	OWNSHIP		SECTION	TOWNSHIP	SECTION	
PARCEL NUMBE	RS INVOLVED	PARC	CEL NUMBER	RS INVOLVED	PARCEL NUMBER	RS INVOLVED	
0509-192	-8500-0		0509-201-	8230-5	0509-201-	8860-3	
0509-201	-8690-9						
		RE	ASON FOR	R REZONE			
FR	OM DISTRICT:			TO DISTRICT: ACRE			
RM-16 Rural Mixed-	Use District		RR-1 Rural Residential District			0.24	
C.S.M REQUIRED?	PLAT REQUIRED?		STRICTION JIRED?	INSPECTOR'S INITIALS	SIGNATURE:(Owner o	r Agent)	
☑ Yes ☐ No	Yes 🗹 No	Yes	☑ No	RUH1			
Applicant Initials	Applicant Initials	Applicant Initi	als		PRINT NAME:		
	CIATED WITH CSM ERTY CONTAINS ST			ANTY DEED			
					DATE:		

Form Version 04.00.00



Legend





Petition 11888 OREGON, TOWN OF



Dane County Department of Planning and Development

Zoning Division Room 116, City-County Building 210 Martin Luther King Jr. Blvd. Madison, Wisconsin 53703 (608) 266-4266

Application	Fees
General:	\$395
Farmland Preservation:	\$495
Commercial:	\$545

ADDITIONAL FEES MAY APPLY. CONTACT DANE COUNTY ZONING AT 608-266-4266 FOR MORE INFORMATION.

7/27/22

			APPLICANT II	NFORMATION		
Property Ow	ner Name:	Town of Oregor		Agent Name:	Robert Ta	ılarczyk
Address (Nur	mber & Street):	1138 Union Roa	d	Address (Number & Street):	517 2nd A	Avenue
Address (City	, State, Zip):	Oregon, WI 535	75	Address (City, State, Zip):	New Glar	us, WI 53574
Email Addres	mail Address: jhanson@town.oregon.wi.us		oregon.wi.us	Email Address:	bob@tala	rczyksurveys.com
Phone#:		608-835-3200		Phone#:	608-527-5	5216
			PROPERTY IN	IFORMATION		
Township:	Oregon		Parcel Number(s):	042/0509-201-8601-0		
Section:	20	Pr	operty Address or Location:	C.T.H. A, Oregon, WI		
			REZONE DE	SCRIPTION		
request. Inc	clude both curr	ent and proposed la	lease provide a brief but deta nd uses, number of parcels o elopment proposals, attach a	or lots to be created, and a	ny other	Is this application being submitted to correct a violation? Yes No
This 25' st	rip of land w	as conveyed by	Robert and Christine Dicheir cemetery. This 25'			4433579 to the Town of ne.
This 25' st	rip of land w r the purpos	as conveyed by es of expanding	heir cemetery. This 25	strip was not rezoned		ne.
This 25' st	rip of land w	as conveyed by es of expanding Zoning	heir cemetery. This 25			
This 25' st	rip of land w r the purpose	as conveyed by es of expanding Zoning ict(s)	heir cemetery. This 25	strip was not rezoned		ne.

Department staff to access the property if necessary to collect information as part of the review of this application. Any

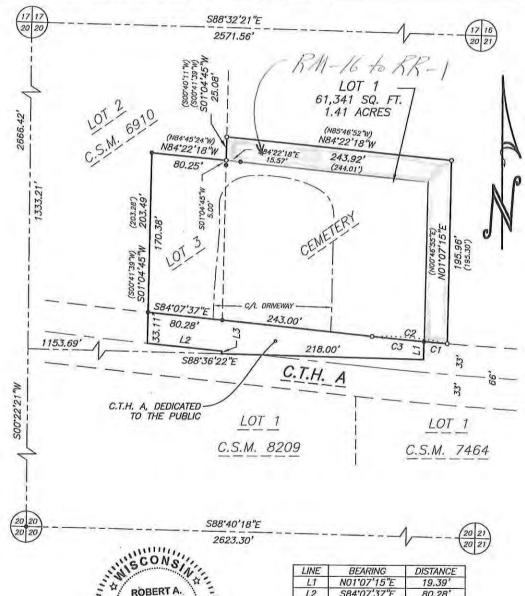
agent signing below verifies that he/she has the consent of the owner to file the application.

Owner/Agent Signature_

SURVEY MAP NO.

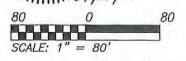
Lot 3 of Certified Survey Map 6910 (Vol. 34, Pages 247-249) in the Northwest 1/4 of the Northeast 1/4 and other lands in the Northwest and Northeast 1/4s of the Northeast 1/4 of Section 20, Town 5 North, Range 9 East, Town of Oregon, Dane County, Wisconsin.

CURVE	RADIUS	ARC	DELTA ANGLE	CHORD	CH. BEARING	TAN. BEARING-IN	TAN. BEARING-OUT
C1	3787.00'	25,08'	0'22'46"	25.08'	S85*09'50"E	S84'58'27"E	
				(25,01')			
C2	3787.00'	81.08'	1'13'36"	81.08'	S84'44'25"E		S85'21'13"E
C3	3787.00'	56.00'	0.50.50"	56.00'	S84'33'02"E		



PREPARED FOR: Town of Oregon 1138 Union Road Oregon, WI 53575 (608) 835-3200

JOB NO. 2120. 21231 POINTS 21231 DRWG, 21231_1 DRAWN BY



SHEET 1 OF 3

TALARCZYK

S-2323

NEW GLARU

DISTANCE 19.39' N01'07'15"E LI S84'07'37"E L2 80.28 (S84'30'43"E) S01'04'45"W 2.94 L3 (S00'41'39"W)

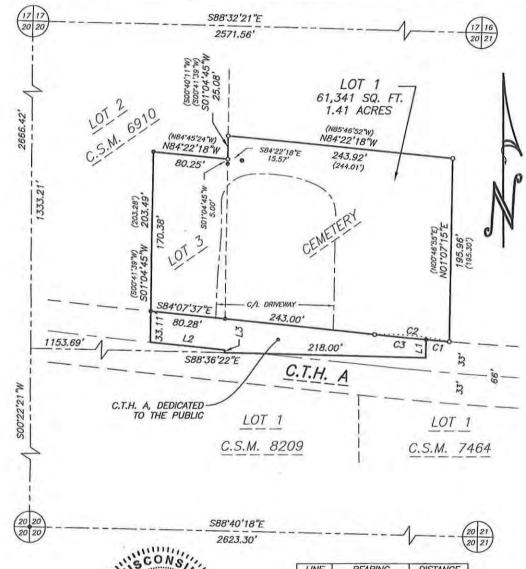
LAND SURVEYSILE

517 2nd Avenue New Glarus, WI 53574 608-527-5216 www.talarczyksurveys.com

CERTIFIED SURVEY MAP NO.

Lot 3 of Certified Survey Map 6910 (Vol. 34, Pages 247—249) in the Northwest 1/4 of the Northeast 1/4 and other lands in the Northwest and Northeast 1/4s of the Northeast 1/4 of Section 20, Town 5 North, Range 9 East, Town of Oregon, Dane County, Wisconsin.

CURVE	RADIUS	ARC	DELTA ANGLE	CHORD	CH. BEARING	TAN. BEARING-IN	TAN. BEARING-OUT
C1	3787.00'	25.08'	0'22'46"	25.08	S85'09'50"E	S84'58'27"E	
				(25.01')			
C2	3787.00'	81.08'	1'13'36"	81.08	S84'44'25"E		S85'21'13"E
C3	3787.00'	56.00'	0'50'50"	56.00'	S84'33'02"E		



PREPARED FOR: Town of Oregon 1138 Union Road Oregon, WI 53575 (608) 835-3200

JOB NO.	21231
POINTS	21231
DRWG.	21231_1
DRAWN .	BY MST

ROBERT A.
TALARCZYK
S-2323
NEW GLABUS
WIS
WOOD STRVE 07/06/22

SCALE: 1" = 80

LINE	BEARING	DISTANCE
L1	N01'07'15"E	19.39'
L2	S84'07'37"E	80.28
	(S84'30'43"E)	
L3	S01'04'45"W	2.94
	(S00'41'39"W)	

TALARCZYK

LAND SURVEYS LLC 517 2nd Avenue New Glarus, WI 53574 608-527-5216

www.talarczyksurveys.com

SHEET 1 OF 3

80

CERTIFIED SURVEY MAP NO.

Lot 3 of Certified Survey Map 6910 (Vol. 34, Pages 247–249) in the Northwest 1/4 of the Northeast 1/4 and other lands in the Northwest and Northeast 1/4s of the Northeast 1/4 of Section 20, Town 5 North, Range 9 East, Town of Oregon, Dane County, Wisconsin, bounded and described as follows: Commencing at the North 1/4 corner of said Section 20; thence S00'22'21"W, 1333.21' to the Southwest corner of the North 1/2 of the Northeast 1/4 of Section 20; thence S88'36'22"E along the South line of the North 1/2 of the Northeast 1/4 of Section 20, 1153.69' to the point of beginning; thence S88'36'22"E, 218.00'; thence N01'07'15"E, 19.39' to the Northerly right of way line of County Trunk Highway 4; thence Southeasterly, 25.08' along said Northerly right of way line and the arc of a curve to the left whose radius is 3787.00' and whose chord bears S85'09'50"E, 25.08'; thence N01'07'15"E, 195.96'; thence N84'22'18"W, 243.92'; thence S01'04'45"W, 25.08'; thence N84'22'18"W, 80.25'; thence S01'04'45"W, 203.49' to the centerline of County Trunk Highway A; thence S84'07'37"E along said centerline 80.28'; thence S01'04'45"W, 2.94' to the point of beginning; subject to a public road right of way as shown and to any and all easements of record.

I hereby certify that this survey is in compliance with Section 236.34 of the Wis. Statutes and the subdivision regulations of the Town of Oregon, and that I have surveyed, monumented, and mapped the lands described hereon, and that this map is a correct representation thereof in accordance with the information provided.

July 6, 2022



Robert A. Talglozyk, P.L.S.

NOTES:

1.) Bearings are referenced to the Wisconsin County Coordinate System, Dane County Zone, NAD83 (2011), in which the West line of the Northeast 1/4 of Section 20 bears S00°22'21"W.

2.) Recorded data, when different than measured, is shown in parenthesis.

3.) All PLSS witness monuments were found and verified.

4.) This survey prepared to facilitate the combination of separate parcels of common ownership,

LEGEND:

Cast aluminum monument found

Brass monument found

e 1" iron pipe found

o 3/4" x 24" solid round iron rod set, weighing 1.50 lbs per lineal foot



517 2nd Avenue New Glarus, WI 53574 608-527-5216 www.talarczyksurveys.com

JOB NO. 21231
POINTS 21231
DRWG. 21231_1
DRAWN BY MST

CERTIFIED SURV	$EY MAP_{NO}$
Lot 3 of Certified Survey Map 6910 (Vol. 34, Pages 2 1/4 and other lands in the Northwest and Northeast 5 North, Range 9 East, Town of Oregon, Dane County	247—249) in the Northwest 1/4 of the Northeas 1/4s of the Northeast 1/4 of Section 20, Town
OWNER'S CERTIFICATE OF DEDICATION: As authorized representative of the Town of Oregon, or Board caused the land described on this Certified Sur dedicated as represented hereon. I also certify that th Wisconsin Statutes or S.75.17(1)(a), Dane County Code for approval or objection: Town of Oregon, Dane Coun	vey Map to be surveyed, combined, mapped and his map is required by s.236.10 or s.236.12 e of Ordinances to be submitted to the followin
WITNESS the hand and seal of said owner this In the presence of:	_ day of, 20
STATE OF WISCONSIN)	Jennifer Hanson, Clerk Town of Oregon
COLUMN CC	
Personally came before me this day of named Jennifer Hanson, authorized representative of to same person who executed the foregoing instrument of	he Town of Oregon, to me known to be the and acknowledged the same.
	My commission expires
TOWNSHIP APPROVAL: This Certified Survey Map and t for recording this day of	
tor recording this day or	zo by the fown of Oregon.
	Town Clerk
COUNTY APPROVAL: Approved for recording per Dane action of by	
	Authorized Representative
REGISTER OF DEEDS CERTIFICATE: Received for record	
20 at o'clock,M., and reco	rded in Vol of Certified Survey
Maps of Dane Co., on Pages	

Kristi Chlebowski, Register of Deeds



517 2nd Avenue New Glarus, WI 53574 608-527-5216 www.talarczyksurveys.com

JOB NO. 21231 POINTS 21231 DRWG. 21231_1 DRAWN BY MST

SHEET 3 OF 3

ROBERT A. TALARCZYK S-2323 NEW GLARUS W.S.

State Bar of Wisconsin Form 1 - 2003

WARRANTY DEED

* 4	4 3	3 5 7 COUNTY	8	1 *

REGISTER OF DEEDS

Document Number

Document Name

THIS DEED, made between ROBERT T. DICKE and	CHRISTINE		DOCUMEN	IT #
M. DICKE		12-	44335	70
	ther one or more),		44000	110
and TOWN OF OREGON, a body corporate and p	politic		05 (00 (0000	an eseri
, , , , , , , , , , , , , , , , , , ,		70 -	05/22/2008	01:00PM
("Grantee," when	ther one or more)		T F	0.00
0 6 1 11 21 2	4 6 11 1		Trans. Fee:	3.00
Grantor, for a valuable consideration, conveys to Grant			Exempt #:	
described real estate, together with the rents, profits, fi			Rec. Fee:	11.00
appurtenant interests, in DANE	County, State of		Pages:	1
Wisconsin ("Property") (if more space is needed, please attached a parcel of land located in the N 1/2 of			r dgco ,	
of Section 20, T5N, R9E, in the Town of C		4		
County, Wisconsin, being more particularly		Recording Area		
as follows:		Name and Return Address		
Commencing at the NE corner of said Secti	on 20;	Lawrence E. Bec	hlor	
thence S.1° 41' 57" E, 1,330.10 feet; the		Murphy Desmond		
20' 52" (E) 1,202.46 feet to the point of		P.O. Box 2038	5.0.	
thence N 0° 46' 55" E, 195.30 feet; thence		Madison, WI 537	01-2038	
52" W, 244.01 feet; thence S 00° 40' 11"	W, 25.08			
feet; thence S 84° 46' 52" E, 218.89 feet		200		
00° 46' 55" W, 171.35 feet; thence S 87°	20' 52" E,	Part of 042-0509-201-86	00-7	
25.01 feet to the point of beginning.			cation Number (PIN))
		This is not h		
		(is) (is not)	omeotedd propert	., .
Grantor warrants that the title to the Property is good, indefe	scible in fee cimpl		ncumbrances eve	ent:
municipal & zoning ordinances & agreement	7			
the distribution of utility & municipal s				
& covenants, general taxes levied in the		그렇게 하고 있다. 그리고 하는데 그렇게 되었다. 그런 그리고 있는데 그 부득하는데 하다.	use lescrit	CIONS
	1001 01 0100	1	2	
Dated May 12, 2008	- /	1/1/1/1/1/1/1/1/1/1/1/1/1/1/1/1/1/1/1/		
	(SEAL)			(ODAL)
*	* ROBE	RT T. DICKE		(SEAL)
	~ ~ ~		٨	_
	(SEAL)	red Menita	cko;	(SEAL)
*	* CHRI	STINE M. DICKE		(
AUTHENTICATION		ACKNOWLI	EDGMENT	
Page TO				
Signature(s) ROBERT T. DICKE AND	STATE	OF WISCONSIN)	
CHRISTINE M. DICKE	2	DANIEL C) SS.	
authenticated on 12 2008	Davagnal		COUNTY)	
Carly you		ly came before me on _ e-named Robert T.	Dicke	N
* Townshow M. Showy		ristine M. Dicke		
TITLE MEMBER STATE BAR OF WISCONSDI		known to be the per		cuted the
(If not,		g instrument and acknow		
authorized by Wis. Stat. § 706.06)				
THIS INSTRUMENT DRAFTED BY:				
	*			
Attorney Lawrence E. Bechler		ublic, State of Wisconsi		
Murphy Desmond S.C.		mission (is permanent) (expires:)
(Signatures may be authenticat NOTE: THIS IS A STANDARD FORM. ANY MODIFI WARRANTY DEED STATE B	ted or acknowledged. ICATIONS TO THIS BAR OF WISCONSIN	FORM SHOULD BE CLEA		IM No. 1-2003

MAZLAZUY

*Type name below signatures.

Murphy & Desmond, S. C. 2 East Miffin, Suite 800Madision, WI 53703
Phone: Fax:
ZipForm User Produced with ZipForm by RE FormsNet, LLC 18025 Fifteen Mile Road, Clinton Township, Michigan 48035
www.zipform.com

Town of Oregon Rezone 0.24 acres from RM-16 to RR-1

That part of the Northeast and Northwest 1/4s of the Northeast ¼ of Section 20, Town 5 North, Range 9 East, Town of Oregon, Dane County, Wisconsin, bounded and described as follows:

Commencing at the Northeast corner of said Section 20; thence S00°44′36″E, 1330.92′ to the Southeast corner of the Northeast 1/4 of the Northeast ¼ of Section 20; thence N88°36′22″W along the South line of the Northeast 1/4 of the Northeast ¼ of Section 20, 1225.73′; thence N01°07′15″E, 19.39′ to the Northerly right of way line of C.T.H. A and the point of beginning; thence N01°07′15″E, 171.23′; thence N84°22′18″W, 218.82′; thence N01°04′45″E, 25.08′; thence S84°22′18″E, 243.92′; thence S01°07′15″W, 195.96′ to the Northerly right of way line of C.T.H. A; thence Northwesterly, 25.08′ along said right of way line and the arc of a curve to the right whose radius is 3787.00′ and whose chord bears N85°09′50″W, 25.08′ to the point of beginning.