## **Dane County Rezone Petition**

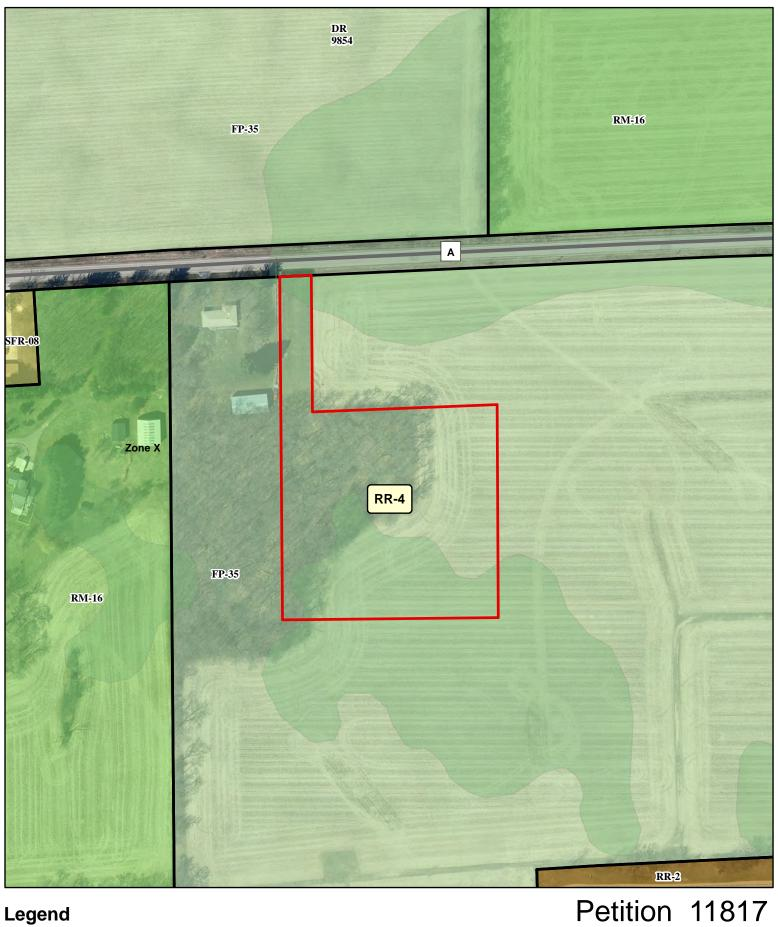
 Application Date
 Petition Number

 02/10/2022
 DCPREZ-2022-11817

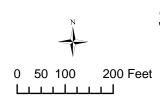
 05/10/2022
 DCPREZ-2022-11817

ON	VNER INFORMATIO	N	AGENT INFORMATION				
OWNER NAME SHOLTS SURVIVOI	PHONE (with Area Code)		GENT NAME /ISCONSIN MAPPI	NG LLC	PHONE (with Area Code) (608) 764-5602		
BILLING ADDRESS (Numbe 4549 COUNTY HIGI		•	ADDRESS (Number & Street) 306 WEST QUARRY STREET				
(City, State, Zip) OREGON, WI 53575	5			city, State, Zip) eerfield, WI 53531			
E-MAIL ADDRESS kels.bailey17@gmai	l.com		E-MAIL ADDRESS wismapping@charter.net				
ADDRESS/L	OCATION 1	AD	DDRESS/LOCATION 2 ADDRESS/LOCATI			OCATION 3	
ADDRESS OR LOCA	TION OF REZONE	ADDRESS OR LOCATION OF REZONE			ADDRESS OR LOCATION OF REZONE		
East of 4549 County	Hwy A						
TOWNSHIP RUTLAND	SECTION T	OWNSHIP		SECTION	TOWNSHIP	SECTION	
PARCEL NUMBE	RS INVOLVED	PARCEL NUMBERS INVOLVED			PARCEL NUMBE	PARCEL NUMBERS INVOLVED	
0510-184	-8002-0						
		RE	ASON FOR	REZONE			
FP-35 Farmland Pre	OM DISTRICT:		TO DISTRICT:  RR-4 Rural Residential District			5.0	
rr-33 raiiiilaliu rie	RR-4 Rurai		ai Residentiai Distric	J.	5.0		
C.S.M REQUIRED?	PLAT REQUIRED?		STRICTION JIRED?	INSPECTOR'S INITIALS	SIGNATURE:(Owner of	or Agent)	
☑ Yes ☐ No	Yes No	Yes	☑ No	RWL1			
Applicant Initials COMMENTS: APPL ACCESS	Applicant Initials	Applicant Initi	UNTY HIGHWAY	PRINT NAME:			
ACCESS					DATE:		

Form Version 04.00.00







Petition 11817 SHOLTS SURVIVORS TR, JOYCE M



## **Dane County Department of Planning and Development**

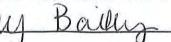
Zoning Division Room 116, City-County Building 210 Martin Luther King Jr. Blvd. Madison, Wisconsin 53703 (608) 266-4266

Application	Fees
General:	\$395
Farmland Preservation:	\$495
Commercial:	\$545

			REZONE A	LICATION			
			APPLICANT I	NFORMATION		7	
Property Owner Name: Sholts Survivors Trust		Trust	Agent Name:	Wisconsin Mapping LLC			
Address (Number & Street): 4549 County Highway		hway A	Address (Number & Street):	306 W. Q	uarry St.		
Address (City, State, Zip): Oregon, WI. 53575		75	Address (City, State, Zip):	Deerfield, Wl. 53531			
Email Address: kels.bailey17@gmail.d		mail.com	om Email Address:		wismapping@charter.net		
Phone#:			Phone#:		608-764-5602		
			PROPERTY II	NFORMATION			
ownship:	Rutland Parcel Number(s): 0510-184-8002-0						
ection:	18	Prop	perty Address or Location:	NE 1/4 - SE 1/4			
			REZONE D	ESCRIPTION			
		the space below ple		ailed explanation of the re	Charles and the control of the contr	Is this application being submitted to correct a violation?	
equest. Inc elevant inf	lude both curr ormation. For	ent and proposed lan	A STATE OF THE STA	additional pages as needed		Yes No	
equest. Inc elevant inf	clude both curriormation. For a residential	ent and proposed lan more significant deve  lot for a new cons	structed home.	additional pages as needed		Yes No Acres	
equest. Inc elevant inf	clude both curr ormation. For a residential Existing Distr	ent and proposed lan more significant deve  lot for a new cons  Zoning  ict(s)	structed home.	additional pages as needed posed Zoning District(s)		Acres	
equest. Inc elevant inf	clude both curriormation. For a residential	ent and proposed lan more significant deve  lot for a new cons  Zoning  ict(s)	structed home.	posed Zoning District(s)			
Application	Existing Distr FP  ons will not mine that ion from to	ent and proposed lan more significant deve lot for a new constant deve lot for a new constant language lot	proposals, attach structed home.  Proposals attach structed home.	posed Zoning District(s) RR-2 RR-4  contacted the town a rovided. Only completed that	nd consu	Acres 5.0 Acres Ited with department staffations will be accepted. Al	

agent signing below verifies that he/she has the consent of the owner to file the application.

Owner/Agent Signature



PERMIT FEES DOUBLE FOR VIOLATIONS.
 ADDITIONAL FEES MAY APPLY, CONTACT DANE COUNTY ZONING AT 608-266-4266 FOR MORE INFORMATION.

## **Preliminary Certified Survey Map** Part of the NE 1/4 of the SE 1/4 of Section 18, Town 5 North, Range 10 East, Town of Rutland, Dane County, Wisconsin CENTER OF 2663.17 **SECTION 18** S86°32'20"W $\omega$ N86°32'20"E 66.1' 11 1035.50 **EAST 1/4** 0-/ CORNER, 33**SECTION 18** Commencing at the East 1/4 comer, Section 18; thence S86°32'20"W along the North 1/4 S00°28'23"E DOYLE MAP # 201 line, 1035.5 feet to the point of beginning; thence S00°28'23"E, 319.3 feet; thence N87°45'25"E, 385 feet; thence S00°18'56"E, 443.8 feet; thence S89°25'58"W, 449.5 feet; thence N00°28'23"W, 748.5 feet to the North 1/4 line; thence N86°32'20"E along said 1/4 line, 66.1 feet to the point of beginning. The above area containing 5.000 Acres or 217,839 square feet. N87°45'25"E 385' N00°28'23"W 748.5 LOT 1 CSM # 6032 Lot 1 5.000 Acres, or S00°18'56"E 217,839 Sq. Ft. Prepared for: Sholts Survivors Tr. 4549 County Highway A Oregon, WI. 53575 S89°25'58"W 449.5' Scale 1" = 100' PARCEL # 0510-184-8002-0

