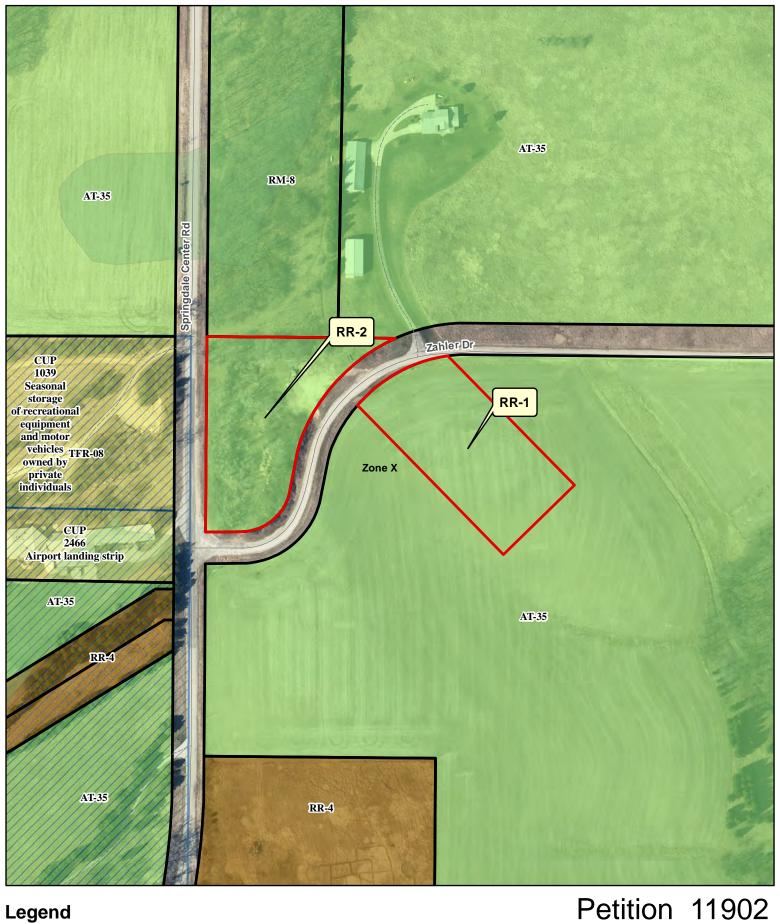
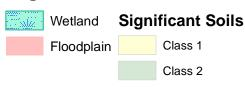
Dane County Rezone Petition

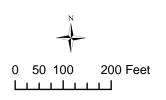
Application Date	Petition Number
09/07/2022	
Public Hearing Date	DCPREZ-2022-11902
11/15/2022	

OWNER INFORMATION				AGENT INFORMATION			
OWNER NAME STRIKE EAGLE LLO		PHONE (with Code) (920) 831	LISD PROFESSIONAL		IAL SERVICES	PHONE (with Area Code) (608) 848-5060	
BILLING ADDRESS (Number PO BOX 2719	r & Street)		ADDRESS (Number & Street) 161 HORIZON DRIVE			_	
(City, State, Zip) MADISON, WI 53701			(City, State, Zip) Verona, WI 53593				
E-MAIL ADDRESS				MAIL ADDRESS hn.krebs@jsdinc.	com		
ADDRESS/L	OCATION 1	AD	DRESS/LC	OCATION 2	ADDRESS/	LOCATION 3	
ADDRESS OR LOCA	TION OF REZONE	ADDRES	S OR LOCAT	ION OF REZONE	ADDRESS OR LOC	ATION OF REZONE	
West of 8712 Zahler	Drive						
TOWNSHIP SPRINGDALE		OWNSHIP		SECTION	TOWNSHIP	SECTION	
PARCEL NUMBE	RS INVOLVED	PAR	CEL NUMBER	RS INVOLVED	PARCEL NUMB	ERS INVOLVED	
0607-272	:-8501-0						
		RE	ASON FOR	REZONE			
FR	OM DISTRICT:			TO DI	STRICT:	ACRES	
AT-35 Agriculture Tı	ansition District		RR-2 Rural Residential District			2.026	
AT-35 Agriculture Transition District			RR-1 Rural Residential District		rict	1.974	
C.S.M REQUIRED?	PLAT REQUIRED?		STRICTION JIRED?	INSPECTOR'S INITIALS	SIGNATURE:(Owne	r or Agent)	
☑ Yes ☐ No	Yes 🗹 No	Yes	☑ No	RUH1			
Applicant Initials	Applicant Initials	Applicant Initi	als		PRINT NAME:		
					DATE:		

Form Version 04.00.00







STRIKE EAGLE LLC



Dane County Department of Planning and Development Zoning Division Room 116, City-County Building 210 Martin Luther King Jr. Blvd. Madison, Wisconsin 53703 (608) 266-4266

e control	
General:	\$395
Farmland Preservation:	\$495
Commercial:	\$545

ZONING AT 608-266-4266 FOR MORE INFORMATION.

			APPLICANTI	NFORMATION		
Property Ow	ner Name:	Strike Eagle, L	LC	Agent Name:	JSD Prof	essional Services, INC
Address (Nu	ddress (Number & Street): PO Box 2719		Address (Number & Street):	161 Horiz	zon Dr	
Address (City	y, State, Zip):	Madison, WI 5	3701	Address (City, State, Zip):	Verona, V	WI 53593
Email Addre	ss:			Email Address:	john.krebs@jsdinc.com	
Phone#:		920-831-6344		Phone#:	608-848-5060	
			PROPERTY IN	IFORMATION		
Township:	Springdale		Parcel Number(s):	054/0607-272-8501-0	ĺ	
Section:	27	P	roperty Address or Location:	NW QTR / NW QTR S	Section 27	
			REZONE D	ESCRIPTION		
			and uses, number of parcels of			submitted to correct a violation? Yes No
			residential use.	additional pages as needed		Tes NU
	lots created	and rezoned for	residential use.	posed Zoning		Acres
	lots created a	and rezoned for Zoning ict(s)	residential use.	posed Zoning		
	lots created a Existing Distri	zoning ict(s)	residential use.	posed Zoning District(s)		Acres

and understand that submittal of false or incorrect information may be grounds for denial. Permission is hereby granted for Department staff to access the property if necessary to collect information as part of the review of this application. Any agent signing below verifies that he/she has the consent of the owner to file the application.

Owner/Agent Signature

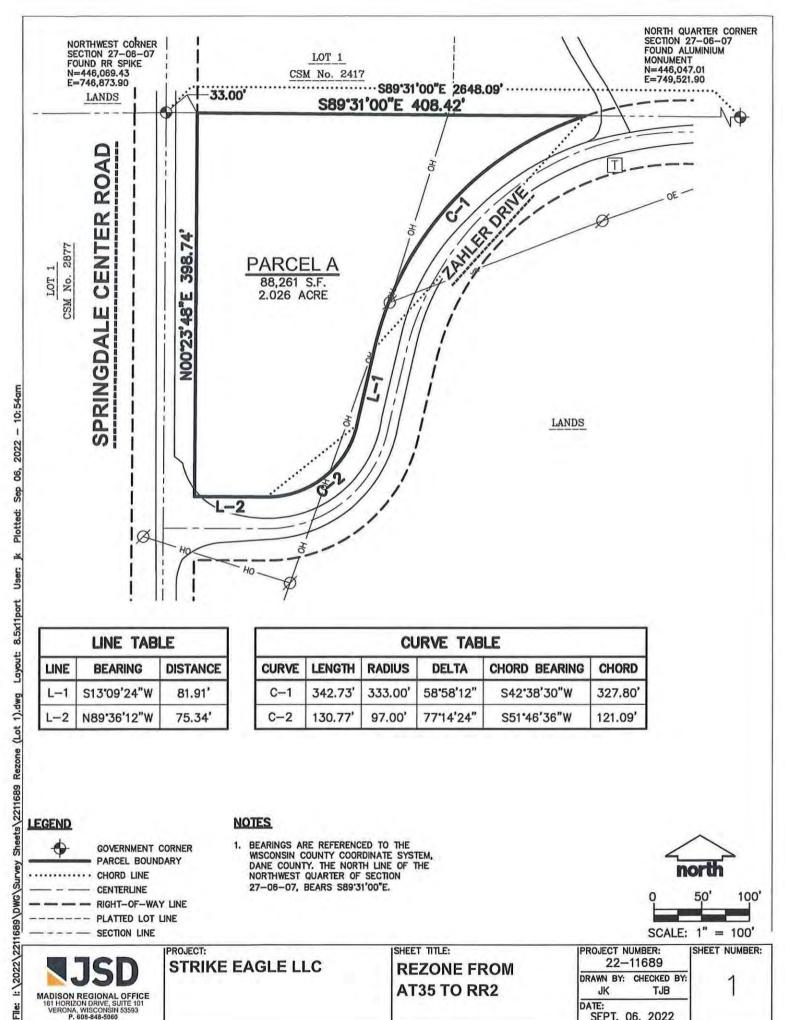


REZONE FROM AT35 TO RR2 Legal Description

Part of the Northwest Quarter of the Northwest Quarter of Section 27, Township 06 North, Range 07 East, Town of Springdale, Dane County, Wisconsin, more particularly described as follows:

Commencing at the Northwest Corner of Section 27, aforesaid; thence South 89 degrees 31 minutes 00 seconds East along the North line of the Northwest Quarter, aforesaid, 33.00 feet to the Easterly right-of-way line of Springdale Center Road and the Point of Beginning; thence continuing South 89 degrees 31 minutes 00 seconds East along said line, 408.42 feet to a point on the curving Northerly right-of-way line of Zahler Drive; thence Southwesterly 342.73 feet along an arc of a curve to the left, having a radius of 333.00 feet, the chord bears South 42 degrees 38 minutes 30 seconds West, 327.80 feet; thence South 13 degrees 09 minutes 24 seconds West, 81.91 feet to a point of curve; thence Southwesterly 130.77 feet along an arc of a curve to the right, having a radius of 97.00 feet; the chord bears South 51 degrees 46 minutes 36 seconds West, 121.09 feet; thence North 89 degrees 36 minutes 12 seconds West, 75.34 feet to the Easterly right-of-way line of Springdale Center Road; thence North 00 degrees 23 minutes 48 seconds East along said line, 398.74 feet to the Point of Beginning.

Said parcel contains 88,261 square feet or 2.026 acres.



LINE TABLE				
LINE	BEARING	DISTANCE		
L-1	S13°09'24"W	81.91'		
L-2	N89*36'12"W	75.34'		

CURVE TABLE						
CURVE	LENGTH	RADIUS	DELTA	CHORD BEARING	CHORD	
C-1	342.73'	333.00'	58'58'12"	S42'38'30"W	327.80	
C-2	130.77	97.00'	77'14'24"	S51*46'36"W	121.09'	

LEGEND

GOVERNMENT CORNER PARCEL BOUNDARY

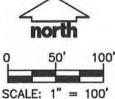
····· CHORD LINE

CENTERLINE RIGHT-OF-WAY LINE

PLATTED LOT LINE SECTION LINE

NOTES

BEARINGS ARE REFERENCED TO THE WISCONSIN COUNTY COORDINATE SYSTEM, DANE COUNTY. THE NORTH LINE OF THE NORTHWEST QUARTER OF SECTION 27-06-07, BEARS S89'31'00"E.





STRIKE EAGLE LLC

SHEET TITLE: REZONE FROM AT35 TO RR2

PROJECT N 22-	UMBER: 11689	SHEET NUMBER:
DRAWN BY: JK	CHECKED BY: TJB	1
DATE: SEPT. (06, 2022	

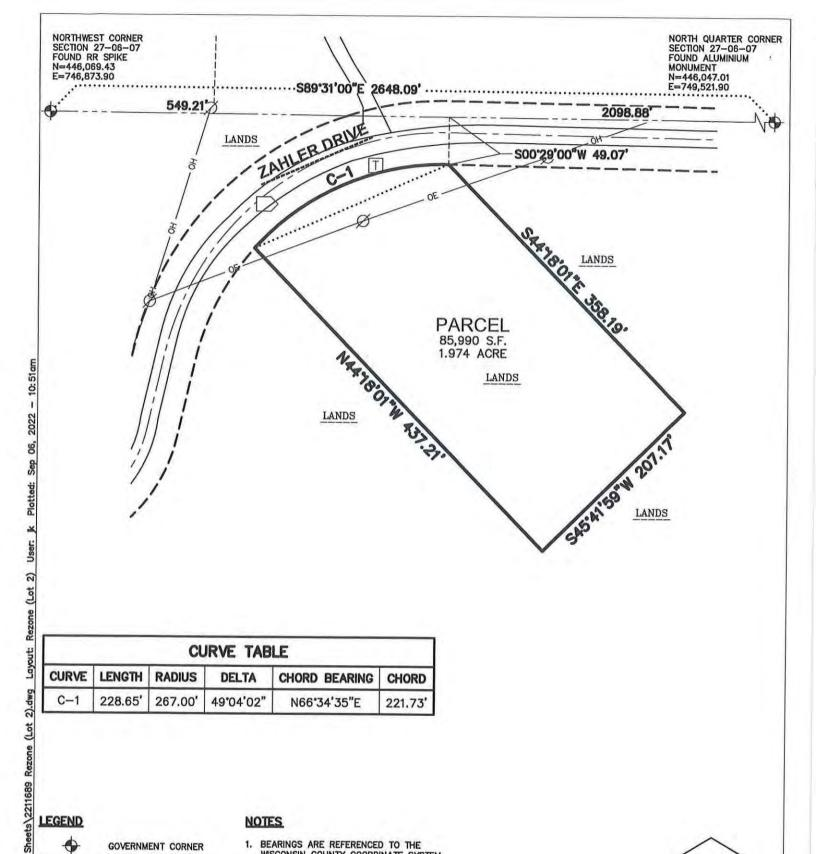


REZONE FROM AT35 TO RR1 Legal Description

Part of the Northwest Quarter of the Northwest Quarter of Section 27, Township 06 North, Range 07 East, Town of Springdale, Dane County, Wisconsin, more particularly described as follows:

Commencing at the Northwest Corner of Section 27, aforesaid; thence South 89 degrees 31 minutes 00 seconds East along the North line of the Northwest Quarter, aforesaid, 549.21 feet: thence South 00 degrees 29 minutes 00 seconds West, 49.07 feet to a point of curve on the Southerly right-of-way line of Zahler Drive, being the Point of Beginning; thence South 44 degrees 18 minutes 01 seconds East, 358.19 feet; thence South 45 degrees 41 minutes 59 seconds West, 207.17 feet; thence North 44 degrees 18 minutes 01 seconds West, 437.21 feet to a point on the curving Southerly right-of-way line of Zahler Drive; thence Northeasterly 228.65 feet along an arc of a curve to the right, having a radius of 267.00 feet; the chord bears North 66 degrees 34 minutes 35 seconds East, 221.73 feet to the Point of Beginning.

Said parcel contains 85,990 square feet or 1.974 acres.



CURVE TABLE							
CURVE	CURVE LENGTH RADIUS DELTA CHORD BEARING CHORD						
C-1	228.65'	267.00'	49'04'02"	N66'34'35"E	221.73		

LEGEND

I: \2022\2211689\DWG\Survey

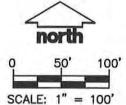
GOVERNMENT CORNER PARCEL BOUNDARY · · · · · CHORD LINE CENTERLINE

> RIGHT-OF-WAY LINE PLATTED LOT LINE

SECTION LINE

NOTES

BEARINGS ARE REFERENCED TO THE WISCONSIN COUNTY COORDINATE SYSTEM, DANE COUNTY. THE NORTH LINE OF THE NORTHWEST QUARTER OF SECTION 27-06-07, BEARS \$89'31'00"E.



PROJECT: STRIKE EAGLE LLC SHEET TITLE: REZONE FROM AT35 TO RR1

PROJECT NUMBER: SHEET NUMBER: 22-11689 DRAWN BY: CHECKED BY: JK TJB SEPT. 06, 2022