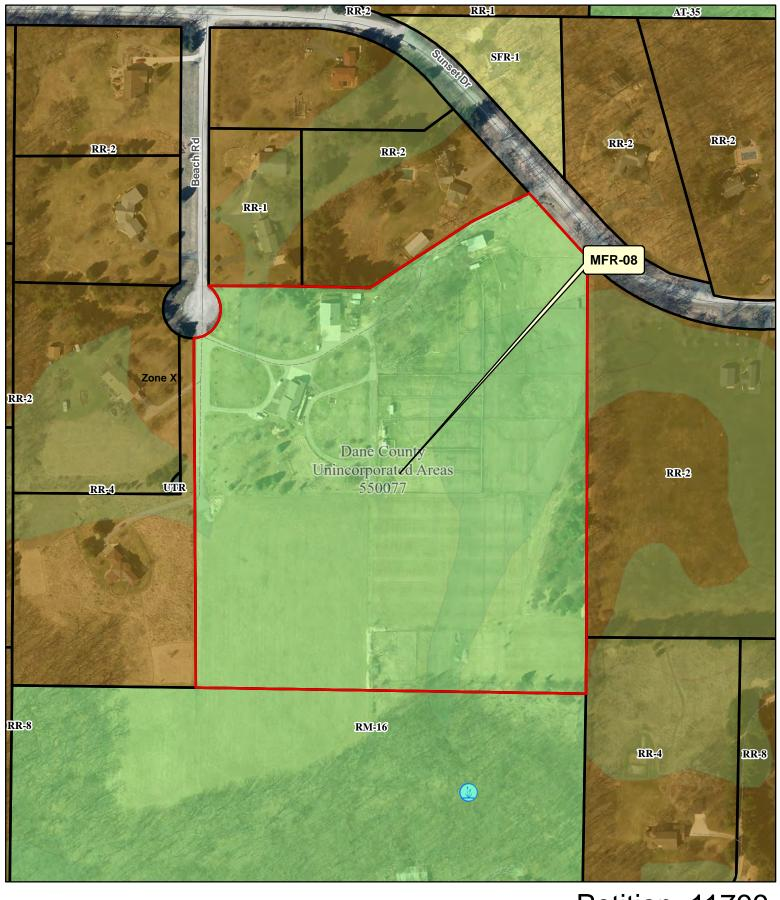

## **Dane County Rezone Petition**

ON	VNER INFORMATIO	N		AC	ENT INFORMATION	V	
OWNER NAME LEE STILWELL		PHONE (with Code) (608) 576	W	GENT NAME VILLIAMSON SUR' SSOCIATES	VEYING AND	PHONE (with Code) (608) 25	
BILLING ADDRESS (Numbe 1730 BEACH RD	r & Street)			DDRESS (Number & Stree 04A W MAIN ST	t)		
(City, State, Zip) VERONA, WI 53593	1			City, State, Zip) VAUNAKEE, WI 53	597		
E-MAIL ADDRESS landbstilwell@tds.ne	et			-MAIL ADDRESS oa@williamsonsur	veying.com		
ADDRESS/L	OCATION 1	ADI	DRESS/LC	DCATION 2	ADDRESS/L	OCATION	V 3
ADDRESS OR LOCA	TION OF REZONE	ADDRES	S OR LOCAT	TION OF REZONE	ADDRESS OR LOCA	TION OF RI	EZONE
1730 Beach Road							
TOWNSHIP VERONA	SECTION T	OWNSHIP		SECTION	TOWNSHIP	SECT	ION
PARCEL NUMBE	RS INVOLVED	PARC	CEL NUMBER	RS INVOLVED	PARCEL NUMBE	RS INVOLV	/ED
0608-364	-8790-2						
		RE	ASON FOR	R REZONE			
	OM DISTRICT:				STRICT:		ACRES
RM-16 Rural Mixed-	Use District		MFR-08 N	Iulti-Family Reside	ntial District		19.94
C.S.M REQUIRED?	PLAT REQUIRED?	DEED RES	TRICTION IRED?	INSPECTOR'S INITIALS	SIGNATURE:(Owner	or Agent)	
Yes No	Yes No	☑ Yes	☐ No	RWL1	DDINT NAME.		
Applicant Initials	Applicant Initials	Applicant Initia	als		PRINT NAME:		
					DATE:		


Form Version 04.00.00



### Legend



Petition 11799 LEE STILWELL





### **Dane County Department of Planning and Development**

**Zoning Division** Room 116, City-County Building 210 Martin Luther King Jr. Blvd. Madison, Wisconsin 53703 (608) 266-4266

Application	Fees
General:	\$395
Farmland Preservation:	\$495
Commercial:	\$545

- PERMIT FEES DOUBLE FOR VIOLATIONS.
- ADDITIONAL FEES MAY APPLY. CONTACT DANE COUNTY ZONING AT 608-266-4266 FOR MORE INFORMATION.

			APPLICANT II	NFORMATION			
Property Ow	ner Name:	Lee Stilwell		Agent Name:	Williamsor	n Surveying	
Address (Number & Street): 1730 Beach Road		Road	Address (Number & Street):	104 a Wes	st Main Street		
Address (City, State, Zip): Verona, WI 53593		593	Address (City, State, Zip):	Waunakee	e, WI 53597		
Email Address: landbstilwell@tds.ne		tds.net	Email Address:	neil@willia	amsonsurveying.com		
Phone#: 1-608-579-023		31	Phone#:	608-255-5705			
			PROPERTY IN	NFORMATION			
ownship:	Verona		Parcel Number(s):	062/0608-364-8790-2	***************************************		
Section:	36	ı	Property Address or Location:	1730 Beach Road (Lo	ot 4 CSM No. 5396)		
			REZONE D	ESCRIPTION	_		
request. In	clude both curr	ent and proposed	, please provide a brief but det land uses, number of parcels o evelopment proposals, attach	or lots to be created, and a	ny other	yes No No	
ee Stilwe		up is property		. One unit will have the	e existing h	ome on it and the other 3	
ee Stilwe	e for new re	sidential house	e. Pro	posed Zoning	e existing h	ome on it and the other 3	
ee Stilwe	e for new re	Sidential house  Zoning ict(s)	Pro		e existing h		
ee Stilwe inits will b	Existing Distri RM	Zoning ict(s) -16	Pro  until the applicant has c	posed Zoning District(s) MFR-08	nd consul	Acres	
ee Stilwe nits will b	Existing Distri RM ons will not mine that a ion from t	Zoning ict(s) -16 : be accepted the checklist	until the applicant has conformation has been p	posed Zoning District(s) MFR-08  contacted the town all rovided. Only completed the contacted the town all rovided.	nd consulete applica	Acres  19.94 ac.  ted with department staff ations will be accepted. All nal application submittal	

Department staff to access the property if necessary to collect information as part of the review of this application. Any agent signing below verifies that he/she has the consent of the owner to file the application.

Owner/Agent Signature

Date 11-29-21

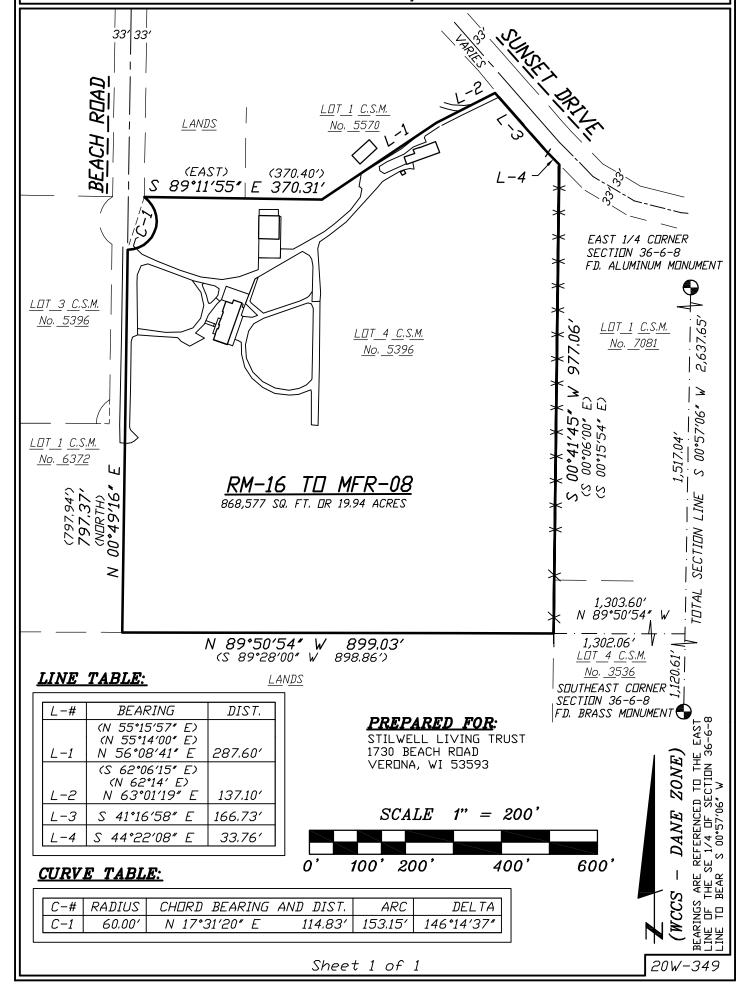



## RF7NNF

WILLIAMSON SURVEYING AND ASSOCIATES, LLC

NDA T. PRIEVE & CHRIS W. ADAMS, PROFESSIONAL LAND SURVEYORS 104 A WEST MAIN STREET, WAUNAKEE, WISCONSIN, 53597 PHONE: 608-255-5705

Lot 4, Certified Survey Map No. 5396, located in part of the Northwest and Southwest 1/4's of the Southeast 1/4 of Section 26, T6N, R8E, Town of Verona, Dane County, Wisconsin.





# 104A WEST MAIN STREET, WAUNAKEE, WI 53597 NOA T. PRIEVE and CHRIS W. ADAMS

PHONE: 1-608-255-5705 WEB: WILLIAMSONSURVEYING.COM

### **RM-16 TO MFR-08**

A parcel of land located in part of the Northwest ¼ and Southwest ¼ of the Southeast ¼ of Section 26, T6N, R8E, Town of Verona, Dane County, Wisconsin. Being part of Lot 4, Certified Survey Map No. 5396, recorded in the Dane County Register of Deeds Office in Volume 24 of Certified Survey Maps, Pages 307 through 309, as Document No. 2054106, being more particularly described as follows:

Commencing at the East ¼ Corner of said Section 26; thence S 00°57'06" W east line of the said Southeast ¼, 1,517.04 feet; thence N 89°50'54" W, 1,303.60 feet to the southeast corner of said Lot 4 and the point of beginning.

Thence continue along said Lot 4, N 89°50'54" W, 899.03 feet; thence N 00°49'16" E, 797.37 feet to the right-of-way of Beach Road; thence along said right-of-way along an arc of a curve concaved northwesterly having a radius of 60.00 feet and a long chord bearing and distance of N 17°31'20" E, 114.83 feet to the northwest corner of said Lot 4; thence continue along said Lot 4 for the next 3 courses S 89°11'55" E, 370.31 feet; thence N 56°08'41" E, 287.60 feet; thence N 63°01'19" E, 137.10 feet to the Southwest right-of-way of Sunset Drive; thence along said right-of-way for the next two courses S 41°16'58" E, 166.73 feet; thence S 44°22'08" E, 33.76 feet to the east line of said Lot 4; thence along said Lot 4, S 00°41'45" W, 977.06 feet to the point of beginning. This parcel contains 868,577 sq. ft. or 19.94 acres thereof.