Dane County Rezone Petition

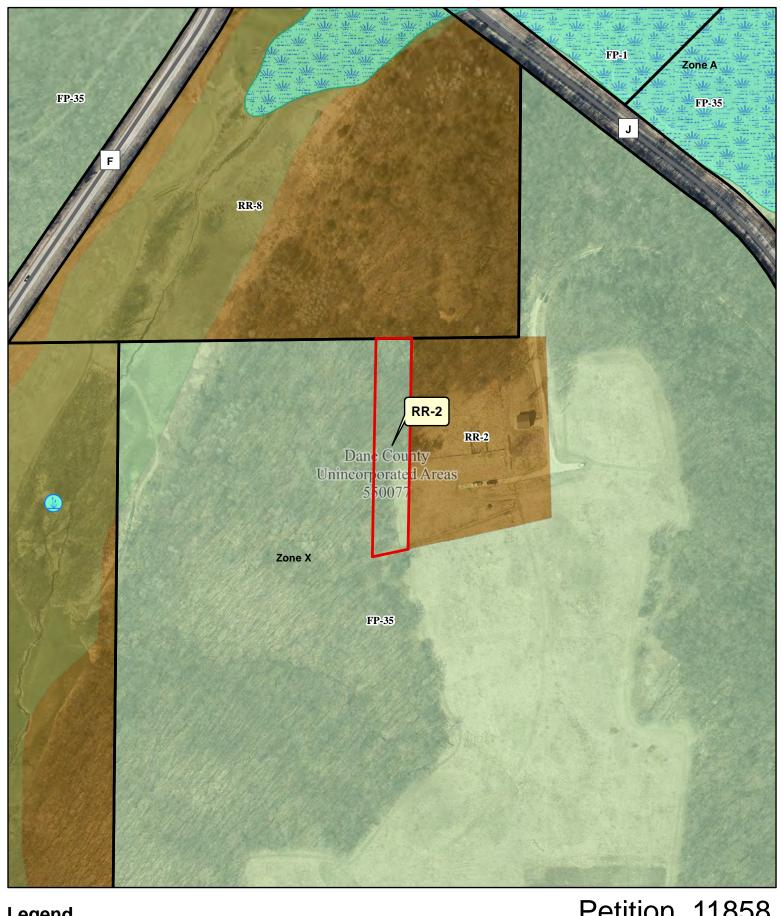
 Application Date
 Petition Number

 05/11/2022
 DCPREZ-2022-11858


 07/26/2022
 DCPREZ-2022-11858


| OWNER INFORMATION | | | | AGENT INFORMATION | | | |
|---|----------------|-----------------------------|---|-----------------------------|-------------------------------|------------------------------|--|
| OWNER NAME JOHN RUPCICH | | PHONE (with Code) (608) 287 | lc | GENT NAME CHRIS DONALDSO | N Code) | NE (with Area B) 445-8386 | |
| BILLING ADDRESS (Numbe | | • | ADDRESS (Number & Street) 306 ACADEMY ST | | | | |
| (City, State, Zip) VERONA, WI 53593 | } | | (City, State, Zip) Mt. Horeb, WI 53572 | | | | |
| E-MAIL ADDRESS jmr@lifestylestaffing | .com | | E-MAIL ADDRESS westsidehomes@mhtc.net | | | | |
| ADDRESS/L | | AD | DRESS/LOCATION 2 ADDRESS/LOCATION 3 | | | | |
| ADDRESS OR LOCA | TION OF REZONE | ADDRESS OR LOCATION O | | ION OF REZONE | ADDRESS OR LOCATION OF REZONE | | |
| West of 6190 Count | y Hwy J | | | | | | |
| TOWNSHIP VERMONT | SECTION T | OWNSHIP | | SECTION | TOWNSHIP | SECTION | |
| PARCEL NUMBE | RS INVOLVED | PARCEL NUMBERS INVOLVED | | | PARCEL NUMBERS INVOLVED | | |
| 0706-201 | -8500-0 | | | | | | |
| | | RE | ASON FOR | RREZONE | | | |
| | | | | | | | |
| | OM DISTRICT: | | TO DISTRICT: | | | | |
| FP-35 Farmland Preservation District | | | RR-2 Rural Residential District | | | 0.75 | |
| C.S.M REQUIRED? | PLAT REQUIRED? | | STRICTION JIRED? | INSPECTOR'S INITIALS | SIGNATURE:(Owner or Ag | ent) | |
| Yes No | Yes No | Yes Applicant Initia | ☑ No | RWL1 | PRINT NAME: | | |
| | | | | | DATE: | | |
| | | | | | 1 | | |

Form Version 04.00.00



Legend





Petition 11858 JOHN RUPCICH



Owner/Agent Signature

Dane County Department of Planning and Development

Zoning Division Room 116, City-County Building 210 Martin Luther King Jr. Blvd. Madison, Wisconsin 53703 (608) 266-4266

| Application | Fees |
|------------------------|-------|
| General: | \$395 |
| Farmland Preservation: | \$495 |
| Commercial: | \$545 |

 PERMIT FEES DOUBLE FOR VIOLATIONS.
 ADDITIONAL FEES MAY APPLY. CONTACT DANE COUNTY ZONING AT 608-266-4266 FOR MORE INFORMATION.

Date 5/5/22

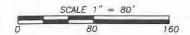
REZONE APPLICATION

| | | | APPLICAN | IT INFORMATION | | |
|---|--|---|---|---|----------------------------|---|
| Property Own | er Name: | MHOT | RUPCION | Agent Name: | CHRIS | DONALDSON |
| Address (Num | ber & Street): | 7723 | SUMMERFIELD DRIVE | Address (Number & Street): | 306 | ACADEMY ST |
| Address (City, | State, Zip): | VERONA | 1, WI 53593 | Address (City, State, Zip): | MT HO | REB, WI 53572 |
| Email Address | : | jam @ | Lifesty lesterffing.com | Email Address: | wests | idenomes 6 mltc.net |
| | | 287-8300 | Phone#: | 608-445-8386 | | |
| | | | PROPERT | Y INFORMATION | | |
| ownship: VERMONT | | Parcel Numbe | Parcel Number(s): 0706 - 201 - 8070-1 6706 - 201 - 8500-0 | | | |
| Section: | 20 | | Property Address or Locat | ion: 6203 COUNTY | HOWAY | 1 5 |
| | | | REZON | E DESCRIPTION | | |
| request. Incl | ude both curr | ent and pro | below, please provide a brief but | 기업 () 사이의 열심이 했다면 시간하다면 하시아 하시아 하시아 집에 되었다면 하나 없다. | ny other | Is this application being submitted to correct a violation? |
| REGUE 3.47 A WHICH I'D OWNER | STING ADI CRES IN S CURR E | ORDER ORDER ONTH ONTH | TO COMPLY WITH 10 WOODLIND, REMAINS | TO EXISTING RR-2 % RULE. JS ACRE DER OF PROPERTY I ACCESSORY BUILDING | 2.73 WEVE S FP FOR A | 22 ACRES FOR TOTAL OF D BE ADDED TO WEST 35 AGRES AND WOODLAND TAMILY USE AND PROPERT |
| REQUE 3.47 A WHICH IN OWNER MAINTER | STING ADI CRES IN S CURR E IS PLAN UPPLES OF UPD PRESEN | OFFER ONDER | .75 ACRES ADDED TO COMPLY WITH 10 WOODUND, REMAIN SHED/RESIDENCE AND 5 PLANNING PROPERT | TO EXISTING RR-2 % RULE. JS ACRE DER OF PROPERTY I ACCESSORY BUILDING I PRESERVATION, PR | 2.73 WEVE S FP FOR A | 22 ACRES FOR TOTAL OF D BE ADDED TO WEST 35 AGRES AND WOODLAND TAMILY USE AND PROPERT |
| REQUE 3.47 A WHICH IN OWNER MAINTER | STING ADE CRES IN S CURR E IS PLAN UMPLE, OU UMPLESSE Existing Distri | ORDER ORDER ONDY UNING UNER I EVATION. Zoning ct(s) | .75 ACRES ADDED TO COMPLY WITH 10 WOODUND, REMAIN SHED/RESIDENCE AND 5 PLANNING PROPERT | Proposed Zoning DER EXISTING RR-2 RULE. JS ACRE PROPERTY I ACCESSORY BUILDING PRESERVATION, PROPERTY Proposed Zoning District(s) | 2.73 WEVE S FP FOR A | PZ ACRES FOR TOTAL OF D BE ADDED TO WEST 35 ACRES AND CUDORUMS TO MILY USE AND PROPERT ORK SOVANNAM ATVO |
| REQUE 3.47 A WHICH IN OWNER MAINTER | STING ADI | ORDER ORDER ONDER | .75 ACRES ADDED TO COMPUY WITH 10 WOODUND, REMAIN SHED/RESIDENCE AND S PLANMING PROPERT | Proposed Zoning DER OF PROPERTY I ACCESSORY BUJUNING PRESERVATION, PRE Proposed Zoning District(s) | 2.73 WEVE S FP FOR A | PZ ACRES FOR TOTAL OF DO BE ADDED TO WEST 35 ACRES AND WOODLAMS AMILY USE AND PROPERT OHK SOVANNAM ATVO |
| REQUE 3.47 A WHICH IN OWNER MAINTER | STING ADE CRES IN S CURR E IS PLAN UMPLE, OU UMPLESSE Existing Distri | ORDER ORDER ONDER | .75 ACRES ADDED TO COMPUY WITH 10 WOODUND, REMAIN SHED/RESIDENCE AND S PLANMING PROPERT | Proposed Zoning DER EXISTING RR-2 RULE. JS ACRE PROPERTY I ACCESSORY BUILDING PRESERVATION, PROPERTY Proposed Zoning District(s) | 2.73 WEVE S FP FOR A | PZ ACRES FOR TOTAL OF D BE ADDED TO WEST 35 ACRES AND WEST TOTAL OF MILLY USE AND PROPERTY OF SOVANNAM ATVO |

Department staff to access the property if necessary to collect information as part of the review of this application. Any

agent signing below verifies that he/she has the consent of the owner to file the application.

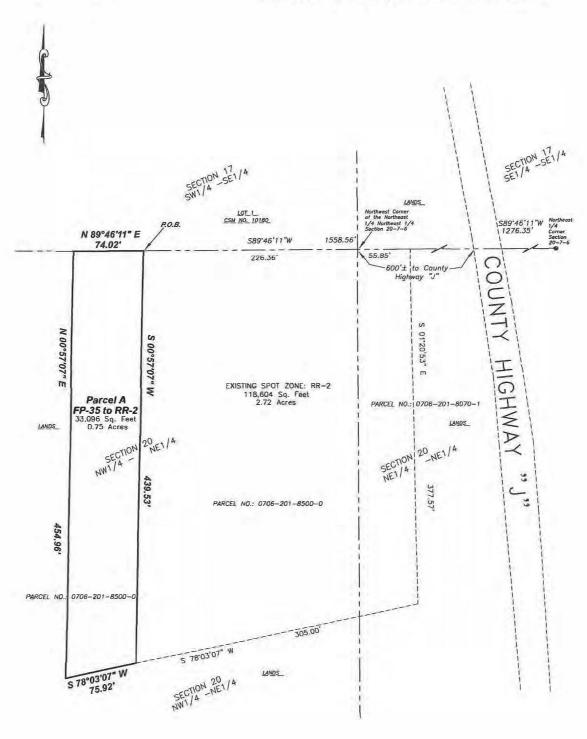
P.O. Box 237 1677 N. Bristol Street Sun Prairie, WI. 53590 Phone (608) 837–7463 Fax (608) 837–1081

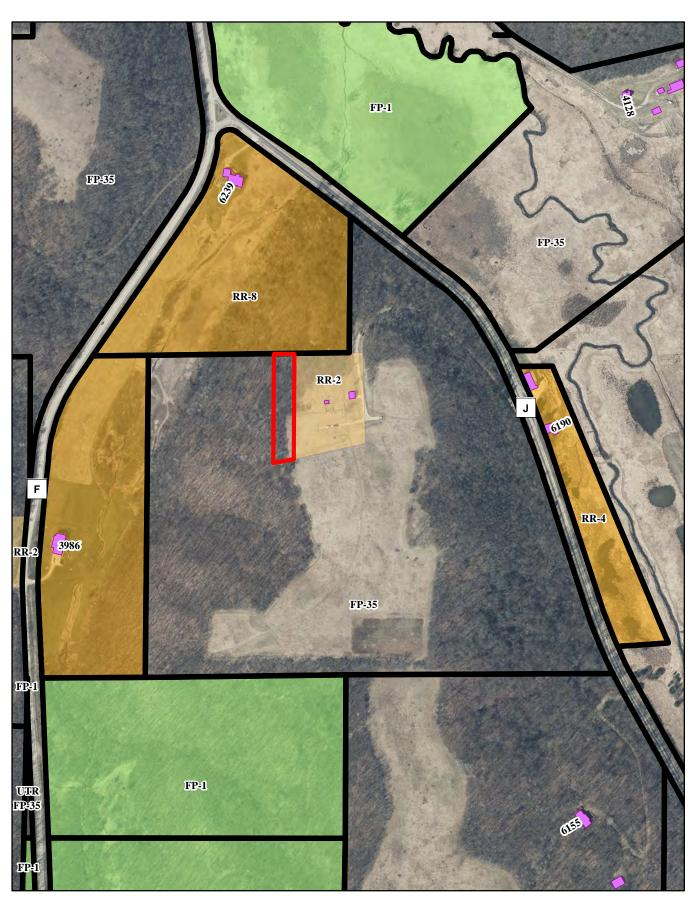


ZONING MAP

Parcel A Zoning Description:

Located in the Northwest 1/4 of the Northeast 1/4, Section 20, 17N, R6E, Town of Vermont, Dane County, Wisconsin more fully described as follows: Commencing at the Northeast 1/4 Corner of Section 20, thence S89*46*11*W. 1558.56 feet along the North line of the Northeast 1/4 of Section 20 and the point of beginning; thence S00'57'07'W, 439.53 feet; S78'03'07'W, 75.92 feet; thence N00'57'07'E, 454.96 feet to the North line of the Northeast 1/4 of Section 20; thence N89'46'11"E, 74.02 feet along the North line of the Northeast 1/4 of Section 20 to the point of beginning. Containing 33,096 sq. ft. or 0.75 acres.







0 250 500 1,000 Feet