Dane County Rezone Petition

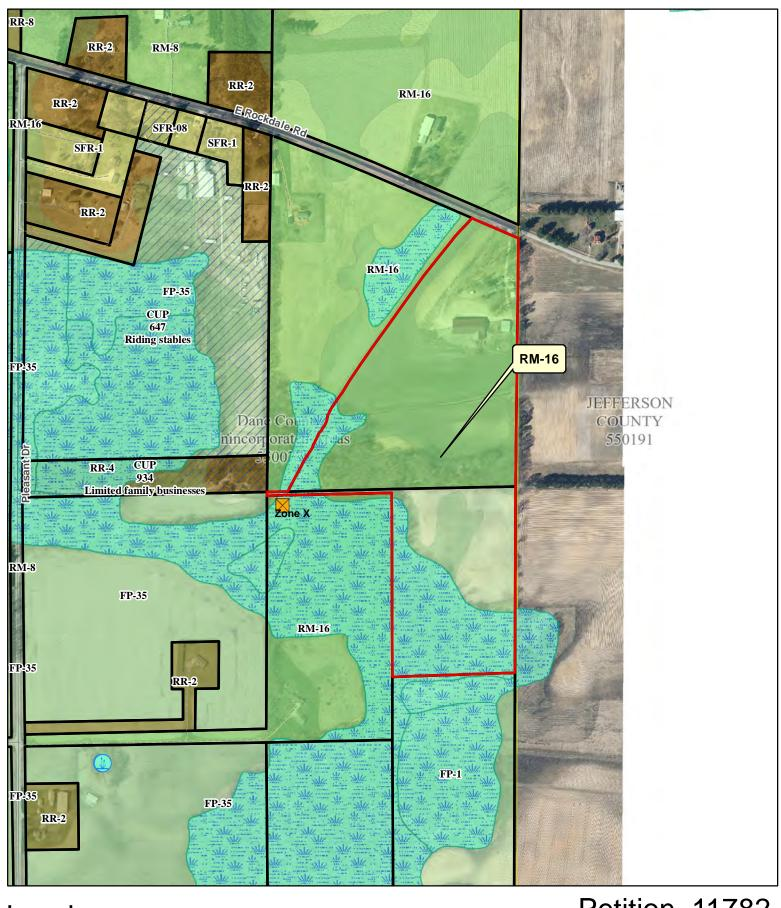
Application Date
11/03/2021
Public Hearing Date
01/25/2022

DCPREZ-2021-11782

Petition Number

				01/23/2022			
OWNER INFORMATION				AGENT INFORMATION			
OWNER NAME ARLEN & HENNY LUND		PHONE (with Area Code) (608) 445-4948		GENT NAME IRGINIA KRAVIK		PHONE (with Area Code) (608) 556-0237	
BILLING ADDRESS (Number & Street) 1898 PLEASANT DR				ADDRESS (Number & Street) 11 E ROCKDALE RD			
(City, State, Zip) CAMBRIDGE, WI 5	3523		(City, State, Zip) CAMBRIDGE, WI 53523				
E-MAIL ADDRESS			E-MAIL ADDRESS sunnyjar@yahoo.com				
ADDRESS/LOCATION 1			RESS/LO	S/LOCATION 2 ADDRESS/LOCATION 3			N 3
ADDRESS OR LOCATION OF REZONE		ADDRESS OR LOCATION OF REZONE		ON OF REZONE	ADDRESS OR LOCATION OF REZONE		
11 E ROCKDALE RD		11 E ROCKDALE RD					
TOWNSHIP CHRISTIANA		TOWNSHIP CHRIST	TIANA	SECTION 25	TOWNSHIP	SEC	TION
PARCEL NUMB	ERS INVOLVED	PARCEI	EL NUMBERS INVOLVED		PARCEL NUMBERS INVOLVED		VED
0612-25	1-8000-4	0612-251-8070-0		070-0			
		REAS	SON FOR	REZONE			
FROM DISTRICT:				TO DISTRICT:			ACRES
FP-35 Farmland Preservation District			RM-16 Rural Mixed-Use District 17.			17.8	
C.S.M REQUIRED?	PLAT REQUIRED?	DEED RESTR		INSPECTOR'S INITIALS	SIGNATURE:(O	wner or Agent)	
☑ Yes ☐ No	Yes No	Yes [□ No	SSA1			
Applicant Initials	Applicant Initials	_ Applicant Initials			PRINT NAME:		
					DATE:		


Form Version 04.00.00



Legend



Petition 11782 ARLEN & HENNY IUND





Dane County Department of Planning and Development

Zoning Division Room 116, City-County Building 210 Martin Luther King Jr. Blvd. Madison, Wisconsin 53703 (608) 266-4266

Application	Fees
General:	\$395
Farmland Preservation:	\$495
Commercial:	\$545

PERMIT FEES DOUBLE FOR VIOLATIONS.

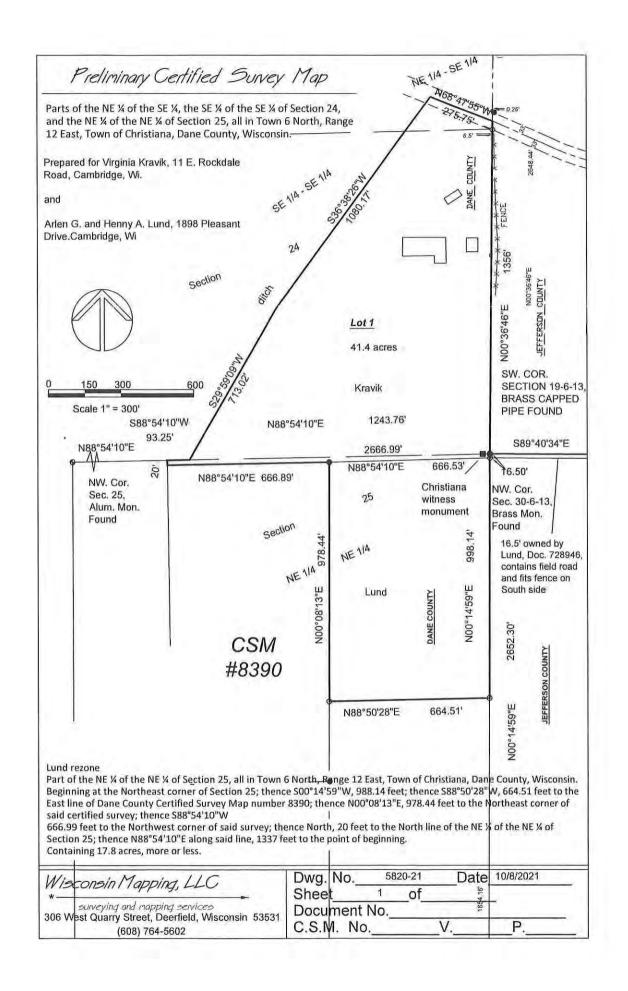
 ADDITIONAL FEES MAY APPLY. CONTACT DANE COUNTY ZONING AT 608-266-4266 FOR MORE INFORMATION.

			REZONE AI	PPLICATION			
			APPLICANT I	NFORMATION	li li		
Property Ow	perty Owner Name: Arlen & Henny Lund		Lund or Virginia Kravik			Kravik	
Address (Nu	ddress (Number & Street): 1898 Pleasant Dr		Dr	Address (Number & Street):	11 E Rock	kdale Rd	
Address (City, State, Zip): Cambridge, WI 53523		53523	Address (City, State, Zip):	Cambridge, WI 53523			
Email Address: N/A			Email Address:	sunnyjar@	yahoo.com		
Phone#: 608-445-4948			Phone#:	608-556-0	0237		
		10	PROPERTY II	NFORMATION			
Township:	ownship: Christiana		Parcel Number(s):	016/061225180700 & 016/061225180004			
Section:	n: 25 Prope		roperty Address or Location:	South of E. Rockdale	Rd west of Jefferson County Line		
			REZONE D	ESCRIPTION	10.0		
I, Virginia and is cur one parce own (appr as 41.4 a	formation. For Kravik, am prently zoned al with zoning rox 24.9 acre acres M/L. T	purchasing the a FP35. My curr g of RM 16. The es) as well as the he land use will	ent land is zoned RM16 preliminary survey refle e 15.3 M/L acres I am po	additional pages as needed a Arlen & Henny Lund. and Majid suggested vects a legal description archasing from the Lun	The land i we have the that encon	s contiguous to my property e parcels combined to form npasses the land I currently ects a total number of acres land from one neighbor to	
Existing Zoning District(s)		Pro	Proposed Zoning District(s)		Acres		
FP35			RM16		15.3 M/L		
				H (
Michigan							

I certify by my signature that all information provided with this application is true and correct to the best of my knowledge and understand that submittal of false or incorrect information may be grounds for denial. Permission is hereby granted for Department staff to access the property if necessary to collect information as part of the review of this application. Any agent signing below verifies that he/she has the consent of the owner to file the application.

Owner/Agent Signature / Ngmm Kank

Date 10/21/21



Below is the legal description of the parcel that will be rezoned to RM 16, currently FP 35.

Part of the NE ¼ of the NE ¼ of Section 25, all in Town 6 North, Range 12 East, Town of Christiana, Dane County, Wisconsin.

Beginning at the Northeast corner of Section 25; thence S00°14'59"W, 988.14 feet; thence S88°50'28"W, 664.51 feet to the East line of Dane County Certified Survey Map number 8390; thence N00°08'13"E, 978.44 feet to the Northeast corner of said certified survey; thence S88°54'10"W 666.99 feet to the Northwest corner of said survey; thence North, 20 feet to the North line of the NE ¼ of the NE ¼ of

Section 25; thence N88°54'10"E along said line, 1337 feet to the point of beginning.

Containing 17.8 acres, more or less.

Below is the current legal description of the land I currently own that is zoned RM16.

Parts of the NE ¼ of the SE ¼, the SE ¼ of the SE ¼ of Section 24, and the NE ¼ of the NE ¼ of Section 25, all in Town 6 North, Range 12 East, Town of Christiana, Dane County, Wisconsin.