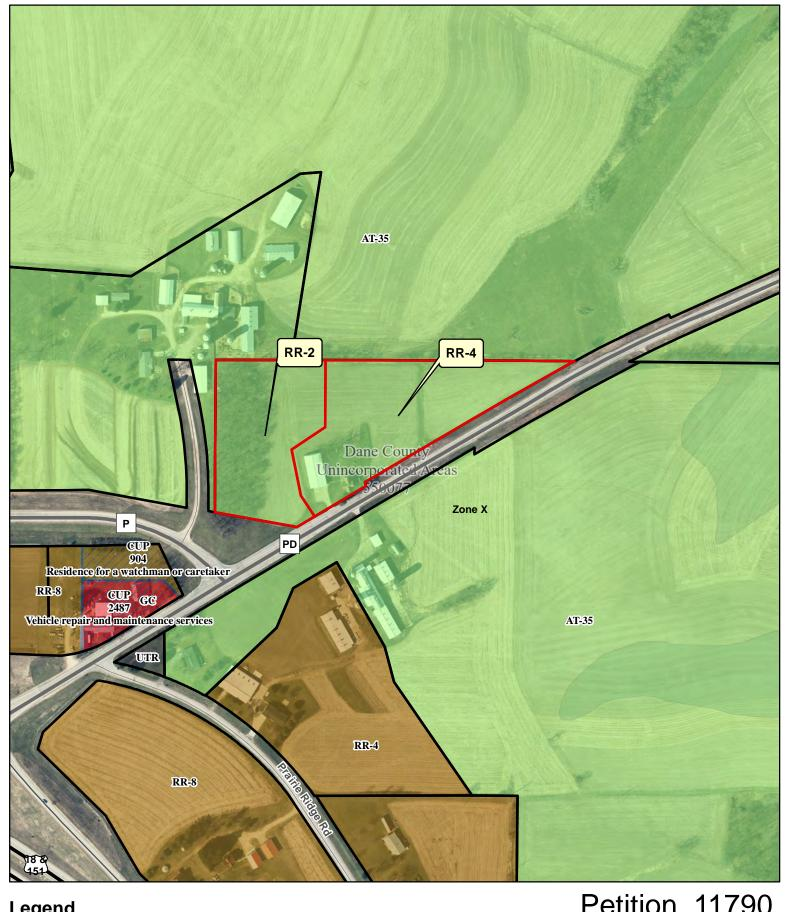
Dane County Rezone Petition

ON	AGENT INFORMATION						
TOM MAGNUSON		PHONE (with Code) (608) 445	TALARCZYK LAND SURVEYS Code		PHONE (with Area Code) (608) 527-5216		
BILLING ADDRESS (Number & Street)			ADDRESS (Number & Street) 517 2ND AVE				
(City, State, Zip) VERONA, WI 53593			(City, State, Zip) New Glarus, WI 53574				
E-MAIL ADDRESS tmagpedal@aol.com	1			MAIL ADDRESS ob@talarczysurve	eys.com		
ADDRESS/LOCATION 1 AD			DRESS/LOCATION 2 ADDRESS/LO			LOCATION 3	
ADDRESS OR LOCATION OF REZONE ADD			ESS OR LOCATION OF REZONE ADDRESS OR LOCATION			ATION OF REZONE	
NE of intersection of and County Hwy PD							
TOWNSHIP SPRINGDALE		TOWNSHIP SECT		SECTION	TOWNSHIP	SECTION	
PARCEL NUMBE	RS INVOLVED	PAR	CEL NUMBER	RS INVOLVED	PARCEL NUME	BERS INVOLVED	
0607-161	-8002-0						
		RE	EASON FOR	REZONE			
FROM DISTRICT:			TO DISTRICT:				
AT-35 Agriculture Tr	ansition District		RR-2 Rural Residential District				
AT-35 Agriculture Transition District			RR-4 Rural Residential District			4.50	
C.S.M REQUIRED?	PLAT REQUIRED?		STRICTION JIRED?	INSPECTOR'S INITIALS	SIGNATURE:(Owne	r or Agent)	
☑ Yes ☐ No	Yes 🗹 No	☑ Yes	No	RWL1	RWL1		
Applicant Initials					PRINT NAME:	PRINT NAME:	
	NTY HIGHWAY PD A PROVED BY THE CO						
					DATE:		


Form Version 04.00.00



Legend



Petition 11790 **TOM MAGNUSON**





Dane County Department of Planning and Development

Zoning Division Room 116, City-County Building 210 Martin Luther King Jr. Blvd. Madison, Wisconsin 53703 (608) 266-4266

Application	Fees
General:	\$395
Farmland Preservation:	\$495
Commercial:	\$545

10/28/20

			REZONE AF	PLIC	ATION		
			APPLICANT II	NFORM	ATION		
Property Ow	ner Name:	Tom Magnuson		Agent Na	me:	Bob Talard	czyk
Address (Nu	mber & Street):	2630 Prairie Ridge	Road	Address	Number & Street):	517 2nd A	venue
ddress (City	, State, Zip):	Verona, WI 53593		Address (City, State, Zip):		New Glarus, WI 53574	
Email Address: tmagpedal@aol.co		om	Email Address: bob@talarczyk		czyksurveys.com		
hone#:		(608) 445-7361		Phone#:		(608) 527-5216	
			PROPERTY IN	IFORM/	ATION		
pwnship: Springdale Parcel Number(s): 060716180020							
ection:	15 & 15	Prop	erty Address or Location:	ation: NE of interstection of CTH P and CTH PD			
		, and the second	REZONE DE	ESCRIPT	ION		
						Is this application being submitted to correct a violation? Yes No	
		g Zoning		posed Zo District(s			Acres
District(s) AT-35		RR-2				3.37	
AT-35			RR-4			4.50	
to deter informat requirem	mine that tion from the nents apply	all necessary info the checklist be for commercial o	rmation has been proposation in the individual control of the cont	rovided cluded	Only complete Note that s may be requ	ete applica addition ired by the	ted with department staff ations will be accepted. All al application submittal Zoning Administrator.
	drawing of ed property ries	Legal description of zoning boundaries	☐ Information for commercial develop (if applicable)	oment	■ Pre-application consultation and departm	with town	Application fee (non- refundable), payable to the Dane County Treasurer
boundar I certify b and unde	ries y my signatu rstand that s	boundaries ure that all informa submittal of false o	(if applicable) Ition provided with the incorrect information	is appli on may	and departm cation is true a be grounds fo	ent staff and correct r denial. Pe	

agent signing below verifies that he/she has the consent of the owner to file the application.

Owner/Agent Signature

ADDITIONAL FEES MAY APPLY, CONTACT DANE COUNTY ZONING AT 608-266-4266 FOR MORE INFORMATION.

Lot 1, AT-35 to RR-2

That part of the Northeast 1/4 of the Northeast 1/4 of Section 16, Town 6 North, Range 7 East, Town of Springdale, Dane County, Wisconsin, bounded and described as follows:

Beginning at the Northeast corner of said Section 16; thence N89°45′01″W along the North line of Section 16, 599.70′ to the point of beginning; thence N89°45′01″W, 339.17′; thence S00°32′24″W, 465.91′ to the Northerly right of way line of C.T.H. P; thence S79°24′26″E along said right of way line, 257.57′; thence N59°41′32″E, 66.00′; thence N33°01′16″W, 79.31′; thence N11°24′46″W, 143.10′; thence N56°35′15″E, 123.40′; thence N00°32′24″E, 203.74′ to the point of beginning.

Lot 2, AT-35 to RR-4

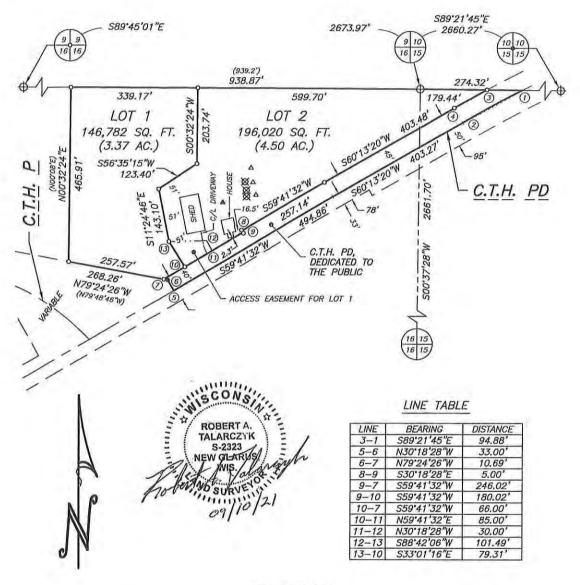
That part of the Northwest 1/4 of the Northwest 1/4 of Section 15 and the Northeast 1/4 of the Northeast 1/4 of Section 16, Town 6 North, Range 7 East, Town of Springdale, Dane County, Wisconsin, bounded and described as follows:

Beginning at the Northwest corner of said Section 15; thence S89°21'45"E along the North line of Section 15, 179.44 to the Northwesterly right of way line of C.T.H. PD; thence Southwesterly, 100.02' along said right of way line and the arc of a curve to the left whose radius is 3864.72' and whose chord bears S60°57'49"W, 100.01'; thence S60°13'20"W along said right of way line, 403.48'; thence S59°41'32"W along said right of way line, 257.14; thence S30°18'28"E along said right of way line, 5.00'; thence S59°41'32"W, 180.02'; thence N33°01'16"W, 79.31'; thence N11°24'46"W, 143.10'; thence N56°35'15"E, 123.40'; thence N00°32'24"E, 203.74' to the North line of Section 16; thence S89°45'01"E, 599.70' to the point of beginning.

Let me smail this.

CERTIFIED SURVEY MAP NO.

Part of the Northwest 1/4 of the Northwest 1/4 of Section 15 and the Northeast 1/4 of the Northeast 1/4 of Section 16, Town 6 North, Range 7 East, Town of Springdale, Dane County, Wisconsin.

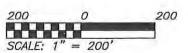


CURVE TABLE

CURVE	RADIUS	ARC	DELTA	CHORD	CH. BEARING	TAN, BEARING
1-2	3819.72'	181.89'	02'43'42"	181.87'	S61°35'11"W	① S62'57'02"W
3-4	3864.72'	100.02'	01'28'58"	100.01'	S60'57'49"W	③ S61'42'18"W

PREPARED FOR: Tom Magnuson 2630 Prairie Ridge Road Verona, WI 53593 (608) 445–7361

JOB NO. 21160
POINTS 21160
DRWG, 21160_1
DRAWN BY JMB



TALARCZYK

517 2nd Avenue New Glarus, WI 53574 608-527-5216

SHEET 1 OF 3

www.talarczyksurveys.com

CERTIFIED SURVEY MAP NO.

That part of the Northwest 1/4 of the Northwest 1/4 of Section 15 and the Northeast 1/4 of the Northeast 1/4 of Section 16, Town 6 North, Range 7 East, Town of Springdale, Dane County, Wisconsin, bounded and described as follows:

Beginning at the Northwest corner of said Section 15; thence S89'21'45"E along the North line of Section 15, 274.32' to the centerline of C.T.H. PD; thence Southwesterly, 181.89' along said centerline and the arc of a curve to the left whose radius is 3819.72' and whose chord bears S61'35'11"W, 181.87'; thence S60'13'20"W along said centerline, 403.27'; thence S59'41'32"W along said centerline, 494.86'; thence N30'18'28"W, 33.00' to the Northeasterly right of way line of C.T.H. P; thence N79'24'26"W along said right of way line, 268.26'; thence N00'32'24"E, 465.91' to the North line of Section 16; thence S89'45'01"E, 938.87' to the point of beginning; subject to a public road right of way as shown and to any and all easements of record.

I hereby certify that this survey is in compliance with Chap. 236.34 of the Wis. Statutes, and that I have surveyed, monumented, and mapped the lands described hereon, and that this map is a correct representation thereof in accordance with the information provided.

September 10, 2021

NOTES:

1.) Bearings are referenced to the Wisconsin County Coordinate System, Dane County Zone, NAD83 (2011), in which the North line of the Northwest 1/4 of Section 15 bears S89°21'45"E.

2.) Recorded data, when different than measured, is shown in parenthesis.

3.) All PLSS witness monuments were found and verified.

LEGEND:

Cast aluminum monument found

1-1/4" solid round iron rod found

1" iron pipe found

 5/8" solid round iron rod with plastic cap found

o 3/4" x 24" solid round iron rod set, weighing 1,50 lbs per lineal foot

△ Septic vent

▲ Well



Talarczyk, P.L.S.



517 2nd Avenue New Glarus, WI 53574 608-527-5216 www.talarczyksurveys.com

JOB NO. 21160
POINTS 21160
DRWG, 21160_1
DRAWN BY ____JMB

SHEET 2 OF 3

CERTIFIED SURVE	Y MAP NO
Part of the Northwest 1/4 of the Northwest 1/4 of Section Northeast 1/4 of Section 16, Town 6 North, Range 7 East Wisconsin.	on 15 and the Northeast 1/4 of the Town of Springdale, Dane County,
OWNER'S CERTIFICATE OF DEDICATION; As owner, I hereby certify that I caused the land described surveyed, divided, mapped and dedicated as represented he required by s.236.10 or s.236.12 to be submitted to the I Town of Springdale, The County of Dane.	ereon. I also certify that this map is
WITNESS the hand and seal of said owner this da, In the presence of:	y of, 20,
	Janice Mae Magnuson, Trustee Russell S. Magnuson Family Trust
STATE OF WISCONSIN)	
Personally came before me this day of named Janice Mae Magnuson, trustee of the above named person who executed the foregoing instrument and acknowl	trust, to me known to be the same
TOWNSHIP APPROVAL: This Certified Survey Map and the put for recording this day of, 2	ublic dedication shown hereon is approved 20 by the Town of Springdale.
	Town Clerk
COUNTY APPROVAL: Approved for recording per Dane Count action of by	ty Zoning and Land Regulation Committee
	Authorized Representative
DECISION OF DEEDS OFFICIALLY Passived for record this	day of
REGISTER OF DEEDS CERTIFICATE: Received for record this 20 at o'clock,M., and recorded in	
Maps of Dane Co., on Pages	or certified Survey
ROBERTA	Register of Deeds
NEW GLARUS	TALARCZYK LAND SURVEYS

SHEET 3 OF 3

JOB NO. 21160
POINTS 21160
DRWG. 21160_1
DRAWN BY JMB

517 2nd Avenue New Glarus, WI 53574 608-527-5216 www.talarczyksurveys.com