Dane County Rezone Petition

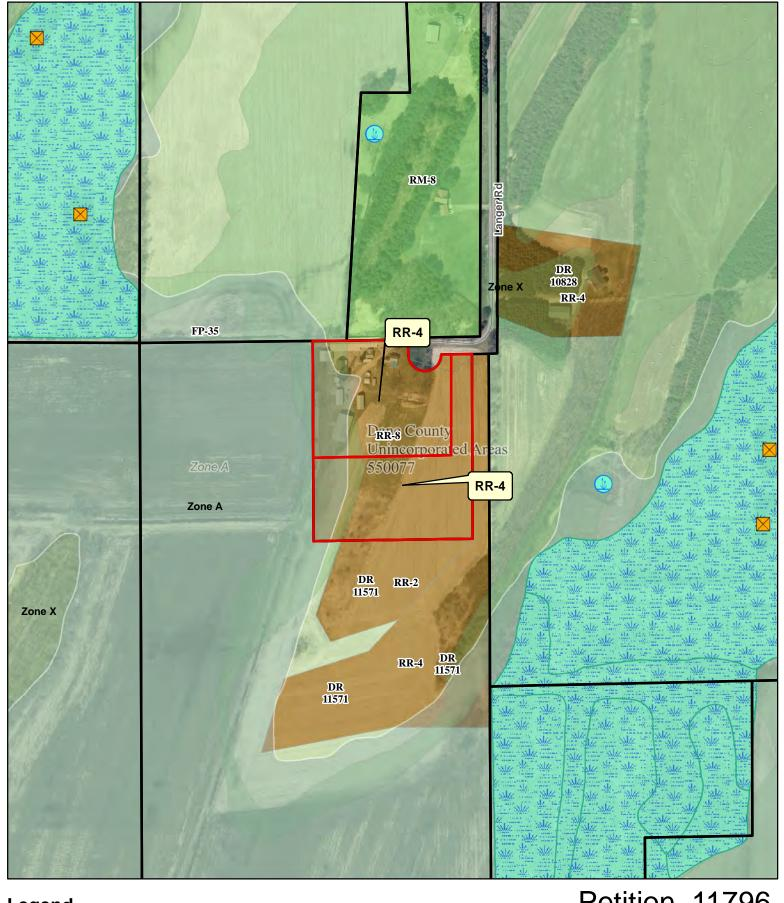
 Application Date
 Petition Number

 11/18/2021
 DCPREZ-2021-11796

 01/25/2022
 DCPREZ-2021-11796


OV	VNER INFORMATIO	N		AC	GENT INFORMATION	
OWNER NAME SCOTT & CARLA FISCHER		PHONE (with Code) (608) 695	lв	GENT NAME IRRENKOTT SUR	VEYING INC Code)	(with Area 837-7463
BILLING ADDRESS (Number 5408 LANGER RD	er & Street)	•		DDRESS (Number & Stree 677 N. BRISTOL S		
(City, State, Zip) MARSHALL, WI 535	559			city, State, Zip) Sun Prairie, WI 535	90	
E-MAIL ADDRESS				MAIL ADDRESS	kottsurveying.com	
ADDRESS/L	OCATION 1	ADI	DRESS/LC	DCATION 2	ADDRESS/LOCATI	ON 3
ADDRESS OR LOCATION OF REZONE		ADDRESS OR LOCAT		ION OF REZONE	ADDRESS OR LOCATION OF REZON	
5408 Langer Road						
TOWNSHIP MEDINA	SECTION T	OWNSHIP		SECTION	TOWNSHIP SE	CTION
PARCEL NUMBE	ERS INVOLVED	PARC	CEL NUMBER	RS INVOLVED	PARCEL NUMBERS INV	DLVED
0812-203	3-8510-1					
		RE	ASON FOR	RREZONE		
	ROM DISTRICT:				STRICT:	ACRES
RR-8 Rural Residen	itial District		RR-4 Rura	al Residential Distr	ict	10.0
C.S.M REQUIRED?	PLAT REQUIRED?	_	TRICTION IIRED?	INSPECTOR'S INITIALS	SIGNATURE:(Owner or Agen	t)
✓ Yes No	Yes No	Yes Applicant Initia	☑ No	RWL1	PRINT NAME:	
COMMENT: The building coverage	RR-4 Zoning Dise. Please verify cexceed 10% build	trict has compliand	a maxim		DATE:	

Form Version 04.00.00



Legend Wetland Significant Soils Floodplain Class 1 Class 2

Petition 11796 SCOTT & CARLA FISCHER





Dane County Department of Planning and Development

Zoning Division Room 116, City-County Building 210 Martin Luther King Jr. Blvd. Madison, Wisconsin 53703 (608) 266-4266

Application	Fees
General:	\$395
Farmland Preservation:	\$495
Commercial:	\$545

- PERMIT FEES DOUBLE FOR VIOLATIONS.
- ADDITIONAL FEES MAY APPLY. CONTACT DANE COUNTY ZONING AT 608-266-4266 FOR MORE INFORMATION.

			APPLICANT IN	NFORMATION			
roperty Own	ner Name:	Scott and Carla F	ischer	Agent Name:	Birrenko	tt Surveying	
Address (Number & Street): 5408 Langer Road		ad	Address (Number & Street):	1677 N.	Bristol Street		
Address (City, State, Zip): Marshall, WI 53559		559	Address (City, State, Zip):	Sun Prairie, WI 53590			
mail Address	s:			Email Address:	mpynnor	nen@birrenkottsurveying.com	
hone#:		608-695-5238		Phone#:	608-837-	-7463	
			PROPERTY IN	IFORMATION			
ownship:	Medina		Parcel Number(s):	0812-203-8510-1			
Section:	20	Prop	erty Address or Location:		The Colonian		
			REZONE DE	SCRIPTION			
Reason for t	the request. In			ailed explanation of the rezont lots to be created, and an	y other	Is this application being submitted to correct a violation?	
relevant info	ormation. For r	nore significant develo		additional pages as needed. ot for possible sale.		Yes No	
elevant info	ormation. For r	nore significant develo	opment proposals, attach a			Yes No Acres	
elevant info	ormation. For r	nore significant develo	opment proposals, attach angs to have an extra lo	ot for possible sale.			
relevant info	ermation. For reasoning Spl	nore significant develor itting off the buildir Zoning ct(s)	opment proposals, attach angs to have an extra lo	ot for possible sale.			

Department staff to access the property if necessary to collect information as part of the review of this application. Any

Owner/Agent Signature

agent signing below verifies that he/she has the consent of the owner to file the application.

FOR BIREENKOTT SURVEYING Date 11/18/21

BIRRENKOTT SURVEYING

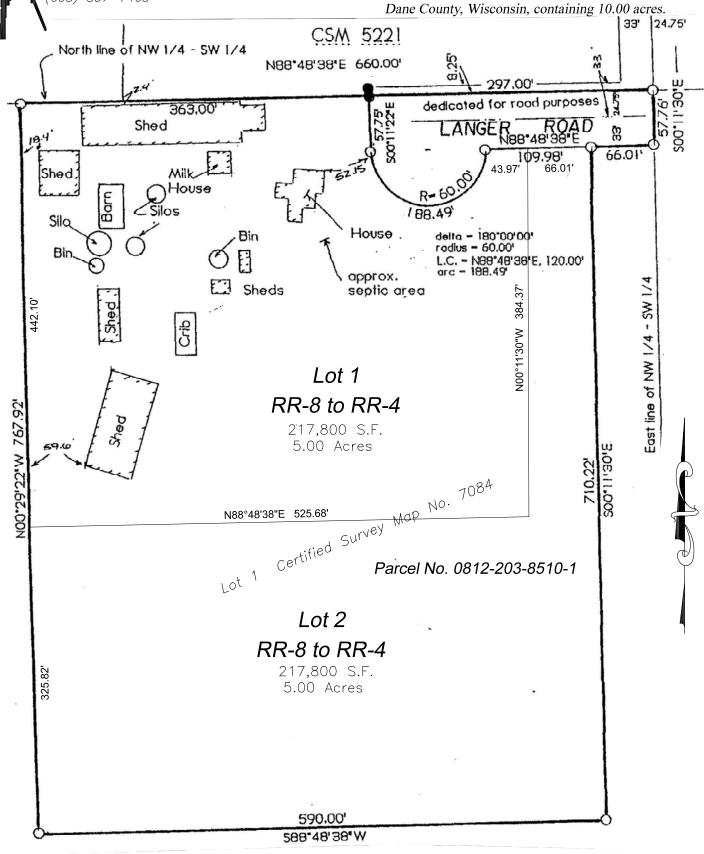
November 18, 2021 SHEET 1 OF 1

Office Map No. 210628-Zone

ZONING MAP

Zoning Description (RR-8 to RR-4):

P.O. Box 237 1677 N. Bristol Street Sun Prairie, Wl. 53590 (608) 837–7463 Lot 1, Certified Survey Map No. 7084 as recorded in Volume 35 of Certified Survey Maps of Dane County on Pages 321-323, being part of the Northwest ¹/₄ of the Southwest ¹/₄, Section 20, T8N, R12E, Town of Medina, Dane County, Wisconsin, containing 10.00 acres.



100

SCALE 1" = 100'

200

Zoning Description (RR-8 to RR-4):

Lot 1, Certified Survey Map No. 7084 as recorded in Volume 35 of Certified Survey Maps of Dane County on Pages 321-323, being part of the Northwest ¼ of the Southwest ¼, Section 20, T8N, R12E, Town of Medina, Dane County, Wisconsin, containing 10.00 acres.