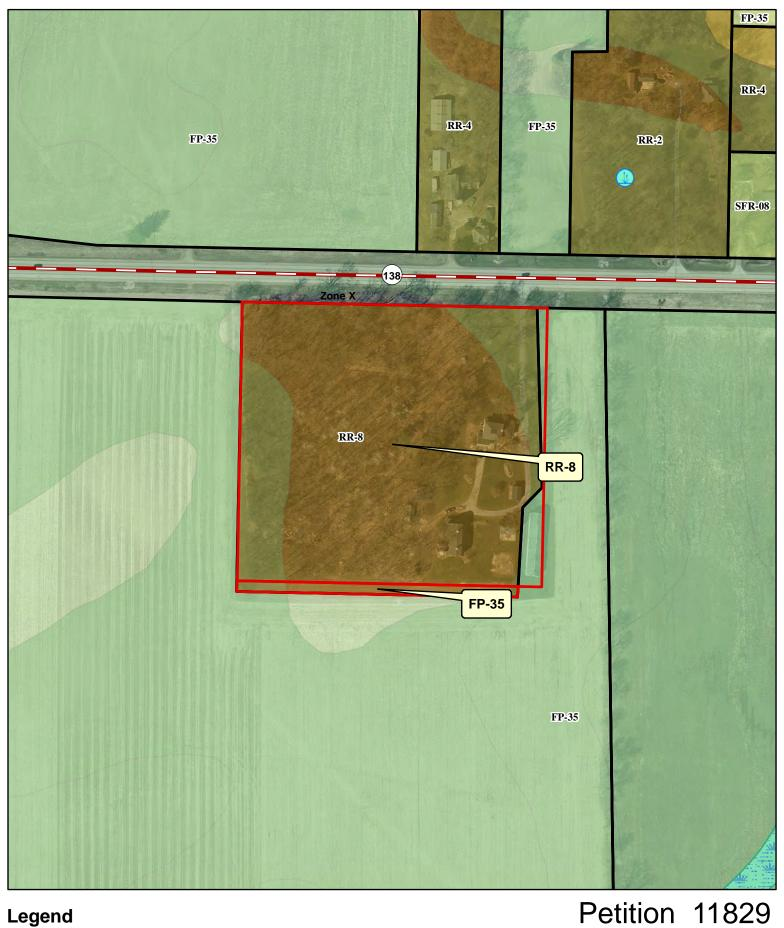
Dane County Rezone Petition

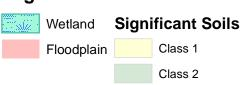
Application Date	Petition Number
03/15/2022	
Public Hearing Date	DCPREZ-2022-11829
05/24/2022	

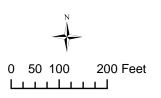
OWNER INFORMATION				AGENT INFORMATION			
OWNER NAME JERRY & SHARON WENDT		PHONE (with Code) (608) 345	WISCONSIN MAPP		PING LLC	PHONE (with Area Code) (608) 764-5602	
BILLING ADDRESS (Number & Street) 3511 STATE HIGHWAY 138				ADDRESS (Number & Street) 306 W QUARRY ST			
(City, State, Zip) STOUGHTON, WI 53589				(City, State, Zip) Deerfield, WI 53531			
E-MAIL ADDRESS jerry.j.wendt@gmail.com			E-MAIL ADDRESS wismapping@charter.net				
ADDRESS/LOCATION 1			DRESS/LC	OCATION 2	ADDRESS/L	OCATION 3	
ADDRESS OR LOCA	TION OF REZONE	ADDRESS OR LOCATION OF REZONE		ADDRESS OR LOCATION OF REZONE			
3511 State Hwy 138							
TOWNSHIP RUTLAND	SECTION T	OWNSHIP		SECTION	TOWNSHIP	SECTION	
PARCEL NUMBE	RS INVOLVED	PAR	CEL NUMBE	RS INVOLVED	PARCEL NUMBE	RS INVOLVED	
0510-111	-8520-0		0510-111-	8500-4			
		RE	EASON FOR	R REZONE			
FROM DISTRICT:			TO DISTRICT:			ACRES	
FP-35 Farmland Preservation District			RR-8 Rural Residential District			0.3	
RR-8 Rural Residential District			FP-35 Farmland Preservation District		0.3		
C.S.M REQUIRED?	PLAT REQUIRED?		STRICTION JIRED?	INSPECTOR'S INITIALS	SIGNATURE:(Owner	or Agent)	
☑ Yes ☐ No	☐ Yes ☑ No	Yes	☑ No	RWL1			
••					PRINT NAME:		
COMMENTS: TWO-	LOT CERTIFIED SU	RVEY MA	√P REQUIF	RED.			
					DATE:		
					- 1		

Form Version 04.00.00









JERRY & SHARON WENDT



Dane County Department of Planning and Development

Zoning Division Room 116, City-County Building 210 Martin Luther King Jr. Blvd. Madison, Wisconsin 53703 (608) 266-4266

Application	Fees
General:	\$395
Farmland Preservation:	\$495 *
Commercial:	\$545

ADDITIONAL FEES MAY APPLY. CONTACT DANE COUNTY ZONING AT 608-266-4266 FOR MORE INFORMATION.

			APPLICANT II	NFORMATION		
Property Owi	ner Name:	Terry d 5	happy 11) Endt	Agent Name:	/	V4
ddress (Nur	mber & Street):	3511 T 54A	te Hishway 138	Address (Number & Street):		
ddress (City	, State, Zip):	Stoughten	WI 53 589	Address (City, State, Zip):		
mail Addres	perty Owner Name: Terry of Shaken Wendt dress (Number & Street): 3611 5tate Highway 138 dress (City, State, Zip): 5 toughten wt 53389 all Address: Jerry J. Wendt @gma.1.com books: 608-877-0511 608-345-92		Email Address:			
hone#:		608-877	0511 608-345-92	Shone#:		
				NFORMATION		
Township:	Rutland		Parcel Number(s):	0510-111- 8250-0 8	520-0 and	1 0510-111-8500-4
iection:	11	Property Address or Location: 3511 STH 138, Stoughton, Wi			hton, Wi	
			REZONE D	ESCRIPTION		
Reason for	the request. I	rent and proposed I	please provide a brief but det and uses, number of parcels	or lots to be created, and a	ny other	Is this application being submitted to correct a violation?
relevant information of the property li	formation. For ine adjustment of the second	ent between adjaces to some significant de som	velopment proposals, attach			
relevant interpretation	formation. For ine adjustment of the property	more significant de ent between adja is 40 59 in 65 A	evelopment proposals, attach acent owners FURE ProfER RE Adjusts	ty - so Eas		
relevant interpretation	formation. For ine adjustment of the second	more significant de ent between adja is to significant de in to significant de in to significant de entre signific	evelopment proposals, attach acent owners FURE ProfER RE Adjusts	ty - so East		ad South Lal Exchange
relevant information of the property li	formation. For ine adjustment of the property	more significant de ent between adja	evelopment proposals, attach acent owners FURE ProfER RE Adjusts	ty - so East d for An oposed Zoning District(s)		ad South Lat Exchange Acres 0.3
relevant information of the property li	formation. For ine adjustment of the property	more significant de ent between adja is to significant de in to significant de in to significant de entre signific	evelopment proposals, attach acent owners FURE ProfER RE Adjusts	ty - so East		ad South Lal Exchange

Department staff to access the property if necessary to collect information as part of the review of this application. Any agent signing below verifies that he/she has the consent of the owner to file the application.

Owner/Agent Signature_

Date 3-6-2022

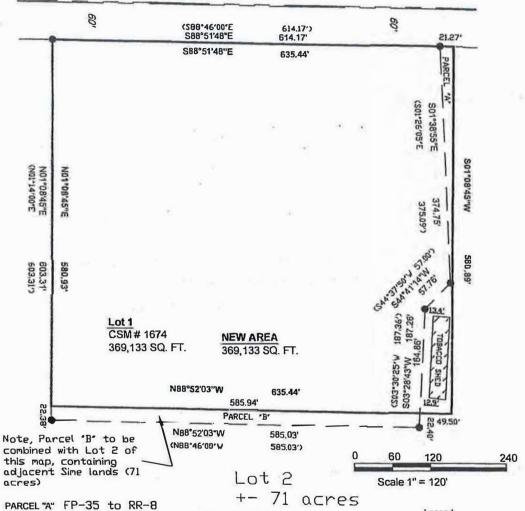
Preliminary Certified Survey Map

LOT 1, DANE COUNTY CERTIFIED SURVEY MAP NUMBER 1674, BEING PART OF THE NW 1/4 OF THE NE 1/4 OF SECTION 11, T.05N., R.10E., TOWN OF RUTLAND, DANE COUNTY, WISCONSIN.



Referred to the Dane County Coordinate System.

S.T.H. "138"



PART OF LOT 1, DANE COUNTY CERTIFIED SURVEY MAP NUMBER 1674. BEING PART OF THE NW 1/4 OF THE NE 1/4 OF SECTION 11, T.05N., R.10E., TOWN OF RUTLAND, DANE COUNTY, WISCONSIN.

BEGINNING AT THE NORTHEAST CORNER OF SAID LOT; THENCE S88°51'48"E, 21,27'; THENCE S01°08'45'W, 580.89'; THENCE N88°52'03'W, 49.50'; THENCE N03°28'43"E, 164.86"; THENCE N44°41'14"E, 57.76"; THENCE NO1*38'55"W, 374.75' TO THE POINT OF BEGINNING. THE ABOVE DESCRIBED CONTAINING 13,101 SQUARE FEET.

PARCEL "B" RR-8 to FP-35 PART OF LOT 1, DANE COUNTY CERTIFIED SURVEY MAP NUMBER 1674, BEING PART OF THE NW 1/4 OF THE NE 1/4 OF SECTION 11. T.05N., R.10E., TOWN OF RUTLAND, DANE COUNTY, WISCONSIN.

BEGINNING AT THE SOUTHWEST CORNER OF SAID LOT 1; THENCE N01*08'45"E. 22.38'; THENCE S88°52'03"E, 585.94'; THENCE S03°28'43'W, 22.40'; THENCE N88°52'03"W, 585.03' TO THE POINT OF BEGINNING. THE ABOVE DESCRIBED CONTAINING 13,101 SQUARE FEET.

= 3/4"dia. iron rod found unless otherwise noted

O = 3/4" X 18" rebar set 1.5lbs. per Lineal Foot Parentheses indicate

recorded as values.

Prepared for: Jerry & Sharon Wendt 3511 State Highway 138 Stoughton, WI. 53589

Wisconsin Mapping, LLC

surveying and reopping services 306 West Quarry Street, Deerfield, Wisconsin 53531 (608) 764-5602

Dwg. No.	5738-21	Date	03/04/2022
Sheet 1	of	1	