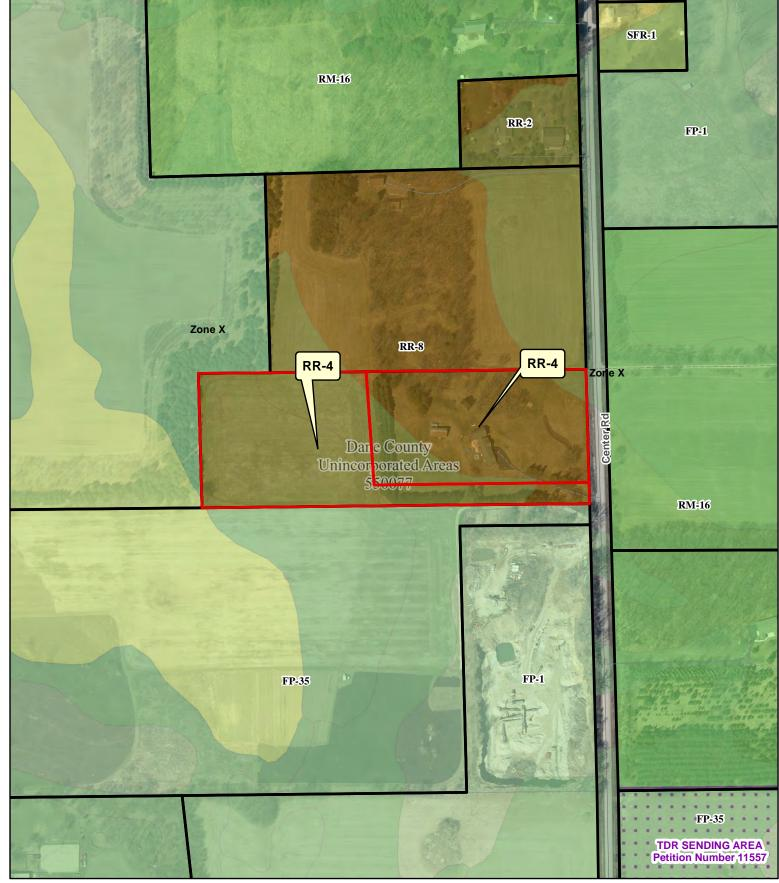
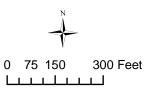
Dana County Bazana Batitian				Application Date	Petition Number		
Dane County Rezone Petition				04/26/2022			
				Public Hearing Date	DCPREZ-2022	-11853	
				07/26/2022			
OWNER INFORMATION				AGENT INFORMATION			
OWNER NAME		PHONE (with		GENT NAME		NE (with Area	
KEVIN W HAHN	<sup>Code)</sup> (608) 333·	-5607	BIRRENKOTT SURVEYING (608) 837-746				
BILLING ADDRESS (Number & Street) 439 CENTER RD				ADDRESS (Number & Street) PO BOX 237			
(City, State, Zip) OREGON, WI 53575				(City, State, Zip) Sun Prairie, WI 53590			
E-MAIL ADDRESS nelsonexcavatingandson@gmail.com				E-MAIL ADDRESS ccasson@birrenkottsurveying.com			
ADDRESS/L	OCATION 1	ADI	DRESS/LO	OCATION 2 ADDRESS/LOCATION 3			
ADDRESS OR LOCATION OF REZONE		ADDRESS OR LOCATION OF REZONE		ADDRESS OR LOCATION OF REZONE			
439 Center Road							
TOWNSHIP RUTLAND	SECTION T	OWNSHIP		SECTION	TOWNSHIP	SECTION	
PARCEL NUMBE		PARCEL NUMBERS INVOLVED PARCEL NUMBER		PARCEL NUMBERS I	NVOLVED		
0510-281	-9500-7						
		RE	ASON FO	R REZONE			
CREATING ONE RESIDENTIAL LOT							
FR	ROM DISTRICT:			TO DISTRICT:			
RR-8 Rural Residen		RR-4 Rural Residential District			12		
C.S.M REQUIRED?	PLAT REQUIRED?	DEED RES REQU	TRICTION	INSPECTOR'S INITIALS	SIGNATURE:(Owner or Ag	gent)	
🗹 Yes 🗌 No	🗌 Yes 🗹 No	Yes	🗹 No	RWL1			
Applicant Initials Applicant Initials Applicant Initials		als		PRINT NAME:			
					DATE:		

Form Version 04.00.00



## Legend

Male -	Wetland	Significant Soils		
	Floodplain		Class 1	
			Class 2	

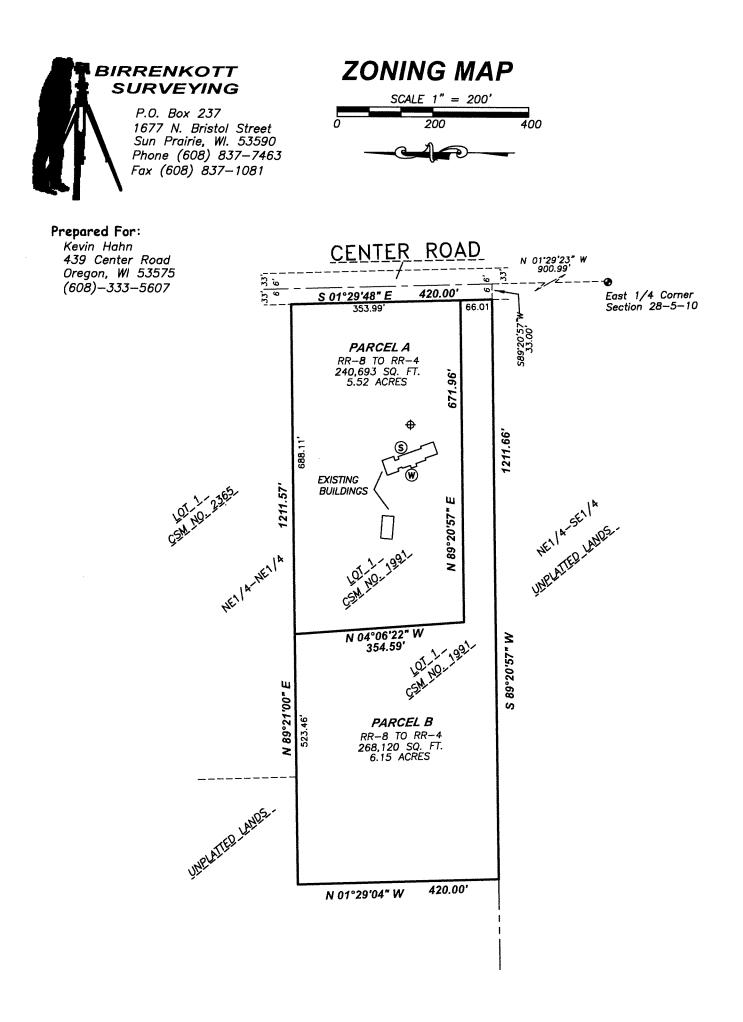


## Petition 11853 KEVIN W HAHN

Dane County **Application Fees** Department of Planning and Development General: \$395 Zoning Division Farmland Preservation: \$495 Room 116, City-County Building 210 Martin Luther King Jr. Blvd. Commercial: \$545 PERMIT FEES DOUBLE FOR VIOLATIONS. ADDITIONAL FEES MAY APPLY. CONTACT DANE COUNTY ZONING AT 608-266-4266 FOR MORE INFORMATION. Madison, Wisconsin 53703 (608) 266-4266 **REZONE APPLICATION** APPLICANT INFORMATION Property Owner Name: Kevin HAAN CHRIS CASSON Agent Name: Address (Number & Street): 439 Center ROAD Address (Number & Street): Po Box 237 Address (City, State, Zip): ORELON, WE 53575 SUN PRIMIRIE, WI 53590 Address (City, State, Zip): Email Address: nelson excavatingandson e Email Address: CCasson @ birren Kott Surveying Phone#: 608-333-5607 gmail.com Phone#: 608-837-7463 **PROPERTY INFORMATION** Township: RUTLAND Parcel Number(s): 0510 - 281- 9500-7 Section: 28 Property Address or Location: 439 Center ROAD, Dreyon, WI 53515 **REZONE DESCRIPTION** Reason for the request. In the space below, please provide a brief but detailed explanation of the rezoning Is this application being request. Include both current and proposed land uses, number of parcels or lots to be created, and any other submitted to correct a violation? relevant information. For more significant development proposals, attach additional pages as needed. Yes No 🔀 Create 2- Lot Com. Create Another Lot for Residential Parcel **Existing Zoning Proposed Zoning** Acres District(s) District(s) RR-8 RR-4 12-0 ARES Applications will not be accepted until the applicant has contacted the town and consulted with department staff to determine that all necessary information has been provided. Only complete applications will be accepted. All information from the checklist below must be included. Note that additional application submittal requirements apply for commercial development proposals, or as may be required by the Zoning Administrator. QLegal description MInformation for XScaled drawing of □ Pre-application Application fee (nonproposed property of zoning commercial development consultation with town refundable), payable to boundaries boundaries (if applicable) and department staff the Dane County Treasurer I certify by my signature that all information provided with this application is true and correct to the best of my knowledge and understand that submittal of false or incorrect information may be grounds for denial. Permission is hereby granted for Department staff to access the property if necessary to collect, information as part of the review of this application. Any agent signing below verifies that/he/she has the consent of the owner to file the application.

Owner/Agent Signature 7

Date 4-21-22



Legend:

(\$) = Septic Tank ⊕ = Septic Vent (₩) = Well

## Zoning Description: RR-8 TO RR-4

Lot 1, Certified Survey Map No. 1991, located in the Northeast 1/4 of the Northeast 1/4, Section 28, T5N, R10E, Town of Rutland, Dane County, Wisconsin. Containing 508,813 square feet or 11.68 acres.