Dane County Rezone Petition

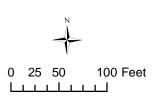
Application Date	Petition Number
01/17/2022	
Public Hearing Date	DCPREZ-2022-11809
03/22/2022	

OV	VNER INFORMATIO	N		AG	ENT INFORMATION	ON		
OWNER NAME R & J ACRES LLC C/O BEVERLY TUC	KER	PHONE (with Code) (608) 712	IT.	GENT NAME ALARCZYK LAND	SURVEYS	PHONE (with Area Code) (608) 527-5216		
BILLING ADDRESS (Numbe 8982 COUNTY HIG			ADDRESS (Number & Street) 517 2ND AVE					
(City, State, Zip) MT HOREB, WI 535	572		(City, State, Zip) New Glarus, WI 53574					
E-MAIL ADDRESS dennisbev@tds.ne	et			MAIL ADDRESS ob@talarczysurvey	/s.com			
ADDRESS/L	OCATION 1	AD	DRESS/LC	OCATION 2	ADDRESS,	/LOCATION 3		
ADDRESS OR LOCA	ATION OF REZONE	ADDRESS OR LOCATION OF REZONE			ADDRESS OR LOC	ADDRESS OR LOCATION OF REZONE		
East of 1985 Spring	Road Road							
TOWNSHIP SPRINGDALE		OWNSHIP		SECTION	TOWNSHIP	SECTION		
PARCEL NUMBE	RS INVOLVED	PAR	CEL NUMBER	S INVOLVED	PARCEL NUMI	BERS INVOLVED		
0607-254	l-8335-8							
		RE	EASON FOR	REZONE				
FR	OM DISTRICT:			ACRES				
RM-16 Rural Mixed-	Use District		RR-1 Rural Residential District			1.35		
RM-16 Rural Mixed-	Use District		AT-35 Agriculture Transition District			0.45		
C.S.M REQUIRED?	PLAT REQUIRED?		STRICTION JIRED?	INSPECTOR'S INITIALS	SIGNATURE:(Owne	er or Agent)		
☑ Yes ☐ No	Yes 🗹 No	Yes	☑ No	RWL1				
Applicant Initials	Applicant Initials	Applicant Init	ials		PRINT NAME:			
					DATE:			

Form Version 04.00.00







Petition 11809 R & J ACRES LLC c/o Beverly Tucker



Dane County Department of Planning and Development

Zoning Division Room 116, City-County Building 210 Martin Luther King Jr. Blvd. Madison, Wisconsin 53703 (608) 266-4266

Application	Fees
General:	\$395
Farmland Preservation:	\$495
Commercial:	\$545

PERMIT FEES DOUBLE FOR VIOLATIONS.

ADDITIONAL FEES MAY APPLY, CONTACT DANE COUNTY ZONING AT 608-266-4266 FOR MORE INFORMATION.

			REZONE AF	PLIC	CATION			
			APPLICANT II	VFORI	NATION			
es,	J Acres	s, LLC (o Beverly Tucker)	Agent N	lame:	Bob Talar	czyk	
8982 County Road G		G	Address	(Number & Street):	517 2nd A	venue		
b, \	Horeb	o, WI 535	72	Address	(City, State, Zip):	New Glaru	us, WI 53574	
ev@	nnisbev	v@tds.n	t	Email A	ddress:	bob@talarczyksurveys.com		
2-9	8) 712	2-9046		Phone#		(608) 527-5216		
			PROPERTY IN	IFORIV	IATION			
			Parcel Number(s):	06072	5483358			
		Prop	operty Address or Location: Spring Rose Rd, Verona					
			REZONE DE	SCRIP	TION	-		
opo:	and prop	posed land	se provide a brief but deta uses, number of parcels o pment proposals, attach a	or lots to	be created, and a	ny other	Is this application being submitted to correct a violation? Yes No	
	ing			oosed Z			Acres	
District(s)		District(s)						
RM-16		RR-1		1.35				
RM-16				AT-35			*0.45	
sar ckli nmo escr	check check comr	ary info klist b mercial scription	mation has been pi low must be in	rovide cluded als, or a	d. Only complete. Note that as may be requ	ete applica addition ired by the on with town	ted with department staff ations will be accepted. All application submittal Zoning Administrator. Application fee (non-refundable), payable to the Dane County Treasurer	
escr ng ries	check r comr egal des f zoning oundarion that all mittal c	eklist be mercial of scription going ies	low must be in evelopment proposation. Information for commercial develop (if applicable) ion provided with the incorrect information.	oment is applon may	ic	Note that may be required and department of grounds for grounds for the man and the grounds for the man are grounds for the ma		

agent signing below verifies that he/she has the consent of the owner to file the application.

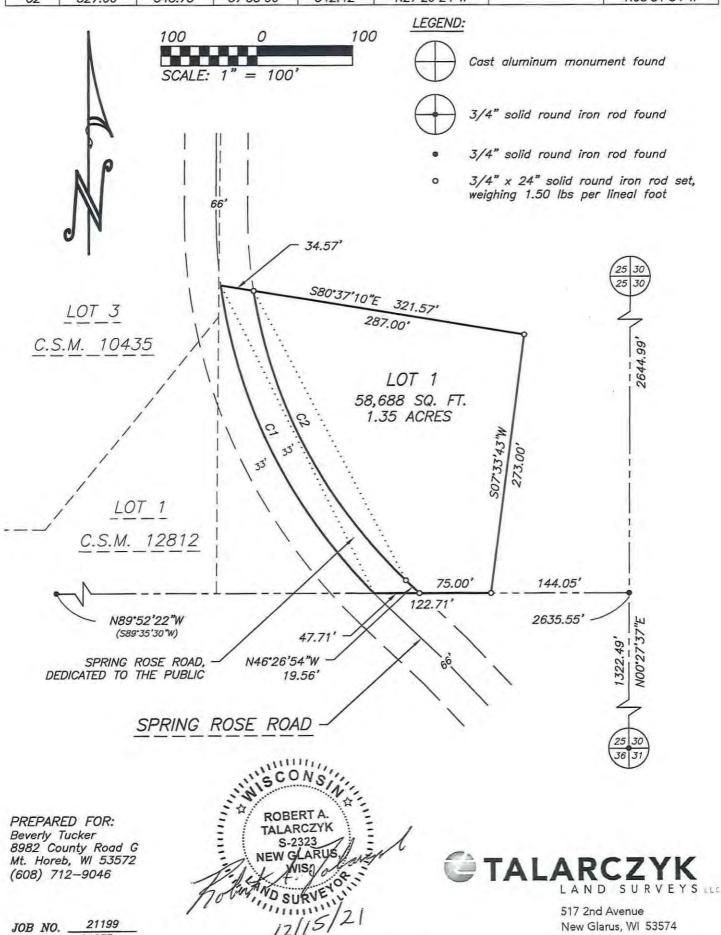
Owner/Agent Signature_

CERTIFIED SURVEY MAP NO.

Part of the Northeast 1/4 of the Southeast 1/4 of Section 25, Town 6 North, Range 7 East, Town of Springdale, Dane County, Wisconsin.

CURVE TABLE

CURVE	RADIUS	ARC	DELTA ANGLE	CHORD	CH. BEARING	TAN. BEARING-IN	TAN. BEARING-OUT
C1	560.00'	366.13	37'27'38"	359.65'	N26°10'25"W	N44°54'14"W	N07*26'36"W
C2	527.00'	348.75	37'55'00"	342.42'	N27*29'24"W		N08*31'54"W



SHEET 1 OF 3

608-527-5216

www.talarczyksurveys.com

21033

FLS

POINTS 21033 DRWG. 21199_1

DRAWN BY _

PLAT OF SURVEY

That part of the Northeast 1/4 of the Southeast 1/4 of Section 25, Town 6 North, Range 7 East, Town of Springdale, Dane County, Wisconsin, bounded and described as follows:

Commencing at the Southeast corner of said Section 25; thence N00°27'37"E, 1322.49' to the Southeast corner of the Northeast 1/4 of the Southeast 1/4 of Section 25; thence N89°52'22"W along the South line of the Northeast 1/4 of the Southeast 1/4 of Section 25, 266.76' to the centerline of Spring Rose Road and the point of beginning; thence N89°52'22"W along the South line of the Northeast 1/4 of the Southeast 1/4 of Section 25, 164.83'; thence N00°44'39"E (recorded as N00°10'07"E), 337.87' to the centerline of Spring Rose Road; thence Southeasterly, 381.68' along the centerline of Spring Rose Road and the arc of a curve to the left whose radius is 560.00' and whose chord bears \$25°22'42"E, 374.33' to the point of beginning, subject to a public road right of way for Spring Rose Road.

NOTES.

1.) Bearings are referenced to the Wisconsin County Coordinate System, Dane County Zone, NAD83 (2011), in which the East line of the Southeast 1/4 of Section 25 bears NO0*27'37"E.

2.) Recorded data, when different than measured, is shown in parenthesis.

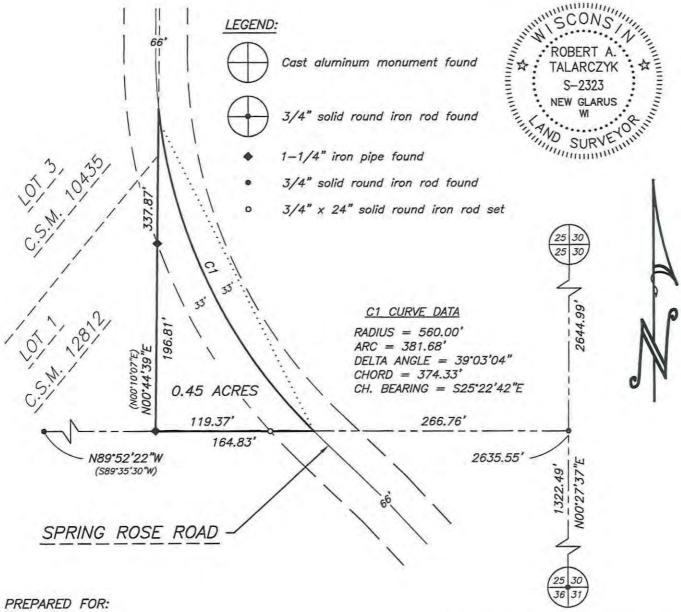
I hereby certify that this survey complies with Chapter A—E 7 of the Wisconsin Administrative Code, that I have surveyed, monumented, and mapped the lands described hereon, and that this map is a correct representation thereof in accordance with the information provided.

December 15, 2021

Robert A. Talarczyk, P.L.S.

LEGEND:

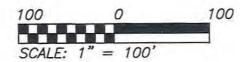
LEGEND:



PREPARED FOR: Beverly Tucker 8982 County Road G Mt. Horeb, WI 53572 (608) 712-9046

TALARCZYK
LAND SURVEYS LES

JOB NO. 21199
POINTS 21033
DRWG. 21199_2
DRAWN BY FLS



517 2nd Avenue New Glarus, WI 53574 608-527-5216 www.talarczyksurveys.com

RM-16 to RR-1

That part of the Northeast 1/4 of the Southeast 1/4 of Section 25, Town 6 North, Range 7 East, Town of Springdale, Dane County, Wisconsin, bounded and described as follows:

Commencing at the Southeast corner of said Section 25; thence N00°27'37"E, 1322.49' to the Southeast corner of the Northeast 1 / 4 of the Southeast 1 / 4 of Section 25; thence

N89°52'22"W along the South line of the Northeast 1/4 of the Southeast 1/4 of Section 25, 144.05' to the point of beginning; thence N89°52'22"W along the South line of the Northeast 1/4 of the Southeast 1/4 of Section 25, 122.71' to the centerline of Spring Rose Road; thence Northwesterly 366.13', along said centerline and the arc of a curve to the right whose radius is 560.00' and whose chord bears N26°10'25"W, 359.65'; thence S80°37'10"E, 321.57'; thence S07°33'43"W, 273.00' to the point of beginning.

RM-16 to AT-35

That part of the Northeast 1 / 4 of the Southeast 1 / 4 of Section 25, Town 6 North, Range 7 East, Town of Springdale, Dane County, Wisconsin, bounded and described as follows: Commencing at the Southeast corner of said Section 25; thence N00°27′37″E, 1322.49′ to the Southeast corner of the Northeast 1/4 of the Southeast 1/4 of Section 25; thence N89°52′22″W along the South line of the Northeast 1/4 of the Southeast 1/4 of Section 25, 266.76′ to the centerline of Spring Rose Road and the point of beginning; thence N89°52′22″W along the South line of the Northeast 1/4 of the Southeast 1/4 of Section 25, 164.83′, thence N00°44′39″E {recorded as N00°10′07″E), 337.87′ to the centerline of Spring Rose Road; thence Southeasterly, 381.68′ along the centerline of Spring Rose Road and the arc of a curve to the left whose radius is 560.00′ and whose chord bears S25°22′42″E, 374.33′ to the point of beginning, subject to a public road right of way for Spring Rose Road.