Dane County Rezone Petition

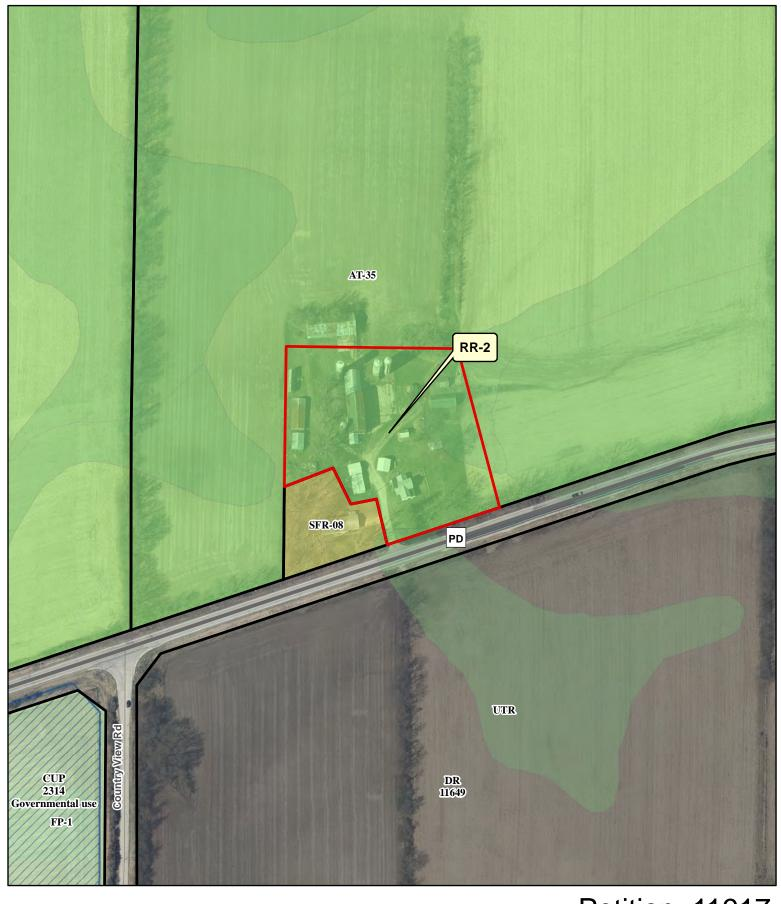
 Application Date
 Petition Number

 11/16/2022
 DCPREZ-2022-11917

 01/24/2023
 DCPREZ-2022-11917

OWNER INFORMATION				AGENT INFORMATION			
OWNER NAME MARVIN O & DIXIE L SCHWENN		PHONE (with Code) (608) 279	7050 D	D'ONOFRIO KOTTKE AND Code)		HONE (with code) 608) 206	
BILLING ADDRESS (Number & Street) 7562 COUNTY HIGHWAY PD				ADDRESS (Number & Street) 7530 WESTWARD WAY			
(City, State, Zip) VERONA, WI 53593			(City, State, Zip) Madison, WI 53717				
E-MAIL ADDRESS schwenn1@tds.net			E-MAIL ADDRESS nlockwood@donofrio.cc				
			DRESS/LC	OCATION 2	ADDRESS/LO	CATION	V 3
ADDRESS OR LOCATION OF REZONE		ADDRESS OR LOCATION OF REZONE		ION OF REZONE	ADDRESS OR LOCATION OF REZ		EZONE
7562 County Hwy Pl)						
TOWNSHIP VERONA	SECTION T	FOWNSHIP		SECTION	TOWNSHIP	SECTI	ION
PARCEL NUMBE	RS INVOLVED	PARC	CEL NUMBERS INVOLVED		PARCEL NUMBERS	PARCEL NUMBERS INVOLVED	
0608-082	-8000-8	0608-082-9502-0					
		RE	ASON FOR	REZONE			
	OM DISTRICT:				STRICT:		ACRES
AT-35 Agriculture Tr	ansition District		RR-2 Rura	al Residential Distri	ct		3.1
C.S.M REQUIRED?	PLAT REQUIRED?	_	STRICTION IIRED?	INSPECTOR'S INITIALS	SIGNATURE:(Owner or	Agent)	
☑ Yes ☐ No	Yes 🗹 No	Yes	☑ No	RWL1			
Applicant Initials Applicant Initials A		Applicant Initia	als		PRINT NAME:		
					DATE:		

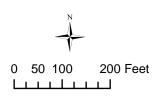
Form Version 04.00.00



Legend

Wetland **Significant Soils**Class 1

Class 2



Petition 11917 MARVIN O & DIXIE L SCHWENN



Dane County Department of Planning and Development

Zoning Division Room 116, City-County Building 210 Martin Luther King Jr. Blvd. Madison, Wisconsin 53703 (608) 266-4266

Application	Fees
General:	\$395
Farmland Preservation:	\$495
Commercial:	\$545

- PERMIT FEES DOUBLE FOR VIOLATIONS.
- ADDITIONAL FEES MAY APPLY. CONTACT DANE COUNTY ZONING AT 608-266-4266 FOR MORE INFORMATION.

REZONE APPLICATION

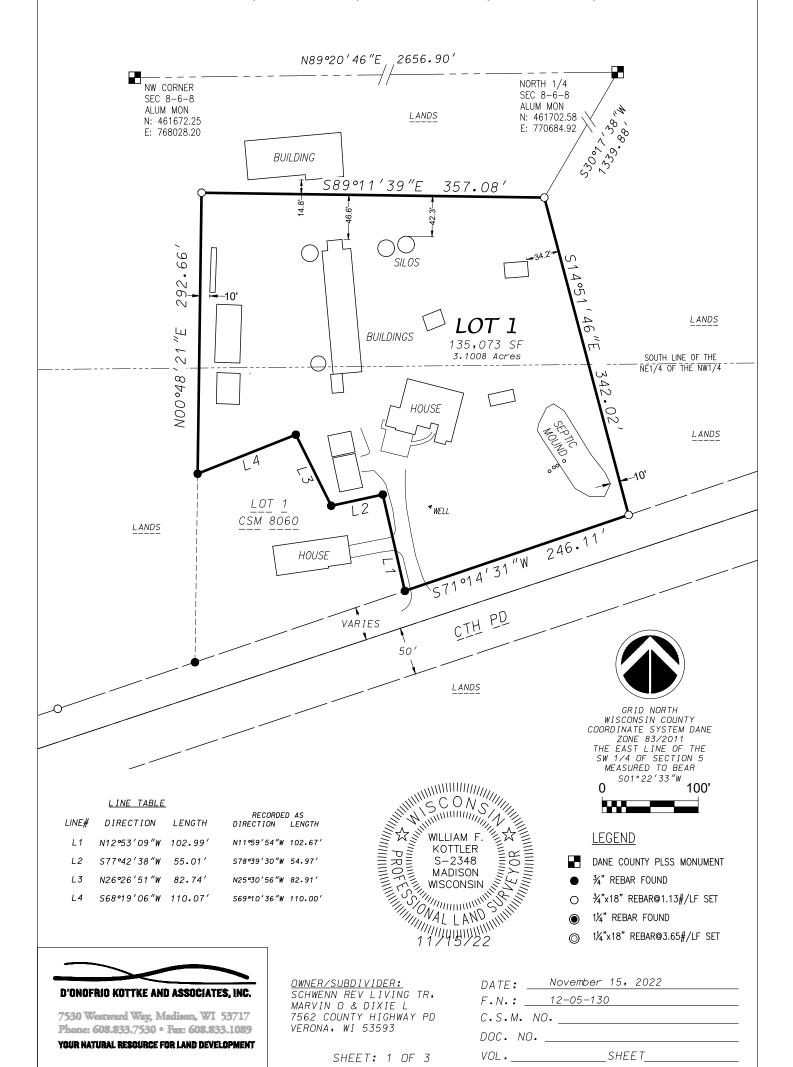
			APPLICANT I	NFORMATION			
Property Ov	vner Name:	Marvin O. and Dixie L. Schwenn		Agent Name:	D'Onofrio Kottke and Associates, Ir		
Address (Nu	umber & Street): 7562 County Highway PD		Address (Number & Street):				
Address (City, State, Zip): Verona, WI 53593 Email Address: schwenn1@tds.net		Address (City, State, Zip): Madison, WI 53717 Email Address: nlockwood@donofrio					
				od@donofrio.cc			
Phone#:		608-279-7359		Phone#:	608-206-6873		
			PROPERTY I	IFORMATION			
Township:	Verona T6N	1 R8E	Parcel Number(s):	Part of 0608-082-800	0-8 and P	Part of 0608-082-9502-0	
Section:	Section 8			: 7562 County Highway PD			
			REZONE D	ESCRIPTION			
request. In	clude both curr	ent and proposed	, please provide a brief but det land uses, number of parcels o evelopment proposals, attach	or lots to be created, and ar	ny other	Is this application being submitted to correct a violation? Yes No	
Create +/-	3 acre lot w		outbuildings for owner to I T-35.	retain and rezone RR-	2 as define	ed on attached preliminary	
Create +/-	3 acre lot w nnant area to	ith house and o	T-35.		2 as define		
Create +/-	3 acre lot w	ith house and o o stay zoned A Zoning	T-35.	retain and rezone RR-2 posed Zoning District(s)	2 as define	ed on attached preliminary Acres	
Create +/-	3 acre lot winnant area to	ith house and of stay zoned A Zoning ct(s)	T-35.	posed Zoning	2 as define		
Create +/-	3 acre lot with an ant area to Existing Distri	ith house and of stay zoned A Zoning ct(s)	T-35.	posed Zoning District(s)	2 as define	Acres	
Create +/-	3 acre lot with an ant area to Existing Distri	ith house and of stay zoned A Zoning ct(s)	T-35.	posed Zoning District(s)	2 as define	Acres	
Create +/- CSM. Rer Application to determination	Existing Distri AT- ons will not mine that a	Zoning ct(s) be accepted all necessary in the checklist	T-35. Propulation of the applicant has continuous cont	oosed Zoning District(s) RR-2 ontacted the town ar ovided. <u>Only comple</u> cluded. Note that	nd consul te applica addition	Acres 3.1 Ited with department staff ations will be accepted. All nal application submittal	

I certify by my signature that all information provided with this application is true and correct to the best of my knowledge and understand that submittal of false or incorrect information may be grounds for denial. Permission is hereby granted for Department staff to access the property if necessary to collect information as part of the review of this application. Any agent signing below verifies that he/she has the consent of the owner to file the application.

Owner/Agent Signature

PRELIMINARY CERTIFIED SURVEY MAP

PART OF THE NE 1/4 OF THE NW 1/4 AND PART OF THE SE 1/4 OF THE NW 1/4, SECTION 8; TOWNSHIP 6 NORTH, RANGE 8 EAST, TOWN OF VERONA, DANE COUNTY, WISCONSIN



PRELIMINARY CERTIFIED SURVEY MAP

PART OF THE NE 1/4 OF THE NW 1/4 AND PART OF THE SE 1/4 OF THE NW 1/4, SECTION 8; TOWNSHIP 6 NORTH, RANGE 8 EAST, TOWN OF VERONA, DANE COUNTY, WISCONSIN

SURVEYOR'S CERTIFICATE

I, William F. Kottler, Professional Land Surveyor, S-2348, do hereby certify that this survey is in full compliance with Chapter 236.34 of the Wisconsin Statutes and the Subdivision Regulations of the Town of Verona, Dane County, Wisconsin and under the direction of the owner(s) listed below, I have surveyed, divided and mapped the land described herein and that said map is a correct representation of the exterior boundaries of the land surveyed and the division thereof, and that this land is located in

Part of the NE 1/4 of the NW 1/4 and Part of the SE 1/4 of the NW 1/4, Section 8; All in Township 6 North, Range 8 East, Town of Verona, Dane County, Wisconsin, containing 135,073 square feet (3.1008 ACRES)

Commencing at the North 1/4 Corner of said Section 8; thence S 30° 17′ 38'' W, 1339.88 feet to the POINT OF BEGINNING; thence S 14° 51′ 46'' E, 342.02 feet to the North right-of-way line of CTH PD; thence along said North right-of-way line S 71° 14′ 31'' W, 246.11 feet to the Southeast corner of Lot 1 of CSM 8060; thence along the East line of said Lot 1 N 12° 53′ 09'' W, 102.99 feet to the North line of said Lot 1; thence along said North line S 77° 42' 38'' W, 55.01 feet; thence continuing along said North line N 26° 26' 51'' W, 82.74 feet; thence continuing along said North line S 68° 19' 06'' W, 110.07 feet; thence N 00° 48' 21'' E, 292.66 feet; thence S 89° 11' 39'' E, 357.08 feet to the POINT OF BEGINNING.

292.66 feet; thence S 89° 11′ 39″ E.	357.08 feet to the POINT OF BEGINNING.
Dated this <u>15th</u> day of <u>I</u>	MA SUMMINION STATE OF THE STATE
William F. Kottler, Professional Lan	KOTTLER KOTTLER S-2348 WADISON WISCONSIN WISCONSIN WALL LAND
<u>OWNER'S CERTIFICATE</u>	117715722
As owners, we hereby certify that we to be surveyed, divided, and mapped	e caused the land described on this certified survey map as represented on this map.
	uired by s236.10 or s236.12 Wisconsin Statutes and of Ordinances to be submitted to the Town of Verona and lation Committee for approval.
WITNESS the hand and seal of said ow.	mer(s)
This day of	·
owner signature	owner signature
print name	print name
STATE OF WISCONSIN) COUNTY OF DANE)S.S.	
	day of, the above ne person(s) who executed the foregoing instrument and
Natary Public Page Court III	. My commission expires:
Notary Public, Dane County, Wisconsi	[]

D'ONOFRIO KOTTKE AND ASSOCIATES, INC.

7530 Westward Way, Madison, WI 53717 Phone: 608.833.7530 • Pax: 608.833.1089

YOUR NATURAL RESOURCE FOR LAND DEVELOPMENT

OWNER/SUBDIVIDER: SCHWENN REV LIVING TR, MARVIN O & DIXIE L 7562 COUNTY HIGHWAY PD VERONA, WI 53593

SHEET: 2 OF 3

DATE: November 15, 2022

F.N.: 12-05-130

C.S.M. NO. _____

DOC. NO. ____

VOL. SHEET

PRELIMINARY CERTIFIED SURVEY MAP

PART OF THE NE 1/4 OF THE NW 1/4 AND PART OF THE SE 1/4 OF THE NW 1/4, SECTION 8; TOWNSHIP 6 NORTH, RANGE 8 EAST, TOWN OF VERONA, DANE COUNTY, WISCONSIN

<u>TOWN OF VERONA APPROVAL</u>
This Certified Survey is hereby approved for recording,
this day of, 20
Teresa Withee
Town of Verona Clerk
DANE COUNTY CERTIFICATE
Approved for recording by the Dane County Zoning and Land Regulation Committee
this day of , 20
Dan Everson, Authorized Representative
REGISTER OF DEEDS CERTIFICATE
Received for recording this day of, 20atM.
and recorded in Volume of Certified Survey Maps
on Pages as Document Number
Kristi Chlebowski, Dane County Register of Deeds



D'ONOFRIO KOTTKE AND ASSOCIATE	S, INC.
7530 Westward Way, Madison, WI Phone: 608.833.7530 • Fax: 608.83.	

YOUR NATURAL RESOURCE FOR LAND DEVELOPMENT

OWNER/SUBDIVIDER: SCHWENN REV LIVING TR, MARVIN O & DIXIE L 7562 COUNTY HIGHWAY PD VERONA, WI 53593

SHEET: 3 OF .

DATE:	November 15, 2022
F.N.:	12-05-130
C.S.M.	NO
DOC. N	o
VOL.	SHEET

AT-35 to RR-2

Part of the NE 1/4 of the NW 1/4 and Part of the SE 1/4 of the NW 1/4, Section 8; All in Township 6 North, Range 8 East, Town of Verona, Dane County, Wisconsin, containing 135,073 square feet (3.1008 ACRES)

Commencing at the North 1/4 Corner of said Section 8; thence S 30° 17' 38" W, 1339.88 feet to the POINT OF BEGINNING; thence S 14° 51' 46" E, 342.02 feet to the North right-of-way line of CTH PD; thence along said North right-of-way line S 71° 14' 31" W, 246.11 feet to the Southeast corner of Lot 1 of CSM 8060; thence along the East line of said Lot 1 N 12° 53' 09" W, 102.99 feet to the North line of said Lot 1; thence along said North line S 77° 42' 38" W, 55.01 feet; thence continuing along said North line N 26° 26' 51" W, 82.74 feet; thence continuing along said North line S 68° 19' 06" W, 110.07 feet; thence N 00° 48' 21" E, 292.66 feet; thence S 89° 11' 39" E, 357.08 feet to the POINT OF BEGINNING.