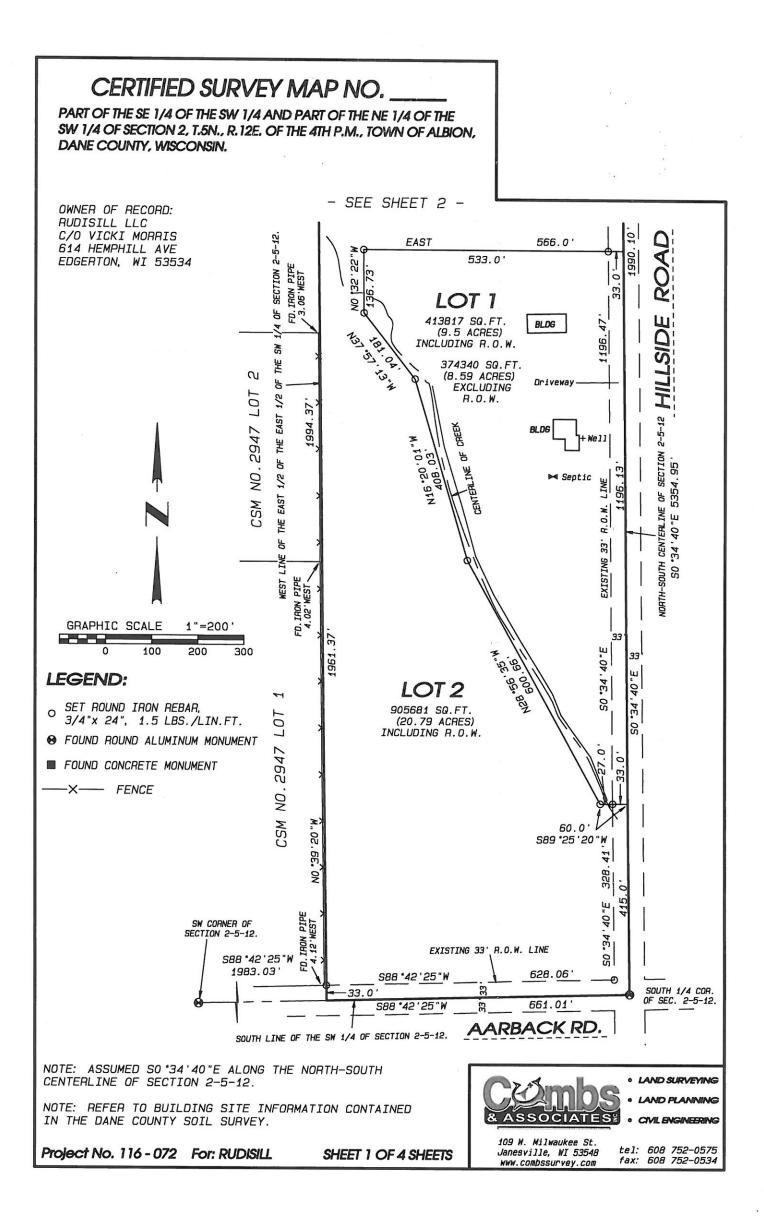
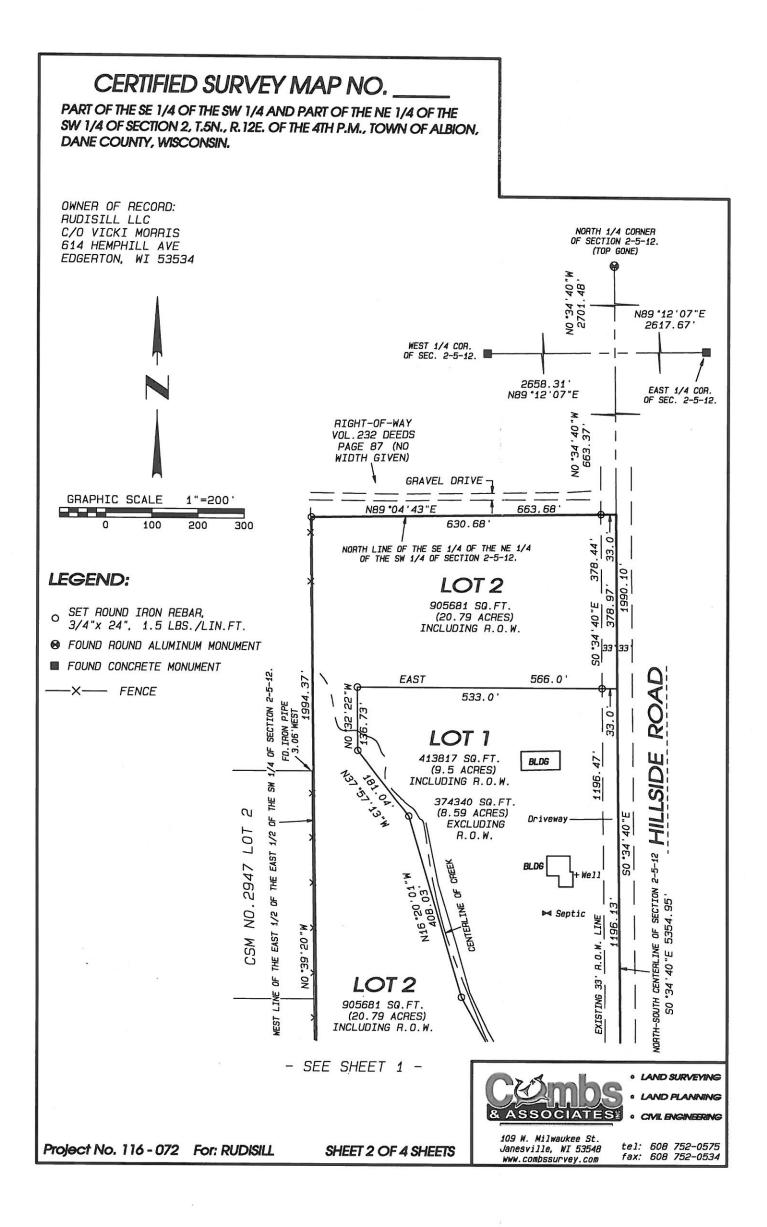
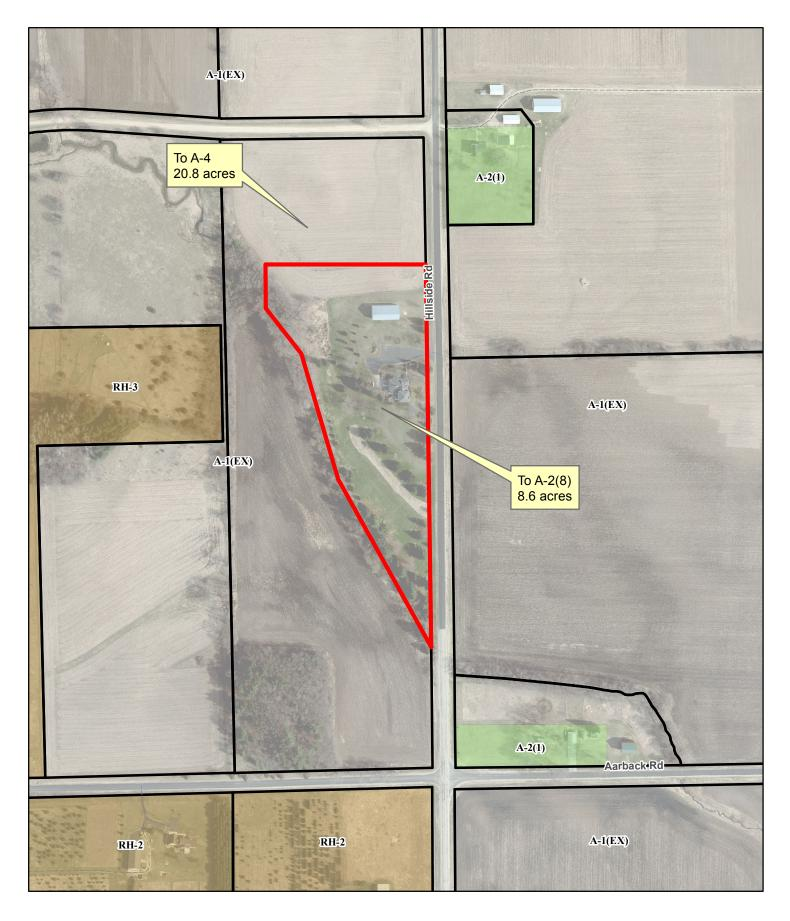
C C


Dane Count	v R	ezone &			Application Date	Petition Number			
-				06/06/2016	DCPREZ-2016-11004				
Conditional Use Permit					Public Hearing Date	C.U.P. Number			
					07/26/2016				
0	WNE	R INFORMATIO	ON		AC	GENT INFORMATION			
OWNER NAME RUDISILL LLC			PHONE (wit Code) (608) 28		AGENT NAME VICKI MORRIS	PHONE (wi Code) (608) 28			
BILLING ADDRESS (Number & Street) 614 HEMPHILL AVE					ADDRESS (Number & Street 614 HEMPHILL AVE				
(City, State, Zip) EDGERTON, WI 53534					(City, State, Zip) Edgerton, WI 53534				
E-MAIL ADDRESS vicki.s.morris@gma	il.con	n			E-MAIL ADDRESS vicki.s.morris@gmail.com				
ADDRESS/L	.OCA	TION 1	AL	DDRESS/L	OCATION 2	ADDRESS/LOCATIO	N 3		
ADDRESS OR LOCATI	ON OF	REZONE/CUP	ADDRESS	OR LOCATI	ON OF REZONE/CUP	ADDRESS OR LOCATION OF REZ	ONE/CUP		
1397 Hillside Road			421 Hillsi	de Road					
TOWNSHIP SECTION 2			rownship A	LBION	SECTION 02	TOWNSHIP SECT	ION		
PARCEL NUMBE	ERS IN	VOLVED	PAR		RS INVOLVED	PARCEL NUMBERS INVOL	VED		
0512-023-9500-5 05				0512-023	-8000-2				
RE	ASO	N FOR REZONE				CUP DESCRIPTION			
CREATING ONE R	ESID	ENTIAL LOT							
FROM DISTRICT:		TO DISTR	ICT:	ACRES	DANE COUNTY CO	DE OF ORDINANCE SECTION ACRES			
A-1Ex Exclusive Ag District		A-2 (8) Agricul District	ture	8.59					
A-1Ex Exclusive Ag A-4 Agricultu District		A-4 Agriculture	e District	20.8					
C.S.M REQUIRED?	PL	AT REQUIRED?		STRICTION UIRED?	INSPECTOR'S INITIAI	LS SIGNATURE:(Owner or Agent)			
🗹 Yes 🗌 No		Yes 🗹 No	Yes	🗹 No	RLB				
Applicant Initials	Applic	ant Initials	Applicant Ini	tials	-	PRINT NAME:			
						DATE			
						DATE:			

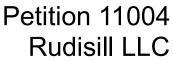
Form Version 03.00.03











Dane County Rezone &



Conditional U	so Pormi	+	05/13/2016	DCPREZ-2016-11004		
oonulional 0	Se i cilili		Public Hearing Date	C.U.P. Number		
			07/26/2016			
OWN	ER INFORMATI	ION	A	GENT INFORMATION		
OWNER NAME RUDISILL LLC		PHONE (with Area Code) (608) 289-6084	VICKI MORRIS Code)		ONE (with Area de) 08) 289-6084	
BILLING ADDRESS (Number & 3 614 HEMPHILL AVE	Street)		ADDRESS (Number & Street) 614 HEMPHILL AVE			
(City, State, Zip) EDGERTON, WI 53534	ŧ		(City, State, Zip) Edgerton, WI 53534			
E-MAIL ADDRESS vicki.s.morris@gmail.co	om		E-MAIL ADDRESS vicki.s.morris@gmail.com			
ADDRESS/LOC	ATION 1	ADDRESS	LOCATION 2	ADDRESS/LOCATION 3		
ADDRESS OR LOCATION	OF REZONE/CUP	ADDRESS OR LOCA	TION OF REZONE/CUP	ADDRESS OR LOCATION OF REZONE/CUP		
1397 Hillside Road		1421 Hillside Road				
TOWNSHIP ALBION	SECTION 2	TOWNSHIP ALBION	SECTION 02	TOWNSHIP	SECTION	
PARCEL NUMBERS	INVOLVED	PARCEL NUM	BERS INVOLVED	PARCEL NUMBERS	INVOLVED	
0512-023-95	600-5	0512-02	23-8000-2			
REASC	N FOR REZONE			CUP DESCRIPTION		
FROM DISTRICT:	TO DIST	RICT: ACRES	DANE COUNTY C	ODE OF ORDINANCE SECTIO	ON ACRES	
A-1Ex Exclusive Ag District	A-2 (8) Agrice District	ulture 8.59				
C.S.M REQUIRED?	PLAT REQUIRED?	DEED RESTRICTIO REQUIRED?	N INSPECTOR'S INITIALS	SIGNATURE:(Owner or A	\gent)	
(1100	Yes No	Yes No	RLB	PRINT NAME:	Sing	
				Jicki Me DATE: 5-13-16	orris	
				7	. Venales 02.00.02	

Form Version 03.00.03



PLANNING DEVELOPMENT

Zoning Change Application

Zoning Division Room 116, City-County Building 210 Martin Luther King Jr. Blvd. Madison, Wisconsin 53703-3342 Phone: (608) 266-4266 Fax: (608) 267-1540

Items that must be submitted with your application:

- <u>Written Legal Description of the proposed Zoning Boundaries</u> Legal description of the land that is proposed to be changed. The description may be a lot in a plat, Certified Survey Map, or an exact metes and bounds description. A separate legal description is required for <u>each</u> zoning district proposed. The description shall include the area in acres or square feet.
- Scaled Drawing of the location of the proposed Zoning Boundaries
 The drawing shall include the existing and proposed zoning boundaries of the property. All existing buildings shall be shown on the drawing. The drawing shall include the area in acres or square feet.

Owner's Name Rudisill LLC		Agent's N	lame Vicki Morris	and op		
	1397 Hillside Rd, Cambridge, Wl 53523	Address Phone	614 Hemphill Ave., Edgerton 53534	, WI		
Phone	hone (608) 289-6084		(608) 289-6084			
Email vicki.s.morris@gmail.com		Email	vicki.s.morris@gmail.com			
Town:_Al	bion Parcel numbers affected:	002/0512-023-	9500-5, 002/0512-023-8000-2			
Section:	02 Property address or location	on: 1397 Hillsio	le Rd. & 1421 Hillside Rd., Cambridge	, WI 53523		
Zoning D	istrict change: (To / From / # of acres <u>) A-1(EX) to</u>	A-2((8)			
Soil class	ifications of area (percentages) Class I soils:	%	Class II soils:% Other:	%		
 Sepa Creat Comp O Other 	: (reason for change, intended land use, size of far ration of buildings from farmland ion of a residential lot bliance for existing structures and/or land uses :: <u>arrent total acreage is 74.8 acres inc</u>			-0. We_		
are rec	questing to split off the house, shed	and appro	ox,⊁t≇ acres that are curre	ently not		
tilled, f	rom the remaining agricultural land	and will n		rcel.		
			19.5			
I authorize t Submitted	hat I am the pwner or have permission to act on behalf of the of By: Hick Marris For Ri Managing Member	wher of the prop disil	Date: <u>5-13-1</u>	6		



Land Surveying
Land Planning
Civil Engineering

To: Vickie Morris

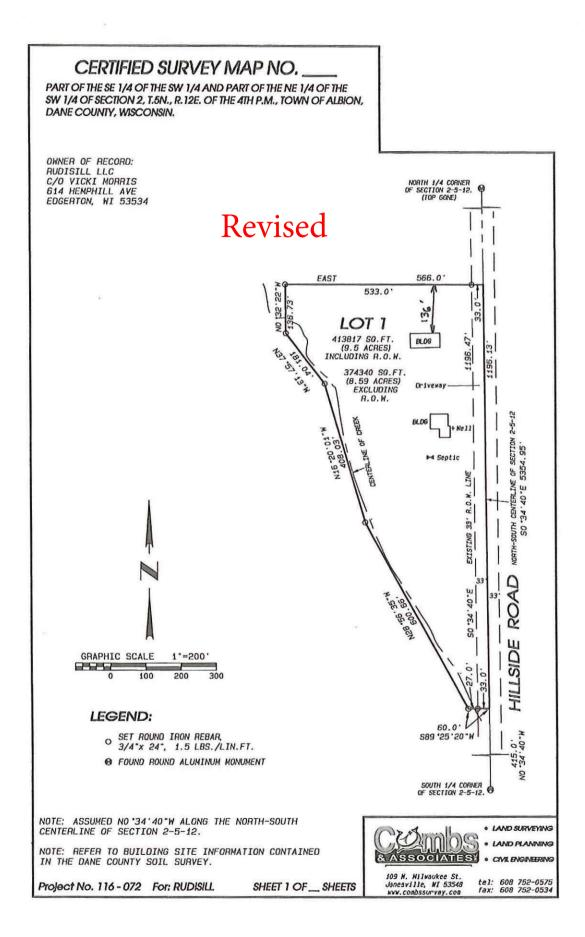
Re: Description of

PART OF THE SE 1/4 OF THE SW 1/4 AND PART OF THE NE 1/4 OF THE SW 1/4 OF SECTION 2, T.5N., R.12E. OF THE 4TH P.M., TOWN OF ALBION, ROCK COUNTY, WISCONSIN.

Described As Follows: Commencing at the South 1/4 Corner of said Section; thence N.0°34'40"W. along the North-South Centerline of said Section 415.00 feet to the place of beginning for the land to be herein described; thence S.89°25'20"W. 60.00 feet; thence N.28°56'35"W. 600.66 feet; thence N.16°20'01"W. 408.03 feet; thence N.37°57'13"W. 181.04 feet; thence N.0°32'22"W. 136.73 feet; thence EAST 566.0 feet to said North-South Centerline; thence S.0°34'40"E. along said North-South Centerline, 1196.13 feet to the place of beginning.

NOTE: The above description is subject to any and all easements and agreements, recorded or unrecorded.

Project No. 116-072A



002/0512-023-8000-2 Details

Page 1 of 4

Parcel Number - 002/0512-023-8000-2

Current

Parcel Parents

Summary Report

Parcel Detail		Less —
Municipality Name	TOWN OF ALBION	
State Municipality Code	002	
PLSS (T,R,S,QQ,Q)	05N 12E 02 NE SW (Click link above to access images for Qtr-Qtr)	
Section	05N 12E 02 (Click link above to access images for Section)	
Plat Name	METES AND BOUNDS (Click link above to access images for Plat) METES AND BOUNDS (Click link above to access images for Surveys within Plat)	8
Block/Building	0	8
Lot/Unit	(Click link above to see images for this Lot)	q
Parcel Description	SEC 2-5-12 E1/2 NE1/4 SW1/4 20 A M/L This property description is for tax purposes. It may be abbreviated. For the complete legal description please r the deed.	efer to
Current Owner	RUDISILL LLC	_
Primary Address	1421 HILLSIDE RD	
Billing Address	C/O VICKI MORRIS 614 HEMPHILL AVE EDGERTON WI 53534	8

Assessment Summary	More +			
Assessment Year	2016			
Valuation Classification	G4 G5 G5M G7			
Assessment Acres	20.000			
Land Value	\$17,300.00			
Improved Value	\$19,000.00			
Total Value	\$36,300.00			

Show Valuation Breakout


Zoning Information

For the most current and complete zoning information, contact the Division of Zoning.

Zoning			
A-1(EX)			

Zoning District Fact Sheets

Parcel Maps



Bing Map