Dane County Rezone & Conditional Use Permit

Application Date	Petition Number
09/21/2017	DCPREZ-2017-11216
Public Hearing Date	C.U.P. Number
11/28/2017	

OV	VNE	RINFORMATIO	ON		TE	A	GEN	T INFORMATIO	N	41
OWNER NAME BRUCE HOLOUBEK PHONE (with Code) (715) 661			AGENT NAME WILLIAMSON SURVEYING AND ASSOCIATES, LLC PHONE (with A Code) (608) 255-							
BILLING ADDRESS (Number & Street) 6636 PURCELL RD		ADDRESS (Number & Street) 104A W. MAIN STREET								
(City, State, Zip) BELLEVILLE, WI 53	508					tate, Zip) NAKEE, WI 53	3597			
E-MAIL ADDRESS						ADDRESS S@WILIAMSO	SNC	URVEYING.COI	М	
ADDRESS/L	OCA	TION 1	AL	DDRESS/	LOCA	TION 2	4	ADDRESS/L	OCATIO	N 3
ADDRESS OR LOCATIO	ON OF	REZONE/CUP	ADDRESS	OR LOCAT	ION OF	REZONE/CUP	AD	DRESS OR LOCATI	ON OF REZ	ONE/CUP
6636 PURCELL ROA	AD									
TOWNSHIP VERONA		SECTION 35	OWNSHIP			SECTION	TOW	NSHIP	SECT	ION
PARCEL NUMBE	RS IN	VOLVED	PAR	CEL NUMB	ERS IN	VOLVED		PARCEL NUMBE	RS INVOLV	/ED
0608-354	-9552	2-0								
REA	ASO!	I FOR REZONE					CL	JP DESCRIPTION	1	
FROM DISTRICT:	To let	TO DISTR	ICT:	ACRES		ANE COUNTY C	ODE C	F ORDINANCE SEC	CTION	ACRES
RH-2 Rural Homes District		RH-3 Rural Ho District	mes	7.073						
RH-3 Rural Homes District		RH-2 Rural Ho District	mes	7.06					0	
C.S.M REQUIRED?	PL	AT REQUIRED?		STRICTION UIRED?	INSI	PECTOR'S INITIA	LS SI	GNATURE:(Owner	or Agent)	
☑ Yes ☐ No		Yes 🛭 No	Yes	☑ No		PMK2	1	(2)		>
Applicant Initials	200	ant Initials	Applicant Init	tials	8		PF	RINT NAME:		1
COMMENTS: LOT L	INE.	ADJUSTMENT						Chris	Ad	ams
							DA	- Chris	2011	7

Form Version 03.00.03



PLANNING DEVEL

DEVELOPMENT

Zoning Change Application

Zoning Division Room 116, City-County Building 210 Martin Luther King Jr. Blvd. Madison, Wisconsin 53703-3342 Phone: (608) 266-4266 Fax: (608) 267-1540

Items that must be submitted with your application:

- Written Legal Description of the proposed Zoning Boundaries Legal description of the land that is proposed to be changed. The description may be a lot in a plat, Certified Survey Map, or an exact metes and bounds description. A separate legal description is required for <u>each</u> zoning district proposed. The description shall include the area in acres or square feet.
- Scaled Drawing of the location of the proposed Zoning Boundaries
 The drawing shall include the existing and proposed zoning boundaries of the property. All existing buildings shall be shown on the drawing. The drawing shall include the area in acres or square feet.

Owner's	Name Bruce Holoubek	Agent's N	Agent's Name Williamson Surveying		
Address 6636 Purcell Rd, Belleville, WI 53508		Address	104A W. Main St, Waunakee		
Phone	S	— Phone	608-255-5705		
THORIC	(715) 661-0364	THORE			
Email		Email	chris@williamsonsurveying.com		
Town: Ve	erona Parcel numbers affected	d: <u>0706-203-95</u>	0608-354-9552-0		
Section:_	35 Property address or local	ation: 6636 Purce	11 Rd 0608-354-9654-7		
Zonina D	istrict change: (To / From / # of acres <u>) RH-2 /</u>	RH-3 / 7.06	acres RH-3 / RH-2 / 7.073 acres		
Soil class	sifications of area (percentages) Class I so	oils:0 %	Class II soils: 47 % Other: 53 %		
O Sepa O Creat O Comp O Other Bruce of is zone	c: (reason for change, intended land use, size of stration of buildings from farmland tion of a residential lot pliance for existing structures and/or land uses recurrently owns 2 lots. His home site is zero d RH-3 and is 15.8 acres. He would like the lot and then sell the additional lot for	oned RH-2 are to modify th	nd is 7.073 acres. The unimproved site e lot line in order to make his home site		
I authorize t Submitted	that I am the owner or have permission to act on behalf of the	he owner of the prop	erty. Date: 9-21-2017		

Parcel Number - 062/0608-354-9552-0

Current

≺ Parcel Parents

Summary Report

Parcel Detail		Less —	
Municipality Name	TOWN OF VERONA		
State Municipality Code	062		
Township & Range	Section	Quarter/Quarter & Quarter	
T06NR08E	35	SE of the SE	
Plat Name	CSM 07716		
Block/Building		3	
Lot/Unit	2		
Parcel Description	LOT 2 CSM 7716 CS40/215&216 R29232/67&68-1/20/95 DESCR AS SEC 35-6-8 PRT SE1/4SE1/4 (7.073 ACRES INCL R/W) This property description is for tax purposes. It may be abbreviated. For the complete legal description please refer to the deed.		
Current Owner	BRUCE HOLOUBEK		
Current Co-Owner	COREYNE WOODMAN-HOLOUBEK		
Primary Address	6636 PURCELL RD		
Billing Address	6636 PURCELL RD BELLEVILLE WI 53508		

Assessment Summary	
Assessment Year	2017
Valuation Classification	G1
Assessment Acres	7.073
Land Value	\$201,600.00
Improved Value	\$519,800.00
Total Value	\$721,400.00

Show Valuation Breakout

Open Book

Open Book dates have passed for the year

Starts: -04/20/2017 - 11:00 AM Ends: -04/20/2017 - 01:00 PM

About Open Book

Board Of Review

Board of Review dates have passed for the year

Starts: -06/01/2017 - 06:30 PM Ends: -06/01/2017 - 08:30 PM

About Board Of Review

Show Assessment Contact Information >

Zoning Information

For the most current and complete zoning information, contact the Division of Zoning.

Zoning

RH-2 DCPREZ-0000-06041

Zoning District Fact Sheets

Parcel Maps



DCiMap

Google Map

Bing Map

Tax Summary (2016)

More +

E-Statement |

E-Bill

E-Receipt

Assessed Land Value	Assessed Improvement Value	Total Assessed Value
\$201,600.00	\$519,800.00	\$721,400.00
Taxes:	\$13,422.69	
Lottery Credit(-):	\$150.99	
First Dollar Credit(-):	\$80.29	
Specials(+):	\$160.67	
Amount:	\$13,352.08	

District Information				
Туре	State Code	Description		
REGULAR SCHOOL	5901	VERONA SCHOOL DIST		
TECHNICAL COLLEGE	0400	MADISON TECH COLLEGE		
OTHER DISTRICT	31SD	STORMWATER MGMT DIST		
OTHER DISTRICT	31VF	VERONA FIRE DISTRICT		

Recorded Documents					
Doc. Type	Date Recorded	Doc. Number	Volume	Page	
TOD	06/23/2017	5335530			

Show More V

DocLink

DocLink is a feature that connects this property to recorded documents. If you'd like to use DocLink, all you need to do is select a link in this section. There is a fee that will require either a credit card or user account. Click here for instructions.

By Parcel Number: 0608-354-9552-0

Document Types and their Abbreviations
Document Types and their Definitions

PLEASE TURN OFF YOUR POP UP BLOCKER TO VIEW DOCLINK DOCUMENTS. If you're unsure how to do this, please contact your IT support staff for assistance. You will be unable to view any documents purchased if your pop up blocker is on.



Access Dane is a product of
Dane County Land Information Council
© Copyright 2001
210 Martin Luther King Jr. Blvd
City-County Bldg. Room 116
Madison, WI 53703



Home | Disclaimer | Privacy | Resources | Contact Us

Parcel Number - 062/0608-354-9654-7

Current

≺ Parcel Parents

Summary Report

Parcel Detail		Less —		
Municipality Name	TOWN OF VERONA			
State Municipality Code	062			
Township & Range	Section	Quarter/Quarter & Quarter		
T06NR08E	35	SE of the SE		
Plat Name	CSM 07716			
Block/Building				
Lot/Unit	4			
Parcel Description	R29232/67&68-1/ PRT SE1/4SE1/4 (This property de	LOT 4 CSM 7716 CS40/215&216 R29232/67&68-1/20/95 DESCR AS SEC 35-6-8 PRT SE1/4SE1/4 (15.856 ACRES INCL R/W) This property description is for tax purposes. It may be abbreviated. For the complete legal description please refer to the deed.		
Current Owner	BRUCE HOLOUBEK			
Current Co-Owner	COREYNE WOODMAN-HOLOUBEK			
Primary Address	No parcel address available.			
Billing Address	6636 PURCELL RD BELLEVILLE WI 53508			

Assessment Summary Mo			
Assessment Year	2017		
Valuation Classification	G1		
Assessment Acres	15.856		
Land Value	\$239,900.00		
Improved Value	\$0.00		
Total Value	\$239,900.00		

Show Valuation Breakout

Open Book

Open Book dates have passed for the year

Starts: -04/20/2017 - 11:00 AM Ends: -04/20/2017 - 01:00 PM

About Open Book

Board Of Review

Board of Review dates have passed for the year

Starts: -06/01/2017 - 06:30 PM Ends: -06/01/2017 - 08:30 PM

About Board Of Review

Show Assessment Contact Information ∨

Zoning Information

For the most current and complete zoning information, contact the Division of Zoning.

Zoning

RH-3 DCPREZ-0000-06041

Zoning District Fact Sheets

Parcel Maps



DCiMap

Tax Summary (2016)

More +

E-Statement	E-Bill	E-Receipt

Assessed Land Value	Assessed Improvement Value	Total Assessed Value
\$239,900.00	\$0.00	\$239,900.00
Taxes:	\$4,463.69	
Lottery Credit(-):	\$0.00	
First Dollar Credit(-):	\$0.00	
Specials(+):	\$0.00	
Amount:	\$4,463.69	

District Information

Туре	State Code	Description
REGULAR SCHOOL	5901	VERONA SCHOOL DIST
TECHNICAL COLLEGE	0400	MADISON TECH COLLEGE
OTHER DISTRICT	31VF	VERONA FIRE DISTRICT
OTHER DISTRICT	31SD	STORMWATER MGMT DIST

Recorded Documents				
Doc. Type	Date Recorded	Doc. Number	Volume	Page
TOD	06/23/2017	5335530		

Show More >

DocLink

DocLink is a feature that connects this property to recorded documents. If you'd like to use DocLink, all you need to do is select a link in this section. There is a fee that will require either a credit card or user account. Click here for instructions.

By Parcel Number: 0608-354-9654-7

Document Types and their Abbreviations
Document Types and their Definitions

PLEASE TURN OFF YOUR POP UP BLOCKER TO VIEW DOCLINK DOCUMENTS. If you're unsure how to do this, please contact your IT support staff for assistance. You will be unable to view any documents purchased if your pop up blocker is on.



Access Dane is a product of
Dane County Land Information Council
© Copyright 2001
210 Martin Luther King Jr. Blvd
City-County Bldg. Room 116
Madison, WI 53703

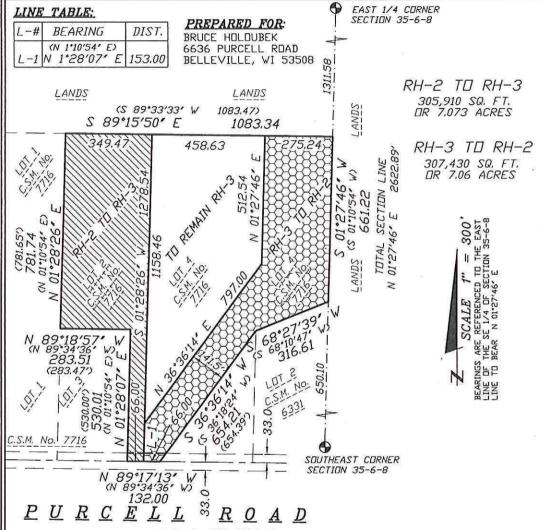


Home | Disclaimer | Privacy | Resources | Contact Us



REZONE MAP WILLIAMSON SURVEYING AND ASSOCIATES, LLC NOA T. PRIEVE & CHRIS W. ADAMS, PROFESSIONAL LAND SURVEYORS 104 A WEST MAIN STREET, WAUNAKEE, WISCONSIN, 53597 PHONE: 608-255-5705

Located in the part of the SE 1/4 of the SE 1/4 of Section 35, T6N, R8E, Town of Verona, Dane County, Wisconsin. Being all of Lot 2 and 4 Certified Survey Map No. 7716.



RH-2 TO RH-3

A parcel of land located in part of the SE ¼ of the SE ¼ of Section 35, T6N, R8E, Town of Verona, Dane County, Wisconsin being more particularly described as follows:

All of Lot 2, Certified Survey Map No. 7716, recorded in Vol. 40, on page 216 in the Dane County Register of Deeds. This parcel contains 7.073 acres and is subject to a road right of way of 33.00 feet over the most southerly part thereof.

RH-3 TO RH-2

A parcel of land located in part of the SE ¼ of the SE ¼ of Section 35, T6N, R8E, Town of Verona, Dane County, Wisconsin being part of Lot 4, Certified Survey Map No. 7716, recorded in Vol. 40, on page 216 in the Dane County Register of Deeds, more particularly described as follows

beginning at the northeast corner of said Lot 4; thence S 01*27'46' W, 661.22 feet; thence S 68*27'39' W, 316.61 feet; thence S 36*36'14' W, 654.21 feet; thence N 89*17'13' 66.00 feet; thence N 01*28'07' E, 153.00 feet; thence N 36*36'14' E, 797.00 feet; thence N 01*27'46' E, 512.54 feet; thence S 89*15'50' E, 275.24 feet to the point of beginning. This parcel contains 7.06 acres and is subject to a road right of way of 33.00 feet over the most southerly part thereof.

17W-322

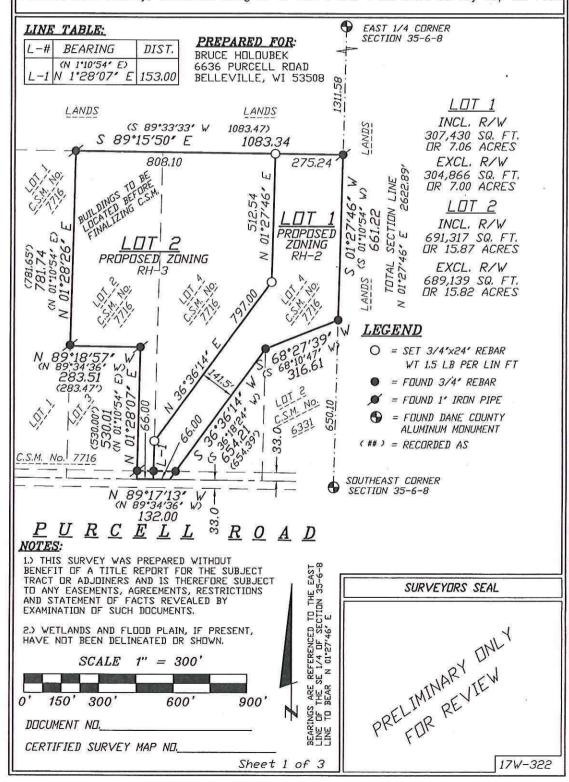


CERTIFIED SURVEY MAP WILLIAMSON SURVEYING AND ASSOCIATES, LLC

NOA T. PRIEVE & CHRIS W. ADAMS, PROFESSIONAL LAND SURVEYORS

104 A WEST MAIN STREET, WAUNAKEE, WISCONSIN, 53597 PHONE: 608-255-5705

Located in the part of the SE 1/4 of the SE 1/4 of Section 35, T6N, R8E, Town of Verona, Dane County, Wisconsin Being all of Lot 2 and 4 Certified Survey Map No. 7716.





SHOURVOD'S CEPTIFICATE

WILLIAMSON SURVEYING AND ASSOCIATES, LLC
NOA T. PRIEVE & CHRIS W. ADAMS, PROFESSIONAL LAND SURVEYORS
104 A WEST MAIN STREET, WAUNAKEE, WISCONSIN, 53597 PHONE: 608-255-5705

Located In the part of the SE 1/4 of the SE 1/4 of Section 35, T6N, R8E, Town of Verona, Dane County, Wisconsin. Being all of Lot 2 and 4 Certified Survey Map No. 7716.

BONT BION D CENTIFICATE				
I, Chris W. Adams, Professional Land Surveyor hereby certify that this survey is correct to the best of the professional surveyor's knowledge and belief and is in full compliance with the provisions of Chapter A-E 7 and Chapter 236.34 Wisconsin Statutes, the subdivision regulations of Dane County, and by the direction of the owners listed below, I have surveyed, divided, and mapped a correct representation of the exterior boundaries of the land surveyed and the division of that land, being part of the SE 1/4 of the SE 1/4 of Section 35 T6N, R8E, Town of Verona, Dane County Wisconsin, more particularly described as follows:				
Lot 2 and Lot 4 Certified Survey Map No. 7716, recorded in the Dane County Register of Deeds Office in Volume 40 of Certified Survey Maps, Page 215 and 216, as Document No. 2656612.				
Williamson Surveying and Associates, LLC by Noa T. Prieve & Chris W. Adams				
×				
Da te	<u>`</u>			
Chrls W. A	dams S-2748			
Profession	nal Land Surveyor			
8	10 8			
OWNERS' CERTIFICATE:				
As owner, we hereby certify that I caused the land desurvey map to be surveyed, divided and mapped as represurvey map. We also certify that this certified survey 75.17(1)(a), Dane County Code of Ordinances, to be submitation and Land Regulation Committee for approval. WITNESS the hand seal of said owners thisday	esented on the certified map is required by sec. tted to the Dane County			
Bruce Holoubek Coreyne V	Voodman-Holoubek			
STATE OF WISCONSIN) DANE COUNTY)				
Personally came before me this day of, 20 the above names Bruce Holoubek and Coreyne Woodman-Holoubek to me known to be the person who executed the foregoing instrument and acknowledge the same.				
me manufacture and well amongs and award	SURVEYORS SEAL			

PRELIMINARY DINLY
FOR REVIEW County, Wisconsin. My commission expires _ Notary Public

Print Name

Sheet 2 of 3

17W-322

SURVEYORS SEAL

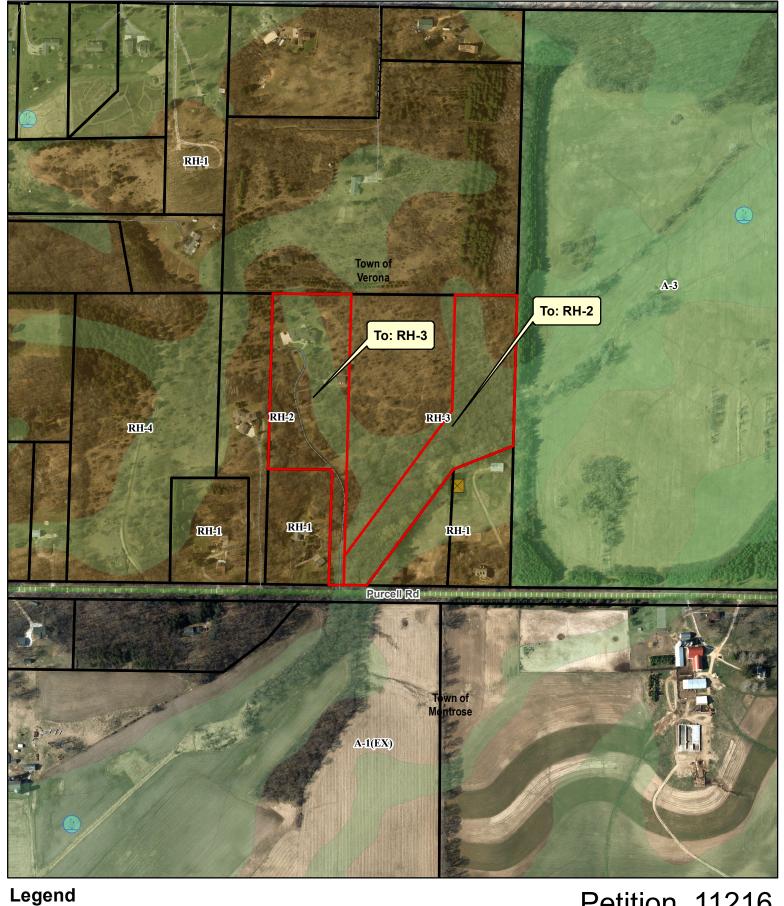


Located in the part of the SE 1/4 of the SE 1/4 of Section 35, T6N, R8E, Town of Verona, Dane County, Wisconsin. Being all of Lot 2 and 4 Certified Survey Map No. 7716.

	, E					
TOWN BOARD RESOLUTION						
Resolved that this certified survey map is hereby acknowledged and approved by the Town of Verona on thisday of, 20,						
Tammy Dresser Town Clerk						
	a x					
NOTE: REFER TO BUILDING SITE INFORMATION CONTAINED IN THE DANE COUNTY SOIL SURVEY.						
	l l					
B	ē s					
DANE COUNTY APPROVAL:	κ					
Approved for recording per Dane County Zoning and Land Regulation Committee action on						
ac visit off	·					
2 11 5						
Daniel Evers Assistant Zo	on oning Administrator					
REGISTER OF DEEDS:						
Received for recording this day of, 20 at o'clockM. and recorded in Volume of Dane County Certified Surveys on pages through						
	×					
	SURVEYORS SEAL					
Kristi Chlebowski Register of Deeds	PRELIMINARY DINLY PRELIMINARY DINLY 17W-322					
*	IMINARYIEW					
DOCUMENT NO	PRELIR KL					
CERTIFIED SURVEY MAP NO						
Sheet 3 of 3	17W-322					







Significant Soils
Class

Floodplain
Wetland

Petition 11216 BRUCE HOLOUBEK

Class 1
Class 2

0 145 290 580 Feet