Dane County Rezone & Conditional Use Permit

Application Date	Petition Number	
02/13/2018	DCPREZ-2018-11273	
Public Hearing Date	C.U.P. Number	
04/24/2018		Т

					7/27/2010		
OWNER INFORMATION			AGENT INFORMATION				
OWNER NAME KEVIN R ZUMKEHR		PHONE (with Code) (608) 20		П			PHONE (with Area Code)
BILLING ADDRESS (Number & 1194 COUNTY HIGHV				ADDRE	SS (Number & Stree	et)	
(City, State, Zip) EDGERTON, WI 5353	4		žv	(City, St	ate, Zip)		
E-MAIL ADDRESS kzumkehr2000@yahoo	o.com			E-MAIL	ADDRESS		
ADDRESS/LOC	CATION 1	AL	DDRESS/L	OCA	TION 2	ADDRESS/L	OCATION 3
ADDRESS OR LOCATION	OF REZONE/CUP	ADDRESS	OR LOCATI	ION OF	REZONE/CUP	ADDRESS OR LOCATION	ON OF REZONE/CUP
1194 CTH A	Ŋ	west of 11	94 CTH A			east of 1194 CTH A	
TOWNSHIP ALBION	SECTION 16	TOWNSHIP A	LBION		SECTION 16	TOWNSHIP ALBION	SECTION 16
PARCEL NUMBERS	INVOLVED	PAF	RCEL NUMBE	ERS IN	/OLVED	PARCEL NUMBE	RS INVOLVED
0512-163-82	235-0		0512-163	3-8200	ı - 1	0512-163	-8255-6
REASO	ON FOR REZONE					CUP DESCRIPTION	
FROM DISTRICT:	TO DISTR	ICT:	ACRES	D	ANE COUNTY C	ODE OF ORDINANCE SEC	CTION ACRES
R-1 Residence District	RH-1 Rural Ho District	omes	.564				
A-1Ex Exclusive Ag District RH-1 Rural F District		omes .1					
R-1A Residence Distric	RH-1 Rural Ho District	omes	1.18				
C.S.M REQUIRED? PLAT REQUIRED?			STRICTION UIRED?		NSPECTOR'S INITIALS	SIGNATURE:(Owner	or Agent)
☑ Yes ☐ No ☐	Yes 🛛 No	Yes 🗹 No			SCW1	The St	99
Applicant InitialsAp	Applicant Initials Applicant Initials		itials	-		PRINT NAME:	
					Zunkehr		
						DATE:	1.0

Form Version 03.00.03



PLANNING DEVELOPMENT

Zoning Change Application

Zoning Division Room 116, City-County Building 210 Martin Luther King Jr. Blvd. Madison, Wisconsin 53703-3342 Phone: (608) 266-4266 Fax: (608) 267-1540

256

Items that must be submitted with your application:

- Written Legal Description of the proposed Zoning Boundaries Legal description of the land that is proposed to be changed. The description may be a lot in a plat, Certified Survey Map, or an exact metes and bounds description. A separate legal description is required for <u>each</u> zoning district proposed. The description shall include the area in acres or square feet.
- Scaled Drawing of the location of the proposed Zoning Boundaries
 The drawing shall include the existing and proposed zoning boundaries of the property. All existing buildings shall be shown on the drawing. The drawing shall include the area in acres or square feet.

			TELEVISION FOR			
Owner's Name Ktom	Zumkehr	Agent's I				
Address 1194 (o	Huy, A Edgertinhiss	53 Address				
Phone <u>53534</u> 608-206		Phone				
	hr-2000@ yahoo, con	Email Ru		A-16		PLIA
Town: Albion	Parcel numbers affected: _	3 051	216382001	05121638	32350	05121638
Section: 01	Property address or location			ct It A		
Zoning District change: (To		564 Ex	RIA	EXI	ELA	1.18
Soil classifications of area			Class II soil tache d		her: %	6
 Separation of buildings Creation of a residentia 		m, time sche	edule)			1
I authorize that I am the owner or Submitted By:	have permission to act on behalf of the or	wner of the pro	perty.	Date: 2	-12-18	

Parcel Number - 002/0512-163-8255-6

Current

≺ Parcel Parents

Summary Report

Parcel Summary	el .	More +
Municipality Name	TOWN OF ALBION	
Parcel Description	SEC 16-5-12 PRT NE1/4 SW1/4 COM SEC NW C	
Owner Names	KEVIN R ZUMKEHR LISA A ZUMKEHR	-
Primary Address	1194 COUNTY HIGHWAY A	
Billing Address	1194 COUNTY HIGHWAY A EDGERTON WI 53534	

Assessment Summary	More +
Assessment Year	2018
Valuation Classification	G1
Assessment Acres	1.180
Land Value	\$8,800.00
Improved Value	\$0.00
Total Value	\$8,800.00

Show Valuation Breakout

Show Assessment Contact Information >


Zoning Information

For the most current and complete zoning information, contact the Division of Zoning.

Zoning	
R-1A DCPREZ-0000-06070	5

Zoning District Fact Sheets

Parcel Maps



DCiMap

Google Map

Bing Map

Tax Summary (2017)

More +

E-Statement

E-Bill

E-Receipt

Assessed Land Value	Assessed Improvement Value	Total Assessed Value
\$8,800.00	\$0.00	\$8,800.00
Taxes:		\$142.48
Lottery Credit(-):		\$0.00
First Dollar Credit(-):		\$0.00
Specials(+):		\$0.00
Amount:		\$142.48

District Information		
Туре	State Code	Description
REGULAR SCHOOL	1568	EDGERTON SCHOOL DIST
TECHNICAL COLLEGE	0400	MADISON TECH COLLEGE
OTHER DISTRICT	01EE	EDGERTON EMS
OTHER DISTRICT	01EF	EDGERTON FIRE

Recorded D	ocuments			
Doc. Type	Date Recorded	Doc. Number	Volume	Page
CORR	08/07/2017	5347430		

Show More **✓**



Access Dane is a product of
Dane County Land Information Council
© Copyright 2001
210 Martin Luther King Jr. Blvd
City-County Bldg. Room 116
Madison, WI 53703



Home | Disclaimer | Privacy | Resources | Contact Us

Parcel Number - 002/0512-163-8200-1

Current

< Parcel Parents

Summary Report

Parcel Summary		More +
Municipality Name	TOWN OF ALBION	
Parcel Description	LOT 2 CSM 402 CS2/178-9/21/70 DESCR AS S	
Owner Names	KEVIN R ZUMKEHR LISA A ZUMKEHR	-
Primary Address	No parcel address available.	
Billing Address	1194 COUNTY HIGHWAY A EDGERTON WI 53534	

Assessment Summary	More +
Assessment Year	2018
Valuation Classification	G1
Assessment Acres	0.564
Land Value	\$4,200.00
Improved Value	\$0.00
Total Value	\$4,200.00

Show Valuation Breakout

Show Assessment Contact Information >

Zoning Information

For the most current and complete zoning information, contact the Division of Zoning.

CATALOG SCHOOL	Zoning
	R-1 DCPREZ-0000-06070

Zoning District Fact Sheets

Parcel Maps

DCiMap

Tax Summary (2017)	More	, -

E-Statement E-Bill E-Receipt

Assessed Land Value	Assessed Improvement Value	Total Assessed Value
\$4,200.00	\$0.00	\$4,200.00
Taxes:		\$68.00
Lottery Credit(-):		\$0.00
First Dollar Credit(-):		\$0.00
Specials(+):		\$0.00
Amount:		\$68.00

District Information		
Туре	State Code	Description
REGULAR SCHOOL	1568	EDGERTON SCHOOL DIST
TECHNICAL COLLEGE	0400	MADISON TECH COLLEGE
OTHER DISTRICT	01EF	EDGERTON FIRE
OTHER DISTRICT	.01EE	EDGERTON EMS

Recorded Documents				
Doc. Type	Date Recorded .	Doc. Number	Volume	Page
CORR	08/07/2017	5347430		

Show More **✓**



Access Dane is a product of
Dane County Land Information Council
© Copyright 2001
210 Martin Luther King Jr. Blvd
City-County Bldg. Room 116
Madison, WI 53703



Home | Disclaimer | Privacy | Resources | Contact Us

Parcel Number - 002/0512-163-8235-0

Current

≺ Parcel Parents

Summary Report

Parcel Summary	19	More +
Municipality Name	TOWN OF ALBION	
Parcel Description	SEC 16-5-12 PRT NE1/4SW1/4 COM SEC NW CO	
Owner Names	KEVIN R ZUMKEHR LISA A ZUMKEHR	.
Primary Address	1194 COUNTY HIGHWAY A	
Billing Address	1194 COUNTY HIGHWAY A EDGERTON WI 53534	

Assessment Summary	More +
Assessment Year	2018
Valuation Classification	G1
Assessment Acres	1.000
Land Value	\$42,000.00
Improved Value	\$154,000.00
Total Value	\$196,000.00

Show Valuation Breakout

Show Assessment Contact Information >

Zoning Information

For the most current and complete zoning information, contact the Division of Zoning.

Zoning	
A-1(EX)	

Zoning District Fact Sheets

Parcel Maps



DCiMap

Google Map

Bing Map

Tax Summary (2017)

More +

E-Statement

E-Bill

E-Receipt

Assessed Land Value		Assessed Improvement Value	Total Assessed Value	
\$42,00	0.00	\$154,000.00	\$196,000.00	
Taxes:	ě	8	\$3,173.39	
Lottery Credit(-):		\$118.53		
First Dollar Credit(-):		\$67.73		
Specials(+):		\$154.67		
Amount:		\$3,141.80		

District Information

Туре	State Code	Description
REGULAR SCHOOL	1568	EDGERTON SCHOOL DIST
TECHNICAL COLLEGE	0400	MADISON TECH COLLEGE
OTHER DISTRICT	01EE	EDGERTON EMS
OTHER DISTRICT	01EF	EDGERTON FIRE

Recorded Documents				
Doc. Type	Date Recorded	Doc. Number	Volume	Page
CORR	08/07/2017	5347430		

Show More **✓**



Access Dane is a product of
Dane County Land Information Council
© Copyright 2001
210 Martin Luther King Jr. Blvd
City-County Bldg. Room 116
Madison, WI 53703

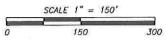


Home | Disclaimer | Privacy | Resources | Contact Us

BIR

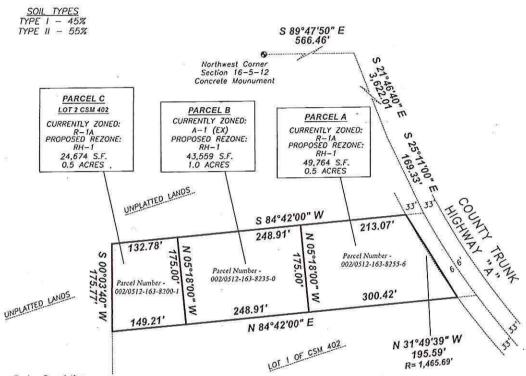
BIRRENKOTT SURVEYING, INC.

> P.O. Box 237 1677 N. Bristol Street Sun Prairie, Wl. 53590 Phone (608) 837-7463 Fax (608) 837-1081



ZONING MAP

Prepared For: Kevin ond Lisa Zumkehr 1194 County Highwoy A Edgerton, WI 53534



Parcel A: A part of the Northeast ¼ of the Southwest ¼ of Section 16, 15N, R12E, Town of Albian, Dane County, Wisconsin. More fully described as follows: Commencing at the Northwest Corner of said Section 16; thence S 89'47'50' E along the North line of said Section 16, 566.46 feel; thence S 21'46'40' E along the centerline of County Highway Å, 3,622.01 feel; thence along the arc of a curve to the left of said County Highway A centerline having a radius of 1,432.69' and a long chard bearing and distance of S 25'11'00' E, 169,33 feet; thence S 84'42'00' W, 35.84 feet to the point of beginning; thence S 84'42'00' W, 213.07; thence S 05'18'00' E, 175.00 feet; thence N 84'42'00' E, 300.42 feet along the north line of Lot 1 of CSM 402; thence along the arc of a curve to the right of soid County Highway fight—a-way having a radius of 1,465.69' and a long chard bearing and distance of N 31'49'39' W, 195.59 feet along the west right—of-way of County Highway A to the point of beginning; Containing 44,503 square feet, 1.02 acres.

Parcel 8: A part of the Northeost ¼ of the Southwest ¼ of Section 16, 15N, R12E, Town of Albian, Dane County, Wisconsin. More fully described as follows: Commencing at the Northwest Corner of said Section 16, thence S 89' 47' 50' E along the North line of said Section 16, 566.46 feet; thence S 21'46'40' E, 3,622.01 feet along the carefulne of County Highway A; thence along the arc of a curve to the left of said County Highway A centerline having a radius of 1,432.69' and a long chord bearing and distance of S 25'11'00' E, 169.33 feet; thence S 84'42'00' W, 248.91 feet to the point of beginning; thence S 84'42'00' W, 248.91; thence S 05'18'00' E, 175.00 feet; thence N 84'42'00' E, 248.91 feet along the north line of Lot 1 of CSM 402; thence N 05'18'00' W, 175.00 feet to the point of beginning; Containing 43,559 square feet, 1.00 acres.

Parcel C- Lot 2 of Certified Survey Map 402: A port of the Northeast % of the Southwest % of Section 16, 15N, R12E, Town of Albian, Dane County, Wisconsin. More fully described as follows: Commencing at the Northwest Corner of said Section 16 along the North line of said Section 16; thence S 89'47'50' E, 566.46 feet along the centerline of County Highway A; thence S 21'46'40' E, 3,622.01 feet; thence along the arc of a curve to the left of said County Highway A centerline having a radius of 1,432.69 and a long chord bearing and distance of S 25'11'00' E, 169.33 feet; thence S 84'42'00' W, 497.82 feet to the point of beginning; thence S 84'42'02' W, along the North line of Lot 2 of CSM 402, 132.78 feet; thence S 00'03'40' W along the West line of Lot 2 of CSM 402, 175.77 feet; thence N 84'42'00' E along the South line of Lot 2 of CSM 402, 149.21; thence N 05'18'00' W along the East line of Lot 2 of CSM 402, 175.00' feet to the point of beginning; Containing 24,674 square feet, 0.56 acres.

Dated:

February 13, 2018

Surveyed: Drawn:

B.T.S. D.V.B.

Checked: Approved:

D.V.B.

Field book:

Comp. File: J:\2018\CARLSON

Office Mop No. 180095

Zoning Description:

SHEET 1 OF 1

ZONING DESCRIPTION:

Parcel A:

A part of the Northeast ¼ of the Southwest ¼ of Section 16, T5N, R12E, Town of Albion, Dane County, Wisconsin. More fully described as follows: Commencing at the Northwest Corner of said Section 16; thence S 89°47′50″ E along the North line of said Section 16, 566.46 feet; thence S 21°46′40″ E along the centerline of County Highway A, 3,622.01 feet; thence along the arc of a curve to the left of said County Highway A centerline having a radius of 1,432.69′ and a long chord bearing and distance of S 25°11′00″ E, 169.33 feet; thence S 84°42′00″ W, 35.84 feet to the point of beginning; thence S 84°42′00″ W, 213.07; thence S 05°18′00″ E, 175.00 feet; thence N 84°42′00″ E, 300.42 feet along the north line of Lot 1 of CSM 402; thence along the arc of a curve to the right of said County Highway right-a-way having a radius of 1,465.69′ and a long chord bearing and distance of N 31°49′39″ W, 195.59 feet along the west right-of-way of County Highway A to the point of beginning; Containing 44,503 square feet, 1.02 acres.

Parcel B:

A part of the Northeast ¼ of the Southwest ¼ of Section 16, T5N, R12E, Town of Albion, Dane County, Wisconsin. More fully described as follows: Commencing at the Northwest Corner of said Section 16; thence S 89°47′50″ E along the North line of said Section 16, 566.46 feet; thence S 21°46′40″ E along the centerline of County Highway A, 3,622.01 feet; thence along the arc of a curve to the left of said County Highway A centerline having a radius of 1,432.69′ and a long chord bearing and distance of S 25°11′00″ E, 169.33 feet; thence S 84°42′00″ W, 248.91 feet to the point of beginning; thence S 84°42′00″ W, 248.91; thence S 05°18′00″ E, 175.00 feet; thence N 84°42′00″ E, 248.91 feet along the north line of Lot 1 of CSM 402; thence N 05°18′00″ W, 175.00 feet to the point of beginning; Containing 43,559 square feet, 1.00 acres.

Parcel C- Lot 2 of Certified Survey Map 402:

A part of the Northeast ¼ of the Southwest ¼ of Section 16, T5N, R12E, Town of Albion, Dane County, Wisconsin. More fully described as follows: Commencing at the Northwest Corner of said Section 16; thence S 89°47′50″ E along the North line of said Section 16, 566.46 feet; thence S 21°46′40″ E along the centerline of County Highway A, 3,622.01 feet; thence along the arc of a curve to the left of said County Highway A centerline having a radius of 1,432.69′ and a long chord bearing and distance of S 25°11′00″ E, 169.33 feet; thence S 84°42′00″ W, 497.82 feet to the point of beginning; thence S 84°42′02″ W, along the North line of Lot 2 of CSM 402, 132.78 feet; thence S 00°03′40″ W along the West line of Lot 2 of CSM 402, 175.77 feet; thence N 84°42′00″ E along the South line of Lot 2 of CSM 402, 149.21; thence N 05°18′00″ W along the East line of Lot 2 of CSM 402, 175.00′ feet to the point of beginning; Containing 24,674 square feet, 0.56 acres.

JOB ORDER INFORMATION

Taken by: Daw Today's Date: 2 / 6 / 2018
Client's / Builder's Name: KEVIN & LISA ZUMKEUR
Work #: () Home #: ()
Fax #: () Mobile / Pager #: (609) 206 0836
Contact Person: Kevin Fax / Mobile / Pager #:
Contact's Work #: () Home #: ()
E-Mail Address:
Billing Address: 1194 Court HIGHWAY A
City: EDGERTON Wisconsin, Zip Code: 53534
Job Info: Property Address: Sim &
County:
Subdivision:
Lot #: Block #: Certified Survey Map #: Z
Section #: 16 T 5 N R/2 E NE 1/4 5W 1/4
File Located In:
Task Type: RE 20NING / 1 LOT C. S. M
Description of Lot/Special Instructions: 508417 ZONING SY FEB 15
Field Crew Date: Office Drafting Date: & 26/8 Estimated Field Time: Hrs. FINAL COMPLETION DATE: (Circle) - PER CLIENT PER OUR OFFICE (Must) (Approximate)
Research Needed: YES NO Job Name, Job # or P.O. #:
Diggers Hot Line Needed: YES \ NO Start Date:\ Time: Ticket #:
Bill Monthly: YES \ NO Job Quote: \$ 2500 - 3500 + FEE S
CITY SEWER Ouote is valid for 60 Down Payment: (Approximately 1/3)
SEPTIC SYSTEM Days From authorization Date of Authorization to Proceed: 02 \ 06 \ 8

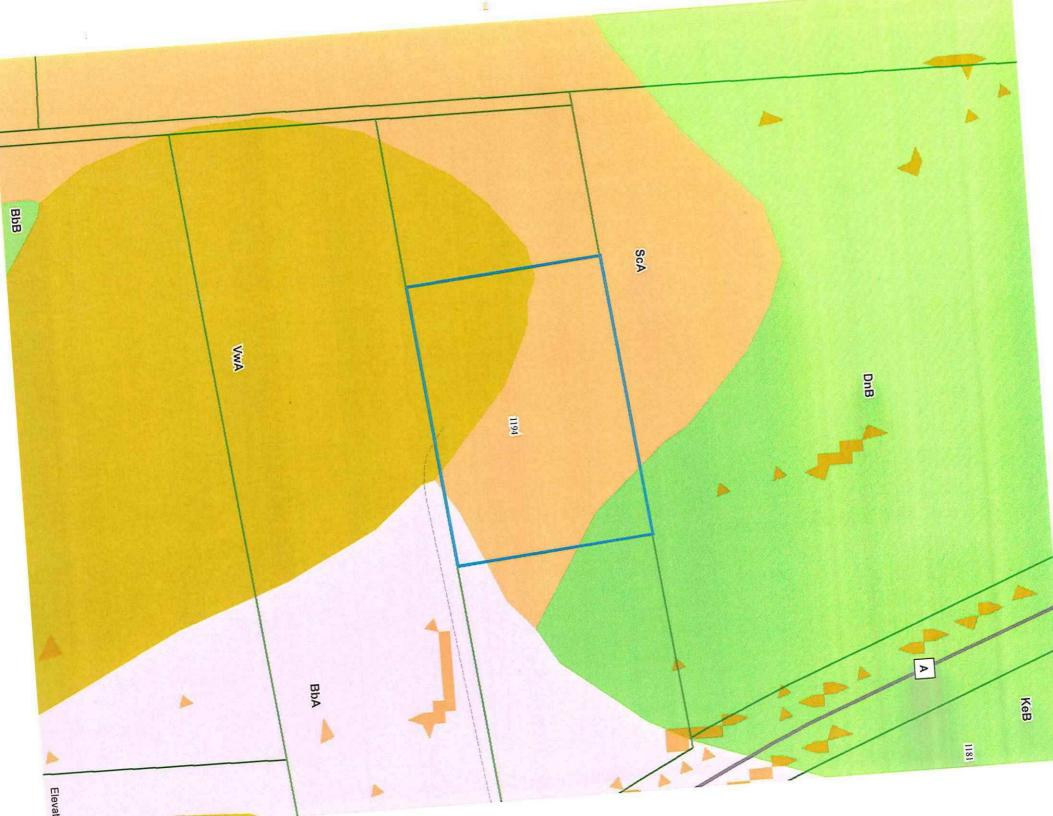
^{*} The above Survey Map cost estimate is for a 1 (one) time service; changes to the Survey Map will be made on a time and material basis; causes can be, but not limited to, redesign of the survey or conditions of approval requested by the municipality reviewing the map. K:\FORMS\Job Orders - Authorizations\Job Order.doc

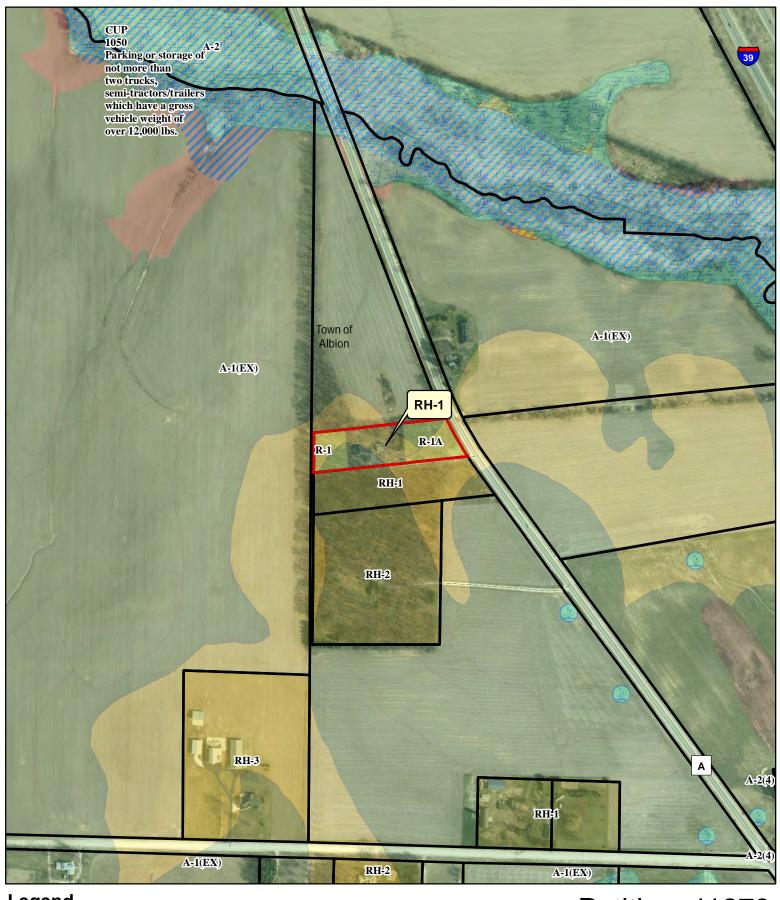


ENKOTT SURVEYING	Daniel V. Birrenkott, RLS 608.837.7463	PRDER INFORMATION
	P.O. Box 237 1677 N. Bristol Street Sun Prairie, WI 53590	Today's Date: 2 16 12018
and Surveying & Soil Testing	fx: 608.837,1081	LISA ZUMKELLR
e: dbirrenkott@birre		Home #: ()
rax #. (Mobile / Pager #: (609) 206 0836
Contact Person: _	KEVIN	Fax / Mobile / Pager #:
Contact's Wo	ork #: ()	Home #: ()
E-Mail Addre	ess:	
Billing Address: _	1194 Cova	OTY HIGHWAY A
City:	DGERTON	Wisconsin, Zip Code: 53534
Job Info: Prop	erty Address:	Shim E
		Town City / Village: ACSION
		Town City / Village. AZX/0
Subdi	vision:	
Lot #:	_2	Block #: Certified Survey Map #:
Section	on #:	T S N R & E NE 14 5W 1/4
File Located In:		/
Task Type: Ke 2		1 LOT C.S.M
Description of Lot /	Special Instructions:	SUBMIT ZONING BY FEB 15
		9
Field Crew Date: Estimated Field		Office Drafting Date: 2 \ 8 \ 20/8 Estimated Drafting Time: Hrs.
FINAL COMPLE	ETION DATE:	(Circle) - PER CLIENT \ PER OUR OFFICE
Research Needed:	YES NO	Job Name, Job # or P.O. #:
Diggers Hot Line Ne	eded: YES \ NO	Start Date:\ Time: Ticket #:
Bill Monthly:	YES \ NO	Job Quote: \$ 2500 - 3500 + 156 5
CITY SEWER [Quote is valid for 60	Down Payment: (Approximately 1/3) \$700
SEPTIC SYSTEM	Days From authorizatio	Date of Authorization to Proceed: 02 \06 \ /8

^{*} The above Survey Map cost estimate is for a 1 (one) time service; changes to the Survey Map will be made on a time and material basis; causes can be, but not limited to, redesign of the survey or conditions of approval requested by the municipality reviewing the map.

A-H(EX) DGBREZ-0000-00000 A-1(EX) DCPREZ-0000-00000 1.18 R-1A DCPREZ-0000-06070 1194 R-1 DCPREZ-0000-06070 RHH1 DGRN9740000400070 RH22 DCPRF72-0000-03070 Elevation





Legend

Significant Soils
Class



Petition 11273 KEVIN R ZUMKEHR



