_			Ар	plication Date	С.	U.P Number	
Dane County	De			06/27/2018	DCPC	UP-2018-02434	
Conditional Use	Permit		Publ	ic Hearing Date			
Application			C	8/28/2018			
OWNER	INFORMATION				AGENT INFO	RMATION	
OWNER NAME DUNN, TOWN OF	_	Phone with Area Code (608) 838-10	Ын	GENT NAME	LTING LLC	Phone with Area Co (608) 616-995	
BILLING ADDRESS (Number, Stree 4156 COUNTY HIGHWAY I				DDRESS (Number, Str .O. BOX 368	eet)		
(City, State, Zip) MCFARLAND, WI 53558				ity, State, Zip) cFarland, WI 535	58		
E-MAIL ADDRESS chasslinger@town.dunn.wi.l	us			MAIL ADDRESS ndrew@hoyoscor	sulting.com		
ADDRESS/LOCA	TION 1	ADDRESS	LOCA	TION 2	ADDRI	ESS/LOCATION 3	
ADDRESS OR LOCATION OF CUP		ADDRESS OR LOCATIO		TION OF CUP	ADDRESS	ADDRESS OR LOCATION OF CUP	
4156 County Highway B							
	SECTION 21	TOWNSHIP		SECTION	TOWNSHIP	SECTION	
PARCEL NUMBERS IN	IVOLVED	PARCEL NU	MBER	S INVOLVED	PARCEL	NUMBERS INVOLVED	
0610-212-980	0-0					3 773 5	
		CUP DI	ESCRI	IPTION			
60' broadband communic	ations tower						
	DANE CO	UNTY CODE OF OF	RDINA	NCE SECTION		ACRES	
10.194						3.8	
		DEED RESTRICT REQUIRED?		Inspectors Initials	SIGNATURE:(Ow	ner or Agent)	
		U _{Yes} 🛛	No	AMA1	CHa	UL	
		Applicant	/		PRINT NAME: Cathy	Husslinger	
COMMENTS: TOWN-SPE TOWER	ONSORED 60'	BROADBAND CO	DMM	JNICATIONS		,	
TOWER					DATE: 6 /	27/2018	
						Form Version 01.00.	03



PLANNING DEVELOPMENT

Conditional Use Application

Zoning Division Room 116, City-County Building 210 Martin Luther King Jr. Blvd. Madison, Wisconsin 53703-3342 Phone: (608) 266-4266 Fax: (608) 267-1540

Application Fee: \$486 Mineral Extraction: \$1136

Items required to be submitted with application:

- Written Legal Description of Conditional Use Permit boundaries
- Scaled drawing of the property showing existing/proposed buildings, setback requirements, driveway, parking area, outside storage areas, location/type of exterior lighting, any natural features, and proposed signs.
- Scaled map showing neighboring area land uses and zoning districts
- Written operations plan describing the items listed below (additional items needed for mineral extraction sites)
- Written statement on how the proposal meets the 6 standards of a Conditional Use

Address	Town of Dunn	Agent	Hoyos Consulting LL	C	
Address	4156 Cty Rd B	Address	PO Box 368		
Phone	McFarland, WI	Phone	McFarland, WI 5358		
Phone	608-838-1081	FIIUIIE	608-616-9950		
Email	eschmitz@town.dunn.wi.us, chasslinger@town.dunn.wi.us	Email	andrew@hoyosconsu	ulting.com	
Parcel nu	umbers affected:	Town:	own of Dunn	Section: 21	
		- Proper	4156 Cty ty Address:	Rd B, McFarland, WI	
Existing/	Proposed Zoning District :				
 Hou Nur Ant 	be of Activity proposed: uct a 60' communications tower for purposes of providing broadb urs of Operation unstaffed location mber of employees n/a cicipated customers n/a tside storage none	and internet se	ervices, as funded by W	I Public Service Commission Grant	

Six Standards of a Conditional Use Permit

Provide an explanation on how the proposed land use will meet all six standards.

1. The establishment, maintenance or operation of the conditional use will not be detrimental to or endanger the public health, safety, comfort or general welfare.

The tower will not endanger or detriment public health, safety, comfort or general welfare. Purpose of tower is to provide broadband internet services to the area, which should enhance all of the above.

2. The uses, values and enjoyment of other property in the neighborhood for purposes already permitted shall be in no foreseeable manner substantially impaired or diminished by establishment, maintenance or operation of the conditional use.

The tower location is on town land, and we are using the minimally necessary height to provide coverage as intended in our Wisconsin Public Service Commission grant, co/written with the Town of Dunn. The tower will be placed on Town of Dunn land to minimize impact.

3. That the establishment of the conditional use will not impede the normal and orderly development and improvement of the surrounding property for uses permitted in the district.

Tower location sited on town land, will not impact any other surrounding property uses or development.

4. That adequate utilities, access roads, drainage and other necessary site improvements have been or are being made.

Tower location sited on town land, provisions for utilities, access roads, drainage, and site improvements will not be affected.

5. Adequate measures have been or will be taken to provide ingress and egress so designed as to minimize traffic congestion in the public streets.

Ingress and egress to the site would be via existing Town of Dunn parcel driveways.

6. That the conditional use shall conform to all applicable regulations of the district in which it is located.

Tower will confirm to all regulations as needed.



PO Box 368 McFarland, WI 53558 608.616.9950 www.hoyosconsulting.com

June 21, 2018

TO: Dane County Zoning & Land Regulation Committee

Re: CUP Application for communication tower on Town of Dunn parcel

To whom it may concern:

Hoyos Consulting is a local internet service provider operating in Dane County, and recently worked with the Town of Dunn to apply together for a FY2018 Round 2 Broadband Expansion Grant with the Wisconsin Public Service Commission. That grant was recently awarded to the Town and us by the WI PSC. The full grant application and documentation is also included in our application documents for review.

As part of this grant, provisions were made with the Town of Dunn for a 60ft communication tower to be constructed on Town of Dunn owned land (parcel 0610-212-9800-0). This tower will be used to provide much needed internet/broadband services in the area, using LTE/Wireless technology. The height of the tower was minimized as much as possible to a level to provide adequate coverage for the area. We believe that our project will provide a much-needed broadband option in areas that currently are completely underserved, or in some cases, not served by anyone, with minimal impact, considering the height of the tower.

Hoyos Consulting has the necessary engineering and operational experiences to make this project a success. Hoyos Consulting has additionally committed to provide \$32,417 towards project costs (a total of 51% of the total project cost of \$63,564).

If you have any questions regarding this CUP application for a tower, please do not hesitate to reach out to us via telephone at 608-616-9950 or email at andrew@hoyosconsulting.com

Sincerely,

Andrew Hoyos Owner Hoyos Consulting, LLC

EXHIBIT A LEGAL DESCRIPTION

Located in the SE ¹/₄ of the NW ¹/₄ of Section 21, Town 6 North, Range 10 East, Town of Dunn, Dane County, Wisconsin, described as follows;

COMMENCING at the West Quarter Corner of Section 21;

thence N89°03'31"E (recorded as S89°30'31"E), 1333.32 feet along the south line of the NW ¼ of Section 21 to the southwest corner of the SE ¼ of the NW ¼ of said Section 21 and the **POINT OF BEGINNING**;

thence N00°07'27"W, 626.10 feet (recorded as N00°18'40"E, 625.75 feet), along the west line of the SE ¼ of the NW ¼ of Section 21;

thence N89°11'05"E, 310.79 feet;

thence S00°09'01"E, 518.10 feet;

thence S89°03'31"W, 127.54 feet;

thence S00°09'01"E, 107.31 feet (recorded as S01°18'40"W, 107.00 feet) to the south line of the NW ¼ of Section 21;

thence S89°03'31"W (recorded as N89°30'31"W), 183.51 feet along the south line of the NW ¼ to the to the **POINT OF BEGINNING**;

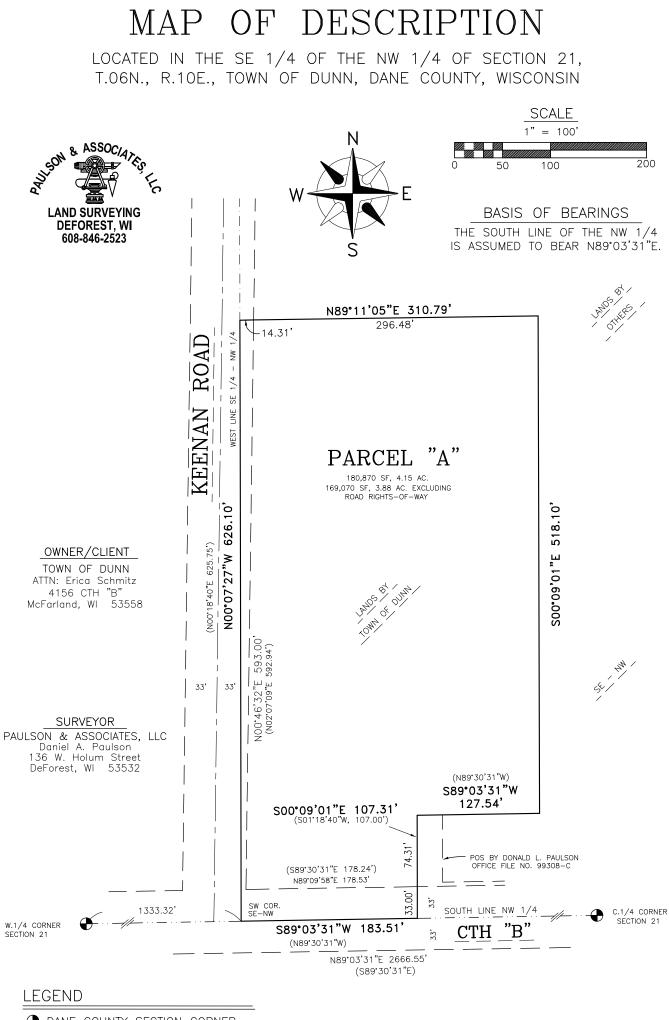
Containing 180,870 square feet, 4.15 acres more or less, (169,070 square feet, 3.88 acres more or less, excluding Keenan Road and CTH "B" rights-of-way).

Subject to Keenan Road right-of-way. Subject to CTH "B" road right-of-way. Subject to all recorded and unrecorded easements.

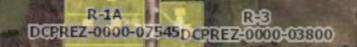
> This Description Prepared by Paulson & Associates, LLC Daniel A. Paulson Professional Land Surveyor, S-1699

> > December 5, 2017

SHEET 1 OF 1



DANE COUNTY SECTION CORNER (FOUND AS NOTED)



A-1(EX) DCPREZ-0000-00000

RH-1 DCPREZ-2017-11220 RH-1 DCPREZ-0000-04763

RH-1 DCPREZ-2017-11220

8-1 DCPREZ-0000-00550

A-1(EX) DCPREZ-0000-00000

A-1(EX) DCPREZ-0000-000000

COMMUNICATION TOWER INFORMATION FORM (CTIF)

CONTACTS											
Property Owner's N	Name			Town	of Dunn						
Property Owner's Mailing Address			St: 4156 Cor	reet unty Rd	B		City McFarland		State WI	4	ZIP 53558
Property Owner's I	Phone N	umber		(6	508)	838-108	31				
Agent's Name & A	ffiliatio	n		Andre	w Hoyos	/ Hoyos	s Consulting				
Agent's Relationsh	ip to Pro	operty Ow	ner	Co-Gr	ant Recip	oient					
Agent's Relationsh service provider, si						S	Service Prov	/ider / T	ower Bui	ilder	
Agent's Mailing Ad	-		St	reet ox 368				4	ZIP 53558		
Agent's Phone Nur	nber			(6	508)	616-995	50	I	ł		
PROPOSED ACTI	ION										
Current Zoning	RH1	С			CUP A	Acres:					
Proposed Zoning (only if re	ezoning)	n/a				Rezone Acres (if applicable)		able)	n/a	
Have the property	owner	and the as	gent/tow	ver spon	nsor formally completed a binding		, 🗖	Yes	E	No	
letter of intent, op owner(s) consentin	otion to	lease, or	lease?					y	Yes, in p Town of D Appr	unn 1	Board
If analizable does	41 1			41. 41			- 9		Yes		No
If applicable, does	the lease			in the pr	roposed C	JUP area	a?		Ye	2S	
LOCATION											
Town					Dunn						
PLSS location (To	wnship,	Range, ¼	¹ /4 Secti	ion)	SE ¼ of NW ¼ of section 21 T.06N, R.10E						
Parcel Number(s)					0610-212-9800-0						
Street Address (or l	Proximi	ty to Near	est Addı	ress)	4156 Co	ounty Rd	B, McFarlan, WI				
Coordinates in Dec (00.000000 Lat., - (0									
Is the subject prop	perty loc	cated in th							T Yes	;	No No
roughly within thre	e miles	of the Dar	ie Coun	ty Regio	onal Airpo	ort (che	ck with Zoning st	aff)?		No)

TOWER DETAILS									
Applicant's Intended Purpose of Tower (e.g. coverage, capacity, other). Explain.Provision of Fixed Wireless Internet Services									
Type of Tower (e.g. monopole,	self-supp	ort lattice, guy	ed lattic	e, etc.)	Self Su	pport Latti	ce		
Above Ground Level (AGL) potential).	Height	(ft.) (i.e. ma	iximum	design	100ft A	GL			
Base/Ground Elevation (ft.)									
What is the "fall-down radius" (ft.) of the proposed tower?									
Technology to be Initially Sited on the Proposed Tower (e.g. Cellular, PCS, Radio, Television, Microwave, etc.) ¹ Fixed Wireless									
Number & elevation (Feet Antenna Arrays to be Accommo	,	of $\begin{array}{c} 1\\100 \end{array}$	2 90	,	3 4 40'			5	6
Is the primary sponsor of this to a wireless service provider or a tower builder?	wer	Yes		provider	eless servi ;, please in ense num	nclude		N/A	
To the best of the applicant's knowledge, will this tower be lighted?	Yes	No No		est exten				box below to the ner the tower will be	
Lighting Configuration: n/a, 100	0ft tower	except from li	ghting.						
Are there any mitigation measures being taken to minimize the visual impact of this tower? If so, explain. Attach an additional page(s) if necessary. Color of tower to be unpainted per Town of Dunn approval.					in. Attach				
PRELIMINARY INFORMATI	ON ON	OPTIONS FO	OR COL	LOCAT	ION ²				
What search area radius was use	ed to dete	rmine the loca	tion of t	he propo	osed towe	r?		21	mi
Are there any existing towers o height within a 1.5 mile ra		otentially suita If yes, how						TYes	No No
structures. If yes, plea	ise attach	•	•					tower, no c willing to p long term	nt funded other towers orovide free a access to wer

¹ Note that this statement does not preclude future placement of alternative technologies on this structure.

Note that more detailed information regarding options for collocation and addressing s. 10.194(2) of the Dane County Code of Ordinances is required in the *Written Statement*.

Here the applicant eventined each of the structures noted above to determine if an external	TYes	🔲 No
Has the applicant examined each of the structures noted above to determine if an antenna array can or may be located on the structure?	Yes, too costly, and recurring expenses not	
	funded b	oy grant.

Assign a number to each of the existing structures noted above and briefly explain in the spaces below why each one
will not accommodate the proposed antenna array (e.g. structurally incapable, owner unwilling to enter into a lease,
etc.). Attach additional pages if necessary.

1. All existing structures have extremely high monthtly recurring charges, and were unwilling to work to enhance broadband service for residences in Town of Dunn.

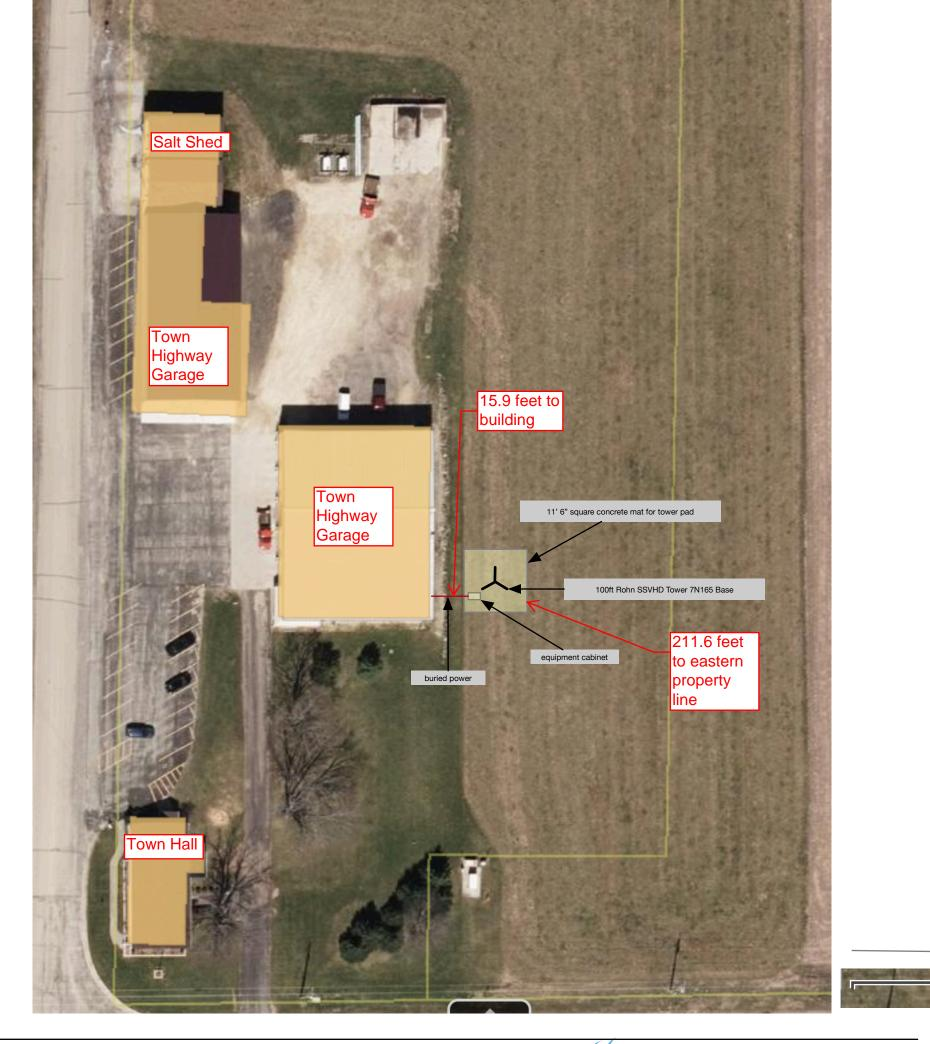
2.

3.

4.

SUBJECT PROPERTY AND SURROUNDING AREA

	Town of Dunn – Town Ha	ll and Highw	ay Garage
What is the current, primary use of the subject property (e.g. residential, agricultural, commercial, etc.)?			
	Town Hall		
What are the current, primary uses of all properties adjacent to the subject property?			
	RH1		
What is the current zoning of all properties adjacent to the subject property?			
How far (in feet) is the proposed tower from the nearest structu (not on subject property)? What is the current use of the structur		~20ft, gara	ge building
Are there any small, private airports within a 3-mile radius of the	ne proposed tower? If yes,	Yes	No No
give the name(s) and distance(s) in the box below.		N	'o
Name(s) and Distances of Private Airports: n/a			
If applicable, have the listed private airports within a 3-mile rad	dius of the proposed tower	Yes	No No
been notified of the petition?		n/	'a



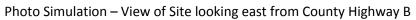
Town of Dunn Tower Proposed Site Plan



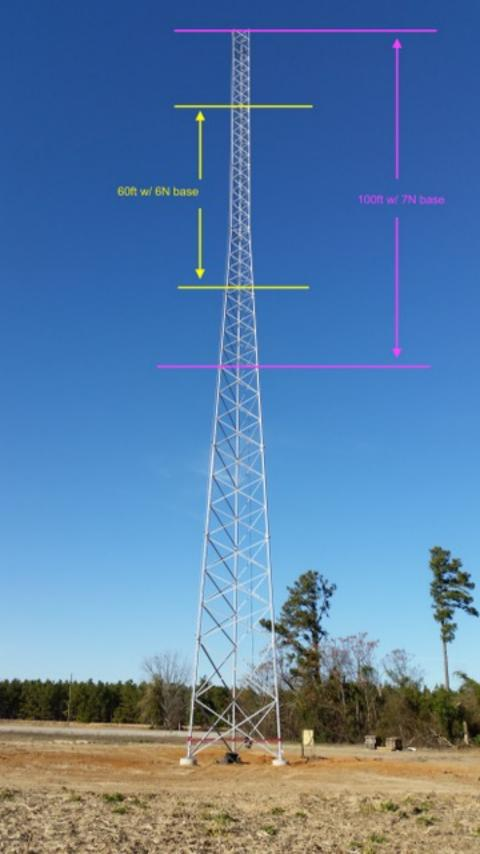
GOft

Photo Simulation – View of Site looking west near 4177 County Highway B









BROADBAND EXPANSION GRANT APPLICATION

For Fiscal Year 2018, Round Two

Primary Applicant Name		Amount of Broadband Grant Request (round to nearest dollar)		
Primary Applicant Address		Amount of Matching Funds Pledged (round to nearest dollar)		
Federal Employer Identification No.		Total Cost of Proposed Project (round to nearest dollar)		
Contact Name	Title	Project Name:		
Telephone Number	E-mail Address	Type of Proposed Broadband Service (FTTH, Cable, DSL, etc.)		
If the application proposes a public-p Brief Project Description	rivate partnership, list the name	s of the partner companies or organizations		
Proposed Download Transmission Sp	eed	Proposed Upload Transmission Speed		
County or Counties served by this pro	pject	Community or Communities served by this project		
List of the broadband service provide	ers, if any, currently serving the a	rea the applicant proposes to serve		
Does proposed project serve an <i>unse</i> defined in Section 1.4 of application		Is the Applicant Certified as a Broadband Forward! Community, or does the grant project propose to serve a Broadband Forward! Community? (yes/no)		
Expected Number of Business Location	ons that will be Served	Expected Number of Residential Locations that will be Served		

This form can be made available upon request in a format accessible to individuals with disabilities.

3.0 GENERAL APPLICATION REQUIREMENTS

3.2 Mandatory application requirements

3.2.1.1 Applicant identification and contact information

- <u>Entity Applying for Grant</u>
 Town of Dunn
 4156 County Road B; McFarland, WI 53558
 <u>Contact Person</u>
 Ben Kollenbroich
 608-838-1081
 bkollenbroich@town.dunn.wi.us
- b. <u>Private Entity</u>

Name of applicant: Hoyos Consulting LLC Mailing address: PO Box 368; McFarland, WI 5358 Telephone number: 608-616-9950 Email address: andrew@hoyosconsulting.com

<u>Public Entity</u> Name of applicant: Town of Dunn Mailing address: 4156 County Road B; McFarland, Wisconsin 53558 Telephone number: 608-838-1081 Email address: bkollenbroich@town.dunn.wi.us

c. The proposed broadband expansion project is a public-private joint venture arrangement between the Town of Dunn, a municipal township in Dane County and Hoyos Consulting LLC, a boutique internet service provider specializing in fixed wireless/LTE networks, colocation, managed services and expert level network consulting. The arrangement between the Town of Dunn and Hoyos Consulting LLC is detailed in Exhibit D and Exhibit E.

3.2.1.2 Description of the Project

a. Map of the project area

The project will take place in the Town of Dunn in Dane County. The Town is located just south of McFarland, and about 10 miles from the State Capitol. Please see Exhibits A and B for a map of the area that will be affected by the proposed project. The Town of Dunn and Hoyos Consulting are requesting that the grant help fund the expansion of broadband service for up to 1,836 homes in Dunn. These addresses are listed in Exhibit C.

b. Additional documentation of actual broadband service

According to the map provided by the Public Service Commission, all customers are located in an area that is considered "underserved". An area west of the Yahara River and east of HWY 51 is not considered to fall under the Broadband Expansion Grant Eligible Area, however, according to conversations with residents and speed tests, this area experiences incredibly slow service. In addition, although much of the map shows that there is at least one telecommunications company providing service for a neighborhood, in reality, the actual number of providers falls well short of adequate. Furthermore, in conversations with Frontier, they have no plans to expand in the Town of Dunn, although around half of the Town is within their service region. Meanwhile, AT&T will not provide service to many of these customers because their company considers this Frontier's "region". The unfortunate result is that this area has turned into a pocket of limited service options and any line of sight fixed wireless service that is offered, can be very slow and spotty due to trees or hills interfering with the signal. The LTE based technology provided by Hoyos Consulting as part of this grant will be able to overcome these issues as these solutions are designed for non line of sight (NLOS) applications. Further, Hoyos Consulting has done pilot testing of this area to confirm signal levels and coverage, and currently has approximately 20 households using the service.

In addition to all potential customers being considered "underserved", some residents in the area that Hoyos Consulting will cover are considered "unserved" as they have reported actual speeds below 5 mbps down and 600 kbps up. While only a few speed tests were conducted by residents, it can be assumed that there are many more people in these areas that would also be considered "unserved". Exhibit F depicts speed tests that were done in the grant area on other ISP networks.

c. Description of how the project will increase broadband access

Potential and expected number of households served

The potential range of this broadband project will reach approximately 1,836 households. According to a letter of support from the Dane County Sheriff's Office (please see page 57), expanding broadband in the Town would help with their safety efforts to reach these households as the department releases alerts to the public about road closures due to accidents, chemical spills, or serious weather via broadband internet.

Potential and expected number of businesses served

In addition to the residential properties that could benefit from the Hoyos Consulting expansion, businesses within this range could also experience improved service. According to Google Maps and the Town of Dunn tax roll, there are 58 *known* businesses in this area that could benefit from broadband internet. These businesses are listed in Exhibit H. This does not include many of the numerous farming businesses that would be reached by this Hoyos Consulting service, or the residents who would like to work from home or start home businesses but cannot due to a lack of high speed internet. Such situations are detailed in the letters of support that are attached to this application.

One business in the potential service area that could particularly benefit from broadband internet is the Deer Park Buddhist Center located at 4548 Schneider Drive. As part of their operation, this buddhist monastery must connect with individuals from all over the world and conduct classes for students via the internet. In addition, the Dalai Lama frequently visits the Center and a stable and reliable high speed internet service is necessary for him to connect with officials from the US State Department and his security entourage. Despite these needs, the monastery does not have access to broadband and their telephone provider will not expand to their location. Their experience is detailed in the attached letters of support on page 64-66.

The farms that would be served by the Hoyos Consulting expansion lie within a designated State of Wisconsin Agricultural Enterprise Area (AEA). Exhibit G depicts where the AEA boundary lies in comparison to the Hoyos Consulting proposed service area. A goal of the AEA program is to support economic development of the agricultural economy by promoting agricultural investment and supporting programs that help farms stay economically viable. Being connected to the internet to purchase and sell equipment and goods, find vendors, connect with customers, connect with other farmers and farming organizations, access insurance and health care information, advertise for farm help, improve safety and security systems, and learn about new farming practices and machinery will ensure that these farming operations continue into the future and help satisfy the mission of the State's AEA program.

Expected number of seasonal residents and tourists served

Due to the Town's two lakes and proximity to Madison, there are quite a few visitors to the Town of Dunn. Many tourists come up to the Town to fish, boat, and spend time on lakes and expanding internet to the proposed area could encourage more people to visit their friends and family that live in the region. In turn, the Town's lake-oriented businesses like marinas, boat rental businesses, and bait stores will experience an increase in customers.

The Town also has a large number of "snowbirds" who only live here during the warmer months. According to a 2015 Town of Dunn survey, 27% of part time/vacation home residents responded that they would like increased internet speeds, 33% said they would like the quality of their internet service to be improved, and 40% responded that they would like improved service reliability. If the potential tourist population is reflective of these part time residents' opinions, there is a large desire for better internet service in the area.

Estimated download and upload speed of the broadband service

Hoyos Consulting broadband service would provide each resident and business in the coverage area with estimated speeds of up to 50mbps for downloading data and 5mbps for uploading data. These estimated speeds would improve download speeds in some areas by fivefold. Exhibit F depicts actual internet speeds in the Town of Dunn

d. Statement indicating the specific broadband technology that will be used

For this last-mile focused project, Hoyos Consulting proposes to utilize fixed wireless/LTE technology served from two tower locations: one new tower to be constructed on Town of Dunn property, and another from an existing Village of McFarland water tower, which is currently already in use for the pilot project. The advantage of this technology in this area is the possibility to service households with non line of sight connections.

e. A description of the broadband service to be provided, including estimated download and upload speeds, whether the speed is based on dedicated or shared bandwidth, and the technology that will be used. This description may be illustrated by a map or schematic diagram, as appropriate.

Hoyos Consulting would propose four speed packages, with the following costs:

• Up to 10mbps x 1mbps Basic Package = \$69.95/mo

- Up to 20mbps x 2mbps Standard Package = \$89.95/mo
- Up to 30mbps x 3mbps Advanced Package = \$99.95/mo
- Up to 50mbps x 3mbps Advanced Package = \$149.95/mo

Fixed LTE is a shared bandwidth amount per sector antenna, which can be scaled appropriately with more sector antennas and additional spectrum as the need arises. Furthermore, the backhaul capacity feeding the customer facing antennas would be able to be scaled as needed (licensed fixed wireless backhaul or fiber to the tower).

f. A schedule by which the applicant intends to complete the components of the project

The proposed timeline for the installation of the system, should a grant be awarded, would be as follows:

March/April 2018 - finalize bill of materials and order equipment June/July 2018 - install new tower location + equipment, complete build on existing McFarland water tower. Q3 2018 - ready for service for entire coverage area

3.2.1.3 Itemized statement of funding request

a. An itemized statement of the investment and construction costs of the project

Hoyos Consulting has provided a table illustrating all involved and eligible costs of the project, which is attached as Exhibit I.

b. Statement that the grant will not subsidize the expense of the telecommunications provider or the monthly bills of customers

Funds requested in this grant application will be used solely for the purpose of installing fixed LTE wireless equipment through this area and construction of a tower. No grant funds will be used for subsidizing operating costs, customer fees, or Hoyos Consulting's profits.

c. Summary showing revenue source, including grant funds and matching funds for each expenditure itemized above

The grant requested amount of 49% of the project costs would be \$31,146. Hoyos Consulting would provide matching funds (51%) of \$32,417 and the Town of Dunn would waive any Town permit fees for excavating in the road right of way, excavating Town highways, and allow for tower construction on Town property with no Town permit fee. The total project cost is \$63,564.

d. Statement that the grant funds requested will be used for the sole purpose of constructing broadband infrastructure in underserved areas

All grant funding will be used solely for the installation of broadband infrastructure in the underserved areas covered by this application.

3.2.1.4 Priority factors supporting the application

a. Description of the matching funds the applicant will invest in the proposed project, if any

Hoyos Consulting will provide 51% of the total project cost in the amount of \$32,417 and the Town of Dunn will waive any Town permit fees that are required for this project, including in-kind land use for the construction of a tower on Town property.

b. Description of any public-private partnership involved in the project

In order to expedite this project installation and make it more cost effective for Hoyos Consulting, the Town is committed to waiving fees for any permits at the Town level (a letter from the Town detailing this commitment is attached as Exhibit D). Hoyos Consulting would contribute \$32,417 to the project and provide the total build out, engineering, activation, marketing/sales of the service and installation of customer side equipment beyond the initial 50 subscribers. (Hoyos Consulting's commitment of funds is detailed in Exhibit E).

c. List of broadband service providers currently serving the area the applicant proposes to serve

Hoyos Consulting will deliver broadband through fixed wireless LTE to this area. Below are the companies and service type that were pulled from the broadband map at broadbandmap.wisconsin.gov. Based on conversations with residents, it is clear that these providers are not available in the neighborhoods that are shown on the PSC map. In addition, the providers listed below were pulled from every part of the Town that could

be reached by Hoyos Consulting, so not every provider is listed by the PSC in every area of the Town. It is unknown how many customers are within each provider's footprint. An image of the PSC broadband map is shown in Exhibit J.

Broadband Service Provider	Type of Service	Reported Download Speed	Reported Upload Speed
Charter Communications Inc	Cable Modem	100 Mbps	5 Mbps
AT&T Wisconsin	Wireline	0.768 - 75.0 Mbps	0.384 - 8.0 Mbps
TDS Telecommunications Corporation	Wireline	4.0 Mbps	0.512 Mbps
Frontier	Wireline	1.0 - 24.0 Mbps	0.128 - 2.0 Mbps
dishNET Satellite Broadband LLC	Satellite	10 Mbps	1 Mbps
Skycasters	Satellite	2.0 Mbps	1.3 Mbps
ViaSat Inc	Satellite	25.0 Mbps	3.0 Mbps
HughesNet	Satellite	15.0 Mbps	2.0 Mbps
Sprint	Mobile	No Speed Reported	No Speed Reported
T-Mobile	Mobile	No Speed Reported	No Speed Reported
Verizon Wireless	Mobile	No Speed Reported	No Speed Reported
US Cellular Corp	Mobile	No Speed Reported	No Speed Reported
AT&T Mobility	Mobile	No Speed Reported	No Speed Reported

d. Description of the geographic area and population that will be served by the project

Hoyos Consulting will construct/build two tower locations for the initial service area, one located at the Town of Dunn town garage, the other located in the Village of McFarland (existing Burma Water Tower, now currently running with a pilot project and approximately 20 live households). The initial coverage maps show service being

available to approximately 1,836 households and 58 known businesses. We are assuming that the grant will fund the initial 50 subscribers (approximately 3% take rate).

e. A description of how the proposed project could expand or improve the broadband service it delivers, while maintaining the quality of its broadband service

The initial coverage area of the fixed LTE network can easily be expanded in the future by creating additional points of presence and transmitter locations, both for expanding coverage, and creating smaller cells in order to provide more usable bandwidth for existing customers. Hoyos Consulting is committed to expanding the network to service customers that may not be covered by the initial service area. This expansion could include residents outside of Dunn, such as the towns of Rutland or Pleasant Springs, thereby creating a multi-municipal service in other areas that are considered underserved, using the same technology, and the grant funded network as a stepping stone for growth. The grant will only fund the initial 50 subscribers, subsequent subscribers and associated costs would be funded 100% by Hoyos Consulting.

Furthermore, once a customer base has been established, backfilling households with fiber to the home (FTTH) technology becomes an option, as those pockets of existing customers are identified and scales of costs can be realized.

f. A description of how the proposed project will promote job growth or retention, expand the property tax base or improve the overall economic vitality of the municipality or region

As mentioned above, part of Hoyos Consulting's proposed service region lies within a designated State of Wisconsin Agricultural Enterprise Area (depicted in Exhibit G). By expanding internet to farms within this AEA region, the Town and Hoyos Consulting would be supporting economic development in a region that the State of Wisconsin has already designated as a priority area for promoting economic stability and growth. Furthermore, as mentioned in 3.2.1.4.e, once the initial project is installed, Hoyos Consulting could expand beyond the proposed boundary and branch out to more nearby farms that are within the State's AEA.

In addition to the benefits this project could bring to a State-recognized AEA region, home prices, along with the Town's tax base, could also increase. The Town has heard from numerous prospective buyers that they are hesitant to move into the Town of Dunn because of the lack of internet options. Buyers have even lowered their offers to

compensate for the lack of broadband and one buyer backed out of a sale when the family found out that they could not receive high speed internet. Research from numerous studies backs up these stories from Town residents. For instance, a 2014 study from UW-Whitewater found that seasonal and recreational homes with internet access were worth \$11,815 more than properties without access. Additionally, Professor Steven Deller at UW-Madison has found that in remote rural communities (nonmetro counties that are not adjacent to metro counties), when there is a 10% increase in the number of homes that have access to cable technology, median home values rise by 0.755%. Based on this information, the Town anticipates that home values could slightly increase due to this new internet coverage.

Residents have also complained that telecommuting, which is often a requirement of jobs, is either incredibly difficult or impossible with the slow internet that is offered to Town residents. This is particularly frustrating since the Town is only 10 miles from Madison so employers assume high speed internet is available at home. One resident even lost his job when it was discovered that he could not telecommute. Likewise, businesses in the area have expressed concerns about not being able to expand their operations or connect with clients. Please see the attached letters of support from residents to learn more about their employment and business struggles without internet.

g. A description of whether the proposed project will or will not impair the ability of a broadband service provider or competing broadband service provider to extend broadband service to areas adjacent to the proposed project area

The proposed Hoyos Consulting project would not impact any broadband provider from extending to areas adjacent to this project area.

3.2.1.5 Other information supporting the application

a. Description of applicant's history or experience constructing broadband communications facilities in the state and elsewhere

Hoyos Consulting has been providing fixed wireless internet services, as well as providing network consulting and operational expertise to a large number of other internet service providers in the State of Wisconsin since 2010.

The owner of Hoyos Consulting, Andrew Hoyos, was heavily involved in the grant application and construction of the Metropolitan Unified Fiber Network (MUFN), which was a \$5.1 million grant by the NTIA in the first round of the BTOP grants.

b. A description of how the proposed project will or will not duplicate existing broadband infrastructure

As of the date of the grant application, there are no available fixed LTE wireless providers which are able to provide the speeds proposed. Additionally, although the PSC broadband map lists multiple telecommunication companies as being available to Dunn residents, in reality, there are not many options for consumers. For instance, in the Town's conversations with Frontier, the company has stated that they have no plans to expand in the Town of Dunn, although around half of the Town is listed as within their service region. Meanwhile, AT&T will not provide service to many of these customers because their company considers this Frontier's "region". The unfortunate result is that there are numerous pockets of underserved neighborhoods. Hoyos Consulting would be able to fill in these gaps and finally provide residents with a broadband option.

c. A description of how the proposed project will affect the ability of individuals to access health care service from home, including any impact upon the costs of those services.

As more and more hospitals and clinics transition to providing information and reaching patients online, Town of Dunn residents are missing out on these opportunities. This is especially worrisome as Town residents are only 10 miles from hospitals such as UW, Meriter, St. Mary's, American Family Children's Hospital, Stoughton Hospital, and the VA. According to a letter from the Director of Ambulatory Access and the Program Manager of Telehealth at UW Health (please see page 58), increasing broadband supports the hospital's goal of expanding patient access to health care. This is accomplished by:

- Connecting with patients through the online patient portal, MyChart
- Sharing medical information, visit summaries, and test results through MyChart
- Allowing patients to more easily look up doctors and hospitals
- Creating access to UW Health providers through e-visits and video visits.

Providing Dunn residents with broadband will help UW Health and other healthcare providers better connect with patients and deliver faster, more affordable care.

d. A description of how the proposed project will affect the ability of students to access educational opportunities from home.

The Town has gathered letters of support from the three school districts that cover our municipality. You can read these letters in the attachments on pages 59-61. These letters make it abundantly clear that in today's connected world, if students in our Town do not have access to the internet, they fall behind their peers. The local Oregon School District refers to this as the "homework gap" because not all students have access to the internet at home to continue learning after school.

In Oregon, teachers use online learning systems like Google Classroom to organize learning and deliver instructions and students are asked to perform research online, access databases, and research sources. Students and staff also collaborate online, view multimedia content, create online produces, and curate digital portfolios to showcase their accomplishments.

Likewise, educators in the Stoughton School District are moving curriculum development from physical textbooks to an online format. Projects are then expected to be completed electronically, however when students travel back to their homes in Dunn, they become disconnected and are at a disadvantage for finishing homework.

Finally, the Town's third school district, McFarland, has moved toward a "1:1 education model" where schools provide students their own technology device which is used throughout the day. Students will complete assignments, work with other students, and submit homework on their devices. Broadband internet is required for Dunn students to interact with their peers on these technology devices.

e. A description of actions taken by a city, village, town, or county in support of the grant application

The Town has assisted in writing this grant application; has secured letters of support from residents, businesses, and elected representatives; and will waive the fee for applying for any permits at the Town level. Additionally, as part of this project, the Town Board has indicated its support for allowing Hoyos Consulting to erect a tower near the Town's highway garage and staff will assist Hoyos with applying for any necessary County permits. The Town has also sent out surveys asking for resident input on internet service and incorporated these responses into its Comprehensive Plan. The Town has also worked over many years to meet with residents and telecommunication companies to persuade companies to serve Town residents with high speed internet and even formed a Telecommunications Committee in 2010 to further research how to bring high speed internet to the Town.

f. Other equitable factors that the applicant desires to include

Business and resident complaints regarding internet service

For many years, the Town of Dunn has received complaints from businesses and residents that internet service in this area is slow, unreliable, and prohibitively expensive. While the Town has experienced some success in encouraging telecommunications companies to expand broadband internet in Dunn, service is still slow and spotty in this area and service has not been extended here. Hoyos Consulting would be able to provide internet to the area that is experiencing inadequate service and eliminate these issues.

Businesses have also stated that it is difficult to reach their clients and advertise their services. This is particularly difficult for farmers and horse ranches in the Town that rely on the internet to connect with restaurants, clients, and customers. Expanding high speed internet to these businesses will ensure that they can continue to operate and succeed.

Wisconsin Agricultural Enterprise Area (AEA)

As mentioned above, part of Hoyos Consulting's proposed service region lies within a designated State of Wisconsin Agricultural Enterprise Area (depicted in Exhibit G). By expanding internet to farms within this AEA region, the Town and Hoyos Consulting would be supporting economic development in a region that the State of Wisconsin has already designated as a priority area for promoting economic stability and growth. Furthermore, as mentioned in 3.2.1.4.e, once the initial project is installed, Hoyos Consulting could expand beyond the proposed boundary and branch out to more nearby farms that are within the State's AEA.

Amending Town plans to address internet complaints

To gauge residents' broader opinions on internet service the Town of Dunn sent out surveys in December 2015 asking "What, if any, challenges with internet service in the Town do you think need to be addressed? Please check all that apply." Hoyos Consulting's new service would be able to address the top five complaints listed below:

- 1. Lower costs: 55.9%
- 2. Increased number of internet service providers: 44.76%
- 3. Improved quality of internet service providers: **39.3%**
- 4. Improved internet speeds in my area: **38.65%**
- 5. Improved service reliability in my area: 38.21%

- 6. Providing service over the mobile/cellular network: 16.81%
- 7. Other: **10.92%**
- 8. This questions does not apply to me. I do not have/use the internet at home: 7.86%

In response to these answers, the Town added a component to its Comprehensive Plan that lists expansion of broadband internet as a goal within the Town's Utilities & Community Facilities Chapter. The Hoyos Consulting project would fall under three broadband internet goals listed in the Comprehensive Plan:

- Pursue grant funding, other collaborative opportunities, and creative uses of funding to expand affordable, broadband internet.
- Encourage public-private collaboration when installing broadband internet infrastructure.

• Obtain and assemble maps from internet service providers of their broadband facilities or service areas.

Advantage of Hoyos Consulting over other broadband proposals

When the Town has asked telecommunication companies to expand broadband internet to Dunn, many companies have stated that expanding infrastructure is too costly and therefore they are not interested in providing service to the Town's residents. The public-private agreement between the Town and Hoyos Consulting, mixed with a PSC grant to help pay for infrastructure costs, will be an innovative way to overcome this barrier. Another comment the Town often hears is that telecommunication companies will only provide service with line of sight or satellite technology so that they do not have to build new lines. Unfortunately, many areas in the Town are blocked by hills and trees so line of sight technology will not work and satellite is often blocked by trees and clouds, resulting in sporadic internet service. Since the Hoyos Consulting proposal is based on LTE technology, non line of sight installations become an option for most households and businesses in the coverage area.

Conclusion

In summary, the Town of Dunn and Hoyos Consulting believe that this proposal will improve the Town's economy by providing existing businesses with the tools they need to connect with clients and promote their services while improving the value and salability of homes. In addition, new job growth could occur with high speed internet as more residents could start small home businesses, have the option to work from home, or be able to move to the Town of Dunn because internet is available. Finally, new jobs will be created as technicians will be hired by Hoyos Consulting in order to support this service. Attached to this application, you will find letters of support from various residents, businesses, organizations, and elected representatives, along with a resolution from the Town of Dunn in support of broadband internet expansion.

<u>Exhibit A</u>

Hoyos Proposed Tower Coverage Area

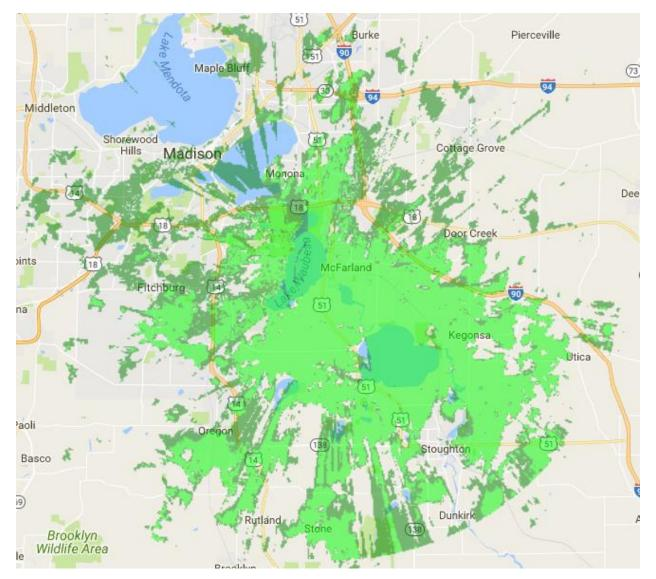
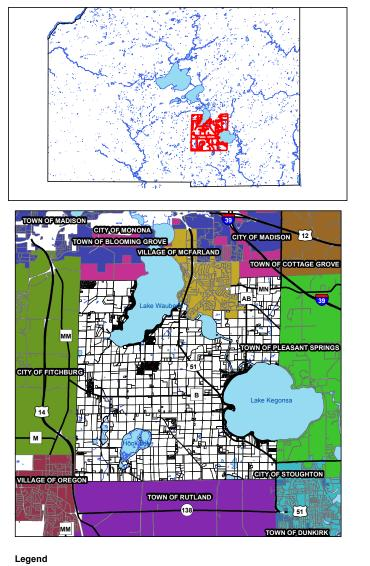


Exhibit B

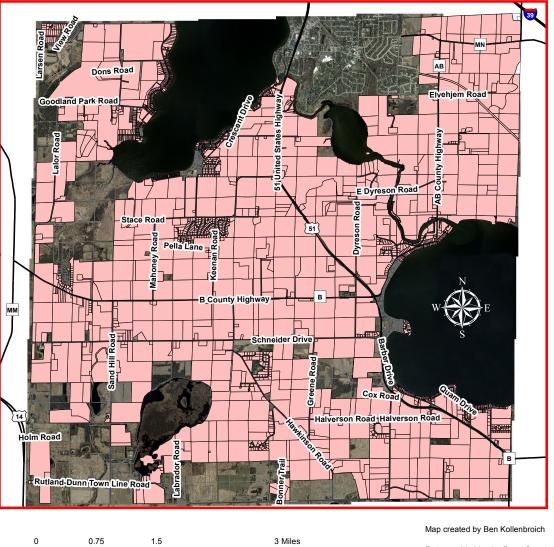


City of Fitchburg

City of Madison

City of Stoughton

Proposed Hoyos Service Area





Data provided by the Dane County Land Information Office

Exhibit C - Addresses Served by Hoyos Proposal			
Owner	Property Address	Property City	Property Zip
WILLIAM J BEYLER & DIANE K BEYLER	1600 BONNER TRL	Oregon	53575
ONSRUD REV TR, RICHARD A & MARIAN L	1609 LAKE KEGONSA RD	Stoughton	53589
FRANK D SMILGIS & JEANNE M SMILGIS	1613 BONNER TRL	Oregon	53575
ANTHONY J PIAZZA	1616 BONNER TRL	Oregon	53575
ERNEST H BINGHAM GELDERMAN REV LIVING TR, CHARLES & JOYCE	1621 LAKE KEGONSA RD 1625 BONNER TRL	Stoughton Oregon	53589 53575
CARL C HELMICH	1627 LAKE KEGONSA RD	Stoughton	53589
PATRICIA A CALLAWAY	1635 LAKE KEGONSA RD	Stoughton	53589
JASON M CHANDLER & ANGELA G CHANDLER	1645 LAKE KEGONSA RD	Stoughton	53589
GATI GRUNDMANIS	1652 BONNER TRL	Oregon	53575
GARY G SCHNEIDER	1655 LAKE KEGONSA RD	Stoughton	53589
THOMAS R SHEPHERD & CYNTHIA J HOLZUM	1668 BONNER TRL	Oregon	53575
GARY G HAAS & SUSAN M HAAS	1673 LAKE KEGONSA RD	Stoughton	53589
KATHERINE M THEISEN & NICK W BEERNTSEN	1680 HAWKINSON RD	Oregon	53575
PAUL G BLOMMEL & JEANNIE M BLOMMEL	1684 HAWKINSON RD	Oregon	53575
MAIER HAGEN FAMILY TR	1697 HOOK ISLAND RD	Oregon	53575
LAURA B THIBODEAU	1702 BONNER TRL	Oregon	53575
LUIGI VITIRITTI & MICHELLE R DONOFRIO	1707 BONNER TRL	Oregon	53575
OSCHMANN TR	1707 HOOK ISLAND RD 1710 HAWKINSON RD	Oregon	53575
DONALD J HOLLY & LORRAINE R GARDNER SANDRA M HARRINGTON SINGLETON	1710 HAWKINSON RD 1713 US HIGHWAY 51	Oregon	53575
CHARLES A MARSHALL & BETTE J MARSHALL	1713 US HIGHWAY 51 1730 HAWKINSON RD	Oregon	53575
SARAH TAYLOR	1746 HOOK ISLAND RD	Oregon	53575
Current Owner	1752 DUNNWOOD WAY	Oregon	53575
JOHN S EAGON	1753 DUNNWOOD WAY	Oregon	53575
DAVID A STANSBURY & JOYCE E BROWN	1754 ROLLING WOOD CT	Oregon	53575
BRUCE J BAKER & DIANA J BAKER	1755 ROLLING WOOD CT	Oregon	53575
Current Owner	1756 HAWKINSON RD	Oregon	53575
DAVID W ANDERSON & SANDRA J ANDERSON	1759 ROLLING WOOD CT	Oregon	53575
DAVID P EUGSTER	1760 DUNNWOOD WAY	Oregon	53575
DARIN D HALL	1760 US HIGHWAY 51	Stoughton	53589
RALPH J BRAUN & CAROL MATOUSHEK	1762 ROLLING WOOD CT	Oregon	53575
RALPH J BRAUN & CAROL MATOUSHEK	1762 ROLLING WOOD CT	Oregon	53575
BSJ FARMS LLC	1765 LAKE KEGONSA RD		50575
DOUGLAS W COOPER & KRISTINE R HOSFORD JOHN GUZZETTA & WENDY GUZZETTA	1770 BURNING TREE CIR 1772 LABRADOR RD	Oregon Oregon	53575 53575
SCHNEBBERGER LIVING TR, HANS F & MARY J	1772 ROLLING WOOD CT	Oregon	53575
MINERVA M RICHARDS & MARCIE M PUGH	1773 BURNING TREE CIR	Oregon	53575
HAAK REV TR	1775 HAWKINSON RD	Oregon	53575
SKYLARK FARM LLC	1775 US HIGHWAY 51		
SKYLARK FARM LLC	1775 US HIGHWAY 51		
MARK F KERN & DONNA M KERN	1776 BURNING TREE CIR	Oregon	53575
SEAN M MURPHY & KELSEY C MURPHY	1780 HAWKINSON RD	Oregon	53575
OLSON LIVING TR, DONNA M	1781 BURNING TREE CIR	Oregon	53575
GREGORY CHARLES LIECK	1781 DUNNWOOD WAY	Oregon	53575
SKYLARK FARM LLC	1781 US HIGHWAY 51		
EVAN Q OBRIEN	1789 LAKE KEGONSA RD	Stoughton	53589
ROBERT I RUNKEL & COLLEEN L RUNKEL	1789 S BROOKLYN DR 1792 WOODLAND TER	Stoughton	53589
CHRISTOPHER THEAMA & JOCELYN ACUNA RYAN A LESAGE & TERESA M LESAGE	1792 WOODLAND TER	Stoughton	53589
WILLIAM L BUCHHOLZ & DIANA L BUCHHOLZ	1796 DUNNWOOD WAY	Oregon	53575
DANA C DOSKOCIL & NIKOLE R DOSKOCIL	1796 LAKE KEGONSA RD	Stoughton	53589
GRANT SCHNELLE & COLLEEN E LIES	1797 WOODLAND TER	Stoughton	53589
MARY JANE PELLEGRINETTI	1801 DUNNWOOD WAY	Oregon	53575
WALTERS REV TR	1801 WOODLAND TER	Stoughton	53589
WILLIAM B ATKINSON	1802 GREENE RD	Stoughton	53589
CHARLES W WITTLEDER & CHRISTINE M WITTLEDER	1803 DUNNWOOD WAY	Oregon	53575
FISCHER LIVING TR, JOHN G JR	1804 S BROOKLYN DR	Stoughton	53589
GREGORY M SHAW & DAWN E SHAW	1806 DUNNWOOD WAY	Oregon	53575
JOHN H DEEGAN & PHYLLIS A DEEGAN	1809 LAKE KEGONSA RD	Stoughton	53589
MICHAEL R TAYLOR & KIM M TAYLOR	1810 GREENE RD	Stoughton	53589
BILL G ZEHNER & KATHLEEN A ZEHNER	1814 S BROOKLYN DR	Stoughton	53589
RICHARD J MESEBERG & SUSAN MESEBERG	1820 HAWKINSON RD	Oregon	53575
CRAIG D FULLER & NANCY L FULLER MADISON RETRIEVER CLUB INC	1820 S BROOKLYN DR 1821 LABRADOR RD	Stoughton	53589
JOANN LYSNE LIEN	1822 LYNCH CIR	Stoughton	53589

BEN C MARSHALL & SANDRA K TAYLOR-MARSHALL	1823 S BROOKLYN DR		
HALVERSON SURVIVING GRANTOR TR, NOEL R	1823 3 BROOKLIN DR 1824 LYNCH CIR	Stoughton	53589
ADAM CHAFFEE	1825 DUNNWOOD WAY	Oregon	53575
JAMES ACE	1825 GREENE RD	UICE011	33373
DONALD P KRUEGER & REBECCA KRUEGER	1825 LAKE VIEW TER	Stoughton	53589
CURT A BURMEISTER & KAREN A BURMEISTER	1826 S BROOKLYN DR	Stoughton	53589
JENNIFER S DICKERT	1828 LAKE VIEW TER	Stoughton	53589
GORDON L KOPKE	1828 SAND HILL RD		
GORDON L KOPKE	1828 SAND HILL RD UNIT A		
JUSTIN J NORMAN	1829 S BROOKLYN DR	Stoughton	53589
VIRGINIA R QUAMME & DEBORA J BARTLETT	1833 DUNNWOOD WAY		
MARTEL MORELAND & CARINA SAUNDERS	1835 BJOIN DR	Stoughton	53589
TERRANCE E VOSBERG & IDA E VOSBERG	1837 BJOIN DR	Stoughton	53589
THOMAS D VAN PEE & CAROL A VAN PEE	1839 BROOKLYN DR	Stoughton	53589
JACQUELINE F VEJVODA	1840 BJOIN DR	Stoughton	53589
RYAN D WILSON	1841 BJOIN DR	Stoughton	53589
JAMES S DONNELLY JR & JOAN M DONNELLY	1841 DUNNWOOD WAY	Oregon	53575
BARRETT J CORNEILLE & JOHN R CORNEILLE	1842 S QUAM DR		
JOHN D ZEIMET & DAWN M ZEIMET	1843 BJOIN DR	Stoughton	53589
KENDALL L HOWARD & DIANE M HOWARD	1843 S QUAM DR	Stoughton	53589
SCOTT H VANLARE & TERESA M VANLARE	1845 BJOIN DR	Stoughton	53589
BRIAN E LIND & DIANA SUE LIND	1846 BJOIN DR	Stoughton	53589
KEVIN J KLEMAN	1847 DUNNWOOD WAY	Oregon	53575
RENEWED REAL ESTATE LLC	1848 US HIGHWAY 51	Stoughton	53589
	1851 SAND HILL RD	Oregon	53575
JOSEPH KOSHOLLEK & JILLIAN KOSHOLLEK NATHAN M DOTZAUER & HEATHER L DOTZAUER	1853 BJOIN DR 1853 DUNNWOOD WAY	Stoughton	53589 53575
NATHAN MIDOTZAUER & HEATHER LIDOTZAUER NORRAINE DIKVAMMEN	1853 DUNNWOOD WAY 1854 SAND HILL RD	Oregon	
CHERYL A HULTS	1854 SAND HILL RD 1855 S BROOKLYN DR	Oregon	53575 53589
WILSON REV TR, ROBERT & LINDA	1855 S BROOKLYN DR 1856 BJOIN DR	Stoughton Stoughton	53589
JOSEPH R MYSZKOWSKI & JOAN M MYSZKOWSKI	1850 BJOIN DR	Stoughton	53589
WANDA HASS	1857 HAWKINSON RD	Oregon	53575
MARTIN J BRIGGS & ANN E BRIGGS	1859 DUNNWOOD WAY	Oregon	53575
LEROY A HOERITZ & CAROL A HOERITZ	1859 S QUAM DR	Stoughton	53589
GOOD SHEPHERD BY THE LAKE LUTHERAN CHURCH	1860 US HIGHWAY 51	Stoughton	53589
JERRY L TRUMM & JILL M TRUMM	1861 S BROOKLYN DR	Stoughton	53589
BRENDA D MILBRATH	1861 S QUAM DR	Stoughton	53589
LADON A PRECHEL & PATRICIA PRECHEL	1863 BJOIN DR	Stoughton	53589
NORTH LIVING TR	1867 S BROOKLYN DR		
DANA L SPERLOEN & WENDY K SPERLOEN	1867 US HIGHWAY 51	Stoughton	53589
MICHAEL A PETERSEN & THERESA R PETERSEN	1869 BJOIN DR	Stoughton	53589
DIANNE L DETRA	1869 DUNNWOOD WAY	Oregon	53575
JASON CARL SCHULZ & JACQUELINE R DAVENPORT	1871 SAND HILL RD	Oregon	53575
NORTH LIVING TR	1875 S BROOKLYN DR	Stoughton	53589
LEONARD PEASLEE & LAURA J PEASLEE	1877 BJOIN DR	Stoughton	53589
MARCIA M TARRANT	1881 S BROOKLYN DR	Stoughton	53589
BARRETT J CORNEILLE	1886 S QUAM DR		
JASWANT ENTERPRISES LLC	1888 BARBER DR	Stoughton	53589
ELLIE M NORLAND	1890 BARBER DR	Stoughton	53589
CAROL C LANGSTON	1890 GREENE RD	Stoughton	53589
MARY SPENCE	1892 BARBER DR	Stoughton	53589
QMS PROPERTIES LLC	1896 BARBER DR	Stoughton	53589
QMS PROPERTIES LLC	1896 BARBER DR	Stoughton	53589
	1898 BARBER DR	Stoughton	53589
POLLY ANN WRIGHT & LEE RICHARD NYMAN	1900 BARBER DR	Ch. I.	52500
CARMEN L ALCALDE & SUSAN B HUNTER	1900 GREENE RD	Stoughton	53589
Current Owner	1902 BARBER DR	Stoughton	53589
Current Owner	1904 BARBER DR 1906 BARBER DR	Stoughton	53589
RICHARD A WOLDT & EMILY WOLDT CARLEY REV TR, ANN & DERSIEN REV TR, JOSIE L		Stoughton	53589
PARKER J ELLINGSON JR	1906 HAWKINSON RD 1907 BARBER DR	Stoughton	53589
RICHARD W NELSON	1907 BARBER DR 1907 HAWKINSON RD	Oregon	53589
MICHARD W NELSON MICHARL J SCHUETZ & RILEY M SCHUETZ	1907 LAKE KEGONSA RD	Stoughton	53589
BRADLEY S NEWCOMER	1907 LAKE KEGONSA KD 1908 BARBER DR	Stoughton	55565
BRADLEY'S NEWCOMER	1910 BARBER DR	Stoughton	53589
BROOK BELL JOHNSON & ANNE VOLK JOHNSON	1910 GREENE RD	Stoughton	53589
		-	
KELLY J BUSS	1912 BARBER DR	Stoughton	53589
KELLY J BUSS EDWARD E WALTHER & JUDITH A WALTHER	1912 BARBER DR 1914 BARBER DR	Stoughton Stoughton	53589 53589

JACK E SCHEIDEGGER & GAYE SCHEIDEGGER GAIL M WOLLENZIEN	1918 BARBER DR 1920 BARBER DR	Ctoughton	53589
MARK R ATKINS & DEBORAH L ATKINS	1920 BARBER DR 1922 BARBER DR	Stoughton Stoughton	53589
BRUCE GEE & DEBRA L GEE	1922 BARBER DR 1923 HAWKINSON RD	Oregon	53575
RYAN QUAM & ALISON QUAM	1924 BARBER DR	Oregon	55575
RYAN QUAM & ALISON QUAM	1924 BARBER DR		
CARLEY REV TR, ANN & DERSIEN REV TR, JOSIE L	1924 HAWKINSON RD	Oregon	53575
PETER M STANIS	1926 BARBER DR	Stoughton	53589
RYAN D QUAM & ALISON K QUAM	1928 BARBER DR	Stoughton	53589
RICHARD A MARSHALL	1930 BARBER DR	Stoughton	53589
GARY HEBERLING & CYNTHIA HEBERLING	1930 QUAM POINT RD		
JAMES W CORDRAY & JOAN S CORDRAY	1932 BARBER DR	Stoughton	53589
Current Owner	1932 QUAM POINT RD	Stoughton	53589
ROBERT A FREDRICKSON & CAROL A FREDRICKSON	1934 BARBER DR	Stoughton	53589
ROBERT A FREDRICKSON & CAROL A FREDRICKSON	1934 BARBER DR	Stoughton	53589
THOM S THOMASSEN & DEBORAH S THOMASSEN	1934 QUAM POINT RD		
TRACIE KLUEVER	1935 BARBER DR	Stoughton	53589
Current Owner	1936 BARBER DR		
Current Owner	1936 QUAM POINT RD		
ROGER KLUEVER	1937 BARBER DR	Stoughton	53589
TROW LE, MORRIS J & TROW LE, ELIZABETH H	1937 QUAM DR	Stoughton	53589
HOWARD L FOSS	1938 BARBER DR	Stoughton	53589
ZACHARY L MILLER & ANN R SCHAAL	1939 QUAM POINT RD	Stoughton	53589
LAURIA-DOBECK JOINT REV TR, DONALD J & ESTELLE M	1940 BARBER DR		
COLE MASON & TERESA MASON	1940 QUAM POINT RD	Stoughton	53589
LAURIA-DOBECK JOINT REV TR, DONALD J & ESTELLE M	1942 BARBER DR	Stoughton	53589
Current Owner	1942 QUAM POINT RD	Stoughton	53589
LUCAS A BOWMAN & AMANDA M BOWMAN	1944 BARBER DR	Stoughton	53589
	1944 QUAM POINT RD		
WILLIAM GENE BIALAS TRACHTE REV TR, RONALD L	1946 BARBER DR 1946 QUAM POINT RD	Ctoughton	53589
RALPH C RUNGE & NUSAI RUNGE	1948 BARBER DR	Stoughton Stoughton	53589
TRACHTE REV TR, RONALD L	1948 QUAM POINT RD	Stoughton	53589
WILLIAMS REV TR, DAVID J & CAMILLA C	1950 QUAM POINT RD	Stoughton	33363
FRED R MARCH SR	1952 BARBER DR		
Current Owner	1952 QUAM POINT RD	Stoughton	53589
LAWRENCE P COULTHARD & VICTORIA L COULTHARD	1954 QUAM POINT RD	Stoughton	53589
Current Owner	1955 HAWKINSON RD	Oregon	53575
TERRY L SHELDON & BARBARA A SHELDON	1955 QUAM POINT RD	Stoughton	53589
SPECKMANN GST TR, ROBERT D & SPECKMANN SPINA GST TR, LINDA	1956 BARBER DR		
GARY TARPINIAN & DONNA TARPINIAN	1956 QUAM POINT RD	Stoughton	53589
WOOLEVER REV LIVING TR, CHARLES R & KATHLEEN A	1956 WOOLEVER CT	Oregon	53575
RANDI L SEAMONSON & MARGUERITE A SEAMONSON	1957 QUAM POINT RD	Stoughton	53589
DAVID M WIRTH & RAQUEL R ZANOW	1958 BARBER DR	Stoughton	53589
JOHN R KLIMEK & PAMELA S KLIMEK	1958 PRINCESS CT	Oregon	53575
JENSEN REV LIVING TR, ROBERT & DIANNE	1960 QUAM POINT RD	Stoughton	53589
SARA L JENSEN	1961 QUAM POINT RD		
JENSEN REV TR, ROBERT & DIANNE	1962 QUAM POINT RD		
JAMES F STARK & CHRISTIE P STARK	1964 QUAM POINT RD	Stoughton	53589
Current Owner	1965 QUAM POINT RD	Stoughton	53589
ROBERT H RAMHARTER & DEBRA J RAMHARTER	1965 WOOLEVER CT	Oregon	53575
MICHAEL P ORR & LINDA M ORR	1966 QUAM POINT RD		
JORGENSON TR, GEORGE L & ELISE A	1969 PRINCESS CT	Oregon	53575
	1072 DRINGERS OT	Orogon	53575
LARRY FOUNTAIN & TERRY A FOUNTAIN	1972 PRINCESS CT	Oregon	55575
ACE REV TR	1983 GREENE RD	Oregon	
ACE REV TR ACE REV TR	1983 GREENE RD 1983 GREENE RD		
ACE REV TR ACE REV TR Current Owner	1983 GREENE RD 1983 GREENE RD 1999 HAWKINSON RD	Oregon	53575
ACE REV TR ACE REV TR Current Owner Current Owner	1983 GREENE RD 1983 GREENE RD 1999 HAWKINSON RD 2000 HAWKINSON RD	Oregon Oregon	53575 53575
ACE REV TR ACE REV TR Current Owner Current Owner JAMES P KILLERLAIN	1983 GREENE RD 1983 GREENE RD 1999 HAWKINSON RD 2000 HAWKINSON RD 2002 SAND HILL RD	Oregon Oregon Oregon	53575 53575 53575 53575
ACE REV TR ACE REV TR Current Owner Current Owner JAMES P KILLERLAIN WARREN J DAY & DEBORAH J DAY	1983 GREENE RD 1983 GREENE RD 1999 HAWKINSON RD 2000 HAWKINSON RD 2002 SAND HILL RD 2010 HAWKINSON RD	Oregon Oregon	53575 53575
ACE REV TR ACE REV TR Current Owner Current Owner JAMES P KILLERLAIN WARREN J DAY & DEBORAH J DAY MARK J DIERCKS & CASSANDRA L DIERCKS	1983 GREENE RD 1983 GREENE RD 1999 HAWKINSON RD 2000 HAWKINSON RD 2002 SAND HILL RD 2010 HAWKINSON RD 2012 SAND HILL RD	Oregon Oregon Oregon Oregon	53575 53575 53575 53575 53575
ACE REV TR ACE REV TR Current Owner Current Owner JAMES P KILLERLAIN WARREN J DAY & DEBORAH J DAY MARK J DIERCKS & CASSANDRA L DIERCKS RICHARD CONROY & KAREN CONROY	1983 GREENE RD 1983 GREENE RD 1999 HAWKINSON RD 2000 HAWKINSON RD 2002 SAND HILL RD 2010 HAWKINSON RD 2012 SAND HILL RD 2012 SAND HILL RD 2024 BARBER DR	Oregon Oregon Oregon Oregon Stoughton	53575 53575 53575 53575 53575 53575 53589
ACE REV TR ACE REV TR Current Owner Current Owner JAMES P KILLERLAIN WARREN J DAY & DEBORAH J DAY MARK J DIERCKS & CASSANDRA L DIERCKS RICHARD CONROY & KAREN CONROY LAURA DELAMATER	1983 GREENE RD1983 GREENE RD1999 HAWKINSON RD2000 HAWKINSON RD2002 SAND HILL RD2010 HAWKINSON RD2012 SAND HILL RD2012 SAND HILL RD2024 BARBER DR2024 SAND HILL RD	Oregon Oregon Oregon Oregon Stoughton Oregon	53575 53575 53575 53575 53575 53575 53589 53575
ACE REV TR ACE REV TR Current Owner Current Owner JAMES P KILLERLAIN WARREN J DAY & DEBORAH J DAY MARK J DIERCKS & CASSANDRA L DIERCKS RICHARD CONROY & KAREN CONROY LAURA DELAMATER JEAN LEMKE	1983 GREENE RD1983 GREENE RD1999 HAWKINSON RD2000 HAWKINSON RD2002 SAND HILL RD2010 HAWKINSON RD2012 SAND HILL RD2012 SAND HILL RD2024 BARBER DR2024 SAND HILL RD2026 BARBER DR	Oregon Oregon Oregon Oregon Stoughton Oregon Stoughton	53575 53575 53575 53575 53575 53575 53589 53575 53589
ACE REV TR ACE REV TR Current Owner Current Owner JAMES P KILLERLAIN WARREN J DAY & DEBORAH J DAY MARK J DIERCKS & CASSANDRA L DIERCKS RICHARD CONROY & KAREN CONROY LAURA DELAMATER JEAN LEMKE PATRICK A AUGUSTINE & JOELLE R HARDY	1983 GREENE RD 1983 GREENE RD 1999 HAWKINSON RD 2000 HAWKINSON RD 2002 SAND HILL RD 2010 HAWKINSON RD 2012 SAND HILL RD 2012 SAND HILL RD 2014 BARBER DR 2024 BARBER DR 2026 BARBER DR 2028 ALICE-PAULINE DR	Oregon Oregon Oregon Oregon Stoughton Oregon Stoughton Oregon	53575 53575 53575 53575 53575 53575 53589 53575 53589 53575
ACE REV TR ACE REV TR Current Owner Current Owner JAMES P KILLERLAIN WARREN J DAY & DEBORAH J DAY MARK J DIERCKS & CASSANDRA L DIERCKS RICHARD CONROY & KAREN CONROY LAURA DELAMATER JEAN LEMKE PATRICK A AUGUSTINE & JOELLE R HARDY ROBIN W KEISER & LYNN A KEISER	1983 GREENE RD 1983 GREENE RD 1999 HAWKINSON RD 2000 HAWKINSON RD 2002 SAND HILL RD 2010 HAWKINSON RD 2012 SAND HILL RD 2012 SAND HILL RD 2024 BARBER DR 2026 BARBER DR 2028 ALICE-PAULINE DR 2029 ALICE-PAULINE DR	Oregon Oregon Oregon Oregon Stoughton Oregon Stoughton Oregon Oregon	53575 53575 53575 53575 53575 53589 53575 53589 53575 53589 53575 53575
ACE REV TR ACE REV TR Current Owner Current Owner JAMES P KILLERLAIN WARREN J DAY & DEBORAH J DAY MARK J DIERCKS & CASSANDRA L DIERCKS RICHARD CONROY & KAREN CONROY LAURA DELAMATER JEAN LEMKE PATRICK A AUGUSTINE & JOELLE R HARDY ROBIN W KEISER & LYNN A KEISER CROWN POINT RESORT INC	1983 GREENE RD1983 GREENE RD1999 HAWKINSON RD2000 HAWKINSON RD2002 SAND HILL RD2010 HAWKINSON RD2012 SAND HILL RD2012 SAND HILL RD2024 BARBER DR2024 SAND HILL RD2026 BARBER DR2028 ALICE-PAULINE DR2029 ALICE-PAULINE DR2030 BARBER DR	Oregon Oregon Oregon Oregon Stoughton Oregon Stoughton Oregon Oregon Stoughton	53575 53575 53575 53575 53575 53589 53575 53589 53575 53589 53575 53575 53575 53589
ACE REV TR ACE REV TR Current Owner Current Owner JAMES P KILLERLAIN WARREN J DAY & DEBORAH J DAY MARK J DIERCKS & CASSANDRA L DIERCKS RICHARD CONROY & KAREN CONROY LAURA DELAMATER JEAN LEMKE PATRICK A AUGUSTINE & JOELLE R HARDY ROBIN W KEISER & LYNN A KEISER	1983 GREENE RD1983 GREENE RD1999 HAWKINSON RD2000 HAWKINSON RD2002 SAND HILL RD2010 HAWKINSON RD2012 SAND HILL RD2012 SAND HILL RD2024 BARBER DR2024 SAND HILL RD2026 BARBER DR2028 ALICE-PAULINE DR2029 ALICE-PAULINE DR	Oregon Oregon Oregon Oregon Stoughton Oregon Stoughton Oregon Oregon	53575 53575 53575 53575 53575 53589 53575 53589 53575 53589 53575 53589

JUSTIN SPRINGER	2038 BARBER DR	Stoughton	53589
JAMES J PALERMO	2040 BARBER DR	Stoughton	53589
THOMAS P BECK & PATRICIA M O'BRIEN BECK	2041 ALICE-PAULINE DR	Oregon	53575
MARY BETH SCHULTZ & RYAN P SCHULTZ	2042 BARBER DR	Stoughton	53589
PATRICIA KORT	2042 HAWKINSON RD	Oregon	53575
DAVID A DE DOMPABLO PIOVANETTI & AUGURIO LUIS DE DOMPABLO PIOVANETTI	2043 HAWKINSON RD		
KENNETH F LANKEY & INGEBORG LANKEY	2046 ALICE-PAULINE DR	Oregon	53575
ANDREW H RIKKERS & JENNIFER RM RIKKERS	2046 BARBER DR		
PETER E NEY	2047 ALICE-PAULINE DR	Oregon	53575
MARY ALICE BRENNAN	2048 BARBER DR	Stoughton	53589
KIMBERLY PERTZBORN	2048 GREENE RD	Stoughton	53589
SCHNEIDER TR, ROBERT H JR & ELIDA M	2052 BARBER DR	Stoughton	53589
TERRANCE M BOLLIG & CATHY L BOLLIG	2053 ALICE-PAULINE DR	Oregon	53575
ACE REV TR	2055 GREENE RD		
MICHAEL J BRYHAN & CARLA A BRYHAN	2056 ALICE-PAULINE DR	Oregon	53575
DAVID L NELSON & DEBRA A NELSON	2059 ALICE-PAULINE DR	Oregon	53575
DANIEL J ANDERSON & BARBARA B ANDERSON	2065 ALICE-PAULINE DR	Oregon	53575
MARLEN F JUNCK & ARLENE R JUNCK	2069 HAWKINSON RD	Oregon	53575
GEORGIANA B RATTAN	2073 HAWKINSON RD	Oregon	53575
MARLEN F JUNCK & ARLENE R JUNCK	2083 HAWKINSON RD	Chausehhau	52500
DALE W MARTINSON & MARY K MARTINSON	2085 GREENE RD	Stoughton	53589
LINDA K STAUBER	2122 SAND HILL RD 2132 SAND HILL RD	Oregon	53575
RALPH H STROMQUIST & MARTHA M STROMQUIST		Oregon	53575
ADAM CIRCE & ANGELA BAHR CAROL E HEIDENWAY	2135 HAWKINSON RD 2142 SAND HILL RD	Oregon	53575 53575
		Oregon	-
ALICIA H VOGEL JACOB W YOUNG & ANNA R YOUNG	2152 GREEN RIDGE RD 2155 GREEN RIDGE RD	Oregon	53575 53575
		Oregon	
DANIEL LEVINE & PATRICIA LEVINE KENNETH R BURG & SHARON M VAN SLUIJS	2158 SAND HILL RD	Oregon Oregon	53575
	2162 SAND HILL RD	3	53575
DENNIS N OUTHOUSE & WALTER E JACKSON	2166 HAWKINSON RD	Oregon	53575 53589
GEORGE R CORRIGAN & TIFFANY E CORRIGAN FRANK A BUETTNER & GINA R BUETTNER	2168 COLLADAY POINT DR 2170 COLLADAY POINT DR	Stoughton	53589
SHIRLEY M SMITH	2172 SAND HILL RD	Orogon	53575
MARK J HANSEN & MARY JO FREY	2172 SAND HILL RD 2174 COLLADAY POINT DR	Oregon	55575
GARY G GIMMESTAD & SUSAN C GIMMESTAD	2174 COLLADAT POINT DR 2175 COLLADAY POINT DR	Stoughton	53589
	2175 COLLADAY POINT DR 2178 COLLADAY POINT DR	Stoughton Stoughton	53589
HANSEN REV TR, JOSEPH A & MARYLIS J MARLEN F JUNCK & ARLENE R JUNCK	2178 COLLADAY POINT DR	Stoughton	33383
CARYLE OUTHOUSE	2180 SAND HILL RD	Oregon	53575
R & R FARMS INC	2180 SAND HILL ND 2181 US HIGHWAY 51	Stoughton	53589
DAVID J GILLES & JANE S JUNG	2181 03 HIGHWAT ST 2182 COLLADAY POINT DR	Stoughton	33383
SHAD W LADELL & KATIE J LADELL	2186 SAND HILL RD		
KIERAN F MONTGOMERY & ISABEL V MONTGOMERY	2187 COLLADAY POINT DR		
PONTI TR	2192 COLLADAY POINT DR	Stoughton	53589
JOSEPHINE M GREGORY	2200 SOUTH VIEW RD	Oregon	53575
PAUL D SMITH & LADONNA E SMITH	2209 SOUTH VIEW RD	Oregon	53575
GAIL M GREGORY & KAREN R LUDVIGSEN	2213 SOUTH VIEW RD	Oregon	53575
KAREN S GETZ	2221 SOUTH VIEW RD	Oregon	53575
BOARD OF MANAGERS DIST 3	2226 SAND HILL RD	eregen	00070
ROBERT V SPENCER	2230 DYRESON RD	Mc Farland	53558
Current Owner	2231 SOUTH VIEW RD	Oregon	53575
MOORE REV TR, RONALD & LILLIAN	2237 SOUTH VIEW RD		
RANDAL K CHRISTENSEN & JULIE A CHRISTENSEN	2241 SOUTH VIEW RD	Oregon	53575
ALGRIM REV TR, TODD & DAWM	2248 STENJEM DR	Mc Farland	53558
BRADLEY C GUSTROWSKY	2260 LIATRIS LN	Mc Farland	53558
CHRISTOPHER H BJORDAHL & ANN M BJORDAHL	2273 STENJEM DR	Mc Farland	53558
Current Owner	2278 DYRESON RD	Mc Farland	53558
PETER R BRIGGS	2281 DYRESON RD	Mc Farland	53558
SCOTT A BINDL & NICOLE BINDL	2285 DYRESON RD		
GARY J PALMER	2290 WHITE OAK TRL		
TIM & CHRIS PROPERTIES LLC	2291 STENJEM DR		
Current Owner	2291 WHITE OAK TRL		
Current Owner	2293 WHITE OAK TRL		
DAVID J HEMING & KRISTI A HEMING	2294 WHITE OAK TRL		
JACOB G WEIDNER & ANDREA WEIDNER	2299 WHITE OAK TRL	Oregon	53575
DANIEL A TORGESON & CAROL J TORGESON	2307 COUNTY HIGHWAY AB	Mc Farland	53558
JOSEPH M CARRIL & AMY S CARRIL	2307 WHITE OAK TRL	Oregon	53575
DONALD D WEIKERT	2309 COUNTY HIGHWAY AB		1
		Ma Fauland	53558
DONALD D WEIKERT	2311 COUNTY HIGHWAY AB	Mc Farland	22220

WILLIAM H GAUSMAN & ROSALIND I GAUSMAN	2314 KEENAN RD	Mc Farland	53558
JANICE F ANDERSON	2315 COUNTY HIGHWAY AB	Mc Farland	53558
JONATHAN C GARCIA CANIFRU & MARIA S MENA-GARCIA	2315 WHITE OAK TRL	Oregon	53575
JAMES H KANVIK & JUDITH E KANVIK	2317 COUNTY HIGHWAY AB	Mc Farland	53558
ROBERT D MUELLER & JUDITH E MUELLER	2319 KEENAN RD	Mc Farland	53558
CLARENCE T BAILIE & JEAN A BAILIE	2319 WHITE OAK TRL	Oregon	53575
MATT T GORSHE	2323 COUNTY HIGHWAY AB	Mc Farland	53558
GREGORY J LYNCH & EILEEN K SCHNABEL	2323 WHITE OAK TRL	Oregon	53575
STEVEN D CULP & CYNTHIA MAJORS-CULP	2329 WHITE OAK TRL	Oregon	53575
DAVID R MURRAY & JENIFER A MURRAY	2331 COUNTY HIGHWAY AB	Mc Farland	53558
JAMES R DELEHANTY & CAROL J DELEHANTY	2333 WHITE OAK TRL	Oregon	53575
JANIS M CARUSO-LUGO	2335 COUNTY HIGHWAY AB	Mc Farland	53558
RUTH E GAUSMAN	2335 KEENAN RD	Mc Farland	53558
JESSICA L KIECKER	2345 COUNTY HIGHWAY AB	Mc Farland	53558
MICHAEL F OBREMSKI & MARSUE L OBREMSKI	2347 COUNTY HIGHWAY AB	Mc Farland	53558
JEFFREY M ENNIS & CYNTHIA M ENNIS	2348 DYRESON RD	Mc Farland	53558
KENNETH W CAVIEZEL & CHRISTINE E CAVIEZEL	2353 COUNTY HIGHWAY AB	Mc Farland	53558
JULIE A MCDONNELL	2355 COUNTY HIGHWAY AB	Mc Farland	53558
MELINDA J SMITH	2357 COUNTY HIGHWAY AB	Mc Farland	53558
Current Owner	2359 US HIGHWAY 51	Ma Fauland	52550
LENORE S ROWE	2368 COUNTY HIGHWAY AB	Mc Farland	53558
PAMELA K CRAPP TERRY C PETERSON & CATHLEEN A PETERSON	2371 KEENAN RD	Mc Farland	53558 53558
JOSHUA L JENKINS	2372 COUNTY HIGHWAY AB 2373 COUNTY HIGHWAY AB	Mc Farland Mc Farland	53558
TIMOTHY T NEITZEL	2373 COUNTY HIGHWAY AB	Mc Farland	53558
COWAN INCOME TR	2375 COUNTY HIGHWAY AB		55550
EDWAN INCOME IN EDWARD J KRAMPER & DEBORAH KRAMPER	2375 DYRESON RD		1
PATRICK G EDWARDS	2376 COUNTY HIGHWAY AB	Mc Farland	53558
JAY M DROSTER & MARY L DROSTER	2376 LIATRIS LN		33330
COWAN INCOME TR	2377 COUNTY HIGHWAY AB	Mc Farland	53558
PETER J WEEKS	2378 COUNTY HIGHWAY AB		
EDMOND P MINIHAN & SUSAN B MINIHAN	2379 KEENAN RD	Mc Farland	53558
KEVIN WEEKS & SHARON WEEKS	2380 COUNTY HIGHWAY AB		
STANLEY R SOLHEIM	2380 LIATRIS LN	Mc Farland	53558
STANLEY R SOLHEIM	2380 LIATRIS LN	Mc Farland	53558
JOSE FEYEN & ROSE FEYEN	2380 WOODLAND RD	Mc Farland	53558
PHILLIP H OREN	2381 COUNTY HIGHWAY AB	Mc Farland	53558
BOEHLKE REV LIVING TR, LAURIE & BILL	2382 COUNTY HIGHWAY AB	Mc Farland	53558
JUANITA CHICKER	2383 COUNTY HIGHWAY AB	Mc Farland	53558
PATRICK A SMITH	2384 WOODLAND RD	Mc Farland	53558
JAMES E MILLER & LOU ANN S MILLER	2385 COUNTY HIGHWAY AB	Mc Farland	53558
SALVERSON REV TR, STANLEY A & MARY L	2386 COUNTY HIGHWAY AB	Mc Farland	53558
RICHARD N OLSON	2386 KEENAN RD	Mc Farland	53558
JOSEPH P HOLT III	2387 COUNTY HIGHWAY AB	Mc Farland	53558
THOMAS P KINNEY & JUDITH KINNEY	2387 LIATRIS LN	Mc Farland	53558
OLSONIA LLC	2387 WOODLAND RD	Mc Farland	53558
SCHIELDT REV TR	2388 COUNTY HIGHWAY AB	Mc Farland	53558
KRISTOPHER E HODGKINS & MARY L HODGKINS	2389 COUNTY HIGHWAY AB	Mc Farland	53558
RENEE L SCHIEBEL & KEITH R SCHIEBEL	2389 KEENAN RD	Mc Farland	53558
KAMMES LIVING TR, SHARON I	2390 COUNTY HIGHWAY AB	Mc Forland	52550
JOHN D SHERRICK & MARY T SHERRICK FREDERICK N BACHMANN & KIYA J BACHMANN	2392 COUNTY HIGHWAY AB 2393 COUNTY HIGHWAY AB	Mc Farland Mc Farland	53558 53558
ANTHONY VALENZA & MARDELLE VALENZA	2393 COUNTY HIGHWAY AB	Mc Farland	53558
ROMKE TR, FLOYD & IRENE	2394 COUNTY HIGHWAY AB 2394 COUNTY HIGHWAY AB UNIT A	IVIC FaildIlU	0000
Current Owner	2394 COUNTY HIGHWAY AB UNIT A 2395 WHITE OAK TRL	Oregon	53575
DAVID N MAURER & KATHY MAURER	2395 WHITE OAK TRE 2396 COUNTY HIGHWAY AB	Ci CgOli	55575
DONALD J LUSK & JOANNE C LUSK	2398 COUNTY HIGHWAY AB		1
JEFFREY P ELSNER & AMY M SANTOS	2399 KEENAN RD	Mc Farland	53558
MICHELLE E CHIZEK	2399 WHITE OAK TRL	Oregon	53575
THERESA A THORSTAD & ERIC P THORSTAD	2400 COUNTY HIGHWAY AB	Mc Farland	53558
BLAHNIK TR, BEVERLY J	2400 WHITE OAK TRL	Oregon	53575
JAMES G HICKEY & JACQUELINE A HICKEY	2401 EVANS RD	Mc Farland	53558
MICHAEL F RAULS & JACQUELINE L RAULS	2401 WHITE OAK TRL	Oregon	53575
CALVIN M VANT HOFF & CARLA S VANT HOFF	2402 COUNTY HIGHWAY AB	Mc Farland	53558
DAVID C SCHMITT & CATHERINE A SCHMITT	2403 WHITE OAK TRL	Oregon	53575
FRANCIS FABER & SUSAN FABER	2403 WOODLAND RD	Mc Farland	53558
EMERSON TAYLOR & CATHERINE TAYLOR	2404 COUNTY HIGHWAY AB	Mc Farland	53558
VERNON G HACKBART & KATHERINE J HACKBART	2405 WHITE OAK TRL	Oregon	53575
VENNON & HACKBART & RATHERINE J HACKBART			

ZEDLER REV TR	2406 LALOR RD		
IRENE A NEUHAUS	2400 LALON ND 2407 KEENAN RD	Mc Farland	53558
ROBERT A MC GINNIS & BARBARA E MC GINNIS	2407 WHITE OAK TRL	Oregon	53575
BRIAN R SUTER & KRISTA BEHREND	2408 COUNTY HIGHWAY AB		
ADAM HALL	2409 WHITE OAK TRL	Oregon	53575
RICHARD ARTHUR SYDOW & JANICE C SYDOW	2410 COUNTY HIGHWAY AB	Mc Farland	53558
SCOTT G ACKER & AMY B ACKER	2411 EVANS RD	Mc Farland	53558
SIMPSON TR	2411 WAYNE CIR	Mc Farland	53558
THOMAS A MARTINSON	2411 WHITE OAK TRL	Oregon	53575
STEVEN R SHOUDY & JEAN K SHOUDY	2412 COUNTY HIGHWAY AB		
ANTHONY RADLOFF & LINDSAY BOLLECH	2412 WAYNE CIR	Mc Farland	53558
GERALD L MANKA & ILENE J MANKA	2414 COUNTY HIGHWAY AB	Mc Farland	53558
MARCIA CARAVELLO	2415 WHITE OAK TRL	Oregon	53575
ROSE M PHETTEPLACE	2416 COUNTY HIGHWAY AB	Mc Farland	53558
JOHN I DINTELMAN & MARIAN C DINTELMAN	2417 COUNTY HIGHWAY AB	Mc Farland	53558
CATHERINE L CONNER	2417 WHITE OAK TRL	Oregon	53575
RICKY J MARTIN & LAURA J MARTIN	2418 COUNTY HIGHWAY AB		
MARK A MCCANN	2419 CHARMANY WAY	Mc Farland	53558
BRIAN PSZENICZNY & ANGELA WHEATEN	2419 COUNTY HIGHWAY AB	Mc Farland	53558
JOHN D THORNTON & REBEKAH L THORNTON	2419 WHITE OAK TRL		53550
Current Owner	2419 WOODLAND RD	Mc Farland	53558
DAVID LANDWEHR & ANN LANDWEHR	2420 COUNTY HIGHWAY AB	Mc Farland	53558
MICHAEL G BAEK	2420 EVANS RD 2421 COUNTY HIGHWAY AB	Mc Farland Mc Farland	53558
BETTY A KRISHER	2421 COUNTY HIGHWAY AB		53558
JOHN D THORNTON & REBEKAH L THORNTON RONALD L ZIEGLER & KAREN M ZIEGLER		Oregon	53575
IONALD L ZIEGLER & KAREN M ZIEGLER JONATHAN B MANCHESTER	2421 WOODLAND RD 2422 COUNTY HIGHWAY AB	Mc Farland Mc Farland	53558 53558
JAY A HOEL	2422 WOODLAND RD	Mc Farland	53558
DAVID L MILBRADT & TERRI L HOLZEM	2422 WOODLAND ND 2423 WHITE OAK TRL	Ivic rananu	55558
RUDY A MARTINKA & ALEKSANDRA MARTINKA	2423 WOODLAND RD	Mc Farland	53558
Current Owner	2424 COUNTY HIGHWAY AB	ivic i ununu	33330
DENNIS M CALKINS & PATRICIA CALKINS	2425 CHARMANY WAY	Mc Farland	53558
DAN E SCHMUDLACH & KATHERYN SCHMUDLACH	2425 COUNTY HIGHWAY AB	Mc Farland	53558
DAVID L MILBRADT & TERRI L HOLZEM	2425 WHITE OAK TRL		
Current Owner	2425 WOODLAND RD	Mc Farland	53558
Current Owner	2426 COUNTY HIGHWAY AB		
EDWARD F KELM JR & MARGARET C KELM	2427 COUNTY HIGHWAY AB	Mc Farland	53558
DAVID J HEMING & KRISTI A HEMING	2427 WHITE OAK TRL	Oregon	53575
DAVID L HALVERSON & BARBARA HALVERSON	2427 WOODLAND RD	Mc Farland	53558
RONALD R TEETER & NITA L TEETER	2428 COUNTY HIGHWAY AB	Mc Farland	53558
ROMNI RAE PULLEN & STEVEN M SCHAEFER	2428 WHITE OAK TRL		
SCOTT A GANSER & MARCI L GANSER	2429 COUNTY HIGHWAY AB	Mc Farland	53558
DAVID J HEMING & KRISTI A HEMING	2429 WHITE OAK TRL		
PATRICK A THELEN & DESSA M GERMAR THELEN	2429 WOODLAND RD	Mc Farland	53558
CAPUA TR, RONALD	2430 COUNTY HIGHWAY AB		
ROBERT BARBIAN & JUDY A BARBIAN	2430 SIMPSON CT	Mc Farland	53558
ROMNI RAE PULLEN & STEVEN M SCHAEFER	2430 WHITE OAK TRL		
JOHN SCHKIRKIE & CINDY SCHKIRKIE	2431 CHAR CT	Mc Farland	53558
CHARLES J PANKA & JULIE M PANKA		Mc Farland	53558
STEVEN M PAAR	2431 COUNTY HIGHWAY AB	Mc Farland	53558
DAVID J ABEL & DEBRA ABEL	2431 SIMPSON CT	Mc Farland	53558
MURRAY SHERIDAN & LAUREN C SHERIDAN	2431 WHITE OAK TRL	Oregon Mc Earland	53575 53558
DANIEL M LINDEN	2432 COUNTY HIGHWAY AB 2433 COUNTY HIGHWAY AB	Mc Farland Mc Farland	53558
DUANE A VOISS & DIANE L VOISS SANDRA MELVIN	2433 COUNTY HIGHWAY AB 2433 WHITE OAK TRL		53558 53575
BRUCE F VOIGHT & JACLYN S VOIGHT	2433 WHITE OAK TRL 2434 CHARMANY WAY	Oregon Mc Farland	53575
HERBERT M WILSON III	2434 COUNTY HIGHWAY AB	Mc Farland	53558
BRIAN L HASS & DAWN M HASS	2434 COONTENIGIWAT AB	Mc Farland	53558
STANLEY LEE SITTS	2435 CHAR CT	Mc Farland	53558
Current Owner	2435 COUNTY HIGHWAY AB	Mc Farland	53558
SALLY J NELSON	2435 SIMPSON CT	Mc Farland	53558
JOHN W BOTTORFF & KAREN R BOTTORFF	2436 COUNTY HIGHWAY AB		
BERTELSON LIVING TR	2436 KEENAN RD	Mc Farland	53558
DONALD L HANSON & LOIS J HANSON	2437 CHAR CT	Mc Farland	53558
		Mc Farland	53558
JOAN M WARD	2437 CHARMANY WAY		
JOAN M WARD JOHN B GROGAN & JULIE A KULICK	2437 CHARMANY WAY 2437 COUNTY HIGHWAY AB	Mc Farland	53558
	2437 COUNTY HIGHWAY AB	Mc Farland Mc Farland	53558 53558
JOHN B GROGAN & JULIE A KULICK			-

		Ma Farland	52550
DANIEL W BERTELSON & KRISTI L BERTELSON	2440 KEENAN RD	Mc Farland	53558
JOAN M HAMIELEC & GARY L HAMIELEC	2440 SIMPSON CT 2441 SIMPSON CT	Mc Farland	53558
BAUSCH LIVING TR, RICHARD J & MARGIE L CHERYL K HEILIGER		Mc Farland	53558 53558
Current Owner	2442 COUNTY HIGHWAY AB 2443 BURL CT	Mc Farland Mc Farland	53558
TIMOTHY J KREFT & SARAH M ROWE	2443 COUNTY HIGHWAY AB	IVIC Fallallu	33330
TIMOTHY J KREFT & SARAH M ROWE	2443 COUNTY HIGHWAY AB		
Current Owner	2443 COONTENINGTIWAT AB ONTEA 2443 KEENAN RD	Mc Farland	53558
HAROLD P LOHR & LINDA M LOHR	2443 KELINAN KD 2444 BURL CT	Mc Farland	53558
MICHAEL J KNICKMEIER	2444 BORE CT 2444 COUNTY HIGHWAY AB	Mc Farland	53558
JOHN H CRAMER & VIRGINIA K CRAMER	2444 COUNTY HIGHWAY AB	Mc Farland	53558
ROBERT L NORTON & BONNIE J NORTON	2445 SIMPSON CT	Mc Farland	53558
DANE COUNTY	2445 SIMPSON CT	Mc Farland	53558
KATHY A MCMAHON	2446 THATCHER LN	Mc Farland	53558
TIMOTHY J KREFT & SARAH M ROWE	2440 MATCHER EN 2447 COUNTY HIGHWAY AB	Mc Farland	53558
STEVEN R KNUDSEN	2447 COORT HIGHWAT AB	Mc Farland	53558
AREE WATTS LLC	2450 LALOR RD	IVIC I di lattu	55558
JULI A KRENZ	2450 THATCHER LN	Mc Farland	53558
Current Owner	2451 THATCHER LN	Mc Farland	53558
CWPMB TR	2453 KEENAN RD	Mc Farland	53558
Current Owner	2453 WAUBESA HILL RD	Mc Farland	53558
KENNETH J BEAR & DAWN M BEAR	2455 WAOBLSA TILL RD 2454 HILLPOINT RD	Mc Farland	53558
AREE WATTS LLC	2454 HILPOINT RD		55550
MICHAEL OTHROW	2455 HILLPOINT RD	Mc Farland	53558
ROGER G VOIT	2456 THATCHER LN	Mc Farland	53558
DANIEL J MICKELSON & SHEILA M MICKELSON	2456 WAUBESA HILL RD	Mc Farland	53558
Current Owner	2450 WAOBESA HILL KD 2457 CHARMANY WAY	Mc Farland	53558
PATRICK MCDERMOTT & LADINE MCDERMOTT	2458 BURL CT	Mc Farland	53558
GRACE COSTA	2458 COUNTY HIGHWAY AB	Mc Farland	53558
Current Owner	2459 WAUBESA HILL RD	Mc Farland	53558
JOHN M WOOD	2460 DYRESON RD	Mc Farland	53558
EDWARD R STACHURSKI	2460 HILLPOINT RD	Mc Farland	53558
DANIEL JONES & JEANNE A JONES	2460 THATCHER LN	Mc Farland	53558
MICHAEL D KLINKNER & NANCY KLINKNER	2460 WAUBESA HILL RD	Mc Farland	53558
BREWER LE, EDWARD W & COLLEEN K ENGLER	2461 HILLPOINT RD	Mc Farland	53558
Current Owner	2462 CHARMANY WAY	Stoughton	53589
SUSAN SIMPSON & GENE SIMPSON	2462 PARKLAND DR	Mc Farland	53558
WEBER REV TR, MILAN D & RITA M	2463 CHARMANY WAY	Mc Farland	53558
DANIEL P BEAMAN & AMY R BEAMAN	2463 THATCHER LN	Mc Farland	53558
WALTER D HOUGAS & ANGELINE R HOUGAS	2465 HILLPOINT RD	Mc Farland	53558
PATRICK J DUCKWITZ & MARGARET H DUCKWITZ	2465 WAUBESA HILL RD	Mc Farland	53558
MARK ALAN HERMANSON	2466 CHARMANY WAY	Mc Farland	53558
HENMAS INC	2466 COUNTY HIGHWAY AB	Mc Farland	53558
TIMOTHY J SWEENEY & ROSEMARY T SWEENEY	2466 HILLPOINT RD	Mc Farland	53558
DEBORAH H CORNISH	2466 THATCHER LN	Mc Farland	53558
TODD MCCOY	2467 THATCHER LN	Mc Farland	53558
MILKE LIVING TR	2468 PINTO TRL	Mc Farland	53558
JOSHUA G HEBGEN & HOLLY J HEBGEN	2469 CHARMANY WAY	Mc Farland	53558
HARLAN R FREITAG & BEVERLY J FREITAG	2469 WAUBESA HILL RD	Mc Farland	53558
JAMES A KRUECK & KATHLEEN S CARLSON	2470 CHARMANY WAY	Mc Farland	53558
LYMAN STANTON WOODMAN & MARTHA L WOODMAN	2471 HILLPOINT RD	Mc Farland	53558
RANDALL V DOERS & MARY P DOERS	2471 PINTO TRL	Mc Farland	53558
GARY L SHELTON	2471 THATCHER LN	Mc Farland	53558
EDWARD J KRAMPER & DEBORAH A KRAMPER	2471 US HIGHWAY 51		
ERIK D GREENFIELD & KATHERINE H GREENFIELD	2472 HILLPOINT RD	Mc Farland	53558
MATTHEW JULIAN & KELLY JULIAN	2472 PINTO TRL	Mc Farland	53558
ROBERT F CHUDADA & DEBRA M CHUDADA	2472 THATCHER LN	Mc Farland	53558
PATRICIA L HABICH	2472 WAUBESA HILL RD	Mc Farland	53558
DAN P BRANCEL	2473 CHARMANY WAY	Mc Farland	53558
EVAN E RICHARDS & CATHERINE A RICHARDS	2473 WAUBESA HILL RD	Mc Farland	53558
ROBERT C LUTHER & JOANN P LUTHER	2474 CHARMANY WAY	Mc Farland	53558
JUDITH A LIVINGS	2475 KEENAN RD	Mc Farland	53558
GENE R ALLEN & RITA M ALLEN	2476 TOWER RD		
ANITA L KICHEFSKI & JAYNE E ROWSAM	2476 WAUBESA HILL RD	Mc Farland	53558
			53558
JUSTIN L DEAN & SHARON L DEAN	2477 PINTO TRL	Mc Farland	33330
	2477 PINTO TRL 2477 THATCHER LN	Mc Farland	53558
JUSTIN L DEAN & SHARON L DEAN Current Owner	2477 THATCHER LN	Mc Farland	53558
JUSTIN L DEAN & SHARON L DEAN			

CHARMANY WAY TOWER RD TOWER RD CHARMANY WAY WAUBESA HILL RD EVANS RD WAUBESA HILL RD THATCHER LN WAUBESA HILL RD THATCHER LN WAUBESA HILL RD CHARMANY WAY PINTO TRL WAUBESA HILL RD CHARMANY WAY PINTO TRL TOWER RD WAUBESA HILL RD CHARMANY WAY PINTO TRL TOWER RD WAUBESA HILL RD CHARMANY WAY THATCHER LN WAUBESA HILL RD CHARMANY WAY THATCHER LN WAUBESA HILL RD CHARMANY WAY THATCHER LN WAUBESA HILL RD CHARMANY WAY THATCHER LN VAUBESA HILL RD CHARMANY WAY THATCHER LN VAUBESA HILL RD CHARMANY WAY CHARMANY WAY CHARMANY WAY CHARMANY WAY PINTO TRL TOWER RD WAUBESA HILL RD CHARMANY WAY CHARMANY WAY CHARMANY WAY PINTO TRL	Mc Farland Mc Farland	53558 53
TOWER RD CHARMANY WAY WAUBESA HILL RD EVANS RD WAUBESA HILL RD THATCHER LN WAUBESA HILL RD THATCHER LN WAUBESA HILL RD CHARMANY WAY PINTO TRL WAUBESA HILL RD CHARMANY WAY PINTO TRL TOWER RD WAUBESA HILL RD CHARMANY WAY PINTO TRL TOWER RD WAUBESA HILL RD CHARMANY WAY HILLPOINT RD THATCHER LN WAUBESA HILL RD HILLPOINT RD THATCHER LN WAUBESA HILL RD HILLPOINT RD THATCHER LN WAUBESA HILL RD CHARMANY WAY CHARMANY WAY PINTO TRL	Mc Farland Mc Farland	53558 53
CHARMANY WAY WAUBESA HILL RD EVANS RD WAUBESA HILL RD THATCHER LN WAUBESA HILL RD HILLPOINT RD THATCHER LN WAUBESA HILL RD CHARMANY WAY PINTO TRL WAUBESA HILL RD CHARMANY WAY PINTO TRL TOWER RD CHARMANY WAY HILLPOINT RD TOWER RD WAUBESA HILL RD CHARMANY WAY HILLPOINT RD THATCHER LN WAUBESA HILL RD HILLPOINT RD THATCHER LN WAUBESA HILL RD HILLPOINT RD THATCHER LN WAUBESA HILL RD HILLPOINT RD THATCHER LN PINTO TRL TOWER RD WAUBESA HILL RD CHARMANY WAY CHARMANY WAY CHARMANY WAY PINTO TRL TOWER RD WAUBESA HILL RD CHARMANY WAY CHARMANY WAY CHARMANY WAY PINTO TRL TOWER RD WAUBESA HILL RD CHARMANY WAY CHARMANY WAY CHARMANY WAY PINTO TRL	Mc Farland Mc Farland	53558 53
WAUBESA HILL RD EVANS RD WAUBESA HILL RD THATCHER LN WAUBESA HILL RD HILLPOINT RD THATCHER LN WAUBESA HILL RD CHARMANY WAY PINTO TRL WAUBESA HILL RD HILLPOINT RD TOWER RD CHARMANY WAY PINTO TRL TOWESA HILL RD CHARMANY WAY HILLPOINT RD THATCHER LN WAUBESA HILL RD CHARMANY WAY HILLPOINT RD THATCHER LN WAUBESA HILL RD HILLPOINT RD THATCHER LN PINTO TRL TOWER RD WAUBESA HILL RD CHARMANY WAY CHARMANY WAY CHARMANY WAY	Mc Farland Mc Farland	53558 53
EVANS RD WAUBESA HILL RD THATCHER LN WAUBESA HILL RD HILLPOINT RD THATCHER LN WAUBESA HILL RD CHARMANY WAY PINTO TRL WAUBESA HILL RD HILLPOINT RD TOWER RD CHARMANY WAY PINTO TRL TOWER RD CHARMANY WAY HILLPOINT RD THATCHER LN WAUBESA HILL RD HILLPOINT RD THATCHER LN WAUBESA HILL RD HILLPOINT RD THATCHER LN WAUBESA HILL RD CHARMANY WAY CHARMANY WAY CHARMANY WAY CHARMANY WAY CHARMANY WAY PINTO TRL	Mc Farland Mc Farland	53558 53
WAUBESA HILL RD THATCHER LN WAUBESA HILL RD HILLPOINT RD THATCHER LN WAUBESA HILL RD CHARMANY WAY PINTO TRL WAUBESA HILL RD HILLPOINT RD TOWER RD CHARMANY WAY PINTO TRL TOWESA HILL RD CHARMANY WAY HILLPOINT RD THATCHER LN WAUBESA HILL RD HILLPOINT RD THATCHER LN PINTO TRL TOWER RD WAUBESA HILL RD CHARMANY WAY CHARMANY WAY CHARMANY WAY CHARMANY WAY CHARMANY WAY	Mc Farland Mc Farland	53558 53
THATCHER LN WAUBESA HILL RD HILLPOINT RD THATCHER LN WAUBESA HILL RD CHARMANY WAY PINTO TRL WAUBESA HILL RD HILLPOINT RD TOWER RD CHARMANY WAY PINTO TRL TOWER RD CHARMANY WAY HILLPOINT RD THATCHER LN WAUBESA HILL RD HILLPOINT RD THATCHER LN PINTO TRL TOWER RD CHARMANY WAY CHARMANY WAY CHARMANY WAY PINTO TRL CHARMANY WAY CHARMANY WAY CHARMANY WAY PINTO TRL	Mc Farland Mc Farland	53558 53
WAUBESA HILL RD HILLPOINT RD THATCHER LN WAUBESA HILL RD CHARMANY WAY PINTO TRL WAUBESA HILL RD HILLPOINT RD TOWER RD CHARMANY WAY PINTO TRL TOWER RD WAUBESA HILL RD CHARMANY WAY HILLPOINT RD THATCHER LN WAUBESA HILL RD HILLPOINT RD THATCHER LN PINTO TRL TOWER RD WAUBESA HILL RD CHARMANY WAY CHARMANY WAY CHARMANY WAY PINTO TRL	Mc Farland Mc Farland	53558 53558
THATCHER LN WAUBESA HILL RD CHARMANY WAY PINTO TRL WAUBESA HILL RD HILLPOINT RD TOWER RD CHARMANY WAY PINTO TRL TOWER RD WAUBESA HILL RD CHARMANY WAY HILLPOINT RD THATCHER LN WAUBESA HILL RD HILLPOINT RD THATCHER LN PINTO TRL TOWER RD WAUBESA HILL RD CHARMANY WAY CHARMANY WAY PINTO TRL TOWER RD WAUBESA HILL RD CHARMANY WAY CHARMANY WAY PINTO TRL	Mc Farland Mc Farland	53558 53558
WAUBESA HILL RD CHARMANY WAY PINTO TRL WAUBESA HILL RD HILLPOINT RD TOWER RD CHARMANY WAY PINTO TRL TOWER RD WAUBESA HILL RD CHARMANY WAY HILLPOINT RD THATCHER LN WAUBESA HILL RD HILLPOINT RD THATCHER LN PINTO TRL TOWER RD WAUBESA HILL RD CHARMANY WAY CHARMANY WAY CHARMANY WAY	Mc Farland Mc Farland	53558 53558
CHARMANY WAY PINTO TRL WAUBESA HILL RD HILLPOINT RD TOWER RD CHARMANY WAY PINTO TRL TOWER RD WAUBESA HILL RD CHARMANY WAY HILLPOINT RD THATCHER LN WAUBESA HILL RD HILLPOINT RD THATCHER LN PINTO TRL TOWER RD WAUBESA HILL RD CHARMANY WAY CHARMANY WAY PINTO TRL	Mc Farland Mc Farland	53558 53558 53558 53558 53558 53558 53558 53558 53558 53558 53558 53558 53558 53558 53558 53558 53558 53558 53558
PINTO TRL WAUBESA HILL RD HILLPOINT RD TOWER RD CHARMANY WAY PINTO TRL TOWER RD WAUBESA HILL RD CHARMANY WAY HILLPOINT RD THATCHER LN WAUBESA HILL RD HILLPOINT RD THATCHER LN PINTO TRL TOWER RD WAUBESA HILL RD CHARMANY WAY CHARMANY WAY PINTO TRL	Mc Farland Mc Farland	53558 53558 53558 53558 53558 53558 53558 53558 53558 53558 53558 53558 53558 53558 53558 53558 53558
WAUBESA HILL RD HILLPOINT RD TOWER RD CHARMANY WAY PINTO TRL TOWER RD WAUBESA HILL RD CHARMANY WAY HILLPOINT RD THATCHER LN WAUBESA HILL RD HILLPOINT RD THATCHER LN PINTO TRL TOWER RD WAUBESA HILL RD CHARMANY WAY CHARMANY WAY PINTO TRL	Mc Farland Mc Farland	53558 53558 53558 53558 53558 53558 53558 53558 53558 53558 53558 53558 53558 53558 53558
HILLPOINT RD TOWER RD CHARMANY WAY PINTO TRL TOWER RD WAUBESA HILL RD CHARMANY WAY HILLPOINT RD THATCHER LN WAUBESA HILL RD HILLPOINT RD THATCHER LN PINTO TRL TOWER RD WAUBESA HILL RD CHARMANY WAY CHARMANY WAY PINTO TRL	Mc Farland Mc Farland	53558 53558 53558 53558 53558 53558 53558 53558 53558 53558 53558 53558 53558 53558
TOWER RD CHARMANY WAY PINTO TRL TOWER RD WAUBESA HILL RD CHARMANY WAY HILLPOINT RD THATCHER LN WAUBESA HILL RD HILLPOINT RD THATCHER LN PINTO TRL TOWER RD WAUBESA HILL RD CHARMANY WAY CHARMANY WAY PINTO TRL	Mc Farland Mc Farland	53558 53558 53558 53558 53558 53558 53558 53558 53558 53558 53558 53558 53558
CHARMANY WAY PINTO TRL TOWER RD WAUBESA HILL RD CHARMANY WAY HILLPOINT RD THATCHER LN WAUBESA HILL RD HILLPOINT RD THATCHER LN PINTO TRL TOWER RD WAUBESA HILL RD CHARMANY WAY PINTO TRL	Mc Farland Mc Farland	53558 53558 53558 53558 53558 53558 53558 53558 53558 53558 53558 53558
PINTO TRL TOWER RD WAUBESA HILL RD CHARMANY WAY HILLPOINT RD THATCHER LN WAUBESA HILL RD HILLPOINT RD THATCHER LN PINTO TRL TOWER RD WAUBESA HILL RD CHARMANY WAY CHARMANY WAY PINTO TRL	Mc Farland Mc Farland	53558 53558 53558 53558 53558 53558 53558 53558 53558 53558 53558 53558
TOWER RD WAUBESA HILL RD CHARMANY WAY HILLPOINT RD THATCHER LN WAUBESA HILL RD HILLPOINT RD THATCHER LN PINTO TRL TOWER RD WAUBESA HILL RD CHARMANY WAY CHARMANY WAY PINTO TRL	Mc Farland Mc Farland	53558 53558 53558 53558 53558 53558 53558 53558 53558 53558 53558
WAUBESA HILL RD CHARMANY WAY HILLPOINT RD THATCHER LN WAUBESA HILL RD HILLPOINT RD THATCHER LN PINTO TRL TOWER RD WAUBESA HILL RD CHARMANY WAY CHARMANY WAY PINTO TRL	Mc Farland Mc Farland Mc Farland Mc Farland Mc Farland Mc Farland Mc Farland Mc Farland Mc Farland Mc Farland	53558 53558 53558 53558 53558 53558 53558 53558 53558 53558
CHARMANY WAY HILLPOINT RD THATCHER LN WAUBESA HILL RD HILLPOINT RD THATCHER LN PINTO TRL TOWER RD WAUBESA HILL RD CHARMANY WAY CHARMANY WAY PINTO TRL	Mc Farland Mc Farland Mc Farland Mc Farland Mc Farland Mc Farland Mc Farland Mc Farland Mc Farland Mc Farland	53558 53558 53558 53558 53558 53558 53558 53558 53558 53558
HILLPOINT RD THATCHER LN WAUBESA HILL RD HILLPOINT RD THATCHER LN PINTO TRL TOWER RD WAUBESA HILL RD CHARMANY WAY CHARMANY WAY PINTO TRL	Mc Farland Mc Farland Mc Farland Mc Farland Mc Farland Mc Farland Mc Farland Mc Farland Mc Farland	53558 53558 53558 53558 53558 53558 53558 53558 53558
THATCHER LN WAUBESA HILL RD HILLPOINT RD THATCHER LN PINTO TRL TOWER RD WAUBESA HILL RD CHARMANY WAY CHARMANY WAY PINTO TRL	Mc Farland Mc Farland Mc Farland Mc Farland Mc Farland Mc Farland Mc Farland Mc Farland Mc Farland	53558 53558 53558 53558 53558 53558 53558 53558 53558
WAUBESA HILL RD HILLPOINT RD THATCHER LN PINTO TRL TOWER RD WAUBESA HILL RD CHARMANY WAY CHARMANY WAY PINTO TRL	Mc Farland Mc Farland Mc Farland Mc Farland Mc Farland Mc Farland Mc Farland Mc Farland Mc Farland	53558 53558 53558 53558 53558 53558 53558 53558 53558
HILLPOINT RD THATCHER LN PINTO TRL TOWER RD WAUBESA HILL RD CHARMANY WAY CHARMANY WAY PINTO TRL	Mc Farland Mc Farland Mc Farland Mc Farland Mc Farland Mc Farland Mc Farland Mc Farland	53558 53558 53558 53558 53558 53558 53558 53558
THATCHER LN PINTO TRL TOWER RD WAUBESA HILL RD CHARMANY WAY CHARMANY WAY PINTO TRL	Mc Farland Mc Farland Mc Farland Mc Farland Mc Farland Mc Farland Mc Farland	53558 53558 53558 53558 53558 53558 53558
PINTO TRL TOWER RD WAUBESA HILL RD CHARMANY WAY CHARMANY WAY PINTO TRL	Mc Farland Mc Farland Mc Farland Mc Farland Mc Farland Mc Farland	53558 53558 53558 53558 53558 53558
TOWER RD WAUBESA HILL RD CHARMANY WAY CHARMANY WAY PINTO TRL	Mc Farland Mc Farland Mc Farland Mc Farland Mc Farland	53558 53558 53558 53558
WAUBESA HILL RD CHARMANY WAY CHARMANY WAY PINTO TRL	Mc Farland Mc Farland Mc Farland Mc Farland	53558 53558 53558
CHARMANY WAY CHARMANY WAY PINTO TRL	Mc Farland Mc Farland Mc Farland	53558 53558
CHARMANY WAY PINTO TRL	Mc Farland Mc Farland	53558
PINTO TRL	Mc Farland	
	Mc Farland	
		22220
		53558
		53558
		53558
		53558
		53558
		53558
		53558
PINTO TRL	Mc Farland	53558
PINTO TRL	Mc Farland	53558
HILLPOINT RD	Mc Farland	53558
DYRESON RD		
HILLPOINT RD	Mc Farland	53558
KEENAN RD	Mc Farland	53558
TOWER RD	Mc Farland	53558
PINTO TRL	Mc Farland	53558
		53558
THATCHER LN		53558
	•	53575
		53558
		53558
		53558
	Mc Farland	53558
US HIGHWAY 51		
	Mc Farland	53558
	NA - 5 - 1	52552
	NIC Farland	53558
	NA - 5 - 1	52552
US HIGHWAY 51		53558
US HIGHWAY 51 DYRESON RD		53558
US HIGHWAY 51 DYRESON RD COUNTY HIGHWAY AB	•	53575
US HIGHWAY 51 DYRESON RD COUNTY HIGHWAY AB LALOR RD	IVIC Farland	53558
US HIGHWAY 51 DYRESON RD COUNTY HIGHWAY AB LALOR RD YAHARA DR		
US HIGHWAY 51 DYRESON RD COUNTY HIGHWAY AB LALOR RD YAHARA DR COUNTY HIGHWAY AB		53558
	ALOR RD THATCHER LN THATCHER LN EVANS RD EVANS RD JS HIGHWAY 51 (AHARA DR EVANS RD TOWER RD (AHARA DR JS HIGHWAY 51 DYRESON RD COUNTY HIGHWAY AB ALOR RD	ALOR RDOregonCHATCHER LNMc FarlandCHATCHER LNMc FarlandEVANS RDMc FarlandEVANS RDMc FarlandEVANS RDMc FarlandJS HIGHWAY 51Mc FarlandEVANS RDMc FarlandFOWER RDMc FarlandJS HIGHWAY 51Mc FarlandFOWER RDMc FarlandJS HIGHWAY 51Mc FarlandJS HIGHWAY 51Mc FarlandCOUNTY HIGHWAY ABMc FarlandCOUNTY HIGHWAY ABMc FarlandJALOR RDOregon(AHARA DRMc Farland

Current Quinter		NA - Faulau d	52550
Current Owner VIRGIL W WESTPHAL & JEANETTE D WESTPHAL	2541 EVANS RD 2543 COUNTY HIGHWAY AB	Mc Farland	53558
DAVID G ZIECH & MARY C ZIECH	2544 EVANS RD	Mc Farland	53558
MOLL REV TR	2547 DYRESON RD	Mc Farland	53558
MATTHEW J KUEHL & DENISE N KUEHL	2579 DYRESON RD	IVIC F difidito	55556
CATHERINE E COBERLEY	2580 LALOR RD	Oregon	53575
KEVIN W OPPERMANN & KEELY A OPPERMANN	2586 LALOR RD	Oregon	53575
Current Owner	2589 LALOR RD		
JOHN D SPINK & PAULETTE M SPINK	2591 DYRESON RD	Mc Farland	53558
Current Owner	2608 COUNTY HIGHWAY AB	Mc Farland	53558
DALE W MARSDEN & JO ANN SORNSON-MARSDEN	2614 RIVERHOLM RD	Mc Farland	53558
STEVEN A HALVERSON	2615 COUNTY HIGHWAY AB		
GEORGE H RICHARD & MARLENE F RICHARD	2615 RIVERHOLM RD	Mc Farland	53558
MICHAEL LEE SYMONS & CYNTHIA G CULLEN	2618 COUNTY HIGHWAY AB	Mc Farland	53558
MICHAEL LEE SYMONS & CYNTHIA G CULLEN	2618 COUNTY HIGHWAY AB	Mc Farland	53558
MICHAEL LEE SYMONS & CYNTHIA G CULLEN	2618 COUNTY HIGHWAY AB	Mc Farland	53558
DONALD D PETERSON	2638 COUNTY HIGHWAY AB	Mc Farland	53558
JOSEPH J WALSH & LORI L WALSH	2641 BRUCE PKWY	Mc Farland	53558
TINA M MONROE MCGRAW	2642 SCOTT LN	Mc Farland	53558
GARY W LOCKE & NANCY J LOCKE	2643 SCOTT LN	Mc Farland	53558
JOHN T CASEY JR & KAREN A BREITENBACH CASEY	2645 BRUCE PKWY	Mc Farland	53558
WAUBESA INVESTMENT PROPERTIES LLC	2645 US HIGHWAY 51		
KEVIN M INABNET & KAY E INABNET	2649 BRUCE PKWY	Mc Farland	53558
	2649 THOMAS DR	Mc Farland	53558
ALAN A BOYCE & JOAN L BOYCE	2650 THOMAS DR	Mc Farland	53558
DUNN, TOWN OF	2652 BRUCE PKWY	Ma Faula a d	52550
BRENT M SCOTT & ROBIN H SCOTT JAMES M SANDERS & MARY A SANDERS	2652 SCOTT LN 2653 THOMAS DR	Mc Farland	53558
STEVEN A PESCH & MONICA M PESCH	2653 THOMAS DR 2654 THOMAS DR	Mc Farland Mc Farland	53558
WAUBESA INVESTMENT PROPERTIES LLC	2655 US HIGHWAY 51		53558
JONATHAN K KROGMAN	2658 SCOTT LN	Mc Farland	53558
THOMAS R CERRO & CYNTHIA K CERRO	2659 THOMAS DR	Mc Farland	53558
MARTIN J QUINLAN & CAROL J QUINLAN	2660 THOMAS DR	Mc Farland	53558
JANE C LIESS & PHYLLIS J DUBE	2660 US HIGHWAY 51	Mc Farland	53558
RONALD C BLANK & JANE M BLANK	2662 SCOTT LN	Mc Farland	53558
TIMOTHY R BLUM	2663 US HIGHWAY 51	ine ranana	
BRANDON M ZIMMERMAN & JENNIFER M GLEICHAUF	2667 BRUCE PKWY	Mc Farland	53558
GARY R KITTLESON & VICKIE A KITTLESON	2668 BRUCE PKWY	Mc Farland	53558
JOSEPH A KLEINHANS & ANNE E REEVES	2669 COUNTY HIGHWAY AB	Mc Farland	53558
DIANE M KROLL	2671 BRUCE PKWY	Mc Farland	53558
TIMOTHY R BLUM	2671 US HIGHWAY 51		
GORDON A COLE & TERRI L COLE	2672 BRUCE PKWY	Mc Farland	53558
CHARLES M WALTY	2672 SCOTT LN	Mc Farland	53558
ROBERT M FREEDMAN & GAIL B FREEDMAN	2673 THOMAS DR	Mc Farland	53558
JEREMIAH J RUX & HEIDI L PROHASKA	2677 BRUCE PKWY	Mc Farland	53558
MARK S POND & PENNY L SIMMONS	2683 BRUCE PKWY	Mc Farland	53558
SCOTT A BUMPKE & HEATHER A BUMPKE	2683 MAYA CT	Mc Farland	53558
DONALD R SCHNEIDER & MI LE KIEN-SCHNEIDER	2684 MAYA CT	Mc Farland	53558
Current Owner	2687 MAYA CT	Mc Farland	53558
GARY R SOUTHERN & PEGGY A SOUTHERN	2688 MAYA CT	Mc Farland	53558
Current Owner	2714 COUNTY HIGHWAY AB	Mc Farland	53558
CASEY R MAPES	2714 MAPLE DR	Mc Farland	53558
ALBER TR, WILLIAM K & DEBORAH J	2715 ORCHARD ST	Mc Farland	53558
JOHNSON TR, DONALD R & DOROTHEA M	2716 MAPLE DR	Mc Farland	53558
STARCZYNSKI TR, ROBERT J	2716 ORCHARD ST	Mc Farland	53558
MARGARET A STEWART	2717 ORCHARD ST	Mc Farland	53558
	2718 TOWER RD	Mc Farland	53558
	2720 ORCHARD ST	Mc Farland	53558
DAVIS LE, MARY ANNE MILDRED M KIEFER	2721 ORCHARD ST 2724 US HIGHWAY 51 UNIT A	Mc Farland Mc Farland	53558 53558
MILDRED M KIEFER	2724 US HIGHWAY 51 UNIT A 2724 US HIGHWAY 51 UNIT B	Mc Farland	53558
ROGER LEE LEIKNESS	2724 US HIGHWAY ST UNIT B 2725 RIDGE CT	Mc Farland	53558
GREGORY F FERGUSON & CORINNE K FERGUSON	2723 RIDGE CT 2727 RIDGE CT	Mc Farland	53558
WAYNE R BORCHERDING & DARLENE BORCHERDING	2727 TOWER RD	Mc Farland	53558
	2727 US HIGHWAY 51		55550
ILOWELL H CLEMMONS			1
LOWELL H CLEMMONS MICHAEL L CAPLE & CHRISTINE R CAPLE		Mc Farland	53558
MICHAEL L CAPLE & CHRISTINE R CAPLE	2729 RIDGE CT	Mc Farland Mc Farland	53558 53558
		Mc Farland Mc Farland Mc Farland	53558 53558 53558

PATRICIA A VANDEWALL	2734 TOWER RD	Mc Farland	53558
FRED J CAMPBELL & MARTHA E CAMPBELL	2735 RIDGE CT	Mc Farland	53558
BRYAN A MILLER & JOETTE N MITCHELL-MILLER	2737 RIDGE CT	Mc Farland	53558
Current Owner	2737 TOWER RD	Mc Farland	53558
Current Owner	2741 TOWER RD	Mc Farland	53558
ANA CABALLERO MENGIBAR	2744 TOWER RD	Mc Farland	53558
NIKKI L ACKERMAN & ASHLY R BRECHTEL	2747 RIDGE CT	Mc Farland	53558
FINLEY REV TR	2751 TOWER RD		54558
SCOTT FINLEY & MONICA A FINLEY	2755 TOWER RD		
THOMAS L BENNETT & KATHIE L BENNETT	2756 TOWER RD	Mc Farland	53558
JAMES L MOLLOY & CHRISTINE P HESS-MOLLOY	2758 LALOR RD	Oregon	53575
DAVID C HANEWALL	2759 TOWER RD	Mc Farland	53558
DIANE WELSH & GARY RADLOFF	2760 TOWER RD	Mc Farland	53558
BEAU URBAN & KELLY URBAN	2762 TOWER RD	Mc Farland	53558
Current Owner	2763 TOWER RD	Mc Farland	53558
MICHAEL J DERR	2765 TOWER RD	Mc Farland	53558
JUSTIN M MINOR	2766 TOWER RD	Mc Farland	53558
DONALD E WATZKE	2767 TOWER RD	Mc Farland	53558
Current Owner	2768 TOWER RD	Mc Farland	53558
SCOTT ANDREWS & KARISSA ANDREWS	2768 TOWER RD	Mc Farland	53558
PAUL C RENEAU & KARI J PETERSEN	2770 E TOWER RD	Mc Farland	53558
MICHAEL A FAY & SHEILA S FAY	2771 TOWER RD	Mc Farland	53558
LARRY D HEEB	2772 TOWER RD	Mc Farland	53558
THOMAS G MEYER & DENISE R MEYER	2773 TOWER RD		
CAROL L THOMPSON & ALLAN J THOMPSON	2774 TOWER RD	Mc Farland	53558
ROBERT G HOLTSHOPPLE	2774 WAUBESA AVE	Madison	53711
LLOYD M TERRILL & MELISSA M TERRILL	2775 TOWER RD	Mc Farland	53558
BOYER FAMILY TR	2777 TOWER RD		
WILLIAM J CURTIN III & DEBRA L CURTIN	2779 TOWER RD	Mc Farland	53558
AUGUST LANG	2779 WAUBESA AVE	Madison	53711
DAVID B BRUNSON & MARILYNN J BRUNSON	2780 WAUBESA AVE	Madison	53711
BARRINGTON D OTTMANN JR & SUSAN R OTTMANN	2781 TOWER RD	Mc Farland	53558
DAVID A DUERST & CHERYL LEWIS DUERST	2782 BERKAN ST	Madison	53711
STEVEN G WASHA & DONNA M WASHA	2782 HIDDEN FARM RD	Mc Farland	53558
WENDELL STOLTENBERG & LINDA STOLTENBERG	2782 WAUBESA AVE	Madison	53711
CHAD MIETZ & ANN MIETZ	2783 A TOWER RD	Mc Farland	53558
GILBERT F RANSLEY & LUANN J RANSLEY	2783 TOWER RD	Mc Farland	53558
BESA PROPERTIES LLC ANTHONY J LOWREY & KATIE L LOWREY	2784 WAUBESA AVE 2785 TOWER RD		
Current Owner	2785 TOWER RD 2786 BERKAN ST	Madison	53711
Current Owner	2780 BLINAN 31 2787 WILLOW CT	Mc Farland	53558
OLLHOFF FAMILY LIVING TR	2789 WILLOW CT	Mc Farland	53558
MUELLER IRREV TR, STEPHEN & MARY	2791 WILLOW CT	Mc Farland	53558
GLEN L NORTHROP	2792 BERKAN ST	Madison	53711
RICHARD T HALL & SANDRA G HALL	2793 WILLOW CT	Mc Farland	53558
STRANDER LIVING TR	2795 WILLOW CT	Mc Farland	53558
GERVASI LIVING TR, DENNIS R & DEANNA K	2797 WILLOW CT	Mc Farland	53558
Current Owner	2799 WILLOW CT	Mc Farland	53558
GLENN LIVING TR	2799 WILLOW CT UNIT A		
JONATHAN P LACHANCE & SUSAN J LACHANCE	2800 BERKAN ST	Madison	53711
NAPSTAD JT LIVING TR, THOMAS GAYLORD & ELLEN KAY	2801 WILLOW CT		1
NAPSTAD JT LIVING TR, THOMAS GAYLORD & ELLEN KAY	2801 WILLOW CT UNIT A		1
SHANNON K BROWN	2802 BERKAN ST		1
CHERYL A DEWELT	2803 BERKAN ST	Madison	53711
RACHEL J JENKS & MICHAEL O JENKS	2803 WAUBESA AVE	Madison	53711
Current Owner	2805 WILLOW CT	Mc Farland	53558
THOMAS G VANDE BRINK & SHEREE L VANDE BRINK	2806 BERKAN ST	Madison	53711
DANIEL M CARDAMONE & NICOLE M CARDAMONE	2806 WILLOW CT		
Current Owner	2806 WILLOW CT		
ANDREW J LEE & BONNY L KNEEDLER	2807 BERKAN ST	Madison	53711
JOHN I VON ALLMEN & HOLLY N VON ALLMEN	2808 BERKAN ST	Madison	53711
Current Owner	2809 WILLOW CT	De Forest	53532
ALEXANDER L GILBERTSON & DANA M GILBERTSON	2810 BERKAN ST	Madison	53711
TERRY L BURK & GLENNA BURK CLOUD	2811 BERKAN ST	Madison	53711
Current Owner	2811 WILLOW CT	Mc Farland	53558
HERRO FAMILY TR, MARY STUART	2812 US HIGHWAY 51		
AARON J ZIEGLER & TIFFANY M ZIEGLER	2812 WILLOW CT	Mc Farland	53558
			50744
THOMAS W NOESKE & LIBERTY A NOESKE	2813 WAUBESA AVE	Madison	53711

RUSSELL L BROWN & SUE L BROWN	2814 BERKAN ST	Madison	53711
JOEL J CHAPIEWSKY & JILL L JOHNSON	2815 WILLOW CT	Mc Farland	53558
PAMELA J BOCK	2817 BERKAN ST	Madison	53711
HUBER LIVING TR, MORTIMER G	2817 CRESCENT DR		
SCHOEPP REV TR, JOAN N & FRED J JR	2817 US HIGHWAY 51		
MICHAEL HACKWORTHY & MARGARET HACKWORTHY	2819 CRESCENT DR		
SCHOEPP REV TR, JOAN N & FRED J JR	2819 US HIGHWAY 51	Mc Farland	53558
Current Owner	2820 WAUBESA AVE	Madison	53711
ANTHONY L ASHWORTH & ERICA E ASHWORTH	2821 BERKAN ST	Madison	53711
NANCY A BENKUSKY & BRADLEY M FOX RUSSELL L BROWN	2821 CRESCENT DR 2822 BERKAN ST	Mc Farland	53558
JAMES A DEXHEIMER & LARA S BRIGHTWELL	2822 BERKAN ST 2822 HENSHUE RD	Madison	53711
DAVID J ENDE & KATHLEEN MURPHY-ENDE	2822 CRESCENT DR	Widdisoff	55711
GLENN A JAKUSZ & VALERIE JAKUSZ	2823 WAUBESA AVE	Madison	53711
Current Owner	2824 DOROTHY DR		
Current Owner	2824 DOROTHY DR		
STEVEN J SCHOOLER & MARSHA M MANSFIELD	2824 WAUBESA AVE	Madison	53711
RAMONA R OTTEMAN	2825 CRESCENT DR	Mc Farland	53558
DARST REV TR, TODD & TAMMY K	2825 EXCHANGE ST		
TODD DARST	2825 EXCHANGE ST		
BILL BOETTCHER & KAIA BOETTCHER	2825 WAUBESA AVE	Madison	53711
TIMOTHY J STOREY & DIANE I STOREY	2826 WAUBESA AVE 2827 BERKAN ST	Madison	53711
LASISI IBRAHIM THOMAS J OLANDER & SUSAN M OLANDER	2827 BERKAN SI 2827 CRESCENT DR	Madison Mc Farland	53711 53558
BONNIE L MEYER & ARTHUR M MEYER JR	2828 BERKAN ST	Madison	53711
JACOB SWANK	2828 WAUBESA AVE	Madison	53711
PHILLIP B ENTRINGER & LISA A ENTRINGER	2829 CRESCENT DR	Mc Farland	53558
MCDONELL FAMILY TR	2830 WAUBESA AVE		
ROBERT L BROWN & SUSAN M BROWN	2831 BERKAN ST	Madison	53711
Current Owner	2831 CRESCENT DR		
WAYNE STEVENS & CARMEN JANECEK	2832 BERKAN ST	Madison	53711
ALEX D CUPP	2833 BERKAN ST	Madison	53711
BARNES TRUST #1	2833 CRESCENT DR		
GENE E TEMPEL	2834 BERKAN ST	Madison	53711
ROBERT BOYLE	2835 CRESCENT DR	Mc Farland	53558
Current Owner WILLIAM F SWAIN & CAROL A SWAIN	2836 DOROTHY DR 2836 HENSHUE RD	Madison	53711
MICHAEL W DAILEY & JENNIFER A DAILEY	2837 BERKAN ST	Madison	53711
STEVEN SOMA & LEEANN SOMA	2837 CRESCENT DR	Widdisoff	55711
WENDY JENKINS SMITH	2839 BERKAN ST	Madison	53711
BY-WINN LODGE ASSOC INC	2839 CRESCENT DR		
ALFRED C OVADAL & JUANITA OVADAL	2840 HIDDEN FARM RD	Mc Farland	53558
ADAM JOSEPH BARNES & ANDREA MARIE BARNES	2841 CRESCENT DR	Mc Farland	53558
MICHAEL T MACLEOD & SKYLER M MACLEOD	2843 BERKAN ST	Madison	53711
WAYNE SEITER & SUSAN SEITER	2843 CRESCENT DR		
DANE COUNTY	2844 WAUBESA AVE		50744
Current Owner RICHARD L LARSON & MARY V LARSON	2847 BERKAN ST 2847 CRESCENT DR	Madison Mc Farland	53711
DANE COUNTY	2849 WAUBESA AVE		53558
TODD DARST & TAMMY K DARST	2849 WAOBLSA AVE 2850 EXCHANGE ST		
JULIE A LOUTHER	2851 BERKAN ST	Madison	53711
LAKE WAUBESA BIBLE CAMP INC	2851 CRESCENT DR	Mc Farland	53558
ROMONA M RADTKE	2851 HENSHUE RD	Madison	53711
JEFFREY L STENSON & PAMELA STENSON	2855 BERKAN ST	Madison	53711
KRISTIN A FOSTER	2859 BERKAN ST	Madison	53711
JUTTA A OBERG	2859 BIBLE CAMP RD	Mc Farland	53558
JUTTA A OBERG	2859 BIBLE CAMP RD	Mc Farland	53558
THOMAS B GANNON & LINDA K GANNON		Mc Farland	53558
Current Owner	2860 LAKESIDE ST	Madison	53711
Current Owner Current Owner	2861 HENSHUE RD 2861 HENSHUE RD	Madison Madison	53711 53711
EDWARD X TAYLOR & THERESA L TAYLOR	2861 LAKESIDE ST	Madison	53711
MICHAEL A NAPSTAD & SUSAN L NAPSTAD	2861 LAKESIDE ST	Madison	53711
JAMES B LINDBERGER	2863 BERKAN ST	Madison	53711
Current Owner	2863 BIBLE CAMP RD	Mc Farland	53558
Current Owner	2863 BIBLE CAMP RD	Mc Farland	53558
MARTINO TR, ANNE L	2864 LAKESIDE ST		
Current Owner	2865 LAKESIDE ST	Madison	53711
LINDAHL LIVING TR, DOREEN F	2866 LAKESIDE ST		

SANDRA D ZHE & LON G ZHE	2866 WAUBESA AVE	Madison	53711
ELIZABETH A WALLS Current Owner	2867 BERKAN ST 2867 BIBLE CAMP RD	Madison Mc Farland	53711 53558
TYLER PAYNTER	2867 LAKESIDE ST	Madison	53558
Current Owner	2868 DOROTHY DR	Ividuison	55711
PAUL D THOMPSON & CLARA D THOMPSON	2868 LAKESIDE ST	Madison	53711
TROIA TR	2869 BIBLE CAMP RD	Mc Farland	53558
WADE M MAPES & KIMBERLE M MAPES	2870 LAKESIDE ST	Madison	53711
KENT T MARSHALL	2871 BERKAN ST	Madison	53711
Current Owner	2871 BIBLE CAMP RD	Mc Farland	53558
DARST REV TR, TODD & TAMMY K	2871 EXCHANGE ST		
DOMINIC TRAINOR & JESSICA PIERCE	2871 WAUBESA AVE	Madison	53711
SCOTT J GOMER & MARIA J GOMER	2872 BERKAN ST	Madison	53711
TUSLER LAKESIDE IRREV TR	2872 LAKESIDE ST	Madison	53711
JOSEPH M KLIMCZAK & ANN E WESCOTT	2874 LAKESIDE ST	Madison	53711
JEREMY L JONES	2874 WAUBESA AVE	Madison	53711
BRETT H HENES & KIM R HENES	2875 EXCHANGE ST	Mc Farland	53558
JASON C ROHDE	2876 LAKESIDE ST		
ROSS J MOLOT	2876 LALOR RD	Oregon	53575
DIANE TARTAMELLA & SAM TARTAMELLA	2877 BIBLE CAMP RD		
MARY SHEPRO	2877 LAKESIDE ST	Madison	53711
LLOYD W OTTESON & SANDRA L OTTESON	2879 BIBLE CAMP RD	Mc Farland	53558
Current Owner	2879 EXCHANGE ST	Mc Farland	53558
CHARLES V R BAUMANN & WENDY TO BAUMANN	2880 LAKESIDE ST		
ELIZABETH OSTERHAUS	2881 BIBLE CAMP RD	Mc Farland	53558
BRYAN BAZAN & JANEL PETERSON	2881 WAUBESA AVE	Madison	53711
Current Owner	2883 EXCHANGE ST	Mc Farland	53558
MICHAEL B ANDERSON & DIANE L ANDERSON	2884 WAUBESA AVE	Madison	53711
BERNADINE A BAUER	2885 BIBLE CAMP RD	Mc Farland	53558
Current Owner	2885 WAUBESA AVE 2886 WAUBESA AVE	Madison	53711 53711
Current Owner JOHN E WOODFORD & LINDA WOODFORD	2887 EXCHANGE ST	Madison	55711
ROBERT KENNETH NOESKE	2887 WAUBESA AVE	Madison	53711
Current Owner	2889 BIBLE CAMP RD	Mc Farland	53558
SARAH J HOLZUM & SAVARINO G PARISI	2889 WAUBESA AVE	Madison	53711
STEVEN J DOHM & KRISTIN M DOHM	2890 HENSHUE RD	Madison	53711
VINCE W ROMANO & DENISE M ROMANO	2890 WAUBESA AVE	Widdisoff	55711
KIRCH IRREV TR, NATHAN	2891 COUNTY HIGHWAY AB	Mc Farland	53558
MARK E SCHNABEL & RENNEE M WIPPERFURTH	2891 WAUBESA AVE	Madison	53711
Current Owner	2893 WAUBESA AVE	Madison	53711
CARL A VON ALLMEN	2894 WAUBESA AVE	Madison	53711
DOUGLAS R DEZEE-KOHLS & DEBORAH L KOHLS-DEZEE	2895 WAUBESA AVE	Madison	53711
LUKE A BRUCKNER & ASHLEY M BRUCKNER	2897 BIBLE CAMP RD	Mc Farland	53558
Current Owner	2899 WAUBESA AVE	Madison	53711
BRYAN R ATKINSON & GRETA ATKINSON	2901 BIBLE CAMP RD	Mc Farland	53558
DEAN A HEIN & MARY R HEIN	2903 BIBLE CAMP RD	Mc Farland	53558
Current Owner	2904 WAUBESA AVE	Madison	53711
KATHLEEN M CURTIN	2905 CAMP LEONARD RD		
PATRICK RICHARDSON & STEPHANIE RICHARDSON	2905 WAUBESA AVE	Madison	53711
NIEMIEC REV TR, JOSEPH M	2906 WAUBESA AVE	Madison	53711
CURTIN TR	2907 CAMP LEONARD RD	Mc Farland	53558
LARRY J JOHNSON & MARY ANN JOHNSON	2908 WAUBESA AVE	Madison	53711
LEONARD B OTTESON	2909 CAMP LEONARD RD	Mc Farland	53558
DANE COUNTY	2909 US HIGHWAY 51		
DANE COUNTY	2909 US HIGHWAY 51		_
DANE COUNTY	2909 US HIGHWAY 51		50744
JAMES D GRAY & ROXANNE K GRAY	2909 WAUBESA AVE	Madison	53711
NICHOLAS P MAXWELL	2910 WAUBESA AVE	Madison	53711
GERALD L SALADIS & RACHEL A SALADIS	2912 CAMP LEONARD RD	Mc Farland	53558
SUSAN WORTH	2912 WAUBESA AVE	Madison Mc Farland	53711
BARBARA GSCHWEND	2913 CAMP LEONARD RD	Mc Farland Madison	53558
CLINTON J CHRISTENSON & DINA A ANDERSON	2913 WAUBESA AVE		53711
CLINTON J CHRISTENSON & DINA A ANDERSON CAROL J FORD	2913 WAUBESA AVE 2915 CAMP LEONARD RD	Madison Mc Farland	53711 53558
JOSEPH M ROBERTSON & SUSAN D ROBERTSON	2915 CAMP LEONARD RD 2916 WAUBESA AVE		53558
JOSEPH MI ROBERTSON & SUSAN DI ROBERTSON	2916 WADBESA AVE 2917 CAMP LEONARD RD	Madison Mc Farland	53711
JAMES P WEDEL TIM R KESTERSON & LISA A KORNETZKE	2917 CAMP LEONARD RD 2918 CAMP LEONARD RD	Mc Farland	53558
DANIEL O'BRIEN & HEIDI O'BRIEN	2918 CAMP LEONARD RD 2919 CAMP LEONARD RD	Mc Farland	53558
RICHARD A LARSON & KATHERINE J LARSON	2919 CAMP LEONARD RD 2920 WAUBESA AVE	Madison	53558
	2320 WAUDESA AVE	IVIdUISOII	22/11

Current Owner	2921 CAMP LEONARD RD	Mc Farland	53558
Current Owner LAESER LIVING TR	2921 CAMP LEONARD RD 2921 COUNTY HIGHWAY AB	Mc Farland	53558
MATTHEW G DUFFY & SUZANNE M DUFFY	2922 CAMP LEONARD RD	Mc Farland	53558
Current Owner	2923 CAMP LEONARD RD	Mc Farland	53558
RAYMOND P SEELEY & YVONNE SEELEY	2924 WAUBESA AVE	Madison	53711
ROBERT L BLANCHAR	2925 CAMP LEONARD RD	Mc Farland	53558
DERRICK W MYERS	2926 WAUBESA AVE	Madison	53711
DELORES A SWIGART	2927 CAMP LEONARD RD		
DONALD R MCCREATH	2928 WAUBESA AVE	Madison	53711
PETERSON LIVING TR, SHARON L	2929 CAMP LEONARD RD	Mc Farland	53558
BRIAN J KILGORE & DOROTHY S KILGORE	2930 WAUBESA AVE	Madison	53711
MICHAEL COLLINS & CARLA J COLLINS	2931 CAMP LEONARD RD	Mc Farland	53558
VICTORIA A KRANTZ	2932 WAUBESA AVE	Madison	53711
MICHAEL FINNEGAN & LYNN GIBSON	2933 CAMP LEONARD RD		
DAVID D COLSON & CHERYL L COLSON	2934 WAUBESA AVE	Madison	53711
JAMES B SCHROEDER & NANCY J SCHROEDER	2935 CAMP LEONARD RD	Mc Farland	53558
NICOLE JAMES PROPERTIES LLC	2936 WAUBESA AVE	Madison	53711
NORWOOD P KNEPPRETH & MONICA M SITTER	2937 CAMP LEONARD RD	Mc Farland	53558
SHANE HUGHES	2938 WAUBESA AVE	N A 11	50744
BERNHARD F MAUTZ IV & TERRI GALLOWAY	2940 WAUBESA AVE	Madison	53711
MICHAEL J LYNN III	2942 WAUBESA AVE	Madison	53711
DANIEL G ESENTHER & LORI A ESENTHER ANDREW J ROYSTON & DEBRA J ROYSTON	2944 WAUBESA AVE	Madison	53711
B & D POTTINGER LLC	2946 WAUBESA AVE 2947 CAMP LEONARD RD	Madison	53711
WAUBESA BEACH CLUB LLC	2947 CAMP LEONARD RD 2948 WAUBESA AVE		
MARILYN K HERBERT	2948 WAOBESA AVE 2951 CAMP LEONARD RD	Mc Farland	53558
WAUBESA BEACH CLUB LLC	2951 CAMP LLONARD RD	Madison	53711
CLIFFORD DIBELIUS	2954 WAUBESA AVE	Madison	53711
LARRY A SOUTHER & KENDRA J SOUTHER	2956 WAUBESA AVE	Madison	53711
ERIC L SWENSON & TRACI L SWENSON	2958 COUNTY HIGHWAY AB	Mc Farland	53558
DAVID S GRIFFITH & MARY J GRIFFITH	2958 WAUBESA AVE	Madison	53711
JANE E HANS	2958 WAUBESA AVE UNIT A		
BENJAMIN P BARTLING	2959 WAUBESA AVE	Madison	53711
DANIEL L NEWCOMER & KAREN L NEWCOMER	2960 WAUBESA AVE		
TYLER A WEIGEL	2961 WAUBESA AVE	Madison	53711
JOSEPH R SIEFKES & DONNA L SIEFKES	2962 WAUBESA AVE		
WESLEY J LICHT & JANE C LICHT	2964 COUNTY HIGHWAY AB	Mc Farland	53558
DOAK D CHRISTENSON & KELLEY A CHRISTENSON	2964 WAUBESA AVE	Madison	53711
RICHARD L CHRISTENSON & SARAH T CHRISTENSON	2964 WAUBESA AVE UNIT A	Madison	53711
Current Owner	2965 WAUBESA AVE	Madison	53711
MELVIN E MILLER & MARIE E MILLER	2966 WAUBESA AVE	Madison	53711
WAYNE H MOLDENHAUER & CONNIE J MOLDENHAUER	2967 WAUBESA AVE	Madison	53711
JOHN A PLAMBECK & JUDITH A PLAMBECK	2968 WAUBESA AVE	Madison	53711
BETTIE-JO L SANCHEZ	2969 WAUBESA AVE	Madison	53711
RICHARD A WICKMAN	2970 WAUBESA AVE		
DANE COUNTY	2971 US HIGHWAY 51		
DORENE B SORET	2971 WAUBESA AVE	Madison	53711
FHLAC TR	2972 WAUBESA AVE	Madison	53711
NICHOLAS J COCALIS & MELANIE M ROBERTSON	2974 WAUBESA AVE	Madison	53711
BAKKER LIVING TR	2975 WAUBESA AVE	Madiaan	52711
HECOX REV TR, JON W & PATRICIA A JOHN F KLUS & SARAH E KLUS	2976 WAUBESA AVE 2978 WAUBESA AVE	Madison Madison	53711 53711
KYLE D KRENZ	2978 WAUBESA AVE	Madison	53711
BOND LIVING TR	2979 WAUBESA AVE 2980 A WAUBESA AVE	IVIAUISUII	53711
WIEGMANN REV TR, BRUCE D & JUDITH A	2980 A WAUBESA AVE	Madison	53711
ROBERT K BOUR & JESSICA B BEKKER	2980 WAUBESA AVE	IVIAUISUII	53711
LUKE H HUTCHINS & JOANNA M HUTCHINS	2984 WAUBESA AVE	Madison	53711
JEFFREY L HODGSON	2985 WAUBESA AVE	Madison	53711
SHAWN HEALY & YVETTE HEALY	2986 WAUBESA AVE	Madison	53711
Current Owner	2987 WAUBESA AVE	Madison	53711
Current Owner	2988 WAUBESA AVE	Madison	53711
		Madison	53711
Current Owner	2990 GANNON ST	IVIduison	
Current Owner KAREN ROBINSON	2990 GANNON ST 2992 WAUBESA AVE	Madison	53711
			53711
KAREN ROBINSON	2992 WAUBESA AVE		53711 53711
KAREN ROBINSON STEVEN D RACEK	2992 WAUBESA AVE 2995 GANNON ST	Madison	
KAREN ROBINSON STEVEN D RACEK MICHAEL P MORAN & LORRIE A MORAN	2992 WAUBESA AVE 2995 GANNON ST 2996 WAUBESA AVE	Madison Madison	53711
KAREN ROBINSON STEVEN D RACEK MICHAEL P MORAN & LORRIE A MORAN HECOX REV TR, JON W & PATRICIA A	2992 WAUBESA AVE 2995 GANNON ST 2996 WAUBESA AVE 2997 GANNON ST	Madison Madison Madison	53711 53711

			50744
JUSTIN S MACWILLIAMS	3001 WAUBESA AVE	Madison	53711
PAUL PECKHAM & NANCY PECKHAM DAHLHAUSER/KOPPEN LIVING TR	3002 WAUBESA AVE 3004 WAUBESA AVE	Madison Madison	53711 53711
NEILL A BAILEY & AIMEE J BAILEY	3005 GANNON ST	Madison	53711
COLE M CHRISTENSON	3005 WAUBESA AVE	Madison	53711
SCOTT J ZIMMERMANN & L ILIZABETHE ZELANDAIS	3006 WAUBESA AVE	Madison	53711
LORI M BERQUAM & KAREN G PATTERSON	3007 GANNON ST	Madison	53711
CARLETON T KUENNING & LESLIE A KUENNING	3007 WAUBESA AVE	Madison	53711
BRYAN RYAN & KIRSTEN RYAN	3008 WAUBESA AVE	Madison	53711
Current Owner	3010 WAUBESA AVE	Madison	53711
MARY KNICKMEYER	3011 WAUBESA AVE	Madison	53711
MICHAEL TRAWICKI & LANA M VOLZ	3012 WAUBESA AVE	Madison	53711
DIANA B FRANK	3013 GANNON ST	Madison	53711
JOHNSON REV LIVING TR, JAMES L & APRIL J	3014 WAUBESA AVE	Madison	53711
LAWRENCE A CROCKER	3015 WAUBESA AVE	Madison	53711
ROBERT N GOLDEN & SHANNON C KENNEY	3016 WAUBESA AVE	Madison	53711
MICHAEL W KESSENICH	3017 GANNON ST	Madison	53711
TERI J KEELER	3018 WAUBESA AVE	Madison	53711
DUANE J DRINKWATER & VICKI S SHOWERS	3019 WAUBESA AVE	Madison	53711
DANIEL C PALTZ & RONALD J PALTZ	3020 WAUBESA AVE	N 4 - dia - a	52744
DANIEL C PALTZ	3022 WAUBESA AVE	Madison	53711
RODNEY L SQUIRE & JA'DEL J BRANDT	3023 GANNON ST	Madison	53711 52711
DENNIS E BEHR JEREMY P DREGER	3025 WAUBESA AVE 3026 WAUBESA AVE	Madison Madison	53711 53711
CRAIG L MCNULTY	3028 WAUBESA AVE	Madison	53711
NANCY J UTTERBACK	3028 WADBESA AVE 3029 COUNTY HIGHWAY AB	Mc Farland	53558
RICHARD A GRAY	3029 WAUBESA AVE	Madison	53558
CHARLES B O'HARE & ANN L VEILLEUX	3032 WAUBESA AVE	Madison	53711
LINDA M CAIRNS	3033 WAUBESA AVE	Madison	53711
CHARLES B O'HARE & ANN VEILLEUX	3036 WAUBESA AVE	Madison	53711
PHYLLIS K GRANT	3037 COUNTY HIGHWAY AB	Mc Farland	53558
CISLER LIVING TR	3051 SHAW CT	Madison	53711
Current Owner	3052 SHAW CT	Madison	53711
TRISHA VESPER	3054 SHAW CT		
PATRICIA J MALONEY	3056 SHAW CT		
MARK R SUTTON	3058 WAUCHEETA TRL	Madison	53711
WILLIAM D NOLTNER & DEBRA K NOLTNER	3060 SHAW CT		
THOMAS C HUML & JOHN W ARISS	3062 SHAW CT		
KEVIN G MAGEE & DEBORAH K MAGEE	3094 WAUCHEETA TRL	Madison	53711
COLLEEN M CHRISTENSON & CLAYTON J CHRISTENSON	3101 WAUCHEETA TRL	Madison	53711
TIMOTHY J ODONNELL & EMMA M CZARAPATA	3106 LARSEN RD	Madison	53711
BRANDON T COOLEY & CASSY M COOLEY	3106 WAUCHEETA TRL	<u> </u>	
RYAN J D BEHNKE	3110 VIEW RD	Madison	53711
MICHAEL C WUSSOW & CHRISTINE BRINK-WUSSOW	3110 WAUCHEETA TRL	Madison	53711
CATHY R ROOT	3112 LARSEN RD	Madison	53711
MALIA C KUMMERER ELEANOR M HOGAN	3116 VIEW RD 3118 WAUCHEETA TRL	Madison	53711
	3118 WAUCHEETA TRL 3120 VIEW RD	Madison Madison	53711 53711
JASON LOHR DUFFY REV LIVING TR, JOAN A	3120 VIEW RD 3122 WAUCHEETA TRL	Madison Madison	53711 53711
MARY MCAULIFFE & W MCAULIFFE-SCHROEDER	3122 WAOCHEETA TRL 3124 VIEW RD	Madison	53711
THOMAS D HAAG & TINA M HANSON	3124 VILW KD 3128 WAUCHEETA TRL	Madison	53711
KERR REV LIVING TR. CALVIN F & KERR REV LIVING TR. MARGUERITE A	3128 ZUERCHER CT	Madison	53711
Current Owner	3132 WAUCHEETA TRL	Madison	53711
KURTIS W SEVERSON & TERRI L SEVERSON	3132 ZUERCHER CT	Madison	53711
ROBERT D UPTAGRAW & SYLVIA D SORNSON	3136 LARSEN RD	Madison	53711
Current Owner	3136 WAUCHEETA TRL	Madison	53711
GORSKY TR, GUY Y	3137 ZUERCHER CT	Madison	53711
DWIGHT L KRUSE & VICKI L KRUSE	3140 WAUCHEETA TRL	Madison	53711
MICHAEL J LEMKE	3140 ZUERCHER CT	Madison	53711
LOUIS D GANDER & DONALD K GANDER	3142 LARSEN RD		
Current Owner	3146 WAUCHEETA TRL	Madison	53711
AMY D WACH	3148 ZUERCHER CT	Madison	53711
GINO DAVID BALDAROTTA	3150 LARSEN RD	Madison	53711
CHARLES T WAGNER	3150 WAUCHEETA TRL	Madison	53711
BRANLEY REV TR, DAVID A	3153 ZUERCHER CT	Madison	53711
JUDITH M SKOGEN	3154 WAUCHEETA TRL	Madison	53711
JOHN S KREUTZER	3156 LARSEN RD	Madison	53711
KEVIN T MEHRING & MICHELLE L MEHRING		Madison	102711
LINDA L LALOR	3158 WAUCHEETA TRL 3158 ZUERCHER CT	Madison	53711 53711

Current Owner		Madican	52711
Current Owner DANE COUNTY	3162 WAUCHEETA TRL 3169 COUNTY HIGHWAY MN	Madison	53711
CHAD A RADECKE & ANGELA D RADECKE	3171 GIEHLER DR	Stoughton	53589
FRANKE TR, ROSEMARY D	3171 SUNNYSIDE ST	Stoughton	53589
ANN E CORNEILLE	3172 DUNCAN RD	Stoughton	53589
Current Owner	3173 DUNCAN RD	Stoughton	53589
BENJAMIN D PEYER & ERICA C PEYER	3173 SUNNYSIDE ST	Stoughton	53589
ANTHONY A ALLHANDS	3176 RUTLAND-DUNN TOWN LINE RD	Stoughton	53589
BRIAN H DORIOTT & JULIE ANNE BEYER DORIOTT	3177 SUNNYSIDE ST		
BRETT A SKAAR & TIFFANY SKAAR	3178 DUNCAN RD	Stoughton	53589
CHRISTINE M BARNABO	3179 DUNCAN RD	Stoughton	53589
Current Owner	3179 GIEHLER DR	Stoughton	53589
MARTY J WALDORF & ELIZABETH A WALDORF	3180 GIEHLER DR	Stoughton	53589
AUGUSTA LIVING TR, BONITA S & PLAISTED LIVING TR, PATRICIA A	3181 SUNNYSIDE ST	Stoughton	53589
GRUCA COMMUNITY PROP JT REV TR, NED J & DOLORES S	3183 SUNNYSIDE ST		
C ERIC CHRISTOPHERSEN & JUDITH P CHRISTOPHERSEN	3186 AALSETH LN	Stoughton	53589
DENNIS J BOLEY & EVELYN J BOLEY	3186 DUNCAN RD	Stoughton	53589
WILLIAM E SCHULTZ	3186 RUTLAND-DUNN TOWN LINE RD	Stoughton	53589
STOUGHTON COUNTRY CLUB	3187 AALSETH LN		
MICHELE MARY UPHOFF-YAZICI	3187 DUNCAN RD	Stoughton	53589
DAN E HILLERY & SHARON M HILLERY	3187 GIEHLER DR	Stoughton	53589
GRUCA COMMUNITY PROP JT REV TR, NED J & DOLORES S	3187 SUNNYSIDE ST	Stoughton	53589
KRASS TR, SUSAN L	3188 AALSETH LN		
CHARLES H NOYCE & VIRGINIA A NOYCE	3188 GIEHLER DR	Stoughton	53589
JOHN T SILBERNAGEL & AMY K MILES	3190 AALSETH LN		
THOR J ANDERSON & BETHANY J ANDERSON	3192 DUNCAN RD	Stoughton	53589
CRAIG D ROWLEY & LIBBY R ROWLEY	3193 GIEHLER DR	Stoughton	53589
RICHARD ALAN SIPEK	3194 AALSETH LN		
MATTHEW S DOUGLAS & ERIN M DOUGLAS LAURA C DESPINS	3194 RUTLAND-DUNN TOWN LINE RD 3195 DUNCAN RD	Ctoughton	53589
EDITH GITTLESON	3195 DUNCAN RD 3196 AALSETH LN	Stoughton	53589
TIMOTHY E SMITH & PAMELA J SMITH	3196 GIEHLER DR	Stoughton	53589
STEVEN M CUMMINS & CARRIE J CUMMINS	3198 AALSETH LN	Stoughton	33389
ROBERT W TARRANT JR	3198 DUNCAN RD	Stoughton	53589
KAREN R HANSON & WILLIAM C COOK	3201 GIEHLER DR	Stoughton	53589
DAVID W MANNIS	3202 AALSETH LN	Stoughton	53589
SUZANNE W WAGNER	3202 DUNCAN RD	Stoughton	53589
WILLIAM P FARIS & CATHY A FARIS	3204 DUNCAN RD	Stoughton	53589
VERNON F FLESCH	3207 GIEHLER DR	Stoughton	53589
LYNN HULL	3208 AALSETH LN	Stoughton	53589
AARON L JACOB	3208 COUNTY HIGHWAY MN		
SUSAN L SYLVESTER	3212 AALSETH LN	Stoughton	53589
RANDY O SUGDEN & SHEILA K SUGDEN	3212 GIEHLER DR	Stoughton	53589
DALE L BAKKEN & KAREN L BAKKEN	3215 GIEHLER DR	Stoughton	53589
MARK H MENNES & MENNES MARITAL TR, DAVID H	3216 AALSETH LN		
MARK H MENNES & MENNES MARITAL TR, DAVID H	3218 AALSETH LN		
DEANNE K ECCLES-ROTAR & GEORGE ROTAR	3220 AALSETH LN	Stoughton	53589
CHARLES B MOTLEY & DOTTIE D MOTLEY	3220 GIEHLER DR	Stoughton	53589
JOHN E KAUN	3221 GIEHLER DR	Stoughton	53589
WILLIAM HEHR & JEANNE HEHR	3224 AALSETH LN	Stoughton	53589
Current Owner	3226 AALSETH LN	Stoughton	53589
Current Owner	3226 ELVEHJEM RD	Mc Farland	53558
BRAD MCCREDIE	3226 RUTLAND-DUNN TOWN LINE RD	Stoughton	53589
AHNNA M WEBER	3228 AALSETH LN	Stoughton	53589
DAVID S SCHULTZ & SUSAN I SCHULTZ	3232 AALSETH LN		52552
	3232 ELVEHJEM RD	Mc Farland	53558
MATTHEW E SCHWISTER & BERNADETTE G SCHWISTER	3240 BROOKLYN DR	Stoughter	52500
MICHAEL L GARSKE & COLLEEN M GARSKE	3245 BROOKLYN DR	Stoughton	53589
Current Owner	3246 BROOKLYN DR	Stoughton	53589 53589
GEORGE J FRITTS & SHARON E FRITTS BLAKE J FRITZ & DEBRA L FRITZ	3250 BROOKLYN DR 3254 BROOKLYN DR	Stoughton Stoughton	53589
Current Owner	3256 BROOKLYN DR	Stoughton	53589
CLAUDE J FRICKELTON JR & JANICE R LANGE	3256 BROOKLYN DR 3257 BROOKLYN DR	Stoughton	53589
MARK P HERBST	3257 BROOKLYN DR 3258 BROOKLYN DR	Stoughton	53589
Current Owner	3262 BROOKLYN DR	Stoughton	53589
MARCIE M VAAGE	3263 BROOKLYN DR	Stoughton	53589
RONALD NELSON & DAVID A NELSON	3264 RUTLAND-DUNN TOWN LINE RD	Stoughton	53589
MCNEILLY TR NO 1, DIANE E	3266 BROOKLYN DR	Stoughton	55505
		1	1
JACOB TR, EDWIN & JEANNE	3268 COUNTY HIGHWAY MN		

CHRISTOPHER JT REV TR, PETER M & NANCY J	3270 BROOKLYN DR	Stoughton	53589
Current Owner	3272 BROOKLYN DR	Stoughton Stoughton	53589
CHRISTOPHER M SCHNEIDER & KARIE L SCHNEIDER	3276 BROOKLYN DR	Stoughton	53585
Current Owner	3276 ELVEHJEM RD	Mc Farland	53558
PAUL R TOUSSAINT	3277 BROOKLYN DR	ivic i ununu	33330
PAUL R TOUSSAINT	3280 BROOKLYN DR		
NORTH LIVING TR	3282 BROOKLYN DR		
NASS REV TR, MARGARET A	3284 BROOKLYN DR		
DANE COUNTY	3285 ELVEHJEM RD		
NASS REV TR, MARGARET A	3286 BROOKLYN DR		
NASS REV TR, MARGARET A	3286 BROOKLYN DR		
JERRY D SUMWALT & HELEN M SUMWALT	3287 BROOKLYN DR	Stoughton	53589
NASS REV TR, MARGARET A	3288 BROOKLYN DR		
ROBERT W BLINT	3290 BROOKLYN DR	Stoughton	53589
JOHN H CORRELL	3290 ELVEHJEM RD	Mc Farland	53558
DONALD S LARSON & JULENE M LARSON	3294 BROOKLYN DR	Stoughton	53589
JEFFREY A NEWQUIST & MICHELE L NEWQUIST	3296 BROOKLYN DR	Stoughton	53589
WI DNR	3302 QUAM DR		
STEVEN K STURDEVANT	3303 QUAM DR	Stoughton	53589
BRUCE F HAAG II	3305 BROOKLYN DR	Stoughton	53589
POINTER PROPERTIES LLC	3309 BROOKLYN DR		
AARON L JACOB	3309 COUNTY HIGHWAY MN	Mc Farland	53558
MEIER REV TR	3310 QUAM DR		
CHRISTOPHER W HOWELL & ROBERTA F HOWELL	3312 BROOKLYN DR	Stoughton	53589
JOSEPH BALDAZZI & SARAH BALZ	3312 QUAM DR		
JACK E KNOTT & BARBARA J KNOTT	3314 QUAM DR		
VAAGE PELLMANN FAMILY IRREV TR	3315 BROOKLYN DR	Stoughton	53589
DANIEL L GAULRAPP	3316 ELVEHJEM RD	Mc Farland	53558
JACK E KNOTT & BARBARA J KNOTT	3316 QUAM DR		
ANTHONY F AGATE & TINA M GRAHAM	3318 QUAM DR		
ROBERT F SINDERMANN & YVONNE L SINDERMANN	3320 ELVEHJEM RD	Mc Farland	53558
ANTHONY F AGATE & BRANT A GRAHAM	3320 QUAM DR		_
POPE REV LIVING TR	3322 QUAM DR	Stoughton	53589
JACOB TR, EDWIN & JEANNE	3323 COUNTY HIGHWAY MN		_
TED VALENZA & HELEN M VALENZA	3324 QUAM DR	Stoughton	53589
SCHMIDT TR, DUANE R	3326 QUAM DR		
SCHMIDT TR, DUANE R	3326 QUAM DR UNIT A		
JUSTIN TIMM & NICOLE TIMM	3327 QUAM DR	Stoughton	53589
PAUL OLSON & DONNA OLSON	3328 QUAM DR	<u> </u>	53500
HULL REV TR, BETTY J	3330 QUAM DR	Stoughton	53589
MICHAEL R UTSCHIG	3332 QUAM DR	Ma Fauland	52550
Current Owner	3333 ELVEHJEM RD	Mc Farland	53558
GARY S HEBERLING & CYNTHIA HEBERLING	3334 QUAM DR		
RANDY A MALCOOK	3335 QUAM DR	Ctoughton	52580
FRANK L MCNERNEY & CHRISTINE M MCNERNEY	3336 QUAM DR	Stoughton	53589
	3338 QUAM DR 3340 QUAM DR	Stoughton	E2E00
JAIME L KLEBIG H SUSAN BARR	3340 QUAM DR 3342 QUAM DR	Stoughton	53589
H SUSAN BARR	3342 QUAM DR 3344 QUAM DR		+
GEORGE ROTAR & DEANNE ECCLES-ROTAR	3344 QUAM DR 3345 QUAM DR		+
MICHAEL F FITZSIMMONS & NANCY A FITZSIMMONS	3346 QUAM DR	Stoughton	53589
MARGOT JOAN CONANT	3346 QUAM DR 3348 QUAM DR	Stoughton	12202
JOHN J NELSON LE & DOUGLAS L NELSON	3350 QUAM DR	Stoughton	53589
NORSETTER TR	3352 PETERSON RD	Mc Farland	53558
NORSETTER TR	3352 PETERSON RD	Mc Farland	53558
WHITE TR, MARY LOUISE	3352 QUAM DR		
DOUGLAS G PFUNDHELLER & ARDYS M PFUNDHELLER	3354 QUAM DR	Stoughton	53589
TODD A EBBERT & MELANIE NORSETTER CRASS	3356 PETERSON RD	Mc Farland	53558
ROSANNE FRABONI GILBERTSON	3357 PETERSON RD	Mc Farland	53558
WIDNR	3359 FISH CAMP RD		
JOHN W GRANT SR & MARVIN LLOYD RENVICK	3359 PETERSON RD	Mc Farland	53558
HEIDI M HOWARD	3360 PETERSON RD	Mc Farland	53558
CLIFFORD F CRICHTON & MARY CRICHTON	3361 PETERSON RD	Mc Farland	53558
JOEL V STENMAN & KALLIE A STENMAN	3363 FISH CAMP RD		
	3363 PETERSON RD	Mc Farland	53558
DENNIS H HAUGEN & SANDRA A HAUGEN			
FREDERICK R KAMNETZ & SANDRA A KAMNETZ	3365 PETERSON RD	Mc Farland	53558
		Mc Farland	53558
FREDERICK R KAMNETZ & SANDRA A KAMNETZ	3365 PETERSON RD	Mc Farland Stoughton	53558 53589

Current Owner	3380 PETERSON RD	Mc Farland	53558
LISA S NELSON	3380 RUTLAND-DUNN TOWN LINE RD	IVIC I alland	55558
JOSEPH J MYERS & DENISE R MYERS	3380 RUTLAND-DUNN TOWN LINE RD	Stoughton	53589
Current Owner	3384 RUTLAND-DUNN TOWN LINE RD		
JASON L BAILLIES & ALISON M BAILLIES	3385 QUAM DR	Stoughton	53589
ALBERT A HANSON	3386 PETERSON RD		
PSJ TR	3388 QUAM DR	Stoughton	53589
LAZZARO REV TR, JACK H & STONE-LAZZARO REV TR, GEORGIA Y	3392 QUAM DR		
THOMAS M ANDERSON & BEVERLY J ANDERSON	3393 COUNTY HIGHWAY MN	Mc Farland	53558
JOHN H BERGEMAN & LINDA J BERGEMAN	3394 PETERSON RD	Mc Farland	53558
JONALLE L FERRARO	3396 QUAM DR		
LINDEN LIVING TR	3400 PETERSON RD	Mc Farland	53558
RHODES REV FAMILY TR, JOSEPH O & SUSAN M	3400 QUAM DR		
MICHAEL L BLAKE & LINDA F BLAKE	3401 STONEY CREST RD	Mc Farland	53558
Current Owner	3402 QUAM DR		
ELIZABETH A BREUER	3402 RUTLAND-DUNN TOWN LINE RD	Stoughton	53589
WILLIAM F BLANK JR	3403 STONEY CREST RD	Mc Farland	53558
DOLORES H LARSON	3405 ELVEHJEM RD	Mc Farland	53558
GERALD E FLYNN	3406 QUAM DR	Stoughton	53589
SUSAN K BUSH	3407 STONEY CREST RD		
ROSABELLE G HELMKE	3408 ELVEHJEM RD	Mc Farland	53558
MICHAEL A BALDWIN	3408 QUAM DR		
WARREN D STERKEN & R JEANNE STERKEN	3409 PETERSON RD	Mc Farland	53558
THOMAS M BUSH & SUSAN K BUSH	3409 STONEY CREST RD		52552
SYLVIA POTEMPA & POTEMPA FAMILY TR, RAYMOND J	3411 STONEY CREST RD	Mc Farland	53558
STEVEN J BALDWIN	3412 QUAM DR	+	
SPERLE FAMILY TR	3413 ELVEHJEM RD	_	
DAVID A BALDWIN	3414 QUAM DR	a	
DANIEL L OAKLAND & DEBRA J OAKLAND	3414 RUTLAND-DUNN TOWN LINE RD	Stoughton	53589
DANIEL L OAKLAND & DEBRA J OAKLAND	3414 RUTLAND-DUNN TOWN LINE RD	Stoughton	53589
JOHN BRIGHAM & MARY P WANDTKE	3415 QUAM DR	Stoughton	53589
ROBERT J SHERMAN & RAYLENE O SHERMAN	3415 STONEY CREST RD	Mc Farland	53558
WILLIAMS TR	3417 STONEY CREST RD	Mc Farland	53558
ROSABELLE G HELMKE	3418 ELVEHJEM RD		
GROVES TR, BARBARA	3418 QUAM DR	Ma Farland	52550
PAUL R NESSON JR ROBERT H EHLE & MARY KAY EHLE	3419 STONEY CREST RD 3420 QUAM DR	Mc Farland Stoughton	53558 53589
	-	•	53589
BARBARA L HARRIED LAWRENCE MIDTBO & JULIE MIDTBO	3421 QUAM DR 3421 STONEY CREST RD	Stoughton Mc Farland	53558
DAVID F PENNEKAMP & DIANE M PENNEKAMP	3423 QUAM DR	Stoughton	53589
RICHARD H KRANZE & JULIA M KRANZE	3423 STONEY CREST RD	Stoughton	33383
BUDNAR LIVING TR, SUZANNE J	3424 COUNTY HIGHWAY MN	Mc Farland	53558
CHRISTESON FAMILY TR	3424 QUAM DR	Ivic Farland	55550
JOHN R QUAM	3425 QUAM DR		
JEFF P DILLENBURG & KAREN A DILLENBURG	3425 STONEY CREST RD		
KLOCK TR, JAMES J	3426 QUAM DR		1
JOHN R QUAM	3427 QUAM DR		1
TRAVIS G HASSE & BRITTANY B VOSS	3427 STONEY CREST RD UNIT A	1	1
RANDY J OWENS & BARBARA E OWENS	3429 STONEY CREST RD	Mc Farland	53558
GEORGE PATRINOS & MARY PATRINOS	3430 QUAM DR		
KEVIN N FORSYTHE	3431 STONEY CREST RD	1	
STEVEN E AABERG	3432 HALVERSON RD UNIT A		
STEVEN E AABERG	3432 HALVERSON RD UNIT B		
STEVEN E AABERG	3432 HALVERSON RD UNIT C		
KIRK HOFFMAN & JOHN A KANIA	3432 MALLARD AVE		
MICHAEL D MOSS & JACKI E MOSS	3433 STONEY CREST RD	Mc Farland	53558
Current Owner	3434 MALLARD AVE		
LOIS M BLACKBOURN	3435 ALSMO LN	Mc Farland	53558
STEVEN E AABERG	3436 HALVERSON RD	Stoughton	53589
STEVEN E AABERG	3436 HALVERSON RD	Stoughton	53589
MICHAEL A BURIE & SANDRA M BURIE	3436 MALLARD AVE	Stoughton	53589
	3436 QUAM DR	Stoughton	53589
JAMES A FORTUNE & KARI E GILBERTSON			53558
JAMES A FORTUNE & KARI E GILBERTSON TIMOTHY K WAGNER	3439 ALSMO LN	Mc Farland	
	3439 ALSMO LN 3440 QUAM DR	Stoughton	53589
TIMOTHY K WAGNER			
TIMOTHY K WAGNER DONNA J OLIN	3440 QUAM DR	Stoughton	53589
TIMOTHY K WAGNER DONNA J OLIN TIMOTHY R OLSON	3440 QUAM DR 3442 MALLARD AVE	Stoughton Stoughton	53589 53589
TIMOTHY K WAGNER DONNA J OLIN TIMOTHY R OLSON DEAN J CILUFFO & KIMBERLY I CILUFFO	3440 QUAM DR 3442 MALLARD AVE 3443 ALSMO LN	Stoughton Stoughton Mc Farland	53589 53589 53558

NICK H HULL & ROXANNE M HULL DAVID SKAGGS	3453 HALVERSON RD 3455 ALSMO LN		
ANR PIPELINE COMPANY	3455 COUNTY HIGHWAY MN		
CARL E MIKKELSON SR	3464 RUTLAND-DUNN TOWN LINE RD	Stoughton	53589
DANE COUNTY	3465 ALSMO LN	Stoughton	55585
ERICK SPERLOEN & MALLORY SPERLOEN	3467 HALVERSON RD	Stoughton	53589
Current Owner	3472 ORVOLD PARK DR	Mc Farland	53558
Current Owner	3474 ORVOLD PARK DR	ine ranana	
ROBERT UPHOFF	3477 LAKE FARM RD		
JOSEPH P TRIPALIN & DEBRA L TRIPALIN	3478 ORVOLD PARK DR	Mc Farland	53558
DAVID M KNEIP & ANGELA M KNEIP	3480 ORVOLD PARK DR	Mc Farland	53558
JEFFREY A DAVIS & SHELLY M DAVIS	3482 ORVOLD PARK DR	Mc Farland	53558
STEPHEN J FRANK & CYNTHIA L FRANK	3484 ORVOLD PARK DR		
ARIF M KHAN & SADIA ARIF	3486 COUNTY HIGHWAY MN	Mc Farland	53558
VENNEVOLL INC	3486 COUNTY HIGHWAY MN		
BRUGGER LE, PATRICIA M & KIA L CONRAD	3486 ORVOLD PARK DR	Mc Farland	53558
WILLIAM R KRICK	3488 ORVOLD PARK DR	Mc Farland	53558
ROBBIE J KRITZ	3492 ORVOLD PARK DR	Mc Farland	53558
Current Owner	3493 HALVERSON RD	Stoughton	53589
CLAIR UTTER & JACQUELINE UTTER	3495 COUNTY HIGHWAY MN	Mc Farland	53558
DANE COUNTY	3495 E DYRESON RD		
RALPH L TITUS JR & ELIZABETH A TITUS	3496 ORVOLD PARK DR	Mc Farland	53558
MARY L FRAHM	3498 ORVOLD PARK DR	Mc Farland	53558
SCOTT A JENSEN & RHONDA J JENSEN	3502 COUNTY HIGHWAY MN	Mc Farland	53558
Current Owner	3502 E DYRESON RD	Mc Farland	53558
ELMER M HENDERSON & JEFF CHRISTIANSON	3502 ORVOLD PARK DR	Marshall	53559
LEONARD H BELSTNER & FRANCES E BELSTNER	3504 E DYRESON RD	Mc Farland	53558
RICHARD A HAGEN & NANCY J HAGEN	3505 HALVERSON RD	Stoughton	53589
NELSON IRREV TR, DAVID & NANCY	3506 ORVOLD PARK DR		
THOMAS W BAILEY & LORETTA T BAILEY	3510 COUNTY HIGHWAY MN	Mc Farland	53558
GALE A STONE	3510 RUTLAND-DUNN TOWN LINE RD	Stoughton	53589
JOSEPH T STANEK & CAROL L STANEK	3511 ORVOLD PARK DR	Mc Farland	53558
DAVID F BARTON & MARY C WAGNER	3512 ORVOLD PARK DR	Mc Farland	53558
TRUDY L BRULE	3518 ORVOLD PARK DR	Mc Farland	53558
DENNIS L YAPP & TERRI QUENTMEYER-YAPP	3521 ORVOLD PARK DR	Mc Farland	53558
MARILYN NELSON & HAGEN REV LIVING TR, BILL & MAGGIE	3522 HALVERSON RD	Stoughton	53589
Current Owner	3524 ORVOLD PARK DR		
DAVID W BORGEN & CAROL D BORGEN	3532 ORVOLD PARK DR	Mc Farland	53558
Current Owner	3538 HALVERSON RD	Stoughton	53589
NELSON IRREV TR, DAVID & NANCY	3538 ORVOLD PARK DR	Mc Farland	53558
CHARLES WANGERIN & VICKI LEONHARDT	3539 ORVOLD PARK DR	Mc Farland	53558
ROBERT CHRISTLIEB & MAURA DONNELLY	3542 E DYRESON RD	Mc Farland	53558
ROSSMAN JT REVOC TR, WILSON & PATSY	3542 ORVOLD PARK DR		
DANIEL S TAYLOR & TAMMY L TAYLOR	3545 ORVOLD PARK DR	Mc Farland	53558
BOOSKE GRASSMAN LIVING TR	3553 ORVOLD PARK DR	Mc Farland	53558
Current Owner	3554 LAKE FARM RD	Madison	53711
NEESE LIVING TR, EDWARD A & LENORA A	3568 EDGEWOOD DR	Mc Farland	53558
DEBRA L VIKE & CRAIG A BRUMMER	3571 LAKE VIEW DR	Stoughton	53589
WILLIAM F TESNOW & CHERYL TESNOW	3579 EDGEWOOD DR	Char 1	52500
WILLIAM C MILLER & JILL A MILLER	3581 LAKE VIEW DR	Stoughton	53589
JODY O HOEL & NANCY R BRENDEN	3581 TURA RD	Mc Farland	53558
ALAN L BREED & CAROL A BREED	3582 DYRESON RD	Mc Farland	53558
ARICK R ECKER	3582 TURA RD	Mc Farland	53558
HARVEY R HERMSDORF	3583 TURA RD	Mc Farland	53558
LEONARD SIWEK & DONNA T SIWEK	3586 TURA RD	Char 1	52500
JOHN E WESTBURY & LORI A MOLINSKI-WESTBURY	3587 LAKE VIEW DR	Stoughton	53589
			53553
ROBERT SCHOVILLE & NANCY SCHOVILLE	3590 TURA RD		
ROBERT SCHOVILLE & NANCY SCHOVILLE NEUENSCHWANDER LIVING TR	3593 LAKE VIEW DR	Mo Forder -	
ROBERT SCHOVILLE & NANCY SCHOVILLE NEUENSCHWANDER LIVING TR Current Owner	3593 LAKE VIEW DR 3595 HART CIR	Mc Farland	53558
ROBERT SCHOVILLE & NANCY SCHOVILLE NEUENSCHWANDER LIVING TR Current Owner JOE G FRY & GAIL P FRY	3593 LAKE VIEW DR 3595 HART CIR 3596 TURA RD	Mc Farland	53558 53558
ROBERT SCHOVILLE & NANCY SCHOVILLE NEUENSCHWANDER LIVING TR Current Owner JOE G FRY & GAIL P FRY SABATKE LIVING TR, DONALD W	3593 LAKE VIEW DR 3595 HART CIR 3596 TURA RD 3599 HART CIR	Mc Farland Mc Farland	53558 53558 53558 53558
ROBERT SCHOVILLE & NANCY SCHOVILLE NEUENSCHWANDER LIVING TR Current Owner JOE G FRY & GAIL P FRY SABATKE LIVING TR, DONALD W CHRISTOPHER M WAGNER & JENNIFER M WAGNER	3593 LAKE VIEW DR 3595 HART CIR 3596 TURA RD 3599 HART CIR 3601 HART CIR	Mc Farland Mc Farland Mc Farland	53558 53558 53558 53558 53558
ROBERT SCHOVILLE & NANCY SCHOVILLE NEUENSCHWANDER LIVING TR Current Owner JOE G FRY & GAIL P FRY SABATKE LIVING TR, DONALD W CHRISTOPHER M WAGNER & JENNIFER M WAGNER MARY F GRELL	3593 LAKE VIEW DR 3595 HART CIR 3596 TURA RD 3599 HART CIR 3601 HART CIR 3603 HART CIR	Mc Farland Mc Farland Mc Farland Mc Farland	53558 53558 53558 53558 53558 53558
ROBERT SCHOVILLE & NANCY SCHOVILLE NEUENSCHWANDER LIVING TR Current Owner JOE G FRY & GAIL P FRY SABATKE LIVING TR, DONALD W CHRISTOPHER M WAGNER & JENNIFER M WAGNER MARY F GRELL SELBO REV TR, PAUL G & SUE A	3593 LAKE VIEW DR 3595 HART CIR 3596 TURA RD 3599 HART CIR 3601 HART CIR 3603 HART CIR 3604 TURA RD	Mc Farland Mc Farland Mc Farland Mc Farland Mc Farland	53558 53558 53558 53558 53558 53558 53558 53558
ROBERT SCHOVILLE & NANCY SCHOVILLE NEUENSCHWANDER LIVING TR Current Owner JOE G FRY & GAIL P FRY SABATKE LIVING TR, DONALD W CHRISTOPHER M WAGNER & JENNIFER M WAGNER MARY F GRELL SELBO REV TR, PAUL G & SUE A Current Owner	3593 LAKE VIEW DR 3595 HART CIR 3596 TURA RD 3599 HART CIR 3601 HART CIR 3603 HART CIR 3604 TURA RD 3605 LAKE VIEW DR	Mc Farland Mc Farland Mc Farland Mc Farland Mc Farland Stoughton	53558 53558 53558 53558 53558 53558 53558 53558 53558 53558 53558
ROBERT SCHOVILLE & NANCY SCHOVILLE NEUENSCHWANDER LIVING TR Current Owner JOE G FRY & GAIL P FRY SABATKE LIVING TR, DONALD W CHRISTOPHER M WAGNER & JENNIFER M WAGNER MARY F GRELL SELBO REV TR, PAUL G & SUE A Current Owner JORDAN T GEIGER & STACY S GEIGER	3593 LAKE VIEW DR 3595 HART CIR 3596 TURA RD 3599 HART CIR 3601 HART CIR 3603 HART CIR 3604 TURA RD 3605 LAKE VIEW DR 3609 TURA RD	Mc Farland Mc Farland Mc Farland Mc Farland Mc Farland	53558 53558 53558 53558 53558 53558 53558 53558
ROBERT SCHOVILLE & NANCY SCHOVILLE NEUENSCHWANDER LIVING TR Current Owner JOE G FRY & GAIL P FRY SABATKE LIVING TR, DONALD W CHRISTOPHER M WAGNER & JENNIFER M WAGNER MARY F GRELL SELBO REV TR, PAUL G & SUE A Current Owner JORDAN T GEIGER & STACY S GEIGER URIAH R DAVIS	3593 LAKE VIEW DR 3595 HART CIR 3596 TURA RD 3599 HART CIR 3601 HART CIR 3603 HART CIR 3604 TURA RD 3605 LAKE VIEW DR 3609 TURA RD 3609 TURA RD 3610 RUTLAND-DUNN TOWN LINE RD	Mc Farland Mc Farland Mc Farland Mc Farland Mc Farland Stoughton Mc Farland	53558 53558 53558 53558 53558 53558 53558 53558 53558 53558
ROBERT SCHOVILLE & NANCY SCHOVILLE NEUENSCHWANDER LIVING TR Current Owner JOE G FRY & GAIL P FRY SABATKE LIVING TR, DONALD W CHRISTOPHER M WAGNER & JENNIFER M WAGNER MARY F GRELL SELBO REV TR, PAUL G & SUE A Current Owner JORDAN T GEIGER & STACY S GEIGER	3593 LAKE VIEW DR 3595 HART CIR 3596 TURA RD 3599 HART CIR 3601 HART CIR 3603 HART CIR 3604 TURA RD 3605 LAKE VIEW DR 3609 TURA RD	Mc Farland Mc Farland Mc Farland Mc Farland Mc Farland Stoughton	53558 53558 53558 53558 53558 53558 53558 53558 53558 53558 53558

		Ctoughton	52580
PAMELA SUE DANIELSON MARK D GRABER	3622 SCHNEIDER DR	Stoughton	53589 53589
DUNN. TOWN OF	3623 LAKE VIEW DR 3624 LAKE VIEW DR	Stoughton	53589
VALENZA LE, ANTHONY & MARDELLE	3625 ELVEHJEM RD		
WILLIAM J BOCKENHAUER & KERI N BOCKENHAUER	3628 HALVERSON RD	Stoughton	53589
JOHN LO'CONNOR & JERRI LO'CONNOR	3629 DYRESON RD	Mc Farland	53558
DAVID AND JAYNE WICK 3629 LLC	3629 LAKE FARM RD	Madison	53711
RANDOLPH O NEUMEYER & DIANE M NEUMEYER	3629 LAKE VIEW DR	Stoughton	53589
RONNIE N MCKITTRICK & BARBE J MCKITTRICK	3633 AUDREY LN	Stoughton	53589
MARK E KAMPMEIER & VICKI KAMPMEIER	3633 SKYTOP RD	Mc Farland	53558
TIMOTHY J CAYA & NICHOLE L CAYA	3636 RUTLAND-DUNN TOWN LINE RD	Stoughton	53589
CRAIG A FRANK & BRENDA L BARMAN-FRANK	3636 SKYTOP RD	Mc Farland	53558
TRAVIS J MEYERS & HOLLY A MEYERS	3637 SKYTOP RD		
DAVID J HACKETT & LORI L HACKETT	3638 SCHNEIDER DR	Stoughton	53589
WILLIAM W GRACE & PATRICIA L GRACE	3641 LAKE VIEW DR	Stoughton	53589
MOLL REV TR	3643 DYRESON RD	Mc Farland	53558
MOLL REV TR	3643 E DYRESON RD	Mc Farland	53558
CHARLOTTE M FITZGERALD	3644 RIVERCREST RD	Mc Farland	53558
DENNIS NOTSTAD & KATHLENE A NOTSTAD	3644 SCHNEIDER DR	Stoughton	53589
Current Owner	3645 AUDREY LN	Stoughton	53589
MICHAEL G MIETZ & RUTH E MIETZ	3647 LAKE VIEW DR	Stoughton	53589
	3650 LAKE VIEW DR	Stoughton	53589
JACOB KLEVEN & TONYA M KLEVEN BRIAN D MONTREY & MICHELLE C MONTREY	3650 SCHNEIDER DR 3651 AUDREY LN	Stoughton	53589 53589
Current Owner	3653 LAKE VIEW DR	Stoughton Stoughton	53589
PHILIP G SPOTTS & KAREN M JELINEK	3655 RIVERCREST RD	Mc Farland	53558
GROVES COUNTRY ESTATE LLC	3655 SCHNEIDER DR	IVIC Fallallu	55556
STANLEY N BREIBY & DONNA BREIBY	3658 RIVERCREST RD	Mc Farland	53558
KENNETH A KVAMMEN & RUBY A KVAMMEN	3666 SCHNEIDER DR	Stoughton	53589
RICHARD H MUELLER & NANCY L MUELLER	3668 RIVERCREST RD	Mc Farland	53558
SCOTT A EDWARDS & MARINA L EDWARDS	3669 RIVERCREST RD	Mc Farland	53558
DONALD HALVERSON	3671 HALVERSON RD	ine ranana	55550
JOHN M ELVEKROG & NANCY C ELVEKROG	3674 SCHNEIDER DR	Stoughton	53589
CAMPBELL TR, CONRAD D	3678 RIVERCREST RD	Mc Farland	53558
KURT W SPACKMAN & WENDY D MERRELL	3680 SCHNEIDER DR	Stoughton	53589
RICHARD L WETHAL & DAWN M WETHAL	3688 SCHNEIDER DR	Stoughton	53589
EDWARD J KRAMPER & DEBORAH A KRAMPER	3694 E DYRESON RD	Mc Farland	53558
MICHAEL J MCLAIN & LYNN M MCLAIN	3717 RIVERCREST RD		
TERRY L PARISI	3718 HALVERSON RD	Stoughton	53589
REGENT OF UNIV OF WIS 310 PETERSON BLDG	3725 SCHNEIDER DR		
PAUL J PARISI & JACQUELINE J PARISI	3728 HALVERSON RD	Stoughton	53589
UNIV OF WIS	3735 COUNTY HIGHWAY B		
MICHAEL E JULSETH	3766 HALVERSON RD	Stoughton	53589
Current Owner	3769 HALVERSON RD	Stoughton	53589
BOARD OF REGENTS UNIVERSITY OF WISCONSIN SYSTEM	3777 SCHNEIDER DR	Stoughton	53589
RICHARD E WAGNER	3783 HALVERSON RD	Stoughton	53589
PAUL W ACKER & JOLENE R ACKER	3786 HALVERSON RD	Stoughton	53589
WILLIAM B ATKINSON	3788 HALVERSON RD	Stoughton	53589
Current Owner	3789 HALVERSON RD	Stoughton	53589
PAUL R RODGERS & AUDREY C RODGERS	3813 HALVERSON RD	Stoughton	53589
KARI KOJO & PAUL KOJO	3821 SCHNEIDER DR	Stoughton	53589
Current Owner	3824 DOROTHY DR	Mc Earland	52559
JAMES A FOELKER & DIANE M FOELKER JOANNE M WHITE	3835 COUNTY HIGHWAY B 3841 COUNTY HIGHWAY B	Mc Farland Mc Farland	53558 53558
JAMES R SEVERSON & MARY C SCHUTTE	3841 COUNTY HIGHWAY B 3850 SCHNEIDER DR	Stoughton	53558
SCOTT TAYLOR & KRISTEN KORDET	3850 SCHNEIDER DR 3856 SCHNEIDER DR	Stoughton	53589
THOMAS L NELSON & JOAN M NELSON	3868 SCHNEIDER DR	Stoughton	53589
DEANE E PAULSON	3869 COUNTY HIGHWAY B	Mc Farland	53558
THOMAS LEASE & ANITA LEASE	3880 SCHNEIDER DR	Stoughton	53589
Current Owner	3882 COUNTY HIGHWAY B	Mc Farland	53558
DAVID F ROWLEY	3886 SCHNEIDER DR	Stoughton	53589
PATRICIA A CALLAWAY	3902 RUTLAND-DUNN TOWN LINE RD		
Current Owner	3911 N WILNOR DR	Oregon	53575
Current Owner	3917 N WILNOR DR	Oregon	53575
KYLE J MURPHY & JENNIFER A MURPHY	3919 COUNTY HIGHWAY B	Mc Farland	53558
DAVID K OUTHOUSE	3923 SCHNEIDER DR	Stoughton	53589
JACOB ALAN JOYAL	3924 N WILNOR DR	Oregon	53575
WILLIAM L HIBBARD & ALICE JANE HIBBARD	3928 SCHNEIDER DR	Stoughton	53589

		0.0000	F 2 F 7 F
COLE J ZELENKA & APRIL V ZELENKA BRETT J WEBER & ERICA J WEBER	3940 N WILNOR DR 3952 N WILNOR DR	Oregon Oregon	53575 53575
Current Owner	3953 N WILNOR DR	Oregon	53575
EAMON J RIDGEWAY & SUZANNE E RIDGEWAY	3957 RUTH CT	Mc Farland	53558
ROBERT N JOHNSON & CATHERINE A JOHNSON	3958 N WILNOR DR	Oregon	53575
KEVIN R ENTWISTLE & WENDY K ENTWISTLE	3959 N WILNOR DR	Oregon	53575
KLAR REV TR, EUGENE & MARIE	3959 SCHNEIDER DR	Stoughton	53589
PAUL L HANSEN & NANCY A HANSEN	3960 RUTH CT	Mc Farland	53558
Current Owner	3961 RUTH CT	Mc Farland	53558
RICHARD P NARF & PATRICIA L NARF	3962 N WILNOR DR	Oregon	53575
KENNETH J KELLER & SANDRA L KELLER	3963 N WILNOR DR	Oregon	53575
TIMOTHY L FUNK & MARY H FUNK	3964 RUTH CT	Mc Farland	53558
SAWATZKY REV LIVING MARITAL TR, RONALD L & RITA K	3965 RUTH CT	Mc Farland	53558
Current Owner	3967 N WILNOR DR	Oregon	53575
KARL N STELZER	3968 RUTH CT	Mc Farland	53558
MATTHEW J ESSER & HEATHER M ESSER	3969 N WILNOR DR	Oregon	53575
JOHN HARMELINK & SUZANNE HARMELINK	3972 RUTH CT	Mc Farland	53558
RICHARD BLANCHARD	3977 WILNOR DR	Oregon	53575
RANDOLPH DENNIS MCCORD & LISA MARIE CARILLI-MCCORD	3978 WILNOR DR	Oregon	53575
JONATHAN MATTHEW PHILLIPS	3979 MAHONEY RD	Mc Farland	53558
FRANCIS A KOPF & BILLIE J KOPF	3982 WILNOR DR	Oregon	53575
Current Owner	3985 MAHONEY RD	Mc Farland	53558
JOHN A SEVERSON & SUZANNE B SEVERSON AARON SEAMONSON	3991 WILNOR DR	Oregon	53575 53575
JASON D REYNOLDS & ROBYN E REYNOLDS	3992 WILNOR DR 3999 WILNOR DR	Oregon	53575
MICHAEL A BENISH & DEBRA A BENISH	4000 BURNING TREE RD	Oregon Oregon	53575
JUSTIN JEFFERY	4000 BORNING TREE RD 4000 WILNOR DR	Oregon	53575
CHRISTOPHER W BARTON & SACIA BARTON	4003 BURNING TREE RD	Oregon	53575
STEPHAN W NICHOLSON & KARALYN M NICHOLSON	4008 WILNOR DR	Oregon	53575
RICHARD L OUTHOUSE & JENNIFER L OUTHOUSE	4010 SCHNEIDER DR	Stoughton	53589
Current Owner	4017 BURNING TREE RD	Oregon	53575
Current Owner	4019 LALLY RD	Oregon	53575
GENE R ALLEN & RITA ALLEN	4020 E TOWER RD	Mc Farland	53558
Current Owner	4021 LALLY RD	Oregon	53575
WAYNE J EWERS & LATOLA M EWERS	4023 TOWER RD	Mc Farland	53558
JARED A HOOK & ANDREA L HOOK	4027 BURNING TREE RD	Oregon	53575
BRIAN CAMPBELL & JOANN LANGWORTHY-CAMPBELL	4027 E TOWER RD	Mc Farland	53558
RONALD W HAESSIG & AUDREY M HAESSIG	4028 BURNING TREE RD	Oregon	53575
DUNN, TOWN OF	4030 COUNTY HIGHWAY B		
GEORGE R BLACK & MARY BLACK	4031 LALLY RD	Oregon	53575
RUSSELL W BOETTCHER & ELDA E BOETTCHER	4034 LALLY RD	Oregon	53575
AMANDA E JORDEE & TROY SAMPSON	4036 LALLY RD	Oregon	53575
SHEILA A HELLWIG & ROBERT HELLWIG	4039 LALLY RD	Oregon	53575
IHEARTMEDIA TOWER CO I LLC	4039 TOWER RD		
OLLHOFF FAMILY LIVING TR	4040 TOWER RD		
PATRICIA A DENNIS	4045 LALLY RD	Oregon	53575
DARIN J OLER & EMILY E DONELAN	4046 LALLY RD		
DAVID B DEWEY	4046 VIC ANDERSON RD	Oregon	53575
	4050 SCHNEIDER DR	0	52575
JAMES L OLER & JANIS M OLER	4056 LALLY RD	Oregon	53575
NORBY SURVIVORS TR, LORRAINE H	4056 MAHONEY RD	Oregen	F 2 F 7 F
	4057 LALLY RD	Oregon	53575
JAMES J HOUSEL JR & JUDY L HOUSEL RET PROPERTIES LLC	4060 LALLY RD 4062 SCHNEIDER DR	Oregon	53575
Current Owner	4062 SCHNEIDER DR 4078 MAHONEY RD	Mc Farland	53558
ROBERT FORLER	4078 MAHONEY RD 4111 CATALPA LN	Mc Farland	53558
DUNN, TOWN OF	4111 CATALPA LN 4112 CATALPA LN		2220
EDWARD J ABEL & LAURIE L GEIGER-ABEL	4125 LOOKOUT TRL	Mc Farland	53558
ARLYN R HALVORSON & PEGGY L HALVORSON	4128 MAHONEY RD		55555
Current Owner	4129 LOOKOUT TRL	Mc Farland	53558
DALE R PECHAN & MONICA M PECHAN	4129 LOOKOOT IKE 4130 CATALPA LN	Mc Farland	53558
ALEXANDER T MUESKE & KAILEY N BENDER	4130 LOOKOUT TRL	Mc Farland	53558
DANNY J PECHAN	4131 CATALPA LN	Mc Farland	53558
RICKY L ROBERTS & LORA E ROBERTS	4135 LOOKOUT TRL	Mc Farland	53558
		-	
ROERING-BAILEY LIVING TR, MICHAEL J & BARBARA R	4136 CATALPA LN	Mc Farland	53558
		Mc Farland	53558
ROERING-BAILEY LIVING TR, MICHAEL J & BARBARA R	4136 CATALPA LN	Mc Farland Oregon	53558
ROERING-BAILEY LIVING TR, MICHAEL J & BARBARA R WI DNR	4136 CATALPA LN 4136 RUTLAND-DUNN TOWN LINE RD		

KA YANG	4142 CATALPA LN	Mc Farland	53558
PAUL J NEUMAN	4142 CATALPA LN 4142 LOOKOUT TRL	Mc Farland	53558
JON O BALDOCK & DENELDA M BALDOCK	4146 SCHNEIDER DR	Oregon	53575
MATTHEW APPLEBY & PAMELA APPLEBY	4150 LOOKOUT TRL	Mc Farland	53558
FARIS TR	4153 LOOKOUT TRL	Mc Farland	53558
DAVID M GUILFOOSE & SOPHI ATKINS	4153 SCHNEIDER DR	Oregon	53575
ULMA REV TR	4154 LOOKOUT TRL	Mc Farland	53558
DUNN, TOWN OF	4156 COUNTY HIGHWAY B	Mc Farland	53558
ROBERT S ERICKSON & SUSAN I FELLER ERICKSON	4162 LOOKOUT TRL	Mc Farland	53558
ROD L HOLDEN & BARBARA HOLDEN	4165 BRIAN ST	Mc Farland	53558
THOMAS E VICK	4165 LOOKOUT TRL	Mc Farland	53558
ERIC D GARLAND & TRUDY L GARLAND	4166 BRIAN ST	Mc Farland	53558
ANDY C LANDREMAN & AMY L LANDREMAN	4168 LOOKOUT TRL	Mc Farland	53558
KKLBC TRUST DATED AUGUST 12 2014	4169 BRIAN ST	Mc Farland	53558
JOHN G JOHNSON & LEANNE S JOHNSON	4170 BRIAN ST	Mc Farland	53558
JOHN C ABBUEHL & HOLLY K ABBUEHL JAMES H DELAO & SANDRA L DELAO	4171 HIGH ST 4171 MAHONEY RD	Mc Farland	53558
MATTHEW B PETERSON & HOLLY W PETERSON	4171 MAHONEY RD 4172 HIGH ST	Mc Farland	53558
DALE D SCHULDIES JR & MARIAH K SCHULDIES	4172 LOOKOUT TRL	Mc Farland	53558
BRET HANSON & BECKY HANSON	4172 LOOKOOT INL 4173 BRIAN ST	Mc Farland	53558
LAVAR J CHARLESTON & SHERRI A CHARLESTON	4173 HIGH ST	Mc Farland	53558
RONALD W BRITTEN & KAREN M BRITTEN	4173 LOOKOUT TRL	Mc Farland	53558
MARK A GARWICK & KATHLEEN W GARWICK	4174 BRIAN ST	Mc Farland	53558
FRED D DECKER & MARIE-CLAIRE DECKER	4174 OAK ST	Mc Farland	53558
HART LIVING TR	4175 MAHONEY RD	Mc Farland	53558
JAMES D BALLENTINE & LAURIE S BALLENTINE	4175 OAK ST	Mc Farland	53558
TRAVIS E GOODLUND & JENNIFER R SUSMILCH	4176 LOOKOUT TRL	Mc Farland	53558
FLOYD H GUSTROWSKY & IONE P GUSTROWSKY	4177 COUNTY HIGHWAY B		
DAVID E GILLETTE	4177 HIGH ST	Mc Farland	53558
SOPHIA K SCHIELDT	4177 LOOKOUT TRL	Mc Farland	53558
DECKER LIVING TR, FRED L	4178 OAK ST	Mc Farland	53558
BABCOCK REV TR	4179 MAHONEY CT	Mc Farland	53558
CAROL BEGHIN	4179 OAK ST		53550
ERIC L GRIMM	4180 HIGH ST	Mc Farland	53558
GERALD LANE & CAROLE LANE	4180 MAHONEY CT	Mc Farland	53558
JAMES T SCHULENBURG & JANET S SCHULENBURG RYAN JULSON & AMY JULSON	4181 BRIAN ST 4181 HIGH ST	Mc Farland Mc Farland	53558 53558
LINDA L VOEGELI	4181 MAHONEY CT	Mc Farland	53558
JOHN A GRAMANN & KAREN M GRAMANN	4181 MATONET CT 4183 LOOKOUT TRL	Mc Farland	53558
CRAIG A WALLACE & STACI M WALLACE	4183 MAHONEY RD	Mc Farland	53558
KRIEHN TR, JANIS L	4183 OAK ST	Mc Farland	53558
SANDRA L KROGAN	4184 HIGH ST	Mc Farland	53558
MICHAEL A TRASKA & MARCIA L TRASKA	4184 OAK ST	Mc Farland	53558
JOHN P CRONIN	4185 HIGH ST	Mc Farland	53558
MICHAEL E DODD JR & DOROTHY J MALLORY	4187 HIGH ST	Mc Farland	53558
MATTHEW J MISCHNICK & SARA E MISCHNICK	4187 LOOKOUT TRL	Mc Farland	53558
GLENN J HALL & JORDANA M HALL	4187 OAK ST	Mc Farland	53558
DON A STRAIT & TRICIA M CLARY	4188 OAK ST	Mc Farland	53558
JACOB GRINWIS CRAFT & LINDA NICOLE FANIS	4189 BRIAN ST	Mc Farland	53558
DENISE L CADY	4190 MORRIS PARK RD	Mc Farland	53558
JOSEPH KOLK & ERINN KOLK	4191 BRIAN ST	Mc Farland	53558
KGW TR	4191 HIGH ST	Mc Farland	53558
Current Owner LYNN D KNUTSON	4192 MORRIS PARK RD 4192 OAK ST	Mc Farland	53558
DAVID HERRERA	4192 OAK ST 4193 LOOKOUT TRL	Mc Farland Mc Farland	53558 53558
DAVID HERRERA ROBERT L HALVERSON & VICKI M HALVERSON	4193 LOOKOUT TRL 4193 MORRIS PARK RD		33320
EDWARD L WIMMER	4193 MORRIS PARK RD 4194 MORRIS PARK RD	Mc Farland	53558
FRANK G FEIT & M CHRISTINE FLEMING	4195 BRIAN ST	Mc Farland	53558
SHANA R LEWIS & ROBERT D MAGASANO	4195 HIGH ST	Mc Farland	53558
JOHN A SEVERSON & SUZANNE B SEVERSON	4195 SCHNEIDER DR		
JOHN R KITTO	4198 MORRIS PARK RD	Mc Farland	53558
JOHN B BALLENTINE & SHARMIN K BALLENTINE	4199 BRIAN ST	Mc Farland	53558
HONOR K WILLIAMS	4199 LOOKOUT TRL	Mc Farland	53558
HORN TR, G MICHAEL & HORN TR, LYNNE D	4200 MORRIS PARK RD	Mc Farland	53558
JASON S DANIELS & LISA D DANIELS	4200 SCHNEIDER DR	Oregon	53575
JFSMM TR	4201 OAK ST	Mc Farland	53558
JEFFREY K BEASTER & DOLORES A LEASE	4202 MORRIS PARK RD	Mc Farland	53558
TODD F BOLSTAD & DAWN K BOLSTAD	4203 BRIAN ST	Mc Farland	53558
JOHN M YOGERST	4204 MORRIS PARK RD	Mc Farland	53558

		A a Faulau al	52550
RANDY J WIERSMA & DELORES L BARBER MARK G JUNG & BARBARA L JUNG	4205 LOOKOUT TRL 4206 MORRIS PARK RD	Mc Farland Mc Farland	53558 53558
NICK A WOLFGANG	4206 OAK ST	Mc Farland	53558
DOUGLAS B GALLOWAY & KIMBERLY M GALLOWAY	4208 MORRIS PARK RD	Mc Farland	53558
BRANDON T FRANK	4209 MORRIS PARK RD	Mc Farland	53558
LEO P KALSCHEUR & DINAH L KALSCHEUR	4210 MORRIS PARK RD	Mc Farland	53558
MARY JUNE ZITKA	4211 LOOKOUT TRL	Mc Farland	53558
Current Owner	4212 MORRIS PARK RD		
TODD A OBERG	4214 MORRIS PARK RD	Mc Farland	53558
DAVID SCHEJBAL & JUDITH A RICHARDSON	4216 MORRIS PARK RD	Mc Farland	53558
LAVERNE LOUISE ARNISH	4216 SCHNEIDER DR	Oregon	53575
RICHARD HALL & JESSICA HALL	4217 LOOKOUT TRL	Mc Farland	53558
ROBERT K NEWTON & LAVONNE L NEWTON	4219 BRIAN ST	Mc Farland	53558
KEVIN J REILLY & WENDY C REILLY	4220 MORRIS PARK RD	Mc Farland	53558
GUSTROWSKY REV LIVING TR, FLOYD H & IONE	4221 COUNTY HIGHWAY B		
GUSTROWSKY REV LIVING TR, FLOYD H & IONE	4221 COUNTY HIGHWAY B		53550
ROBERT TREMLETT & LORI TREMLETT	4222 MORRIS PARK RD	Mc Farland	53558
	4224 LOOKOUT TRL	Mc Farland	53558
BEVERLY J SEMMANN ADAM HALL	4224 MORRIS PARK RD 4226 LOOKOUT TRL	Mc Farland	53558
ROBERT J MAREK	4226 LOOKOOT TKL 4226 MORRIS PARK RD	Mc Farland	53558
J L RICHARDS PROPERTIES AND INVESTMENTS LLC	4228 LOOKOUT TRL		33330
Current Owner	4228 LOOKOOT TKL 4228 MORRIS PARK RD	Mc Farland	53558
J L RICHARDS PROPERTIES AND INVESTMENTS LLC	4228 MORRIS FARR RD 4230 LOOKOUT TRL		33330
GARY A BAISA & JULIE A BAISA	4231 LOOKOUT TRL	Mc Farland	53558
NICE PLACE LLC	4232 LOOKOUT TRL		
TIMOTHY P CHAMPION & GEORGINA DENNIK-CHAMPION	4233 LOOKOUT TRL	Mc Farland	53558
JOHN L NOLL & RHONDA M NOLL	4235 PELLA LN	Mc Farland	53558
CHAD D CROSBY & ASHLEY L COYOUR CROSBY	4236 PELLA LN	Mc Farland	53558
MARK E SKOFRONICK & KJERSTEN D SKOFRONICK	4237 LOOKOUT TRL	Mc Farland	53558
Current Owner	4237 MAHONEY RD	Mc Farland	53558
DAN L KRAUSE & CONNIE E KRAUSE	4238 LOOKOUT TRL		
MARK R SCOTT & VICTORIA A SCOTT	4238 SENNETH ST	Mc Farland	53558
ROSS LE, VICTORIA L & ANTHONY J ROSS	4239 SENNETH ST	Mc Farland	53558
DAN L KRAUSE & CONNIE E KRAUSE	4240 LOOKOUT TRL	Mc Farland	53558
MARK A GILMAN	4240 MAHONEY RD		53550
MARK D OLSON & KELLY D HUTTON	4241 PELLA LN	Mc Farland	53558
JEFFREY P BIRRENKOTT & LESLIE WASHBURN-BIRRENKOTT DUSTIN K BATTEN & SUSAN K BICKLER	4242 PELLA LN 4242 SENNETH ST	Mc Farland Mc Farland	53558 53558
ZACHARY M TALAREK	4243 LOOKOUT TRL	Mc Farland	53558
JOSEPH DOTTL	4243 MAHONEY RD	IVIC I di latiu	55556
LLOYD A SCHNEIDER/DAPHNE H SCHNEIDER MOUNDS AND HABITAT UNIT	4243 SCHNEIDER DR		
RODNEY JOHNSON & SHERYL A ROWE	4245 MAHONEY RD	Mc Farland	53558
MCISAAC REV TR, DONALD N & LINDA L	4246 SCHNEIDER DR	Oregon	53575
RYAN MICHAEL OHEARN & HEATHER MARIE OHEARN	4247 PELLA LN	Mc Farland	53558
JAMES D WINK & KIMBERLY K WINK	4248 PELLA LN	Mc Farland	53558
Current Owner	4249 SENNETH ST	Mc Farland	53558
GARY A LANDERUD	4251 MAHONEY RD	Mc Farland	53558
CONRAD W LANDSNESS & KAROLYN J LANDSNESS	4254 LOOKOUT TRL	Mc Farland	53558
B FARM LAND TRUST	4256 COUNTY HIGHWAY B		
DAINA BERZINS	4257 LOOKOUT TRL	Mc Farland	53558
MICHAEL KRZYKOWSKI & SHARI KRZYKOWSKI	4257 PELLA LN	Mc Farland	53558
JAMES F LINDEMANN & BARBARA A LINDEMANN	4259 MAHONEY RD	Mc Farland	53558
MARY KAY MALONE	4260 LOOKOUT TRL	Mc Farland	53558
KENNETH D SPINK & BARBARA A SPINK STEVEN C MOUNTFORD	4260 PELLA LN 4263 LOOKOUT TRL	Mc Farland Mc Farland	53558 53558
DAVID R LENTZ & CYNTHIA K LENTZ	4263 EOOROOT TRL 4263 PELLA LN	Mc Farland	53558
PETER J LANDERUD & MARKI L V FOX	4265 FEELA EN 4266 LOOKOUT TRL	Mc Farland	53558
CHRISTINE C HALLETT	4266 PELLA LN	Mc Farland	53558
DARREN R ARTTUS & REBECCA L ARTTUS	4270 LOOKOUT TRL	Mc Farland	53558
Current Owner	4272 PELLA LN	Mc Farland	53558
DUNN, TOWN OF	4274 LOOKOUT TRL		
RALPH RAMOS & ROSE M RAMOS	4275 SCHNEIDER DR	Oregon	53575
ANDREW M DAVEY	4276 JORDAN DR	Mc Farland	53558
Current Owner	4278 PELLA LN	Mc Farland	53558
Current Owner	4280 JORDAN DR	Mc Farland	53558
DOUGLAS D SWANK	4282 JORDAN DR	Mc Farland	53558
THEODORE O GUNDERSON & PEGGY M GUNDERSON	4284 JORDAN DR	Mc Farland	53558
KEVIN J MANDLI & JULIE A MANDLI	4286 JORDAN DR	Mc Farland	53558

JAMES E MANSON & BETTY E MANSON	4287 SCHNEIDER DR	Oregon	53575
JOHN RICHARD ZAVORAL & TINA MARIE ZAVORAL	4288 JORDAN DR	Mc Farland	53558
JAMES P CROWLEY & CAROLYN A CROWLEY	4292 JORDAN DR	Mc Farland	53558
NATHANIEL Q ALTFEATHER & CAROLINE L ALTFEATHER	4293 MAHONEY RD	Mc Farland	53558
CHAD T MUELLER & REBECCA MUELLER	4293 SCHNEIDER DR	Oregon	53575
ROBERT G EVANS & ELLEN EVANS	4294 JORDAN DR	Mc Farland	53558
Current Owner	4294 MAHONEY RD	Mc Farland	53558
Current Owner	4296 JORDAN DR	Mc Farland	53558
LOIS A LAWRENCE	4298 JORDAN DR	Mc Farland	53558
Current Owner	4300 JORDAN DR		
SCOTT W ROEMING & GEORGIA ROEMING	4302 JORDAN DR		
GERALD SWENSON	4304 JORDAN DR		
BRYON P JOHNSON & RHONDA M KOOK	4306 JORDAN DR	Mc Farland	53558
ALBERT MICHAEL LIES III & LIES LIVING TR, KATHLEEN A	4308 JORDAN DR		
SCOTT W ROEMING & GEORGIA J ROEMING	4312 JORDAN DR		
VIDLAK LIVING TR	4318 JORDAN DR	Mc Farland	53558
GERARD F LIES & PATRICIA M LIES	4322 JORDAN DR	Mc Farland	53558
KOMINIAK LIVING TR, ROBERT J & VIRGINIA A	4324 JORDAN DR	Mc Farland	53558
DEBBIE KLEIN & ROSS FAMILY TR	4326 JORDAN DR		
EVELYN E CULLES	4326 MCCONNELL CT	Madison	53711
JOSEPH J PAVELSKI & SARAH J PAVELSKI	4328 JORDAN DR	D.4 - 11	52744
MARK S HAUTALA	4328 MCCONNELL CT	Madison	53711
KARLA K RODER & ALLEN D RODER	4330 JORDAN DR	Mc Farland	53558
PATRICIA K ACKERMAN & KENNETH MARK BAITINGER	4330 MCCONNELL CT	Madison	53711
BLAINE BUNBURY	4332 JORDAN DR	Mc Farland	53558
MICHAEL F SCHMIDT & SHARON K SCHOOLMEESTERS	4332 MCCONNELL CT	Madison	53711
THOMAS E STANEK	4334 JORDAN DR	Mc Farland	53558
DOUGLAS W KORNETZKE & CINDY M KORNETZKE	4334 MCCONNELL ST	Madison	53711
R MARSHALL COLBURN & ARLENE P COLBURN	4335 SCHNEIDER DR	Oregon	53575
MARTIN LIVING TR	4336 JORDAN DR	Mc Farland	53558
MARTIN LIVING TR ROB RUDOLF & CHRISTINA M SCHMIDT	4336 S JORDAN DR 4338 JORDAN DR	Mc Farland	53558 53558
STEFAN SWARTZMILLER & JULIE LYNN SCHOFIELD	4338 MCCONNELL ST	Mc Farland Madison	53711
ROBERT HERMES	4340 JORDAN DR	Mc Farland	53558
ERIC A ZERBE & BETH A ZERBE	4340 MCCONNELL ST	Madison	53711
DONALD F TOFTE JR & SHARON TOFTE	4342 JORDAN DR	Mc Farland	53558
PATRICIA K RING	4342 MCCONNELL ST	Madison	53711
BETTY E BAHR	4344 JORDAN DR	Mc Farland	53558
DANIEL R KNICKMEIER & TAMARA L KNICKMEIER	4344 JORDAN DR 4346 JORDAN DR	Mc Farland	53558
JAMES R CONKLIN & VIRGINIA L CONKLIN	4348 JORDAN DR	Mc Farland	53558
STEVEN K WESTPHAL	4350 JORDAN DR	Mc Farland	53558
GUSTROWSKY REV LIVING TR, FLOYD H & IONE	4351 COUNTY HIGHWAY B	ine ranana	55555
JOHN T WEIDNER & BONNIE J WEIDNER	4352 JORDAN DR	Mc Farland	53558
MICHAEL J STOFFEL & GENEVIEVE GILLHAM	4352 MCCONNELL ST	Madison	53711
JACQUELINE S LATHROP	4353 JORDAN DR	Mc Farland	53558
DAVID T LATHROP	4353 JORDAN DR	Mc Farland	53558
BUNBURY REV TR, VIRGINIA A	4354 JORDAN DR	Mc Farland	53558
WAUBESA BEACH CLUB LLC	4354 THIRD ST	Madison	53711
BRIAN JENSEN & SARA MIJAL	4356 JORDAN DR	Mc Farland	53558
MARBLE CREEK LTD PRTNSP	4358 JORDAN DR		
JUSTIN A PAUTZ	4360 RUTLAND-DUNN TOWN LINE RD	Oregon	53575
GUSTROWSKY REV LIVING TR, FLOYD H & IONE	4361 COUNTY HIGHWAY B		
Current Owner	4362 JORDAN DR	Mc Farland	53558
SCOTT L DEMARIO & LORI A DEMARIO	4364 JORDAN DR	Mc Farland	53558
CATHERINE J HUNT	4365 ALMA RD	Madison	53711
GUSTROWSKY REV LIVING TR, FLOYD H & IONE	4365 COUNTY HIGHWAY B	Oregon	53575
DIANE H ZIMMER	4365 SCHNEIDER DR	Oregon	53575
TARKENTON REV TR, BRADLEY	4366 JORDAN DR	Mc Farland	53558
Current Owner	4368 JORDAN DR	Mc Farland	53558
	4370 MAHONEY RD	Mc Farland	53558
ANTHONY M KIRCH & COLEEN T KIRCH	4371 SCHNEIDER DR	Oregon	53575
LANCE TR			
LANCE TR WAUBESA BEACH COMMUNITY ASSO	4372 THIRD ST		
LANCE TR WAUBESA BEACH COMMUNITY ASSO CAROL A CROCKER & LA MAR C CROCKER	4372 THIRD ST 4373 ALMA RD	Madison	53711
LANCE TR WAUBESA BEACH COMMUNITY ASSO CAROL A CROCKER & LA MAR C CROCKER FREDERICK K BOERSMA	4372 THIRD ST 4373 ALMA RD 4377 ALMA RD	Madison	53711
LANCE TR WAUBESA BEACH COMMUNITY ASSO CAROL A CROCKER & LA MAR C CROCKER FREDERICK K BOERSMA MARK E SHOWERS	4372 THIRD ST 4373 ALMA RD 4377 ALMA RD 4378 JORDAN DR UNIT 1	Madison Mc Farland	53711 53558
LANCE TR WAUBESA BEACH COMMUNITY ASSO CAROL A CROCKER & LA MAR C CROCKER FREDERICK K BOERSMA MARK E SHOWERS DENISE M LEHNER	4372 THIRD ST 4373 ALMA RD 4377 ALMA RD 4378 JORDAN DR UNIT 1 4378 JORDAN DR UNIT 10	Madison Mc Farland Mc Farland	53711 53558 53558
LANCE TR WAUBESA BEACH COMMUNITY ASSO CAROL A CROCKER & LA MAR C CROCKER FREDERICK K BOERSMA MARK E SHOWERS	4372 THIRD ST 4373 ALMA RD 4377 ALMA RD 4378 JORDAN DR UNIT 1	Madison Mc Farland	53711 53558

			52550
TIM A HOESLY MICHAEL B HARIU	4378 JORDAN DR UNIT 14 4378 JORDAN DR UNIT 2	Mc Farland Mc Farland	53558 53558
LUCAS B MUNZ	4378 JORDAN DR UNIT 3		55556
CINDY L HOESLY & TIMOTHY A HOESLY	4378 JORDAN DR UNIT 4	Mc Farland	53558
ADAM J CROWLEY	4378 JORDAN DR UNIT 5	Mc Farland	53558
KAREN J KOMPROOD	4378 JORDAN DR UNIT 6	ivic rununu	33330
DREW D SWANK	4378 JORDAN DR UNIT 7		
HOESLY LIVING TR	4378 JORDAN DR UNIT 8	Mc Farland	53558
MARY BUTZ	4378 JORDAN DR UNIT 9		
JON E BRELLENTHIN & VERNA G BRELLENTHIN	4380 SCHNEIDER DR	Oregon	53575
ROBERT R PACKARD	4382 RUTLAND-DUNN TOWN LINE RD	Oregon	53575
PROU LIVING TR, PATRICE A	4392 GOODLAND PARK RD	Madison	53711
CURTIS MAPLES & SU YU LU-MAPLES	4396 GOODLAND PARK RD	Madison	53711
DALE A BARTZ & KATHY LOU BARTZ	4400 GOODLAND PARK RD	Madison	53711
ROBERT A VETTER & DOLORES K VETTER	4403 RUTLAND-DUNN TOWN LINE RD	Oregon	53575
PETER J KASEMAN-WOLD & ELIZABETH D KASEMAN-WOLD	4404 GOODLAND PARK RD	Madison	53711
PETER J KASEMAN-WOLD & ELIZABETH D KASEMAN-WOLD	4404 GOODLAND PARK RD	Madison	53711
DAVID L GUELL & ANN E GUELL	4411 RUTLAND-DUNN TOWN LINE RD	Oregon	53575
MUTH REV LIVING TR, NORMAN B & JUDITH A	4411 STACE RD	Mc Farland	53558
DAVID W LANDERUD & JACQUELIN K LANDERUD	4412 MAHONEY RD	Mc Farland	53558
CLARENCE KRAUSE	4415 GOODLAND PARK RD	Madison	53711
GUSTROWSKY REV LIVING TR, FLOYD H & IONE	4416 COUNTY HIGHWAY B		
GREGORY F GRANBERG & BETTE JB GRANBERG	4419 GOODLAND PARK RD	Madison	53711
Current Owner	4421 NOARTS ST	Madison	53711
DUNN, TOWN OF	4423 GOODLAND PARK RD		
JOHN K MALMQUIST	4430 STACE RD		
BRIAN P OSTERHAUS	4433 BEALE ST	Madison	53711
GEORGE V KIRCH JR & KELLIE F KIRCH	4433 STACE RD	Mc Farland	53558
CRAIG K SCOTT & LINDA BRIGGS	4434 BEALE ST	Madison	53711
STEVEN B WRIGHT	4437 BEALE ST	Madison	53711
PATRICIA R CONNORS	4438 SCHNEIDER DR	Oregon	53575
MARK W WALTERS & JANE M ADAMS	4439 BEALE ST	Madison	53711
	4439 GOODLAND PARK RD	Madison Madison	53711
RONALD JOSEPH DEPOUW JR	4440 BEALE ST	-	53711
Current Owner	4443 BEALE ST	Madison	53711
LARRY R LADELL GARY J JACOBSON & LISA A BALISTRIERI	4443 SCHNEIDER DR 4444 BEALE ST	Oregon Madison	53575 53711
Current Owner	4444 SCHNEIDER DR	Verona	53593
DANIEL P PECHAUER & JANE MARIE PECHAUER	4444 SCHNEIDER DR 4445 BEALE ST	Madison	53711
JAMES E LESLIE & BARBARA LESLIE	4443 BEALE ST	Madison	53711
DOLORES KOKINOS	4447 GOODLAND PARK RD	Madison	53711
Current Owner	4451 BEALE ST	Madison	53711
ROBERT M ROCK	4452 BEALE ST	Maaison	55711
MANDT EQUESTRIAN CENTER LLC	4452 COUNTY HIGHWAY B		
MICHAEL VAN DYKE & BRIANNE VAN DYKE	4454 BEALE ST	Madison	53711
Current Owner	4454 STACE RD	Mc Farland	53558
DELMA J PUPHAL	4455 BEALE ST	Madison	53711
JOHN K MALMQUIST	4457 BEALE ST	Madison	53711
ROBERT A LISSER	4461 BEALE ST	Madison	53711
BRAD GRAEVE & KAREN GRAEVE	4463 BEALE ST	Madison	53711
HECOX REV TR, PATRICIA A	4477 GOODLAND PARK RD		
MICHELLE R NORRIS & DENNIS R RYAN	4478 BEALE ST	Madison	53711
BARRY LUECK & HEIDI LUECK	4479 GOODLAND PARK RD	Madison	53711
RODGER C ENGEL & MASAYO ENGEL	4481 BEALE ST	Madison	53711
NANCY STOLLA	4482 BEALE ST	Madison	53711
Current Owner	4484 BEALE ST	Madison	53711
GJERDE LIVING TR, RICHARD L	4485 BEALE ST	Madison	53711
GJERDE LIVING TR, RICHARD L	4485 BEALE ST	Madison	53711
LYNDEL JOHNSON	4485 GOODLAND PARK RD		
BOETZER REV TR, ROBERT A & DESMET REV TR, CHRISTINE A	4488 BEALE ST	Madison	53711
DANIAL H CATLIN & LYNN A CATLIN	4489 GOODLAND PARK RD	Madison	53711
PETER S YOUNG & KAITLIN B YOUNG	4491 BEALE ST	Madison	53711
STEVEN J HENNING & JOCELYN P HENNING	4492 BEALE ST	Madison	53711
DEER PARK CORP	4518 SCHNEIDER DR		
KAREN N MCKEAN	4520 COUNTY HIGHWAY B	Oregon	53575
		Oregon	53575
KENDALL J ELDRIDGE	4533 COUNTY HIGHWAY B	-	
GEORGE A MASAROS & KENNETH L EWERS	4537 MAHONEY RD	Mc Farland	53558
		-	

OAK GROVE FARM I LLC	4548 DONS RD		
DEER PARK CORP	4548 SCHNEIDER DR	Oregon	53575
JEFFREY FAUST	4551 MEADOWVIEW RD	Madison	53711
DEER PARK BUDDHIST CTR INC	4557 SCHNEIDER DR	Mudison	55711
DEER PARK BUDDHIST CTR INC	4557 SCHNEIDER DR		
Current Owner	4558 COUNTY HIGHWAY B	Oregon	53575
ROBERT UPHOFF	4561 MEADOWVIEW RD		
THOMAS B ALBERTI & VICKI ALBERTI	4569 COUNTY HIGHWAY B	Oregon	53575
PIERCE FAMILY FARMS LLC	4579 COUNTY HIGHWAY B	Ť	
JAMIE E RICHARDSON	4579 MAHONEY RD	Mc Farland	53558
ROBERT UPHOFF & JULIA UPHOFF	4581 MEADOWVIEW RD	Madison	53711
STEVEN M OLSON & PATRICIA M OLSON	4583 MAHONEY RD	Mc Farland	53558
MARY E BUTZ	4583 SCHNEIDER DR	Oregon	53575
JEFFERY R FILLION JR	4584 COUNTY HIGHWAY B	Oregon	53575
JEFFREY A WYMAN & PATRICIA A WYMAN	4584 SCHNEIDER DR	Oregon	53575
JEFFREY A WYMAN & PATRICIA A WYMAN	4585 SCHNEIDER DR		
JEFFREY A WYMAN & PATRICIA A WYMAN	4585 SCHNEIDER DR		
COLLEEN A DUCKWITZ	4593 COUNTY HIGHWAY B	Oregon	53575
RICHARD H SEVERN & SUSAN J SEVERN	4595 MAHONEY RD	Mc Farland	53558
SIEDSCHLAG LIVING TR	4601 COUNTY HIGHWAY B	Oregon	53575
AARON L BOTTJEN & KARI A BOTTJEN	4626 COUNTY HIGHWAY B	Oregon	53575
ALBERT J RICHTER	4627 COUNTY HIGHWAY B	Oregon	53575
PAMELA J HANZEL	4634 COUNTY HIGHWAY B	Oregon	53575
RICK ALAN CARPENTER	4641 COUNTY HIGHWAY B	Oregon	53575
CHARLES R KMET & PATRICIA A KMET	4645 COUNTY HIGHWAY B	Oregon	53575
JOHN GRITT & BROOKE GRITT	4655 COUNTY HIGHWAY B	Oregon	53575
JAMES L WOLLIN & CYNTHIA S WOLLIN	4657 GOODLAND PARK RD	Madison	53711
Current Owner	4662 COUNTY HIGHWAY B		_
KYLE J ZANDER & RACHEL J IGNASIAK	4663 COUNTY HIGHWAY B	Oregon	53575
Current Owner	4664 COUNTY HIGHWAY B		_
WAYLON A KANNENBERG & KELLEY D KANNENBERG	4667 COUNTY HIGHWAY B	Oregon	53575
Current Owner	4669 COUNTY HIGHWAY B	Oregon	53575
ALAN J BAIER & BARBARA A PARSONS	4670 COUNTY HIGHWAY B	Oregon	53575
DORN REV TR, DARLENE E	4673 COUNTY HIGHWAY B		
JEFFREY L ALLEN	4673 GOODLAND PARK RD	Madison	53711
STEVEN P MOORE & ROBERTA L MOORE	4673 SCHNEIDER DR	Oregon	53575
TONU TOBIAS & DIANE TOBIAS	4674 COUNTY HIGHWAY B	Oregon	53575
GILMER SALINAS ESCALANTE	4675 GOODLAND PARK RD	Madison	53711
MICHAEL R LALOR & MARICA L LALOR DEAN J GERVASI	4675 MEADOWVIEW RD	Madison	53711 53711
Current Owner	4677 GOODLAND PARK RD 4679 GOODLAND PARK RD	Madison Madison	53711
MEG M GALLOWAY	4679 GOODLAND PARK RD 4681 GOODLAND PARK RD	Madison	53711
ROBERT T TAGUE	4681 MEADOWVIEW RD	Madison	53711
BENJAMIN J EUSTICE & CHATE-LAINE SMITH	4683 SCHNEIDER DR	Oregon	53575
MARY JOAN GEFKE & STANFORD L GEFKE	4685 SCHNEIDER DR	Oregon	53575
JOHN T MIHLBAUER & SUSAN M MIHLBAUER	4685 SCHNEIDER DR 4689 HOLM RD	Oregon	53575
CASEY M SULLIVAN	4693 MEADOWVIEW RD	Madison	53711
TERRY L HOFFMAN & JAN C HOFFMAN	4694 HOLM RD	Oregon	53575
WILLIAM J O'MARA JR	4694 NORA LN	Madison	53711
MARY JO PLEDGER	4695 HOLM RD	Oregon	53575
JAMES W HAGSTROM & JULIE L HAGSTROM	4696 RUTLAND-DUNN TOWN LINE RD	Oregon	53575
DANIEL L BYINGTON	4699 MEADOWVIEW RD	Madison	53711
RICHARD SORENSON & CAROL J SORENSON	4699 RUTLAND-DUNN TOWN LINE RD		55721
CALVIN J REUTERSKIOLD & LUISA L REUTERSKIOLD	4700 HOLM RD	Oregon	53575
DANNY J SKAIFE & PAMELA P HORSFALL	4700 NORA LN	Madison	53711
NATHAN D OPPLIGER	4701 HOLM RD	Oregon	53575
HEATHER N DUERST & PAUL H THOMPSON	4705 MEADOWVIEW RD	Madison	53711
RANEE SARBACKER & THOMAS SARBACKER	4706 NORA LN	Madison	53711
KEITH T KUBIESA & JILLIAN M GRIFFIS	4707 NORA LN	Madison	53711
DOUGLAS E CLAUSEN & JULIE M BLESER	4710 COUNTY HIGHWAY B	Oregon	53575
ROBERT E WARDELL & PATRICIA A WARDELL	4710 SCHNEIDER DR	Oregon	53575
JOHN M SNIDER & CATHERINE PARKS SNIDER	4711 COUNTY HIGHWAY B	Oregon	53575
WILLIAM DAVID SIMMONS	4712 NORA LN	Madison	53711
	4713 NORA LN	Madison	53711
CHARLES A DIMAGGIO & THERESA M DIMAGGIO			
CHARLES A DIMAGGIO & THERESA M DIMAGGIO RICHARD J KELLER & KAY E KELLER	4718 NORA LN	Madison	53711
		Madison Madison	53711
RICHARD J KELLER & KAY E KELLER	4718 NORA LN		
RICHARD J KELLER & KAY E KELLER JEFFREY MIKE	4718 NORA LN 4719 NORA LN	Madison	53711

RANDY G POTENBERG & JEANNE E COLUCCY	4724 SCHNEIDER DR	Oregon	53575
JOHN S ONG	4725 NORA LN	Madison	53711
JACLYN E TRACY	4727 RUTLAND-DUNN TOWN LINE RD	Oregon	53575
WESLEY J LESTER & RITA A LESTER	4730 NORA LN	Madison	53711
STANLEY G HARRIS & BONNIE J HARRIS	4731 NORA LN	Madison	53711
MIKKELSON LE, ERIC B & AMOS MIKKELSON	4734 RUTLAND-DUNN TOWN LINE RD	Oregon	53575
GENE A CURTIS & ANN M CURTIS	4735 NORA LN	Madison	53711
Current Owner	4739 MEADOWVIEW RD	Madison	53711
TUYET NGA VU	4742 NORA LN	Madison	53711
Current Owner	4743 NORA LN	Madison	53711
ANTHONY BRASHI	4747 MEADOWVIEW RD	Madison	53711
WENDY LEE WEIHEMULLER & DENNIS JOSI	4747 RUTLAND-DUNN TOWN LINE RD	Oregon	53575
RANDALL J STARK & SANDRA J STARK	4749 SCHNEIDER DR	Oregon	53575
FOX REV LIVING TR, BARRY C & LINDA J	4754 SCHNEIDER DR	Oregon	53575
BAY VIEW HEIGHTS INC	725 CHARLES LN	Stoughton	53589
BAY VIEW HEIGHTS INC	726 CHARLES LN	Stoughton	53589
BAY VIEW HEIGHTS INC	727 CHARLES LN	Stoughton	53589
BAY VIEW HEIGHTS INC	728 CHARLES LN	Stoughton	53589
BAY VIEW HEIGHTS INC	729 CHARLES LN	Stoughton	53589
BAY VIEW HEIGHTS INC BAY VIEW HEIGHTS INC	730 CHARLES LN 731 CHARLES LN	Stoughton	53589 53589
BAY VIEW HEIGHTS INC	731 CHARLES LN 732 CHARLES LN	Stoughton Stoughton	53589
BAY VIEW HEIGHTS INC	732 CHARLES LN 733 CHARLES LN	Stoughton	53589
BAY VIEW HEIGHTS INC	734 CHARLES LN	Stoughton	53589
BAY VIEW HEIGHTS INC	735 CHARLES LN	Stoughton	53589
BAY VIEW HEIGHTS INC	736 CHARLES LN	Stoughton	53589
BAY VIEW HEIGHTS INC	737 CHARLES LN	Stoughton	53589
BAY VIEW HEIGHTS INC	738 CHARLES LN	Stoughton	53589
BAY VIEW HEIGHTS INC	739 CHARLES LN	Stoughton	53589
BAY VIEW HEIGHTS INC	740 CHARLES LN	Stoughton	53589
BAY VIEW HEIGHTS INC	741 CHARLES LN	Stoughton	53589
BAY VIEW HEIGHTS INC	742 CHARLES LN	Stoughton	53589
BAY VIEW HEIGHTS INC	743 CHARLES LN	Stoughton	53589
BAY VIEW HEIGHTS INC	744 CHARLES LN	Stoughton	53589
BAY VIEW HEIGHTS INC	745 CHARLES LN	Stoughton	53589
BAY VIEW HEIGHTS INC	746 CHARLES LN	Stoughton	53589
BAY VIEW HEIGHTS INC	747 CHARLES LN	Stoughton	53589
BAY VIEW HEIGHTS INC	748 CHARLES LN	Stoughton	53589
BAY VIEW HEIGHTS INC	749 CHARLES LN	Stoughton	53589
BAY VIEW HEIGHTS INC	750 CHARLES LN	Stoughton	53589
BAY VIEW HEIGHTS INC	751 CHARLES LN	Stoughton	53589
BAY VIEW HEIGHTS INC	752 CHARLES LN	Stoughton	53589
BAY VIEW HEIGHTS INC	753 CHARLES LN	Stoughton	53589
BAY VIEW HEIGHTS INC	754 CHARLES LN	Stoughton	53589
BAY VIEW HEIGHTS INC	755 CHARLES LN	Stoughton	53589
BAY VIEW HEIGHTS INC	756 CHARLES LN	Stoughton	53589
BAY VIEW HEIGHTS INC	757 CHARLES LN	Stoughton	53589
BAY VIEW HEIGHTS INC	758 CHARLES LN	Stoughton	53589
BAY VIEW HEIGHTS INC BAY VIEW HEIGHTS INC	759 CHARLES LN	Stoughton Stoughton	53589
BAY VIEW HEIGHTS INC	760 NORTHERN CT	J	53589
	761 NORTHERN CT	Stoughton	53589 53589
BAY VIEW HEIGHTS INC BAY VIEW HEIGHTS INC	762 NORTHERN CT 763 NORTHERN CT	Stoughton Stoughton	53589
BAY VIEW HEIGHTS INC	764 NORTHERN CT	Stoughton	53589
BAY VIEW HEIGHTS INC	765 NORTHERN CT	Stoughton	53589
BAY VIEW HEIGHTS INC	766 NORTHERN CT	Stoughton	53589
BAY VIEW HEIGHTS INC	767 CHARLES LN	Stoughton	53589
BAY VIEW HEIGHTS INC	768 CHARLES LN	Stoughton	53589
BAY VIEW HEIGHTS INC	769 CHARLES LN	Stoughton	53589
BAY VIEW HEIGHTS INC	770 CHARLES LN	Stoughton	53589
BAY VIEW HEIGHTS INC	833 NORMAN DR	Stoughton	53589
BAY VIEW HEIGHTS INC	834 NORMAN DR	Stoughton	53589
BAY VIEW HEIGHTS INC	835 NORMAN DR	Stoughton	53589
BAY VIEW HEIGHTS INC	836 NORMAN DR	Stoughton	53589
		Stoughton	53589
BAY VIEW HEIGHTS INC	837 NORMAN DR	Stoughton	
BAY VIEW HEIGHTS INC	837 NORMAN DR 838 NORMAN DR	Stoughton	53589
		-	
BAY VIEW HEIGHTS INC	838 NORMAN DR	Stoughton	53589

BAY VIEW HEIGHTS INC	842 NORMAN DR	Stoughton	53589
BAY VIEW HEIGHTS INC	843 NORMAN DR	Stoughton	53589
BAY VIEW HEIGHTS INC	844 PERCH CT	Stoughton	53589
BAY VIEW HEIGHTS INC	845 PERCH CT	Stoughton	53589
BAY VIEW HEIGHTS INC	846 PERCH CT	Stoughton	53589
BAY VIEW HEIGHTS INC	847 PERCH CT	Stoughton	53589
BAY VIEW HEIGHTS INC	848 PERCH CT	Stoughton	53589
BAY VIEW HEIGHTS INC	849 PERCH CT	Stoughton	53589
BAY VIEW HEIGHTS INC	850 PERCH CT	Stoughton	53589
BAY VIEW HEIGHTS INC	851 PERCH CT	Stoughton	53589
BAY VIEW HEIGHTS INC	852 PERCH CT	Stoughton	53589
BAY VIEW HEIGHTS INC	853 PERCH CT	Stoughton	53589
BAY VIEW HEIGHTS INC	854 PERCH CT	Stoughton	53589
BAY VIEW HEIGHTS INC	855 NORMAN DR	Stoughton	53589
BAY VIEW HEIGHTS INC	856 NORMAN DR	Stoughton	53589
BAY VIEW HEIGHTS INC	857 NORMAN DR	Stoughton	53589
BAY VIEW HEIGHTS INC	858 NORMAN DR	Stoughton	53589
BAY VIEW HEIGHTS INC	859 NORMAN DR	Stoughton	53589
BAY VIEW HEIGHTS INC	860 NORMAN DR	Stoughton	53589
BAY VIEW HEIGHTS INC	861 NORMAN DR	Stoughton	53589
BAY VIEW HEIGHTS INC	862 NORMAN DR	Stoughton	53589
BAY VIEW HEIGHTS INC	863 NORMAN DR	Stoughton	53589
BAY VIEW HEIGHTS INC	864 NORMAN DR	Stoughton	53589
BAY VIEW HEIGHTS INC	865 NORMAN DR	Stoughton	53589
BAY VIEW HEIGHTS INC	866 NORMAN DR	Stoughton	53589
BAY VIEW HEIGHTS INC	867 NORMAN DR	Stoughton	53589
BAY VIEW HEIGHTS INC	868 NORMAN DR	Stoughton	53589
BAY VIEW HEIGHTS INC	869 NORMAN DR	Stoughton	53589
BAY VIEW HEIGHTS INC	870 NORMAN DR	Stoughton	53589
BAY VIEW HEIGHTS INC	871 NORMAN DR	Stoughton	53589
BAY VIEW HEIGHTS INC	872 NORMAN DR	Stoughton	53589
BAY VIEW HEIGHTS INC	873 NORMAN DR	Stoughton	53589
BAY VIEW HEIGHTS INC	874 NORMAN DR	Stoughton	53589
BAY VIEW HEIGHTS INC	875 NORMAN DR	Stoughton	53589
BAY VIEW HEIGHTS INC	876 NORMAN DR	Stoughton	53589
BAY VIEW HEIGHTS INC	877 NORMAN DR	Stoughton	53589
BAY VIEW HEIGHTS INC	878 NORMAN DR	Stoughton	53589
BAY VIEW HEIGHTS INC	879 NORMAN DR	Stoughton	53589
BAY VIEW HEIGHTS INC	880 NORMAN DR	Stoughton	53589
BAY VIEW HEIGHTS INC	881 NORMAN DR	Stoughton	53589
BAY VIEW HEIGHTS INC	882 NORMAN DR	Stoughton	53589
BAY VIEW HEIGHTS INC	883 NORMAN DR	Stoughton	53589
BAY VIEW HEIGHTS INC	884 NORMAN DR	Stoughton	53589

Exhibit D



TOWN OF DUNN - 4156 COUNTY ROAD B, McFARLAND, WI 53558 Website: www.town.dunn.wi.us E-mail: townhall@town.dunn.wi.us Phone: (608) 838-1081 FAX: (608) 838-1085

June 22, 2017

Andrew Hoyos Hoyos Consulting

Dear Mr. Hoyos,

The Town of Dunn would like to extend its support for Hoyos Consulting's application for a Broadband Expansion Grant in order to expand service in the Town of Dunn.

For many years, the Town of Dunn has received complaints from businesses and residents that internet service in this area is slow, unreliable, and prohibitively expensive. Hoyos Consulting's new service will deliver critical internet infrastructure to this region and alleviate these concerns. This service will improve the Town's economy by providing existing businesses with the tools they need to connect with clients and promote their services. It will foster economic growth as the residents in this area will be able to start or expand home and agricultural businesses, have the option to work from home, or be able to move to the Town of Dunn because high speed internet is available. In addition, many families have expressed frustration that their children cannot do their schoolwork without high speed internet and that they are falling behind in the 21st century educational system. Providing Hoyos' service to the Town would ensure that all of the Town's children are receiving equal opportunities to succeed.

In order to expedite this installation and make it more cost effective for Hoyos Consulting, on June 19, 2017, the Town Board voted to waive fees for any permits at the Town level. The Town Board also indicated their support to allow a tower to be constructed near the Town's highway garage on Town-owned property as part of this project.

Thank you again for considering the Town in your expansion plans.

Sincerely. Edmond Minihan

Town of Dunn Chair

Attest:

Cathy Hasslinger, Town of Dunn Clerk Treasurer

Exhibit E



PO Box 368 McFarland, WI 53558

608.616.9950 www.hoyosconsulting.com

January 23, 2018

Town of Dunn Ben Kollenbroich 4156 County Road B McFarland, WI 53558

Re: FY2018 PSC Broadband Expansion Grants (Round 2)

Dear Mr. Kollenbroich:

Hoyos Consulting is excited to be working in partnership with the Town of Dunn to apply for a FY2018 Round 2 Broadband Expansion Grant.

We believe that our project will provide a much needed broadband option in areas that currently are completely underserved. Hoyos Consulting has the necessary engineering and operational experiences to make this project a success.

Hoyos Consulting has additionally committed to provide \$32,417 towards project costs (a total of 51% of the total project cost of \$63,564). Upon grant approval, this is a "shovel ready" project that we are ready to execute immediately.

We look forward to working with the Town of Dunn on this project.

If you have any questions, please do not hesitate to reach out to us via telephone at 608-616-9950 or email at andrew@hoyosconsulting.com

Andrew Hoyos Owner Hoyos Consulting, LLC

Exhibit F

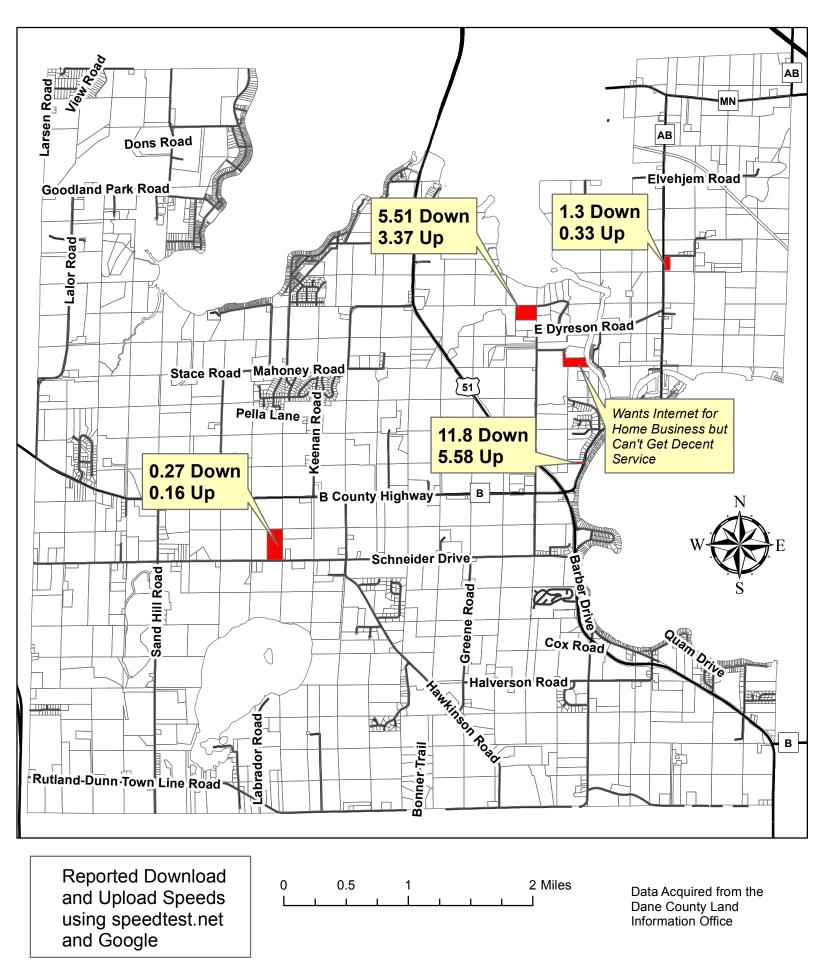
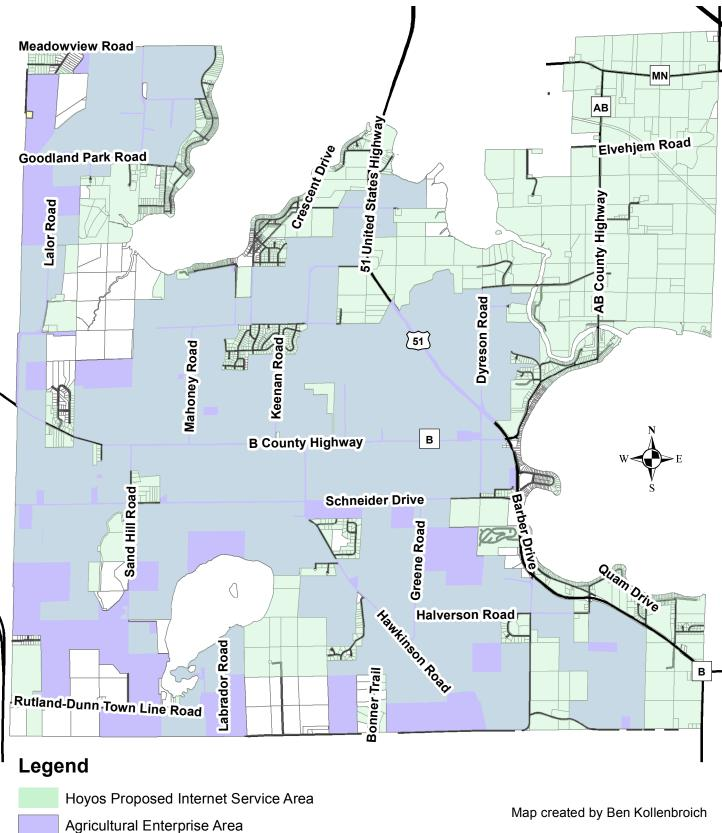


Exhibit G

Hoyos Service Area within Agricultural Enterprise Area



Data provided by the Dane County Land Information Office

Lands within AEA that could receive Hoyos' Service

<u>Exhibit H</u>

List of Businesses that Could be Covered by Hoyos' Service

- 1. Eagle's Nest Cabin
- 2. Tofte Marine
- 3. Christy's Landing
- 4. Creative Signs
- 5. Custom Clubs Unlimited
- 6. Quilts BY Sue LLC
- 7. Custom Metals
- 8. Car Connection Inc
- 9. Deer Park Buddhist Center
- 10. Kopke's Greenhouse
- 11. Forest Ridge Kennels
- 12. Cider House of Wisconsin
- 13. Jason's Turbo Diesel Repair
- 14. Heartland Furniture Restoration
- 15. A Day in the Country
- 16. S&S Products
- 17. Blue Moon Community Farm
- 18. Carol Thompson Cosmetics
- 19. Vitruvian Farms
- 20. Toddle-In Nursery
- 21. Squirrels Nest
- 22. Moll Construction
- 23. Moll Repair Shop
- 24. Trees On Wheels
- 25. Batory Foods
- 26. Bayview Heights
- 27. Parisi Family Farm
- 28. BBJ Clay
- 29. Quam's Motor Sports
- 30. Quik Stop Mobil Station
- 31. Good Shepherd By The Lake
- 32. Hand With Seeds
- 33. Stoughton Country Club
- 34. Automotive Perfection
- 35. Mandt Equestrian Center LLC
- 36. Windyhill Kennel
- 37. Wilson Woodcraft Inc
- 38. Lindinhof Equine Sports Zentrum
- 39. Favorite Things

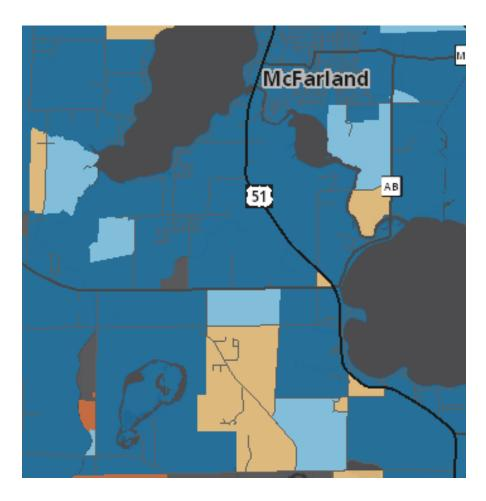
- 40. Emily Swenson's When I Work
- 41. Rocking L Acres
- 42. Landscape Designs Nursery
- 43. Paeleon
- 44. R&R Farms
- 45. Physical Sciences Lab
- 46. Crown Point Resort
- 47. Techmaster
- 48. Sperloen Trucks and Fabrication
- 49. David Nelson Farms
- 50. Halverson Construction & General Contracting LLC
- 51. Kegonsa Cove
- 52. J & B Lawn Service
- 53. Kopke's Greenhouse
- 54. L&L Heating Company
- 55. Landmark Improvements, LLC
- 56. McDonnell Marketing System Inc
- 57. Schnabel Plumbing
- 58. Triple K Stables, LLC

<u>Exhibit I</u>

Eligible Project Costs	Qty	Unit Cost	Total		49% Grant Funding		51% Hoyos Match
Core Network Equipment + Radios							
Baicells Nova R9 1W 3.5Ghz Base Station inc asc	4	\$ 4,000.00	\$ 16,000.00		\$	7,840.00 \$	8,160.00
3Ghz 45 deg slant sector dual pol antena	4	\$ 589.00	\$ 2,356.00		\$	1,154.44 \$	1,201.56
Core Routing Equipment for 2 Tower Sites	2	\$ 679.00	\$ 1,358.00		\$	665.42 \$	692.58
11Ghz AF11 PTP Link Kit (Dunn to McFarland)	2	\$ 4,000.00	\$ 4,000.00		\$	1,960.00 \$	2,040.00
				Total	\$	11,619.86 \$	12,094.14
Tower Related Construction and Installation							
Tower Construction - Town of Dunn Garage	1	\$ 10,000.00	\$ 10,000.00		\$	4,900.00 \$	5,100.00
Install of Equipment on 2 Towers (Dunn + Burma)	2	\$ 1,800.00	\$ 3,600.00		\$	1,764.00 \$	1,836.00
				Total	\$	6,664.00 \$	6,936.00
Initial CPE installation (50 homes / 3% take rate)							
Baicells Atom R9 CPE	50	\$ 185.00	\$ 9,250.00		\$	4,532.50 \$	4,717.50
Installation Cost	50	\$ 200.00	\$ 10,000.00		\$	4,900.00 \$	5,100.00
				Total	\$	9,432.50 \$	9,817.50
Professional Services							
Project Engineering + Management	1	\$ 5,000.00	\$ 5,000.00		\$	2,450.00 \$	2,550.00
FCC Licensing Fees + Path Interference Study	1	\$ 2,000.00	\$ 2,000.00		\$	980.00 \$	1,020.00
Total Eligible Project Costs					\$	31,146.36 \$	32,417.64
Average Cost / Subscriber (based on 50 subs)	\$ 1,271.28						
				Total Projec	t Cost	Ś	63,564.00

Exhibit J

PSC Broadband Map of the Town of Dunn



RESOLUTION 2016-09 TO SUPPORT THE EXPANSION OF BROADBAND INTERNET IN THE TOWN OF DUNN

WHEREAS, broadband internet is vital business operations including farm and agricultural businesses, promotes commerce by connecting purchasers to vendors, supports telecommuting, is required for academic work for K-12 students and vocational and university students, promotes tourism throughout Wisconsin, promotes connecting and engaging with government agencies, health services, senior services, provides improved safety and security through internet monitoring, and

WHEREAS, many businesses and residents in the Town of Dunn have internet that is slow, unreliable, expensive, or limits data unreasonably; and

WHEREAS, broadband internet expansion would resolve the internet issues and expand economic development in the Town;

THEREFORE, BE IT RESOLVED That the Town of Dunn supports the expansion of broadband internet and hereby authorizes Ben Kollenbroich to apply for a Public Service Commission Broadband Expansion Grant and utilize all other necessary measures to advance the availability of high speed internet to Town of Dunn residents.

Dated this $16^{\pm h}$ day of M_{NM} , 2016.

Édmond P. Minihan, Town Chairman

Attested:

Cathy Hasslinger, Clerk Treasurer

MARK POCAN 2ND DISTRICT, WISCONSIN

COMMITTEE ON APPROPRIATIONS

ASSISTANT WHIP



10 East Doty Street, Suite 405 Madison, WI 53703 (608) 258-9800

1421 LONGWORTH HOUSE OFFICE BUILDING WASHINGTON, DC 20515 (202) 225-2906

POCAN, HOUSE, GOV

UNITED STATES HOUSE OF REPRESENTATIVES

June 15, 2017

Public Service Commission of Wisconsin 610 N. Whitney Way PO Box 7854 Madison, WI 53707

To Whom It May Concern:

I write in support of the Broadband Expansion Grant Application submitted to the Public Service Commission of Wisconsin to aid the Town of Dunn, located in Dane County in my congressional district. As both the representative in Congress for Wisconsin's Second District and a co-chair of the bipartisan Rural Broadband Caucus, I am a strong supporter of an array of policy solutions and programs that will expand broadband access for underserved communities across our State.

The results of a survey conducted in 2015 concluded that nearly 40 percent of Town of Dunn residents stated that they would like increased internet speeds and greater reliability. In recent years, the Town has received numerous complaints from members of the community that internet service is costly, very slow and they cannot rely on regular access. These challenges put keep Dunn residents from fully living in the 21st century.

By building up a fast and reliable broadband network, Town of Dunn residents will greatly benefit from enhanced opportunity to operate a business from their home or telecommute. In addition, the area agricultural and real estate industries will operate with more efficiency, which can grow the local economy. Students will be able to complete their assignments and better compete with their peers in the classroom.

For these reasons and many more, I have been a champion throughout my time in Congress for the expansion of broadband service in rural areas throughout the 2nd Congressional District. PSC funding support will allow for necessary upgrades to quickly be made to improve broadband service in the Town of Dunn. Please give this application your fullest and fair consideration. Do not hesitate to contact me with any questions you may have. Thank you for your attention to this request.

Mark Pocan Member of Congress



May 17, 2016

Sandra Paske Secretary to the Commission Wisconsin Public Service Commission P.O. Box 7854 Madison, Wisconsin 53707-7854

RE: Broadband Grant Application by the Town of Dunn, Dane County

Dear Ms. Paske:

I write to offer my full support for the Town of Dunn's application for a 2017 Broadband Grant.

Remarkably, just a short distance from metropolitan Madison, Town of Dunn residents experience regular slow, expensive and unreliable internet service.

My constituents simply wish to live in the 21st Century like most everyone else in Wisconsin. They seek reliable, affordable, fast internet service in order to access vital information and healthcare, participate in e-commerce, run a business, support and expand agricultural operations, prepare school work, and connect with government agencies, family and friends. My constituents, too, wish to employ internet services in the hundreds of ways many of us are able to throughout our day.

The Town of Dunn enjoys my backing for their Broadband Grant application. After a thorough and objective consideration by the committee tasked with reviewing applications, I hope the committee finds the Town of Dunn deserving of a Broadband Grant.

If you have any questions for me, please call me at 608-266-9170.

Thank you for your consideration.

Sincerely.

Mark Miller State Senator 16th Senate District



June 12th, 2017

TO: Wisconsin Public Service Commission

RE: Town of Dunn application for a Broadband Expansion Grant

I am writing to express my full-throated support for the Town of Dunn's application for a broadband expansion grant.

The economic future of Dane County relies prominently on education, science, and technology. Leaving residents of Dane County without access to high quality broadband paralyzes our economic growth and unfairly leaves citizens behind through no fault of their own. The Town of Dunn is a wonderful community but it needs broadband access to attract talent and create jobs in Dane County.

During the hottest days of the year last July, I knocked on doors in the Town of Dunn and spoke to many of my soon to be constituents. Everyone was concerned about their schools and their roads, but what I was surprised to learn was how concerned Dunn residents were about their poor Internet access. Whether it was opportunities to work from home or how weak Internet signals affected home values or concerns from parents that their children didn't have the same research opportunities as other students, the need for greater broadband access was plain.

I cannot reiterate enough my support for a Broadband Grant for the Town of Dunn. It will help bring people and high paying jobs to the wildlife reserves surrounding Lake Waubesa, both within Dane County and across the state, it will improve student achievement in schools, and it will make sure that our infrastructure investments leave no community behind.

Thank you.

Jimmy Anderson State Representative 47th Assembly District

WISCONSIN STATE LEGISLATURE



47TH ASSEMBLY DISTRICT

ROBB KAHL

May 17, 2016

TO: Wisconsin Public Service Commission

RE: Town of Dunn application for a broadband expansion grant

I am writing in support of the Town of Dunn application for a broadband expansion grant.

When I was first elected to the Wisconsin Assembly, I received a call from a resident of the Town of Dunn who had obtained employment with Apple Computer in a position that would have allowed him to work from home - just as thousands of other internet support professional do in municipalities elsewhere in Wisconsin and the United States. Unfortunately, my constituent lost his job with Apple due to the lack of broadband access.

The Town of Dunn has received numerous complaints from businesses and residents that internet service in the Town is slow, expensive, and unreliable. In a survey the Town sent out in December, almost 40% of respondents said that they would like internet speeds to be increased and reliability to be improved in their area.

This is making it incredibly difficult to run a business and do school work in 2016.

Families in the McFarland School District residing in the Town of Dunn struggle to sign-up their children for summer school courses. While parents in other portions of the district have access to broadband and are able to sign-up their children up for classes the second enrollment opens, parents in the Town of Dunn struggle with slow internet speeds and internet that is often unreliable. Students in the McFarland Schools are provided I-Pads once they are in second grade and, increasingly, those I-Pads are an integral part of homework assignments. Due to the lack of broadband access, students in the Town of Dunn are often at a disadvantage.

People are shocked when I tell them that if they depart the Capitol and drive only 10 minutes away they will find themselves in an area where broadband access does not exist. I fully support the Town of Dunn grant application and hope the application for funding is approved.

Thank you.

Robb Kahl State Representative 47th Assembly District



SHERIFF DAVID J. MAHONEY DANE COUNTY SHERIFF'S OFFICE

JEFF HOOK, Chief Deputy (608) 284-6167

TIMOTHY F. RITTER Captain, Administration Services (608) 284-6175 JANICE L. TETZLAFF Captain, Support Services (608) 284-6186 RICHELLE J. ANHALT Captain, Socurity Services (608) 284-6165 JEFFREY A. TEUSCHER Captain, Field Services (608) 284-6870



June 6, 2017

RECEIVED JUN 09 2017

Wisconsin Public Service Commission 610 N. Whitney Way, 2nd Floor Madison, WI 53705

RE: Broadband Expansion Grant Program

Dear Commissioners:

I am writing to you on behalf of the Dane County Sheriff's Office in support of the Town of Dunn and their application for the Broadband Expansion Grant Program.

Due to the rural landscape of the Town of Dunn, broadband access is not available to all citizens. For those that do reach out to acquire this service from providers, it can be quite costly. The cost is prohibitive for the small dairy businesses and the home business firms, limiting the opportunity for economic growth within the township. Community Supported Agriculture needs to connect to their clients.

The safety of citizens in Dane County is paramount for the Sheriff's Office. Having broadband available to all township residents would be of great benefit. The Sheriffs Office frequently puts out safety alerts that the public needs to be aware of, such as road closures due to accidents, chemical spills or serious weather conditions.

The Town of Dunn, in partnership with broadband providers, will improve the economic infrastructure. Bringing broadband services to their residents, without a substantial cost, along with increased speed and stability of the network, will ensure that the community will be safe in times when public safety announcements need to be made.

Thank you.

Sincerely,

David J. Mahoney Sheriff of Dane County

DJM/slm

Public Safety Building, 115 W. Doty Street, Madison, Wisconsin 53703 (608)284-6800

ADMINISTRATION FAX (608)284-6163 SUPPORT SERVICES FAX (608)284-6156 SECURITY SERVICES FAX (608)284-6050 FIELD SERVICES FAX (608)284-6858



Telehealth 7974 UW Health Court Middleton, WI 53562 uwhealth.org

Friday, June 23, 2017

To: Public Service Commission

From: UW Health

Subject: Support for Town of Dunn Broadband Expansion Grant Application

Affordable broadband access at world-class speeds is critical to the future of Wisconsin. It has become a necessary tool for education, health care, economic development, agriculture, and government. That need will only continue to grow. All Wisconsinites, no matter where they live – in a city or in the rural countryside – need and deserve access to online information and services.

We are writing in support of the Town of Dunn Broadband Expansion Grant Application to ensure robust broadband is available. Increased access to high-speed reliable internet connections support our goal of expanding patient access to health care, including:

- Connecting with patients through our online patient portal, MyChart;
- Sharing medical information, such as visit summaries and test results, with patients through our online patient portal;
- Allowing patients to more easily look up doctors/hospitals; and
- Creating access to UW Health providers through e-Visits and video visits.

Thank you for your consideration and support of broadband.

Respectfully Submitted,

Elsa Drews Jacobson, Director of Ambulatory Access & Telehealth Sarah Orth, Program Manager of Telehealth



OREGON SCHOOL DISTRICT

Oregon School District 123 E. Grove Street Oregon, WI 53575 www.OregonSD.org 608-835-4000

June 5, 2017

To the Wisconsin Public Service Commission:

The Oregon School District strongly supports the Town of Dunn's application for a Broadband Expansion grant. This is a necessary step to provide adequate Internet access to students residing in the Town of Dunn.

Internet access has become a crucial part of modern learning. Teachers use online learning management systems such as Google Classroom to organize learning and deliver instruction. Students perform research online, accessing updated information from a variety of educational providers, databases, and research sources. Students and staff collaborate online, view multimedia content, create products which demonstrate their learning, and curate digital portfolios to showcase their accomplishments. Students are expected to submit many of their assignments online. All of these require broadband Internet access.

The District provides robust, ubiquitous Internet access in our schools to support our modern learning environment. However, when students go home at the end of the day, many are not able to access the Internet, or have a slow connection which does not allow them to access the full range of online resources that are used in school.

Students without broadband Internet access are at a disadvantage. This is a widespread problem which is sometimes referred to as the "homework gap" because not all students have sufficient Internet access at home to continue learning after school.

Expanding broadband access in the Town of Dunn would help alleviate this inequity for its students.

The District fully supports the Town of Dunn's application for the Broadband Expansion Grant, because it will help students achieve their academic and career goals and prepare them for a productive future.

Sincerely,

Yon Vanner

Jon Tanner Technology Director

Technology Department

320 North Street Stoughton, WI 53589-1733 (608) 877-5051

June 8, 2017

As our society evolves into the information age, the gap continues to widen in what many refer to as the digital divide. The term digital divide alludes to the social and economic inequality between those who do not have the access or skills to use the same technology within a geographic area. As you can imagine, public schools are faced with this issue as curriculum development quickly migrates from physical textbooks to an online format. In addition, educators see the benefits of creating assignments and projects that are to be completed electronically. As a result of this shift, many students are at a huge disadvantage when they leave our doors and become disconnected at home.

The Town of Dunn is faced with this divide as a result of slow, expensive, and unreliable internet service. The Stoughton Area School District fully supports the Town of Dunn in seeking to expand broadband services to its residents to help close the gap. We believe this project will be an important investment for the Town of Dunn and will have a profound impact on our community.

Sincerely,

Paul Van le He'

Paul Vande Hei Director of Technology Stoughton Area School District (608) 877-5051



McFarland School District

5101 Farwell Street • McFarland, WI 53558-9216 • (608) 838-3169

McFarland Spartans www.mcfarland.k12.wi.us

Superintendent: Andrew Briddell, PhD

June 2, 2016

Wisconsin Public Service Commission

To Whom It May Concern:

In recent years, McFarland School District has experienced increased usage of internet both in school buildings and at home and has moved toward a 1:1 education model in a majority of our grade levels, providing all students with their own technology device. These devices are used in nearly all facets of their education. At home, our students complete homework and assignments on their devices, as well as collaborate on and submit projects through the internet. Reliable and fast internet at a reasonable cost is a must for these students to fully interact with their peers.

We fully support expanding broadband internet service to the Town of Dunn. Internet is an essential part of schooling in the School District of McFarland and having fast, reliable internet access for all of our students would be a great benefit to our community.

Please contact my office at 608-838-4550 with any further questions.

Sincerely,

Andrew Briddell

Andrew Briddell Superintendent

6-8 Indian Mound Middle School 6330 Exchange St (608) 838-8980 9-12 McFarland High School 5103 Farwell St. (608) 838-3166

3-5 Waubesa Intermediate School 5605 Red Oak Trail (608) 838-7667

1-2 McFarland Primary School 6103 Johnson St (608) 838-3115

4K-K Conrad Elvehjem Early Learning Center 6009 Johnson St (608) 838-3146

> McFarland School District does not discriminate on the basis of race, color, religion, national origin, ancestry, creed, pregnancy, marital status, parental status, sexual orientation, sex (including transgender status, change of sex or gender identity), English language proficiency, age, military status or physical, mental, emotional or learning disability in any of its student programs and activities.



June 3, 2016

Dear Wisconsin Public Service Commission,

I am writing in support of expanding broadband internet to the Town of Dunn residents. I am the Director of Senior Outreach Services for the Village of McFarland. We provide outreach and case management services to Town of Dunn seniors over the age of 60, their families and caregivers. The internet has become a valuable tool in accessing and providing outreach services. Having better and faster connection would be an asset to seniors wanting to remain in their homes in a rural setting.

Most of the financial resources we try to secure for individuals are available on line. Applications for Medicaid and Food share are digital. Both Medicare and Social Security has been promoting more services online such as applying for benefits, benefit statements, exploring coverage for health services and billing. Making informed choices regarding Medicare D prescription coverage is possible only on a website. It is no longer considered optional but a requirement.

Senior Outreach Services provides a monthly newsletter listing current resources, activities and educational programs available. Our current email subscriptions are double that of a mailed version. Notices of changes or last minute events along with reminders are done via email. Our Village newsletter is looking at the future of a hard copy vs digital access in an effort to reach more people and be more cost effective. That may be something our department will explore in the next year or two.

Other supports to seniors have changed too as families are no longer living in close proximity. Providing a fast reliable way to interact with loved ones helps reduce isolation and provides families with ways of caregiving from a distance.

Even health care providers are utilizing tele-health to minimize trips to physicians' offices and provide a link to clinical services so people can remain in their own environment for medical services.

Upgrading internet services is critical to everyone but especially to seniors whose quality of life may depend on it.

Sincerely, Lori Andersen Director McFarland Senior Outreach Services

Cc: B. Kollenbroich

5915 Milwaukee St. • P.O. Box 110 • McFarland, WI 53558-0110 • FAX: (608) 838-3619 • www.mcfarland.wi.us

Administration	Community Development	EMS	Fire	Outreach	Police
838-3153	838-3154	838-3152	838-3278	838-7117	838-3151

June 25, 2017

TO:Wisconsin Public Service CommissionFROM:Linda and Megan McIsaac (608) 516-3197 Imcisaac@xyte.comLindinhof LLC4246 Schneider DriveOregon, WI 53575

RE: Internet access for Town of Dunn

Initially, we had contacted Frontier Communications to get internet access for our farm here in the Town of Dunn about 10 miles from the Capitol. For over four years many times we could not access the internet even though we were paying for it. The download was .27 Mbps and the upload .16 Mbps when we could access it. We were paying for 3.0 Mbps. City folks have a 65.0 Mbps. When it worked, it was very slow and you could not see video. After four years of paying for the service and not receiving it, we filed a claim in small claims court. We won and Frontier had to pay back some of our money. We cancelled our phone services with them.

We learned that Frontier had run a fiber optic cable from Chicago, but they selected other areas of Wisconsin to provide the service where there are more customers. The technology (computer boards) that are needed to upgrade our system are only a few miles away sitting in the Frontier Sun Prairie office.

We asked AT&T if they would provide service since they run a fiber optic cable across our driveway. They used the excuse that our home was not in their service area. That law was dropped many years ago.

We did file a complaint with the FCC. AT&T contacted us and said that they could not provide internet access in our area which is not true.

We contacted Leah Linscheid of Channel 3 TV here is Madison about our lack of internet access and she did several a stories on internet access problems. She said that they had more calls on this topic than any other.

For our business we have to have internet access to deposit check remotely, interact with clients, purchase goods, connect with government agencies, and financial institutions.

Our only option is to connect a "hot spot" with our cell phones and purchase boosters. U.S. Cellular is our current provider and they charge us per the amount of data we use. The past month our statement was \$424.30. This month our bill will go over \$500! And that does not include using video. If we wanted to watch video the data amount would cause our bill to be many times more! We do get the 4 GB speed, so we could watch video but it is totally cost prohibited.

When we travel to Europe to purchase horses for resale at our farm, high speed internet access is everywhere and accessible for a nominal fee.

Please approve a solution for access that will be cost effective for our farm and our neighbors.

RECEIVED MAR 08 2017



4548 Schneider Drive Oregon, WI 53575 Ph: 608 835-5572 Fax: 608 835-2964 www.deerparkcenter.org

March 5, 2017

Public Service Commission of Wisconsin 610 North Whitney Way, 2nd Floor Madison, Wisconsin 53705

Dear Sir/Madam:

Mr. Ben Kollenbroich, the Deputy Clerk and Administrative & Land Use Coordinator for the Town of Dunn has informed us of the possibility of the Town of Dunn procuring a grant from the State of Wisconsin to initiate and improve internet service for rural area residents. This is wonderful news. We hope this may come into fruition. Broadband internet access will benefit many people in our community.

Deer Park Buddhist Center, Inc. is a non-profit corporation incorporated in the State of Wisconsin that operates a Buddhist monastery located in the Town of Dunn. Currently six monks reside at the monastery on a permanent basis. While our monks live in accordance to the strict Buddhist religious vows and precepts established by Buddha 2,600 years ago, our monks have on going responsibilities that frequently require extensive communication both domestically and internationally.

Our center provides an established program of spiritual teachings and services to the monastic and lay community from around the greater Madison, Wisconsin area and far beyond. Throughout the year Deer Park attracts and hosts visits from schools throughout the State of Wisconsin as well as from neighboring states. Teachers and their students ranging from grade school levels all the way through college regularly schedule school field trips to Deer Park especially in connection with world religion classes. Additionally, various church groups from different traditions visit Deer Park frequently. Recently, we have also been asked to provide tours of our monastery to nursing home residents. Deer Park Buddhist Centre encourages and hosts interfaith and spiritual gatherings among people of different faiths and backgrounds.

Buddhist teachings and services are offered to the public free of any charge twice every week throughout the year. Each summer, Deer Park offers intensive summer programs that provide college and post graduate level courses on Buddhist philosophical topics that attract students from around the world.



Since we are located on Schneider Drive, surrounded by corn fields and far from any main town centers, our telephone line is our only means of obtaining internet service. It is our understanding that these lines are copper wires similar to the original lines that were first laid down for residents of Schneider Drive long before the internet was made available for use by the general public. When we have events open to the public and courses going on, we experience extremely slow and limited internet service. Indeed, it is not uncommon for the service to become so slow that it is essentially unavailable while classes are in session due to overtaxing the limited band width provided by the telephone lines. This is especially due to the increased use of multiple mobile devices, tablets and computers being used through the phone line at these times. Students go on line to do their research and studies while the courses are in progress, and unfortunately the existing telephone wires are unable to accommodate such a large volume of users due to very limited bandwidth. For example, during a typical four week summer school intensive program of studies, we usually have from 60 to 80 students attending classes five days per week from 10am to 4pm. We customarily offer two summer intensive courses consisting of a four week course offered during the month of July and a two week course offered during the first half of August. Course registrations, study materials and class schedules are all provided to the students via the internet. In addition, during summer courses we frequently have additional five to seven visiting monks and translators temporarily residing at the monastery in addition to our six resident monks who live at the monastery on a permanent basis. During such times access to the telephone internet service is severely limited for the duration of the summer course.

His Holiness the Dalai Lama has visited Deer Park Buddhist Center ten times since Deer Park Buddhist Center established the monastery in the Town of Dunn in 1981. When His Holiness visits Deer Park Buddhist Center, he is accompanied by his own entourage as well as officials from the U.S. State Department. During visits by His Holiness stable and reliable high speed internet service is essential to provide for the communication needs of his entourage.

We have previously raised these concerns with our phone provider. The telephone company informed us that the company is well aware of these issues; however, the company is not willing to invest in these much needed upgrades for residents in rural communities due to the limited number of potential subscribers for high speed broadband internet access.

One the one hand it is essential for a monastery to be located in a quiet setting away from centers of commerce in order to provide a lifestyle for our monks that fosters contemplation and meditation. On the other hand, due to the needs of the monastery to serve the broader community, access to high speed internet service is also an essential need.



We are indeed grateful to the Public Service Commission of Wisconsin and the Town of Dunn for trying to find a possible solution. We understand that our neighbors in the Town of Dunn and surrounding rural communities in Wisconsin are experiencing similar situations. We hope that the Town of Dunn is successful in obtaining this grant. Funding for broadband access in rural communities is an essential need, and will enable the State to make greater progress in improving modern communication for all rural residents.

We appreciate your assistance and consideration on this matter.

Sincerely yours,

Lhundup Sherab President, Deer Park Buddhist Center, Inc.

Cc: Ben Kollenbroich Administrative & Land Use Coordinator/Deputy Clerk Town of Dunn 4156 County Road B, McFarland, WI 53558 July 26, 2017

To the Wisconsin State Public Service Commission,

This letter is in support of the Town of Dunn's application to the Wisconsin State Public Service Commission for funding to bring broadband internet service to the township.

We have been residents of the Town of Dunn for 15 years, and during that time we have been unable to get anything resembling high speed internet. We currently have the only real option, which is wireless broadband through Litewire Communications. I have kept detailed statistics of our speeds for the past ten years and at best, we get a 2.0 Mb download connection. During peak times, it is usually under 1 Mb download and many times completely unusable.

We have an adult child living at home who is enrolled in the UW-Whitewater online degree program, which requires a high speed connection. Most days she has to go to the local library to get usable service, even though we are paying nearly \$70/mo. for our wireless broadband.

Another child is enrolled in an online charter high school, which also requires broadband. She is required to have weekly Skype sessions, which are oftentimes impossible because of our service.

In 2013, I was let go from an "At Home Tech Support" job with Apple, Inc. because our home internet service did not meet their minimum requirements.

Finally, since 1998 I have operated a website design service form my home. Most times I am unable to use my home internet service for large uploads.

As you can see, our children's education and my professional employment have all suffered without broadband internet. Please consider the Town of Dunn's request for funding to bring high speed internet to our township.

Thank you, Patrick J Weeden Tracey A Nelson 6/26/2017

To whom it may concern,

I have been informed that the Town of Dunn is currently applying to receive grant funds for rural broadband internet services. I strongly support these efforts as it has significantly impacted our lives. We were not aware when building our house that internet would not be available and it has been very challenging and inconvenient.

We currently live at 3637 Skytop Rd. in the Town of Dunn and we do not have an internet service or phone service available at our house except for the internet on our cell phones. The only service possible to us is through a satellite provider which is very costly and it significantly limits usage. We had a local internet provider called Litewire attempt to provide us service through their small satellites but could not get adequate signal either. Not having a broadband internet service at our house has impacted our lives in many ways.

We operate a construction business out of our house and not being able to have reliable internet can be very challenging due to the slow speeds of downloading construction plans and large file documents. We currently have to travel to a place with strong internet to make downloads which is very inconvenient and costly.

Our children are also starting school and their education today depends on accessing and utilizing the resources on the web. Their need to have quality internet is growing significantly every year to complete assignments and further their development.

I also travel for work quite often during the weeks and in the past we have always had a security system install at our residence in other towns but since in Dunn we have not been able to get internet service at our new residence we currently do not have a system installed. It would make our entire family feel much more comfortable if we were able have one installed.

In addition, we need the internet to access our health care, insurance and community information as well as connect with family and friends. Living in the country, it is more convenient to purchase goods online and have them delivered but challenging to do now from a cell phone.

Regards,

Travis Meyers <u>Tmeyers@rue-inc.com</u> 608-280-1703

Hi Ben!

I wanted to send you some info on our house, too!

We live at 2714 County Road AB (Corner of Peterson Road and County Road B). We also experience very poor internet speeds. In fact, with a speed test we get 1.3mb download and 384kbps (1/3 of a mb) upload. The latency on that is also really high which doesn't help.

I know when I had contacted Frontier about this, they said it was because the "wires" loop around town and this area is one of the "last stops" so to speak. It's just frustrating because with slow speeds like this, it's hard to be able to provide for the needs of our children who need the internet for their education - and it's hard for me to work from home. I own a digital marketing company on the West Side of Madison and I'd love to be able to work from home, but unfortunately it's not even a remote possibility with the internet speeds the way they are. What's even more frustrating is that the capabilities for higher speed internet run right along County Road AB. For example, Windstream has a Fiber Internet line that runs there, but it's "not for residential access". Charter is about 1/4 of a mile away, but without funds to build to this area they also aren't able to do anything. Wireless hotspots are unreliable and don't get high speed either... so getting high speed internet in our area is so important. Honestly, it's also a safety issue. Many security systems and health monitoring systems are all transmitted online and without reliable and fast access, it's not possible.

By the way...just to give you an idea of how slow it is... Gmail doesn't load at my house. It says my "connection is too slow". :- \langle

Anything you can do to help get some funds to this area through the grant would be awesome. :-)

Thanks!

Nick Ring 2714 County Road AB McFarland, WI 53558 (608) 279-6430 Public Service Commission

28 June 2017

RE: Grant for Town of Dunn

To Whom It May Concern,

Today's business connections are mainly through internet connection. Our business is concrete construction which involves sending estimates and invoices, as well as attached architectural plans and photos. We want to be able to respond quickly and not cause delays and questions about how up to date our business capabilities are by not being able to handle data in a reasonable manner. You can have the latest in computer equipment but if the broadband is too slow or unreliable, then it all is too slow. We believe that a broad band in the Town of Dunn would increase the value of our business.

But also on a personal level, checking your insurance, healthcare charts and communicating with health professionals, financial matters, markets and ordering online and just communicating with family and friends, would be much easier and reliable with broadband.

I hope that you will consider the benefits to our area when deciding who should receive this broadband grant.

Sincerely,

Carol Torgeson Torgeson Concrete LLC 2307 County Road AB McFarland, WI (Town of Dunn) January 3, 2018

WI Public Service Commission 610 Whitney Way Madison, WI 53705

RE: Internet Service in the Town of Dunn

Dear Service Commission,

We have lived in the town of Dunn since moving into our new home in November of 1987. My point is we are long-time residents of the area and have always cherished the rural character and charm of the township. The Land Use Plan that frames the stewardship process over the land has been very effective in limiting urban sprawl into a unique and picturesque environment and serves as a model for other communities across the country. It is no coincidence that we are literally 10 minutes from downtown Madison but enjoy and share the peace and tranquility of this very special natural setting.

We have however struggled with the lack of connectivity associated with the digital age. We manage a business from our home that consists of offering intellectual property through license agreements involving patented products. This requires timely and consistent communications with technical and legal documents on a regular basis. After several experiences with various service providers we have found our best solution is to use the hotspot capability of our cell phones. Although better than other providers, the service is still woefully short of our needs. This is particularly troublesome when we exceed our allotted usage as our current provider slows the speed to less than a crawl.

It is difficult to do most of the activities that are associated with a robust and competitive service provider. Access and connectivity disruptions hinder even the most basic services that are available through the internet.

We respectfully request the Commssion give serious consideration to assisting the Town through a "Grant" or other means to provide its residents with a viable solution to this dilemma.

Sincerely,

Mike McLain 3717 Rivercrest Road McFarland, WI 53558

Ben Kollenbroich

From:	Hopeful Farm Sport Horses <hopefulfarm@gmail.com></hopefulfarm@gmail.com>
Sent:	Monday, June 26, 2017 2:47 PM
To:	Ben Kollenbroich
Subject:	Letter to PSC - broadband in the Town of Dunn.

Public Service Commission To Whom it May Concern,

I am writing to you today as a resident of the Town of Dunn. I have lived here for 15 years, having moved from the city of Madison in 2002.

In the 15 years I have lived in the Town of Dunn, technology has advanced through leaps and bounds. When I moved from Madison, everyone was on a dial up connection. To have a 56K modem in 2002 was the most advance technology.

Now 15 years later, there are a variety of high speed options available to most, including DSL, T1, LTE, and even Fiber Optic.

However, living in the rural Township, we have none of these options. Cable TV doesn't service my home. The fiber that has been run has been buried has not been offered to provide internet. There is no DSL, and no T1 connections. Our "land" telephone service infrastructure is in such a bad state of disrepair that we have not had a land connection in about 5 or more years. At best it was only capable of supporting about a 48k dial up connection when we moved here in 2002.

Our only options are to pay the ridiculous rates that the cellular companies charge, easily \$15 per gigabyte, OR pay for satellite "high speed" internet We opted for the satellite internet. It's awful on a good day. The speed is slow, often below cellular 2G speeds. It is also weather-dependent, on a cloudy or rainy day it often does not work reliably.

Having terrible to no internet has caused a hardship on my family. We cannot work from home. It's difficult to shop or sell items online. I cannot do online banking, or even access my health records online.

I have a few wireless cameras for security as I live on a farm, and we have been robbed, but we find that it does us no good because we cannot broadcast it beyond the house as the poor internet service just does not support this.

I have to go into a nearby town and connect to a coffee shop wifi to do anything more than attempting to download email. Sometimes downloading email is difficult, especially if the email has any sort of attached files.

We cannot afford to pay the absorbent fees that the cellular companies charge for LTE data. At \$15 per gigabyte, and using 25-30 gigabytes of data monthly, the \$350 - 500 it would cost me is too much of a financial burden to bear for my family. And the reception from their towers is often not good as we live between the towers, and are at their farthest reaches for service.

It is incredibly frustrating in 2017 to have SUCH poor internet, living just 20 minutes from the state Capital. There are no financially feasible options. We are too far from the nearest city for DSL or even cable TV coverage. The phone company, Frontier, will not replace their aging infrastructure.

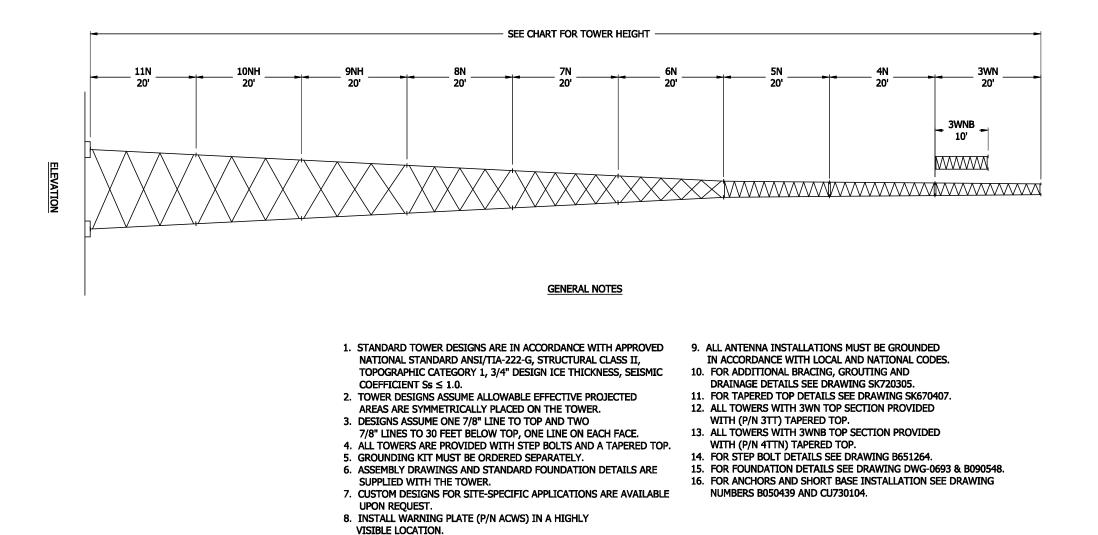
I can see the state capital building in Madison from my home, but my internet connection is no better than it was in 2002.

Please consider supporting the Town of Dunn in improving the connectivity for it's residence. I would be VERY grateful.

Best Wishes,

Stephanie Severn 4595 Mahoney Road McFarland WI 53558 (Town of Dunn)

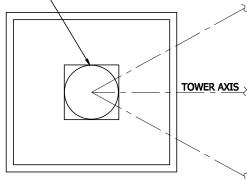
TOWER	TOWER			BASE SECTION	S	EFFECTIVE PROJECTED AREA (SQ. FT.)			
ASSEMBLY NUMBER	HEIGHT (FT)		B 4 6 5	A-BOLTS	FACE	т	OP	30' BELOW TOP	
NOMBER			BASE	12 REQ'D	SPREAD	EXP B	EXP C	EXP B	EXP C
SS040HD90	40	3WN	4N	SB4	2'-2"	41	29	60	40
SS050HD90	50	3WNB	5N	SB5	2'-6"	36	27	60	40
SS060HD90	60	3WN	5N	SB5	2'-6"	35	26	60	40
SS070HD90	70	3WNB	6N62	5/8X42	4'-6 1/4"	32	23	54	38
SS080HD90	80	3WN	6N62	5/8X42	4'-6 1/4"	22	15	37	25
SS090HD90	90	3WNB	7N165	5/8X42	6'-6 3/4"	27	18	46	30
SS100HD90	100	3WN	7N165	5/8X42	6'-6 3/4"	20	13	34	21
SS110HD90	110	3WNB	8N106	5/8X42	8'-6 3/4"	24	10	41	17
SS120HD90	120	3WN	8N106	5/8X42	8'-6 3/4"	18	11	31	18
SS130HD90	130	3WNB	9N82	5/8X42	10'-6 3/4"	21	9	36	15
SS140HD90	140	3WN	9N82	5/8X42	10'-6 3/4	16	10	27	17
SS150HD90	150	3WNB	10N183	3/4X48	12'-7 1/4"	19	11	33	18
SS160HD90	160	3WN	10N183	3/4X48	12'-7 1/4"	15	8	25	14
SS170HD90	170	3WNB	11N332	7/8X60	14'-7 7/8"	18	9	31	15
SS180HD90	180	3WN	11N332	7/8X60	14'-7 7/8"	13	6	21	10

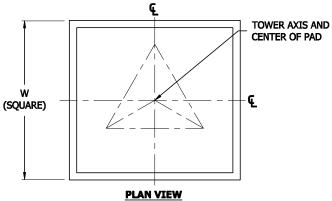


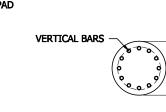
FILE	NO.				
	REVISI	ONS			
REV.	DESCRIPTION		DWN	CHK	APP
	FIXED TABLE				
1			CEJ	JDM	НА
	DATE: 08/08/13				
	RØ				
		RODUCTS			
	PO BO	X 5999			
	PEORIA, IL	61601-59	99		
	TOLL FREE 80	00-727-RC	DHN		
Т	HIS DRAWING IS THE PROPER	TY OF ROHM	IT IS N	OT TO	BE
REPR	ODUCED, COPIED OR TRACED OUR WRITTE	IN WHOLE	OR IN PA	RT WIT	HOUT
	OUK WRITTE	IN CONSENT			
	ERECTION	I PROFI	LE		
H	DSSV REV G 90 M	IPH 3-S	EC, 3	/4" I(CE
			., •	,	-
_			-		
DWI			DATE		12
	CEJ	JDM		6/20/:	Ľ٦
ENG		SHEET #		4	
. -	HA		1 OF	T	
PRJ.	ENG'R:	PRJ. MA	NG'R:		
					4
DRA	WING NO:			RE	v:
	DWG-080)5			1

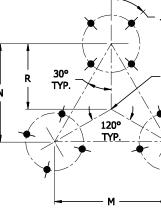
			SI	ELF-SUPP	ORTING	TOWER	STAN	DARD	FOUN	DATIONS	PER ANSI/	TIA-222	-G PRESU	MPTI\	/E CLAY SOI	L			
			ANCHOR	R BOLT DATA						PIER	& PAD				MAT			DRILLED PI	ER
SECTION M	LAYO	UT DIMENS	IONS	A-BOLTS 12- REQ'D	BOLT CIRCLE	PROJ.	D	IMENSIO	NS	VERTICAL	HORIZONTAL		ONCRETE -3 fnds)	w	REQ'D CONCRETE	DIME	NSIONS	VERTICAL	R
	N	R	OR SHORT BASE	DIA. INCHES		D	A	с	BARS	BARS	ROUND PIER	SQUARE PIER		(cu.yds)	D	Y	BARS		
3WN	-	-	-	SB3	3 1/2	-	-	-	-	-	-	-	-	6'-9"	6.8	-	-	-	
4N	-	-	-	SB4	4 1/4	-	-	-	-	-	-	-	-	8'-0"	9.5	-	-	-	
5N	-	-	-	SB5	4 1/4	-	-	-	-	-	-	-	-	8'-9"	11.3	-	-	-	
6N62	4'-6 1/4"	3'-11"	2'-7 5/16"	5/8X42	4 15/16	3 1/2	-	-	-	-	-	-	-	10'-3"	15.6	-	-	-	
7N165	6'-6 3/4"	5'-8 3/16"	3'-9 1/2"	5/8X42	4 15/16	3 1/2	8'-0"	4'-6"	2'-0"	(8) -#6	#6	6.3	6.9	11'-6"	19.6	-	-	-	
8N106	8'-6 3/4"	7'-5"	4'-11 5/16"	5/8X42	4 15/16	3 1/2	8'-0"	5'-0"	2'-0"	(8) - #6	#7	7.3	7.9	14'-3"	30.1	15'-0"	2'-6"	(8) - #8	
9N325/9N82	10'-6 3/4"	9'-1 3/4"	6'-1 3/16"	5/8X42	4 15/16	3 1/2	8'-0"	5'-6"	2'-0"	(8) - #6	#7	8.4	9	16'-0"	37.9	18'-0"	2'-6"	(8) - #8	
10N387/10N183	12'-7 1/4"	10'-11"	7'-3 5/16"	3/4X48	5 21/32	4	8'-6"	5'-6"	2'-0"	(8) - #6	#7	8.6	9.2	18'-3	49.3	20'-0"	2'-6"	(8) - #8	
11N332	14'-7 7/8"	12'-8 5/16"	8'-5 9/16"	7/8/60	7 1/16	5	9'-0"	6'-0"	2'-6"	(8) - #8	#7	11.4	12.6	-	-	22'-0"	2'-6"	(8) - #8	

ROUND OR SQUARE PIER



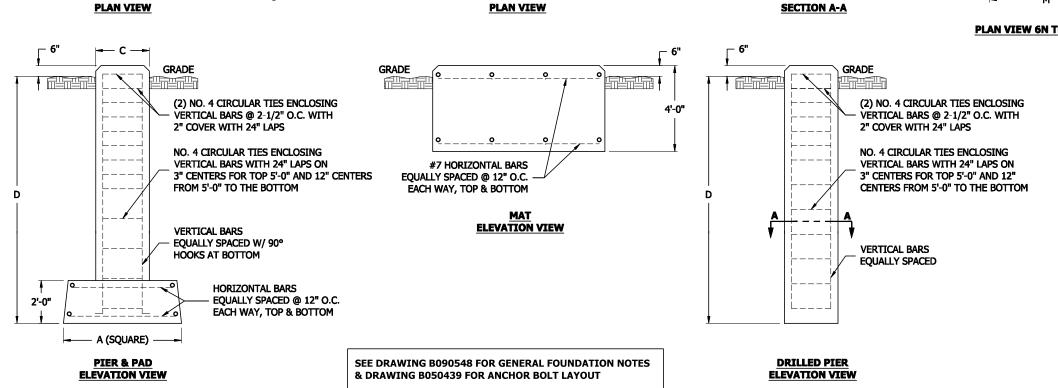






SECTION A-A

PLAN VIEW 6N THRU 11N



	FILE NO.	
	REVISIONS	
	REV. DESCRIPTION DWN CHK	APP
	2 VIEW FOR ANCHORS CEJ JDM	на
REQ'D CONCRETE (cu.yds-3 fnds)	DATE: 01/30/14	
_		
-		
-		
-		
-		
8.4		
10.2		
11.1		
12.3		
45°		
TYP.		
TOWER AXIS		
+-~		
- •		
N		
_		
	I KUHN	
	PRODUCTS	
	PO BOX 5999 PEORIA, IL 61601-5999	
	TOLL FREE 800-727-ROHN	
	THIS DRAWING IS THE PROPERTY OF ROHN. IT IS NOT TO	
	REPRODUCED, COPIED OR TRACED IN WHOLE OR IN PART WI OUR WRITTEN CONSENT.	
	SELF-SUPPORTING TOWER	
	STANDARD FOUNDATIONS	
	ANSI/TIA-222-G	
	DWN: CHK'D: DATE:	
	CEJ CHK'D: DATE: CEJ SM 01/24/	13
	ENG'R: SHEET #:	
	PRJ_ENG'R: PRJ_MANG'R:	
		V:
		:v: 2

STANDARD FOUNDATION NOTES ANSI/TIA-222-G

1. STANDARD FOUNDATION DESIGNS ARE IN ACCORDANCE WITH ANSI/TIA-222-G, "STRUCTURAL STANDARDS FOR STEEL ANTENNA TOWERS AND ANTENNA SUPPORTING STRUCTURES", SECTION 9 AND ANNEX F FOR THE FOLLOWING PRESUMPTIVE CLAY SOIL PARAMETERS:

N (blows/ft)	Ф (deg)	Y (lb/ft3) [kN/m3]	C (psf) [kPa]	Ultimate E (psf [kPa)	Ultimate Skin Friction (psf)	k (pci)	E 50
[blows/m]	(ucg)			Shallow Fnds.	Deep Fnds.	[kPa]	[kN/m3]	
8 [26]	0	110 [17]	1000 [48]	5000 [240]	9000 [431]	500 [24]	150 [41,000]	0.01

- 2. THE PURCHASER MUST VERIFY THAT ACTUAL SITE SOIL PARAMETERS MEET OR EXCEED ANSI/TIA-222-G PRESUMPTIVE CLAY SOIL DESIGN PARAMETERS AND THAT THE PENETRATION AND/OR ZONE OF SEASONAL MOISTURE VARIATION AT THE SITE. FOUNDATION DESIGN MODIFICATIONS MAY BE REQUIRED IN THE EVENT PRESUMPTIVE CLAY SOIL PARAMETERS ARE NOT APPLICABLE FOR THE ACTUAL SUBSURFACE CONDITIONS ENCOUNTERED.
- A SITE-SPECIFIC INVESTIGATION IS REQUIRED FOR CLASS III STRUCTURES IN ACCORDANCE WITH ANSI/TIA-222-G.
- 4. FOUNDATION DESIGNS ASSUME FIELD INSPECTIONS WILL BE PERFORMED BY THE PURCHASER'S REPRESENTATIVE TO VERIFY THAT CONSTRUCTION MATERIALS, INSTALLATION METHODS AND ASSUMED DESIGN PARAMETERS ARE ACCEPTABLE BASED ON THE CONDITIONS EXISTING AT THE SITE.
- 5. WORK SHALL BE IN ACCORDANCE WITH LOCAL CODES, SAFETY REGULATIONS AND UNLESS OTHERWISE NOTED, THE LATEST REVISION OF ACI 318, "BUILDING CODE REQUIREMENTS FOR REINFORCED CONCRETE". PROCEDURES FOR THE PROTECTION OF EXCAVATIONS, EXISTING CONSTRUCTION AND UTILITIES SHALL BE ESTABLISHED PRIOR TO FOUNDATION INSTALLATION.
- 6. CONCRETE MATERIALS SHALL CONFORM TO THE APPROPRIATE STATE REQUIREMENTS FOR EXPOSED STRUCTURAL CONCRETE.
- 7. PROPORTIONS OF CONCRETE MATERIALS SHALL BE SUITABLE FOR THE INSTALLATION METHOD UTILIZED AND SHALL RESULT IN DURABLE CONCRETE FOR RESISTANCE TO LOCAL ANTICIPATED AGGRESSIVE ACTIONS. THE DURABILITY REQUIREMENT OF ACI 318 CHAPTER 4 SHALL BE SATISFIED BASED ON THE CONDITIONS EXPECTED AT THE SITE. AS A MINIMUM, CONCRETE SHALL DEVELOP A MINIMUM COMPRESSIVE STRENGTH OF 4500 PSI (31.0 MPa) IN 28 DAYS.
- 8. MAXIMUM SIZE OF AGGREGATE SHALL NOT EXCEED SIZE SUITABLE FOR INSTALLATION METHOD UTILIZED OR 1/3 CLEAR DISTANCE BEHIND OR BETWEEN REINFORCING. MAXIMUM SIZE MAY BE INCREASED TO 2/3 CLEAR DISTANCE PROVIDED WORKABILITY AND METHODS OF CONSOLIDATION SUCH AS VIBRATING WILL PREVENT HONEYCOMBS OR VOIDS.
- 9. REINFORCEMENT SHALL BE DEFORMED AND CONFORM TO THE REQUIREMENTS OF ASTM A615 GRADE 60 UNLESS OTHERWISE NOTED. SPLICES IN REINFORCEMENT SHALL NOT BE ALLOWED UNLESS OTHERWISE INDICATED.
- 10. REINFORCING CAGES SHALL BE BRACED TO RETAIN PROPER DIMENSIONS DURING HANDLING, THROUGHOUT PLACEMENT OF CONCRETE AND DURING EXTRACTION OF TEMPORARY CASING.
- 11. WELDING IS PROHIBITED ON REINFORCING STEEL AND EMBEDMENTS.

- 12. MINIMUM CONCRETE COVER FOR REINFORCEMENT SHALL BE 3 INCHES (76 mm) UNLESS OTHERWISE NOTED. APPROVED SPACERS SHALL BE USED TO INSURE A 3 INCH (76 mm) MINIMUM COVER ON REINFORCEMENT. CONCRETE COVER FROM TOP OF FOUNDATION TO ENDS OF VERTICAL REINFORCEMENT SHALL NOT EXCEED 3 INCHES (76 mm) NOR BE LESS THAN 2 INCHES (51 mm).
- 13. SPACERS SHALL BE ATTACHED INTERMITTENTLY THROUGHOUT THE ENTIRE LENGTH OF VERTICAL REINFORCING CAGES TO INSURE CONCENTRIC PLACEMENT OF CAGES IN EXCAVATIONS.
- 14. FOUNDATION DESIGNS ASSUME STRUCTURAL BACKFILL TO BE COMPACTED IN 8 INCH (200 mm) MAXIMUM LAYERS TO 95% OF MAXIMUM DRY DENSITY AT OPTIMUM MOISTURE CONTENT IN ACCORDANCE WITH ASTM D698. ADDITIONALLY, STRUCTURAL BACKFILL MUST HAVE A MINIMUM COMPACTED UNIT WEIGHT OF 100 POUNDS PER CUBIC FOOT (16 kN/m3).
- 15. FOUNDATION DESIGNS ASSUME LEVEL GRADE AT THE SITE.
- 16. FOUNDATION INSTALLATION SHALL BE SUPERVISED BY PERSONNEL KNOWLEDGEABLE AND EXPERIENCED WITH THE PROPOSED FOUNDATION TYPE. CONSTRUCTION SHALL BE IN ACCORDANCE WITH GENERALLY ACCEPTED INSTALLATION PRACTICES.
- 17. FOR FOUNDATION AND ANCHOR TOLERANCES SEE DRAWING A810214.
- 18. LOOSE MATERIAL SHALL BE REMOVED FROM BOTTOM OF EXCAVATION PRIOR TO CONCRETE PLACEMENT. SIDES OF EXCAVATION SHALL BE ROUGH AND FREE OF LOOSE CUTTINGS.
- 19. CONCRETE SHALL BE PLACED IN A MANNER THAT WILL PREVENT SEGREGATION OF CONCRETE MATERIALS, INFILTRATION OF WATER OR SOIL AND OTHER OCCURRENCES WHICH MAY DECREASE THE STRENGTH OR DURABILITY OF THE FOUNDATION.
- 20. FREE FALL CONCRETE MAY BE USED PROVIDED FALL IS VERTICAL DOWN WITHOUT HITTING SIDES OF EXCAVATION, FORMWORK, REINFORCING BARS, FORM TIES, CAGE BRACING OR OTHER OBSTRUCTIONS. UNDER NO CIRCUMSTANCES SHALL CONCRETE FALL THROUGH WATER.
- 21. CONCRETE SHALL BE PLACED AGAINST UNDISTURBED SOIL EXCEPT FOR PIERS OR PIER AND PAD FOUNDATIONS. FORMS FOR PIERS SHALL BE REMOVED PRIOR TO PLACING STRUCTURAL BACKFILL.
- 22. CONSTRUCTION JOINTS, IF REQUIRED IN PIER MUST BE AT LEAST 12 INCHES (305 mm) BELOW BOTTOM OF EMBEDMENTS AND MUST BE INTENTIONALLY ROUGHENED TO A FULL AMPLITUDE OF 1/4 INCH (6 mm). FOUNDATION DESIGN ASSUMES NO OTHER CONSTRUCTION JOINTS.
- 23. CASING, IF USED, SHALL NOT BE LEFT IN PLACE. EQUIPMENT, PROCEDURES, AND PROPORTIONS OF CONCRETE MATERIALS SHALL INSURE CONCRETE WILL NOT BE ADVERSELY DISTURBED UPON CASING REMOVAL. DRILLING FLUID, IF USED, SHALL BE FULLY DISPLACED BY CONCRETE AND SHALL NOT BE DETRIMENTAL TO CONCRETE OR SURROUNDING SOIL. CONTAMINATED CONCRETE SHALL BE REMOVED FROM TOP OF FOUNDATION AND REPLACED WITH FRESH CONCRETE.
- 24. TOP OF FOUNDATION SHALL BE SLOPED TO DRAIN WITH A FLOATED FINISHED. EXPOSED EDGES OF CONCRETE SHALL BE CHAMFERED 3/4" X 3/4" (19 mm X 19 mm) MINIMUM.
- 25. FOR ANCHOR BLOCK TYPE FOUNDATIONS, FOR GUYED TOWERS, ADDITIONAL CORROSION PROTECTION MAY BE REQUIRED FOR STEEL GUY ANCHORS IN DIRECT CONTACT WITH SOIL. DESIGN ASSUMES PERIODIC INSPECTIONS WILL BE PERFORMED OVER THE LIFE OF THE STRUCTURE TO DETERMINE IF ADDITIONAL ANCHOR CORROSION PROTECTION MEASURES MUST BE IMPLEMENTED BASED ON OBSERVED SITE-SPECIFIC CONDITIONS.

FILE	NO.				
	REVISI	ONS			
REV.	DESCRIPTION		DWN	СНК	APP
2	REVISED NOTE 7 TO 4500 P	51	JHY	НА	НА
	DATE: 2/10/2014				
1					
1					
1					
1					
 					
1					
Í					
H					
1	RO	HN			
		RODUCTS			
	PO BO				
1	PEORIA, IL	61601-599			
L,	TOLL FREE 80				BE
	ODUCED, COPIED OR TRACED OUR WRITTE	IN WHOLE	OR IN PA		
Γ					
	ANSI/TI	A-222-0	;		
1	STANDARD FOUR	NDATIO	N NC	TES	
			-		
DW	N: CHK'D: FAD	НА	DATE Nov	:: //20/2	.009
ENG	'R:	SHEET #	:		
003	HA ENC'R:	PRJ, MAI	1 OF	1	
PRJ.	ENG'R:	PRJ, MAI	NG R:		
DRA	WING NO:			RE	
	B090548	3			2

FOUNDATION AND ANCHOR TOLERANCES ALL FOUNDATIONS

- 1. CONCRETE DIMENSIONS PLUS OR MINUS 1" (25mm).
- 2. DEPTH OF FOUNDATION PLUS 3" (76mm) OR MINUS 0".
- 3. DRILLED FOUNDATIONS OUT OF PLUMB 1.0 DEGREE.
- 4. REINFORCING STEEL PLACEMENT PER A.C.I. 301.
- 5. PROJECTION OF EMBEDMENTS PLUS OR MINUS 1/8" (3mm).
- 6. VERTICAL EMBEDMENTS OUT OF PLUMB 0.5 DEGREE.

ANCHOR BOLTS

- MAXIMUM DISTANCE FROM CENTERLINE OF ANCHOR BOLTS TO CENTERLINE OF FOUNDATION - 1/24 OF PIER DIAMETER UP TO A MAXIMUM OF 2" (51mm).
- 8. ANCHOR BOLT SPACING 1/16" (2mm).
- 9. ANCHOR BOLT CIRCLE ORIENTATION 0.25 DEGREE.
- 10. ANCHOR BOLT CIRCLE DIAMETER PLUS OR MINUS 1/16" (2mm).

SELF-SUPPORTING TOWERS

11. FACE SPREAD DIMENSION CENTER TO CENTER OF ANCHOR BOLT CIRCLES -PLUS OR MINUS 1/16" (2mm) OR 1/16" (2mm) PER 20 FT. (6m) OF FACE SPREAD.

12. MAXIMUM DIFFERENCE BETWEEN ANY TWO FOUNDATION ELEVATIONS - 1/2" (13mm).

GUYED TOWERS

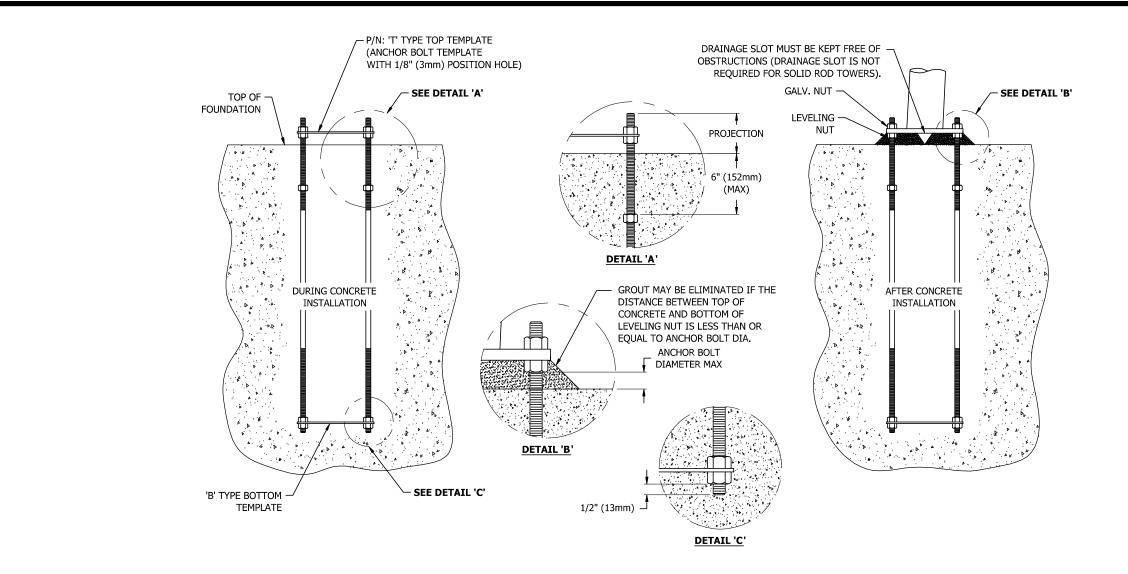
- 13. GUY RADIUS PLUS OR MINUS 5% OF DISTANCE SPECIFIED.
- 14. ANCHOR ELEVATION PLUS OR MINUS 5% OF GUY RADIUS.
- 15. ANCHOR ALIGNMENT (PERPENDICULAR TO GUY RADIUS) 1.0 DEGREE.
- 16. ANCHOR ROD SLOPE PLUS OR MINUS 1.0 DEGREE.
- 17. ANCHOR ROD ALIGNMENT WITH GUY RADIUS PLUS OR MINUS 1.0 DEGREE.
- 18. ANCHOR HEAD OUT OF PLUMB 1.0 DEGREE.
- 19. GUY INITIAL TENSION PLUS OR MINUS 10% OF TENSION SPECIFIED.

NOTE: TOLERANCES IN NOTES 13 AND 14 CAN NOT OCCUR SIMULTANEOUSLY

WARNING!!!

AFTER ANCHOR BOLTS ARE INSTALLED IN CONCRETE HAS TAKEN ITS INITIAL SET, ANCHOR BOLTS MUST NOT BE MOVED, BENT OR REALIGNED IN ANY MANNER. A NUT LOCKING DEVICE MUST BE INSTALLED ON ALL ANCHOR BOLTS.

FILE NO. Standard-SSV									
		REVISI							
REV.		CRIPTION		DWN	СНК	APP			
8	redrawn to Ai	JTOCAD		JDA	JDM	H.A			
	DATE: Jul/17/2	2006							
DV	/G REFEREI	NCE							
 									
_									
Í									
-									
	F	20	HN						
			PRODUCTS						
			IL 61604						
Т	TO HIS DRAWING IS	LL FREE 80				BE			
	ODUCED, COPIEI		IN WHOLE	or in pa					
F	OUNDATIO	on & An	ICHOR 1	folei	RANC	æ			
DWI	N: CSR	CHK'D:	KTL	DATE Sep	: /25/1	987			
ENG	'R:	(K			,, -				
DRA	WING NO:				RE	/:			
	A	810214	4			8			



ANCHOR BOLT INSTALLATION TOLERANCES

- 1. FACE SPREAD DIMENSION CENTER-TO-CENTER OF ANCHOR BOLT CIRCLES - PLUS OR MINUS 1/16" (2mm) OR 1/16"(2mm) PER 20 FT. (6m) OF FACE SPREAD.
- MAXIMUM DIFFERENCE BETWEEN ANY TWO FOUNDATION ELEVATIONS - 1/2" (13mm).
- CONCRETE DIMENSIONS PLUS OR MINUS 1" (25mm). 3.
- DEPTH OF FOUNDATION PLUS 3" (76mm) OR MINUS 0".
- DRILLED FOUNDATIONS OUT OF PLUMB 1.0 DEGREE. 5.
- REINFORCING STEEL PLACEMENT PER A.C.I. 301. 6.
- PROJECTION OF EMBEDMENTS PLUS OR MINUS 1/8" (3mm). 7.
- VERTICAL EMBEDMENTS OUT OF PLUMB -1/2 DEGREE.
- 9. MAXIMUM DISTANCE FROM CENTERLINE OF ANCHOR BOLTS TO CENTERLINE OF FOUNDATION - 1/24 OF PIER DIAMETER UP TO A MAXIMUM OF 2" (50mm).
- 10. ANCHOR BOLT SPACING 1/16" (2mm).
- 11. ANCHOR BOLT CIRCLE ORIENTATION 1/4 DEGREE.
- 12. ANCHOR BOLT CIRCLE DIAMETER PLUS OR MINUS 1/16" (2mm).

!!! WARNING !!!

AFTER ANCHOR BOLTS ARE INSTALLED AND CONCRETE HAS TAKEN ITS INITIAL SET, ANCHOR BOLTS MUST NOT BE MOVED, BENT OR REALIGNED IN ANY MANNER.

ANCHOR BOLT TIGHTENING NOTES

- 1. NUTS, THREADS AND ALL NUT CONTACT SURFACES MUST BE CLEANED AND LUBRICATED AFTER CONCRETE INSTALLATION AND IMMEDIATELY BEFORE INSTALLATION OF LEVELING AND TOP NUTS. NUTS MUST BE FREE TO MOVE THROUGHOUT THE ENTIRE LENGTH OF THE ANCHOR BOLT THREAD PROJECTION.
- 2. AFTER LEVELING THE LEVELING NUTS AND SETTING THE BASE PLATE, TOP NUTS MUST BE INSTALLED IN AN INCREMENTAL STAR TIGHTENING SEQUENCE TO A SNUG TIGHT CONDITION FOLLOWED BY TIGHTENING THE LEVELING NUTS IN A SIMILAR PATTERN TO A SNUG TIGHT CONDITION. SNUG TIGHT IS DEFINED BY THE TIGHTNESS OBTAINED WITH THE EFFORT OF ONE PERSON WITH A 12 INCH NOMINAL LENGTH WRENCH.
- AFTER ALL TOP AND LEVELING NUTS ARE 3. TIGHTENED TO A SNUG TIGHT CONDITION, TOP NUTS SHALL BE FURTHER TIGHTENED IN AN INCREMENTAL STAR PATTERN WITH THE LEVELING NUTS SECURED TO RESULT IN A 1/3 TOP NUT ROTATION FOR ANCHOR BOLTS 1-1/2 INCHES OR LESS IN DIAMETER, OR A 1/6 TOP NUT ROTATION FOR ANCHOR BOLTS GREATER THAN 1-1/2 INCHES IN DIAMETER.

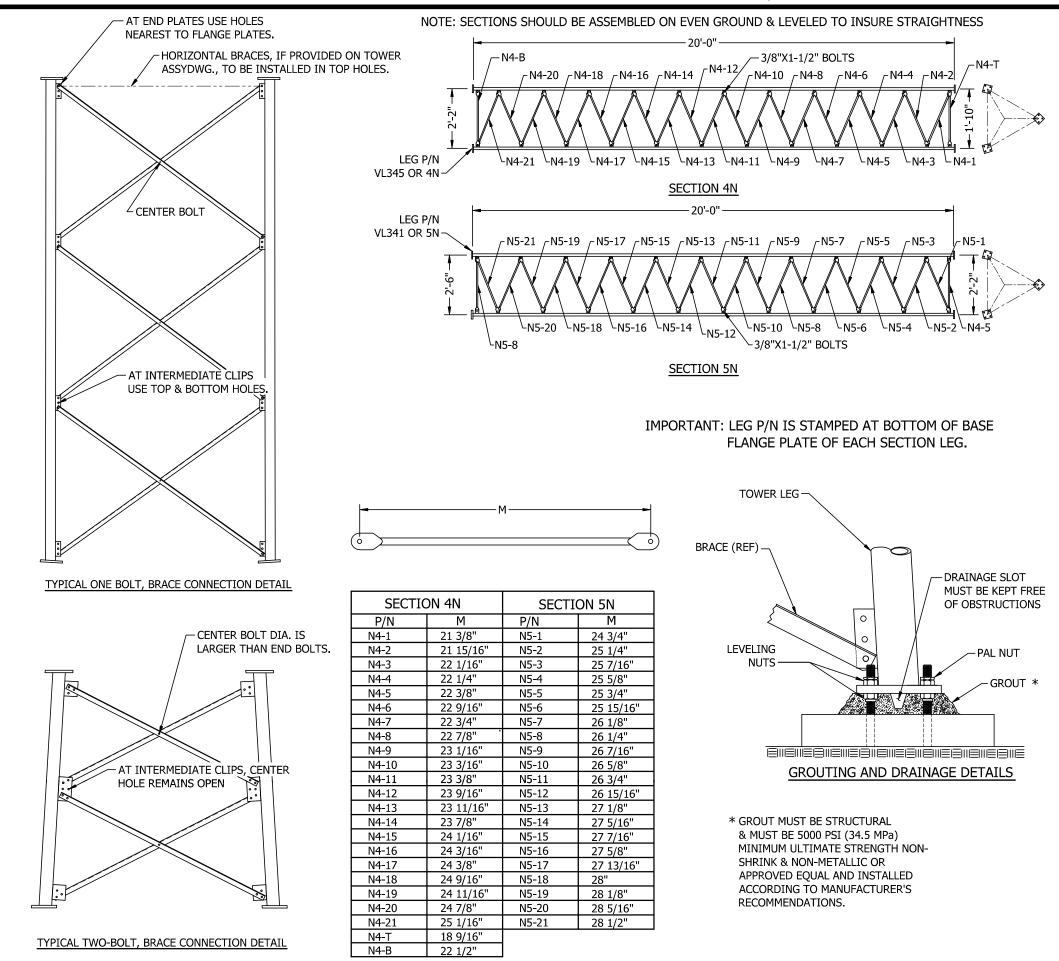
NOTES

- ALL ANCHOR BOLTS MUST MEET OR EXCEED 1. REQUIREMENTS OF A.S.T.M. F1554-S2, S5 GRADE 105.
- 2. GROUT TO BE 5000 PSI MIN. ULTIMATE STRENGTH/7 DAY NON-SHRINKING AND NON-METALLIC.
- 3. SPECIAL CARE MUST BE TAKEN WHEN LIFTING ANCHOR BOLT CLUSTER, IN ORDER TO PREVENT ANCHOR BOLT TEMPLATE DISTORTION.
- 4. ANCHOR BOLT ASSEMBLY MUST BE ADEQUATELY SUPPORTED AND RESTRAINED TO PREVENT MOVEMENT OF THE CLUSTER DURING CONCRETE INSTALLATION.
- IT IS THE RESPONSIBILITY OF THE FOUNDATION 5. CONTRACTOR TO VERIFY THAT THE CORRECT ANCHOR BOLT TEMPLATE AND FOUNDATION SHOWN ON RESPECTIVE SITE DRAWINGS ARE BEING USED.
- 6. IT IS THE RESPONSIBILITY OF THE FOUNDATION DESIGN ENGINEER TO INSURE THAT THE ANCHORAGES PROVIDED ARE COMPATIBLE WITH THE PROPOSED FOUNDATION DESIGNS AND THAT THE CAPACITIES OF THE ANCHORAGES ARE NOT LIMITED BY THE STRENGTH OF THE FOUNDATIONS.

!! WARNING !!

- PRIOR TO PLACING CONCRETE: CHECK THAT THE TEMPLATE
- ANCHOR BOLT CIRCLE MATCHES THE ANCHOR BOLT CIRCLE SHOWN ON THE STRUCTURE DRAWING. CALL ROHN (309)-566-3000 FOR
- ANY DISCREPANCY.

	NO.			
	REVISIONS			
REV.	DESCRIPTION	DWN	СНК	APF
	ADDED DIMENSION TO SHOW PROJECTION			
4	Those of the second sec	CEJ	JDM	HA
	DATE: 01/30/14			
	RAHN			
	Ren			
	PRODUCTS			
	PRODUCTS PO BOX 5999			
	PRODUCTS PO BOX 5999 PEORIA, IL 61601-59	99		
	PRODUCTS PO BOX 5999	99		
	PRODUCTS PO BOX 5999 PEORIA, IL 61601-59 TOLL FREE 800-727-RC HIS DRAWING IS THE PROPERTY OF ROHI	99 DHN		BE
T	PRODUCTS PO BOX 5999 PEORIA, IL 61601-59 TOLL FREE 800-727-RC HIS DRAWING IS THE PROPERTY OF ROHI ODUCED, COPIED OR TRACED IN WHOLE	99 DHN N. IT IS P OR IN PA	NOT TO I	BE
T	PRODUCTS PO BOX 5999 PEORIA, IL 61601-59 TOLL FREE 800-727-RC HIS DRAWING IS THE PROPERTY OF ROHI	99 DHN N. IT IS P OR IN PA	NOT TO I	BE
T REPP	PRODUCTS PO BOX 5999 PEORIA, IL 61601-59 TOLL FREE 800-727-RC HIS DRAWING IS THE PROPERTY OF ROHI ODUCED, COPIED OR TRACED IN WHOLE OUR WRITTEN CONSENT	99 DHN N. IT IS I OR IN PA	ART WIT	ве
REPF	PRODUCTS PO BOX 5999 PEORIA, IL 61601-59 TOLL FREE 800-727-RC HIS DRAWING IS THE PROPERTY OF ROHI ODUCED, COPIED OR TRACED IN WHOLE OUR WRITTEN CONSENT ANCHOR BOLT LAYC	99 DHN OR IN PA OR IN PA	ART WIT	НОИТ
REPF	PRODUCTS PO BOX 5999 PEORIA, IL 61601-59 TOLL FREE 800-727-RC HIS DRAWING IS THE PROPERTY OF ROHI ODUCED, COPIED OR TRACED IN WHOLE OUR WRITTEN CONSENT ANCHOR BOLT LAYC	99 DHN OR IN PA OR IN PA	ART WIT	НОИТ
REPF	PRODUCTS PO BOX 5999 PEORIA, IL 61601-59 TOLL FREE 800-727-RC HIS DRAWING IS THE PROPERTY OF ROHI ODUCED, COPIED OR TRACED IN WHOLE OUR WRITTEN CONSENT	99 DHN OR IN PA OR IN PA	ART WIT	НОИТ
REPF	PRODUCTS PO BOX 5999 PEORIA, IL 61601-59 TOLL FREE 800-727-RC HIS DRAWING IS THE PROPERTY OF ROHI ODUCED, COPIED OR TRACED IN WHOLE OUR WRITTEN CONSENT ANCHOR BOLT LAYC	99 DHN OR IN PA OR IN PA	ART WIT	НОИТ
REPF	PRODUCTS PO BOX 5999 PEORIA, IL 61601-59 TOLL FREE 800-727-RC HIS DRAWING IS THE PROPERTY OF ROHI ODUCED, COPIED OR TRACED IN WHOLE OUR WRITTEN CONSENT ANCHOR BOLT LAYC R 5/8", 3/4", 7/8", & 1" AI	99 DHN OR IN PA OR IN PA	R BO	НОИТ
FO	PRODUCTS PO BOX 5999 PEORIA, IL 61601-59 TOLL FREE 800-727-RC HIS DRAWING IS THE PROPERTY OF ROHI OUR WRITTEN CONSENT OUR WRITTEN CONSENT ANCHOR BOLT LAYC R 5/8", 3/4", 7/8", & 1" AI	99 DHN OR IN PA DUTS NCHO	R BO	
FO	PRODUCTS PO BOX 5999 PEORIA, IL 61601-59 TOLL FREE 800-727-RC HIS DRAWING IS THE PROPERTY OF ROHI OUR WRITTEN CONSENT ANCHOR BOLT LAYC R 5/8", 3/4", 7/8", & 1" AI N: CHK'D: MF CHK'D:	99 DHN OR IN PA DUTS NCHO DATE 0	ART WIT	
FO DW	PRODUCTS PO BOX 5999 PEORIA, IL 61601-59 TOLL FREE 800-727-RC HIS DRAWING IS THE PROPERTY OF ROHI OUR WRITTEN CONSENT ANCHOR BOLT LAYC R 5/8", 3/4", 7/8", & 1" AI N: CHK'D: MF CHK'D:	99 DHN OR IN PA DUTS NCHO DATE 0	R BO :: 9/07/0	
FO DW ENG	PRODUCTS PO BOX 5999 PEORIA, IL 61601-59 TOLL FREE 800-727-RC HIS DRAWING IS THE PROPERTY OF ROHI OUICED, COPIED OR TRACED IN WHOLE OUR WRITTEN CONSENT ANCHOR BOLT LAYC R 5/8", 3/4", 7/8", & 1" AI N: CHK'D: MF CHK'D: KTL 'R: HA	99 DHN IT IS N OR IN PA	R BO :: 9/07/0	
FO DW ENG	PRODUCTS PO BOX 5999 PEORIA, IL 61601-59 TOLL FREE 800-727-RC HIS DRAWING IS THE PROPERTY OF ROHI OUDUCED, COPIED OR TRACED IN WHOLE OUR WRITTEN CONSENT ANCHOR BOLT LAYC R 5/8", 3/4", 7/8", & 1" AI N: CHK'D: MF CHK'D: KTL 'R: CHK'D: SHEET #	99 DHN IT IS N OR IN PA	R BO :: 9/07/0	
FO DW ENG	✓ PRODUCTS PO BOX 5999 PEORIA, IL 61601-59 TOLL FREE 800-727-RC TOLL FREE 800-727-RC HIS DRAWING IS THE PROPERTY OF ROHIODUCED, COPIED OR TRACED IN WHOLE OUR WRITTEN CONSENT ANCHOR BOLT LAYC ANCHOR BOLT LAYC R 5/8", 3/4", 7/8", & 1" AI N: CHK'D: MF KTL 'R: HA ENG'R: PRJ, MA	99 DHN IT IS N OR IN PA	R BO	
FO DW ENG	PRODUCTS PO BOX 5999 PEORIA, IL 61601-59 TOLL FREE 800-727-RC HIS DRAWING IS THE PROPERTY OF ROHI OUICED, COPIED OR TRACED IN WHOLE OUR WRITTEN CONSENT ANCHOR BOLT LAYC R 5/8", 3/4", 7/8", & 1" AI N: CHK'D: MF CHK'D: KTL 'R: HA	99 DHN IT IS N OR IN PA	R BO	

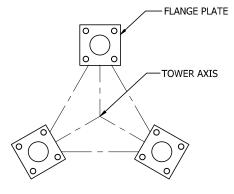


FILE	NO.	Standa	rd-SS∖	/		
		REVISI	ONS			
REV.	DES	CRIPTION		DWN	CHK	APP
	VL341 WAS VL34	6				
8				M.F	JDM	H.A
	DATE: Mar/21/	/2006				
D٧	VG REFEREI	NCE				
Í						
			RODUCTS			
	67	18 WEST I		AD		
	07	PEORIA,				
	TO	LL FREE 80		DHN		
<u> </u>	HIS DRAWING IS					BE
REPR	ODUCED, COPIEL	O OR TRACED	IN WHOLE	or in Pa	ART WIT	HOUT
		OUR WRITTE	IN CONSENT.	•		
Í						
	1	TOWER	PROFILI	Ε		
	GROUTI				TATI	
	0.0011			1		
DW		CHK'D:		DATE		
	O.H		WDU	Mar	/03/1	972
ENG						
	יד	WS				
DRA	WING NO:				RE	V:
Í	Sk	<72030	5			8
	5,		•		1	•

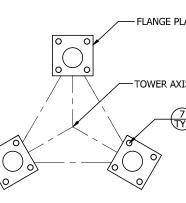
	SECTION ASSEMBLY P/N: 11N332									
			BILL OF MATERIAL							
ITEM	PART NO.	QTY	DESCRIPTION	1						
1	VL2785	2	LEG SSV 9-11N 3STD 20' 6 7BASE	[PIP						
2	VL2785S	1	LEG SSV 9-11N 3STD 20' 6 7BASE	[PIP						
3	N111	6	BRACE DS SS11T L2.5X.19X14.04'	[L 6						
4	N112	6	BRACE DS SS11T L2.5X.19X14.64'	[L 6						
5	N113	6	BRACE DS SS11T L2.5X.19X15.16'	[L 6						
6	210017GA	45	BOLT ASSY 1/2 X 1-1/4 HSB A325	[M1						
7	110163	12	NUT 7/8 (JAM - PAL) HDG	[M2						
8	5/8STEP	16	BOLT ASSY STEP 5/8X7 W/DBN	[M10						

- GENERAL NOTES: 1. LEG PART NUMBER IS STAMPED AT THE BOTTOM OF EACH LEG AND LOCATED AT THE BOTTOM OF THE SECTION FOR PROPER ASSEMBL
- 2. STEP BOLTS ARE PROVIDED ON 1 LEG ONLY.

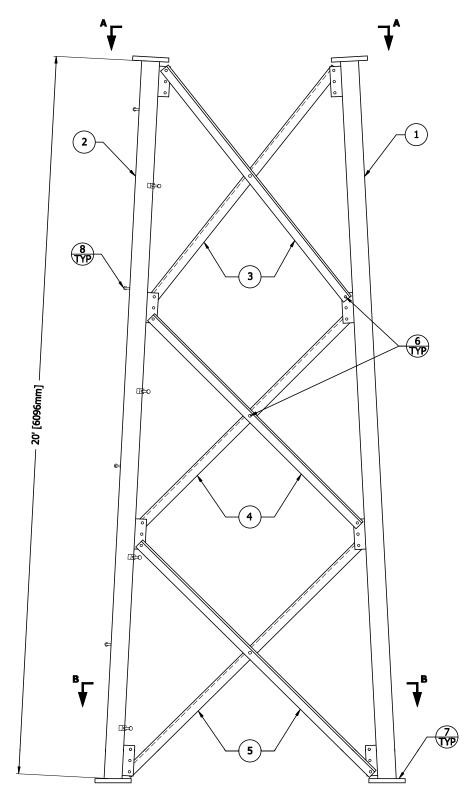
- STEP BOLTS ARE PROVIDED ON TILEG ONLT.
 THIS SECTION IS A BASE SECTION. SEE THE TOWER ASSEMBLY FOF BOLTS. PAL NUTS ARE SUPPLIED FOR THE ANCHOR BOLTS.
 DRAWING IS N.T.S. AND IS FOR ASSEMBLY PURPOSES ONLY.
 NOMINAL METRIC EQUIVALENTS ARE GIVEN FOR REFERENCE ONLY NOT BE SUBSTITUTED FOR THE DESCRIBED SIZES UNLESS OTHERW BY ROHN PRODUCTS.



VIEW A-A



VIEW B-B



ELEVATION VIEW

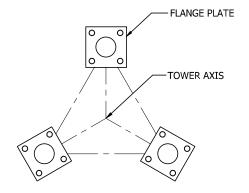
FLANGE	OFFSET	BEVEL	FLANGE PLATE (P/N)	SPREAD
TOP	N/A	N/A	6" X 6" X 3/4" (P/N: 6C)	12'-7 1/4" [3842mm]
BOTTOM	1/4" [6mm]	3 1/3° STD	7" X 7" X 1" (P/N: 7A)	14'-7 7/8" [4467mm]

22	FILE	NO.					
32			REVIS	IONS			
	REV.		SCRIPTION		DWN	СНК	APP
	2	REDRAWN			JHY	JDM	на
PIPE 76mm STD]	2	DATE: Aug/	9/2012		1	JUM	па
PIPE 76mm STD]							
L 64x64x5]							
. 64x64x5]							
_ 64x64x5]							
413x32]							
[M22]							
M16x178]							
AND MUST BE MBLY. FOR ANCHOR							
NLY AND SHALL IERWISE APPROVED							
PLATE							
				PRODUCTS	;		
XIS			PO BC PEORIA, IL OLL FREE 8				
	т	HIS DRAWING					BE
7 YP	REPR	ODUCED, COPI	ED OR TRACEI	D IN WHOLE	OR IN PA	RT WIT	НООТ
			Ection S for S			332	
	DWI	CMH	CHK'D:	KTL SHEET #		: e/23/2	2004
		ENG'R:	HA	PRJ. MA	1 OF NG'R:	1	
	DRA	WING NO:	A04014	<u>ا</u>		RE	
			A04014	4			2

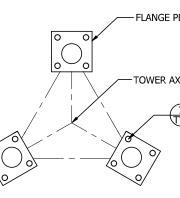
	SECTION ASSEMBLY P/N: 10											
	BILL OF MATERIAL											
ITEM	PART NO.	QTY	DESCRIPTION	4								
1	VL351	2	LEG SSV 9-11N 2.5EH 20' 5 6OF	1								
2	VL351S	1	LEG SSV 9-11N 2.5EH 20' 5 6OF	Τ								
3	N101	6	BRACE DS SS10T L2X.13X12.29'	Τ								
4	N102	6	BRACE DS SS10T L2X.13X12.86'	T								
5	N103	6	BRACE DS SS10T L2X.13X13.35'	1								
6	210017GA	45	BOLT ASSY 1/2 X 1-1/4 HSB A325][
7	210050GA	12	BOLT ASSY 3/4 X 2-3/4 HSB A325	[
8	5/8STEP	16	BOLT ASSY STEP 5/8X7 W/DBN	[

- <u>GENERAL NOTES:</u>
 1. LEG PART NUMBER IS STAMPED AT THE BOTTOM OF EACH LEG ANI LOCATED AT THE BOTTOM OF THE SECTION FOR PROPER ASSEMBLES.
 2. STEP BOLTS ARE PROVIDED ON 1 LEG ONLY.
 2. STEP BOLTS ARE PROVIDED ON ELANCE DI ATES AT THE BOTTOM OF THE SECTION OF THE BOTTOM OF BOTTO

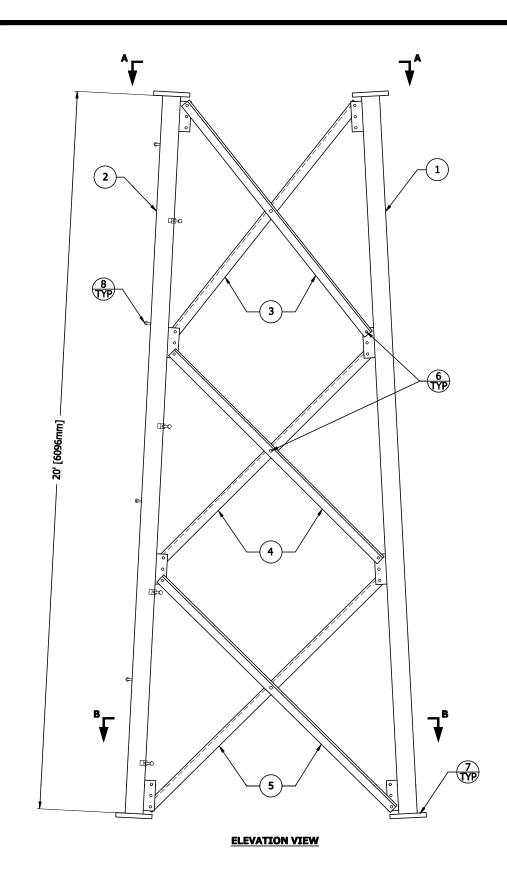
- STEP BOLTS ARE FOR FLANGE PLATES AT THE BOTTOM OF THE
 FLANGE BOLTS ARE FOR FLANGE PLATES AT THE BOTTOM OF THE
 DRAWING IS N.T.S. AND IS FOR ASSEMBLY PURPOSES ONLY.
 NOMINAL METRIC EQUIVALENTS ARE GIVEN FOR REFERENCE ONLY.
 NOT BE SUBSTITUTED FOR THE DESCRIBED SIZES UNLESS OTHER BY ROHN PRODUCTS.



VIEW A-A



VIEW B-B

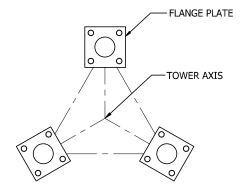


FLANGE **OFFSET** BEVEL FLANGE PLATE (P/N) SPREAD 5" X 5" X 3/4" (P/N: 5C) 10'-6 3/4" [3219mm] TOP N/A N/A N/A 6" X 6" X 3/4" (P/N: 6A) 12'-7 1/4" [3842mm] BOTTOM 1/4" [6mm]

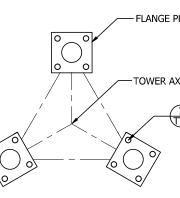
	FILE	NO.				
		REVIS	IONS			
	REV.		N	DWN	CHK	APP
	2	REDRAWN		ЈНҮ	JDM	на
64mm EH]	2	DATE: Aug/9/2012		JUI	ויוענ	ПА
64mm EH]		5,,,,,,,,,,,,,,,,,,,,,,,,,,,,,,,,,,,,,,				
51x3						
51x3]						
51x3]						
32]						
70]						
78]						
UST BE						
CTION.						
ND SHALL						
SE APPROVED						
,						
Ē		RA	HN			
		RĮ	PRODUCTS			
			DX 5999			
		PEORIA, IL	OX 5999 . 61601-599			
		PEORIA, IL TOLL FREE 8	DX 5999 . 61601-599 300-727-RO	HN		BE
	T REPR	PEORIA, IL TOLL FREE & HIS DRAWING IS THE PROPP ODUCED, COPIED OR TRACE	DX 5999 . 61601-599 300-727-RO RTY OF ROHN D IN WHOLE C	HN . IT IS M DR IN PA	IOT TO I RT WIT	BE HOUT
	T REPR	PEORIA, IL TOLL FREE & HIS DRAWING IS THE PROPP ODUCED, COPIED OR TRACE	DX 5999 61601-599 300-727-RO	HN . IT IS M DR IN PA	IOT TO I RT WIT	BE HOUT
	T REPR	PEORIA, IL TOLL FREE & NIS DRAWING IS THE PROPE ODUCED, COPIED OR TRACE OUR WRITT	DX 5999 61601-599 300-727-RO RTY OF ROHN D IN WHOLE O TEN CONSENT.	HN . IT IS M DR IN PA	IOT TO I	BE HOUT
	T REPR	PEORIA, IL TOLL FREE & HIS DRAWING IS THE PROPP IODUCED, COPIED OR TRACE OUR WRITT	DX 5999 . 61601-599 300-727-RO RTY OF ROHN D IN WHOLE (TEN CONSENT. ASSEMB	HN . IT IS M DR IN PA	IOT TO I	BE HOUT
	T REPR	PEORIA, IL TOLL FREE & NIS DRAWING IS THE PROPE ODUCED, COPIED OR TRACE OUR WRITT	DX 5999 . 61601-599 300-727-RO RTY OF ROHN D IN WHOLE (TEN CONSENT. ASSEMB	HN . IT IS M DR IN PA	IOT TO I	BE HOUT
	REPR	PEORIA, II TOLL FREE & HIS DRAWING IS THE PROPE ODUCED, COPIED OR TRACE OUR WRITT SECTION DETAILS FC	DX 5999 . 61601-599 300-727-RO RTY OF ROHN D IN WHOLE (TEN CONSENT. ASSEMB	HN . IT IS M DR IN PA	RT WIT	BE HOUT
	TREPR	PEORIA, IL TOLL FREE & HIS DRAWING IS THE PROPR ODUCED, COPIED OR TRACE OUR WRITT SECTION DETAILS FC	DX 5999 . 61601-599 300-727-RO RTY OF ROHN D IN WHOLE (TEN CONSENT. ASSEMB	HN . IT IS N PR IN PA	RT WIT	HOUT
	REPR	PEORIA, IL TOLL FREE & HIS DRAWING IS THE PROPE ODUCED, COPIED OR TRACE OUR WRITE SECTION DETAILS F(N: AED 'R:	DX 5999 61601-599 300-727-RO RTY OF ROHN D IN WHOLE C EN CONSENT. ASSEMB DR SSV 1 HSK SHEET #	HN . IT IS N DR IN PA LY ONH DATE NO	RT WIT : v/2/19	HOUT
	DWI	PEORIA, IL TOLL FREE & HIS DRAWING IS THE PROPE ODUCED, COPIED OR TRACE OUR WRITE SECTION DETAILS FO N: AED 'R: TWS	DX 5999 61601-599 300-727-RO TY OF ROHN D IN WHOLE C EN CONSENT. ASSEMB DR SSV 1 HSK SHEET #	HN IT IS N IT IS N IN PA LY ONH DATE NO : 1 OF	RT WIT : v/2/19	HOUT
	DWI	PEORIA, IL TOLL FREE & HIS DRAWING IS THE PROPE ODUCED, COPIED OR TRACE OUR WRITE SECTION DETAILS F(N: AED 'R:	DX 5999 61601-599 300-727-RO RTY OF ROHN D IN WHOLE C EN CONSENT. ASSEMB DR SSV 1 HSK SHEET #	HN IT IS N IT IS N IN PA LY ONH DATE NO : 1 OF	RT WIT : v/2/19	HOUT
	DWI ENG PRJ.	PEORIA, IL TOLL FREE & HIS DRAWING IS THE PROPE ODUCED, COPIED OR TRACE OUR WRITE SECTION DETAILS FO N: AED 'R: TWS	DX 5999 61601-599 300-727-RO TY OF ROHN D IN WHOLE C EN CONSENT. ASSEMB DR SSV 1 HSK SHEET #	HN IT IS N IT IS N IN PA LY ONH DATE NO : 1 OF	RT WIT : v/2/19	978

	SECTION ASSEMBLY P/N: 9N											
	BILL OF MATERIAL											
ITEM	EM PART NO. QTY DESCRIPTIO											
1	VL350	2	LEG SSV 9-11N 2.5EH 20' 5 5 S9][
2	VL350S	1	LEG SSV 9-11N 2.5EH 20' 5 5 S9	Τ								
3	N91	6	BRACE DS SS9T L1.75X.13X10.63'	T								
4	N92	6	BRACE DS SS9T L1.75X.13X11.17	Τ								
5	N93	6	BRACE DS SS9T L1.75X.13X11.61'][
6	210017GA	45	BOLT ASSY 1/2 X 1-1/4 HSB A325][
7	210033GA	12	BOLT ASSY 5/8 X 2-1/2 HSB A325]								
8	5/8STEP	16	BOLT ASSY STEP 5/8X7 W/DBN	1								

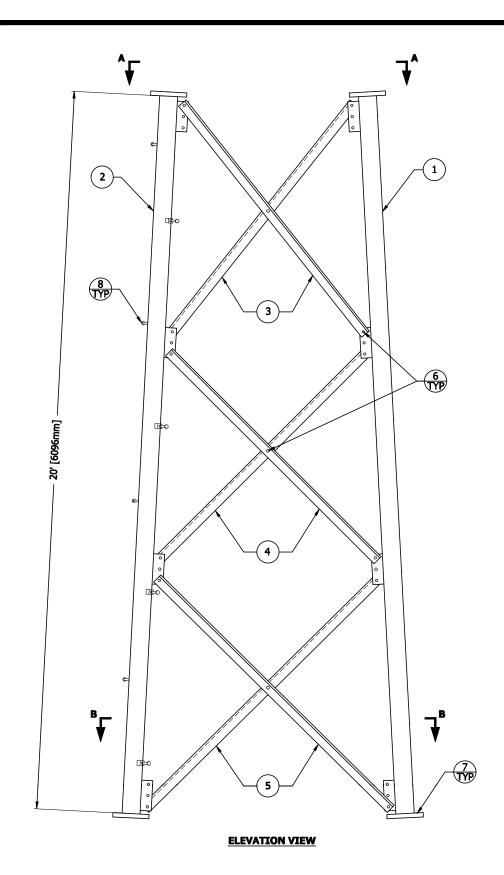
- GENERAL NOTES:
 1. LEG PART NUMBER IS STAMPED AT THE BOTTOM OF EACH LEG AN LOCATED AT THE BOTTOM OF THE SECTION FOR PROPER ASSEMB
 2. STEP BOLTS ARE PROVIDED ON 1 LEG ONLY.
 3. FLANGE BOLTS ARE FOR FLANGE PLATES AT THE BOTTOM OF THE
 4. DRAWING IS N.T.S. AND IS FOR ASSEMBLY PURPOSES ONLY.
 5. NOMINAL METRIC EQUIVALENTS ARE GIVEN FOR REFERENCE ONL' NOT BE SUBSTITUTED FOR THE DESCRIBED SIZES UNLESS OTHER BY ROHN PRODUCTS.



VIEW A-A



VIEW B-B



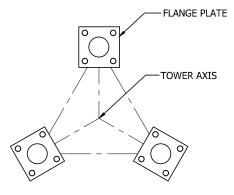
FLANGE	OFFSET	BEVEL	FLANGE PLATE (P/N)	SPREAD
TOP	N/A	N/A	5" X 5" X 3/4" (P/N: 5C)	8'-6 3/4" [2610mm]
BOTTOM	N/A	N/A	5" X 5" X 3/4" (P/N: 5C)	10'-6 3/4" [3219mm]

1	FILE	NO.					
			REVISI	ONS			
	REV.		SCRIPTION		DWN	CHK	APP
		REDRAWN					
E 64mm EH]	4	DATE: Aug/9	0/2012		JHY	JDM	HA
E 64mm EH]		DATE. Aug.	72012				
1x44x3]							
1x44x3]							
1x44x3]							
3x32]							
5x64]							
5x178]							
MUST BE Y.							
ECTION.							
and Shall /Ise approved							
	_						
Ē							
Έ			RØ	HN			
Ē				PRODUCTS			
Ē	F		PO BO	X 5999	20		
E				X 5999 61601-599			
Ē		T(PO BO PEORIA, IL DLL FREE 8 S THE PROPER	X 5999 61601-59 00-727-RC	DHN		
TE .		T	PO BO PEORIA, IL DLL FREE 8 S THE PROPER	X 5999 61601-59 00-727-RC RTY OF ROHM N WHOLE	OHN N. IT IS P OR IN PA		
Έ		T(PO BO PEORIA, IL DLL FREE 8 S THE PROPER	X 5999 61601-59 00-727-RC RTY OF ROHM N WHOLE	OHN N. IT IS P OR IN PA		
Έ.		T(HIS DRAWING I DDUCED, COPI DDUCED, COPI	PO BO PEORIA, IL DLL FREE 8 S THE PROPER D OR TRACED OUR WRITTE	X 5999 61601-599 00-727-RC XTY OF ROHN DIN WHOLE EN CONSENT	DHN N IT IS P DR IN PA		
Έ		T(HIS DRAWING I DDUCED, COPI DDUCED, COPI	PO BO PEORIA, IL DLL FREE 8 S THE PROPER O OR TRACED OUR WRITTE	X 5999 61601-599 00-727-RC XTY OF ROHN DIN WHOLE EN CONSENT	DHN N IT IS P DR IN PA		
ΤΕ ·		T(HIS DRAWING I DDUCED, COPI DDUCED, COPI	PO BO PEORIA, IL DLL FREE 8 S THE PROPER D OR TRACED OUR WRITTE	X 5999 61601-599 00-727-RC XTY OF ROHN DIN WHOLE EN CONSENT	DHN N IT IS P DR IN PA		
ΤΕ ·		T(HIS DRAWING D DDUCED, COPI DDUCED, COPI S DE	PO BO PEORIA, IL DLL FREE 8 S THE PROPER D OR TRACED OUR WRITTE	X 5999 61601-599 00-727-RC XTY OF ROHN DIN WHOLE EN CONSENT	DHN I IT IS I OR IN PA	RT WIT	HOUT
ΤΕ	DWN	T(IIS DRAWING) DOUCED, COPI S DE DE	PO BO PEORIA, IL DLL FREE 8 STHE PROPER ED OR TRACEL OUR WRITTE ECTION A TAILS FO	X 5999 61601-599 00-727-RC TY OF ROHID IN WHOLE 1 N WHOLE 1 WDU	DHN I IT IS I OR IN PA SLY 9NH DATE NOV	NRT WIT	HOUT
Έ	REPRO	T(HIS DRAWING D DDUCED, COPI DDUCED, COPI D D D D D D D D D D D D D D D D D D D	PO BO PEORIA, IL DLL FREE 8 S THE PROPERE D OR TRACEC OUR WRITH ECTION J TAILS FC	X 5999 61601-599 00-727-RC D IN WHOLE IN WHOLE IN CONSENT ASSEME DR SSV	DHN I IT IS N DR IN PA SLY 9NH DATE Nov	: //11/1	HOUT
Έ	REPRC DWN ENG'I	IIS DRAWING OPPI DDUCED, COPI SDUCED, COPI IS AED R: -	PO BO PEORIA, IL DLL FREE 8 STHE PROPER ED OR TRACEL OUR WRITTE ECTION A TAILS FO	X 5999 61601-59 00-727-RC RTY OF ROHN IN WHOLE N CONSENT ASSEME DR SSV 1 WDU SHEET #	DHN N. IT IS N OR IN PA BLY 9NH DATE Nov f: 1 OF	: //11/1	HOUT
E	REPRC DWN ENG'I	T(HIS DRAWING D DDUCED, COPI DDUCED, COPI D D D D D D D D D D D D D D D D D D D	PO BO PEORIA, IL DLL FREE 8 S THE PROPERE D OR TRACEC OUR WRITH ECTION J TAILS FC	X 5999 61601-599 00-727-RC TY OF ROHID IN WHOLE 1 N WHOLE 1 WDU	DHN N. IT IS N OR IN PA BLY 9NH DATE Nov f: 1 OF	: //11/1	HOUT
E	DWN ENG'I PRJ.	IIS DRAWING OPPI DDUCED, COPI SDUCED, COPI IS AED R: -	PO BO PEORIA, IL DLL FREE 8 S THE PROPERE D OR TRACEL OUR WRITH ECTION J TAILS FC	X 5999 61601-59 00-727-RC RTY OF ROHN IN WHOLE N CONSENT ASSEME DR SSV 1 WDU SHEET #	DHN N. IT IS N OR IN PA BLY 9NH DATE Nov f: 1 OF	: //11/1	978

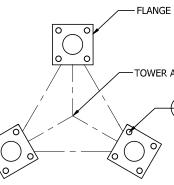
	SECTION ASSEMBLY P/N: 8											
	BILL OF MATERIAL											
ITEM	PART NO.	QTY	DESCRIPTIO	N								
1	VL349	2	LEG SSV 8N 2.5STD 20' 5 5][
2	VL349S	1	LEG SSV 8N 2.5STD 20' 5 5	1								
3	N81	6	BRACE DS SS8T L1.5X.13X7.95'	1								
4	N82	6	BRACE DS SS8T L1.5X.13X8.36'][
5	N83	6	BRACE DS SS8T L1.5X.13X8.79'	1								
6	N84	6	BRACE DS SS8T L1.5X.13X9.11'	1								
7	210017GA	60	BOLT ASSY 1/2 X 1-1/4 HSB A325	1								
8	210033GA	12	BOLT ASSY 5/8 X 2-1/2 HSB A325][
9	5/8STEP	16	BOLT ASSY STEP 5/8X7 W/DBN	1								

- <u>GENERAL NOTES:</u>
 1. LEG PART NUMBER IS STAMPED AT THE BOTTOM OF EACH LEG A LOCATED AT THE BOTTOM OF THE SECTION FOR PROPER ASSEM
 2. STEP BOLTS ARE PROVIDED ON 1 LEG ONLY.

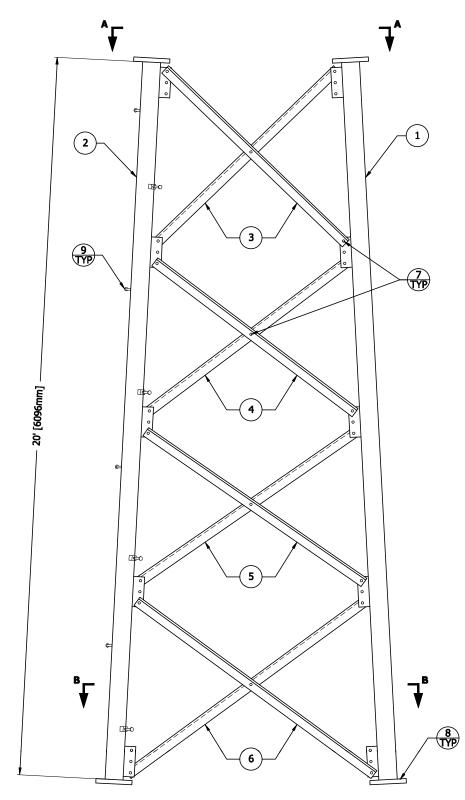
- STEP BOLTS ARE FOR FLANGE PLATES AT THE BOTTOM OF TH
 FLANGE BOLTS ARE FOR FLANGE PLATES AT THE BOTTOM OF TH
 DRAWING IS N.T.S. AND IS FOR ASSEMBLY PURPOSES ONLY.
 NOMINAL METRIC EQUIVALENTS ARE GIVEN FOR REFERENCE ON NOT BE SUBSTITUTED FOR THE DESCRIBED SIZES UNLESS OTHE DY DOLLAR DESCRIPTION BY ROHN PRODUCTS.



VIEW A-A



VIEW B-B



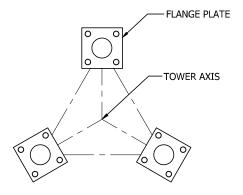
ELEVATION VIEW

FLANGE	OFFSET	BEVEL	FLANGE PLATE (P/N)	SPREAD
TOP	N/A	N/A	5" X 5" X 3/4" (P/N: 5C)	6'-6 3/4" [2000mm]
BOTTOM	N/A	N/A	5" X 5" X 3/4" (P/N: 5C)	8'-6 3/4" [2610mm]

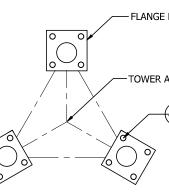
		E NO.		-			
	REV.		REVIS		DWN	СНК	APP
	KLV.	REDRAWN	LISCKIPTION	N	DWIN	CHK	AFF
mm STD]	3				JHY	JDM	НА
mm STD]		DATE: Aug	/9/2012				
x3]							
3]							
x3]							
x3]							
]							
]							
ST BE							
ION.							
SHALL APPROVED							
APPROVED							
			RA	HN			
				PRODUCTS	5		
				X 5999			
		-	PEORIA, IL TOLL FREE 8				
	—		I OLL FREE 8				RF
			PIED OR TRACEL OUR WRITT	D IN WHOLE	OR IN PA		
		9	SECTION	ASSEMF	3LY		
			DETAILS F				
	DWI		CHK'D:		DATE		
		AED	CHK'D:	MDI	Oct	: :/28/1	978
	DWI	AED	CHK'D: TWS	MDI SHEET ;	Oct #:	/28/1	978
	ENG	AED			Oct #: 1 OF	/28/1	978
	ENG PRJ.	AED 5'R: . ENG'R:	TWS	SHEET ;	Oct #: 1 OF	:/28/1 1	
	ENG PRJ.	AED 5'R:	TWS	SHEET ; PRJ. MA	Oct #: 1 OF	/28/1 1 RE	

	SECTION ASSEMBLY P/N: 7N										
	BILL OF MATERIAL										
ITEM	PART NO.	QTY	DESCRIPTIO	N							
1	VL348	2	LEG SSV 6-7N 2STD 20' 5 50FF	[
2	VL348S	1	LEG SSV 6-7N 2STD 20' 5 50FF	[
3	N71	6	BRACE DS SS7T L1.5X.13X5.71']							
4	N72	6	BRACE DS SS7T L1.5X.13X6.03']							
5	N73	6	BRACE DS SS7T L1.5X.13X6.35']							
6	N74	6	BRACE DS SS7T L1.5X.13X6.69'	[
7	N75	6	BRACE DS SS7T L1.5X.13X6.92']							
8	210017GA	75	BOLT ASSY 1/2 X 1-1/4 HSB A325]							
9	210033GA	12	BOLT ASSY 5/8 X 2-1/2 HSB A325]							
10	5/8STEP	16	BOLT ASSY STEP 5/8X7 W/DBN]							

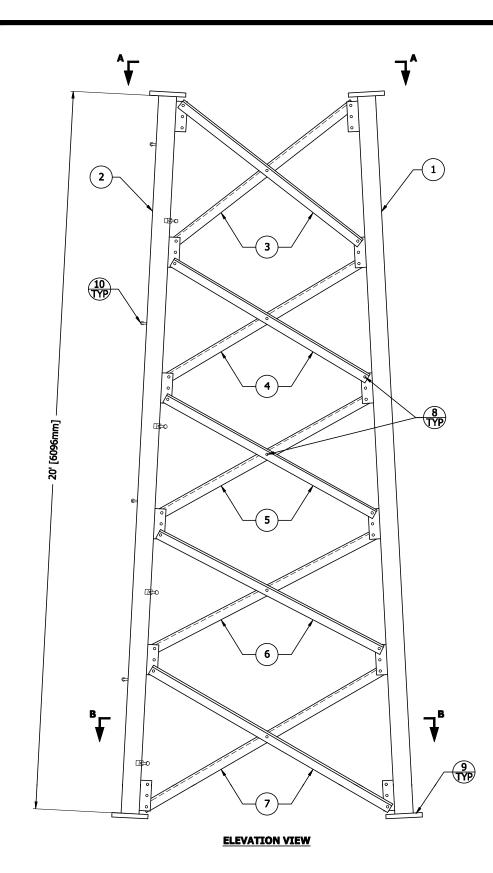
- GENERAL NOTES: 1. LEG PART NUMBER IS STAMPED AT THE BOTTOM OF EACH LEG A LOCATED AT THE BOTTOM OF THE SECTION FOR PROPER ASSEM
- STEP BOLTS ARE PROVIDED ON 1 LEG ONLY.
 FLANGE BOLTS ARE FOR FLANGE PLATES AT THE BOTTOM OF THE
- 4. DRAWING IS N.T.S. AND IS FOR ASSEMBLY PURPOSES ONLY.
- NOMINAL METRIC EQUIVALENTS ARE GIVEN FOR REFERENCE ON NOT BE SUBSTITUTED FOR THE DESCRIBED SIZES UNLESS OTHER BY ROHN PRODUCTS.



VIEW A-A



VIEW B-B

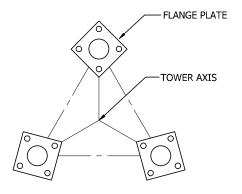


FLANGE	OFFSET	BEVEL	FLANGE PLATE (P/N)	SPREAD
TOP	N/A	N/A	5" X 5" X 3/4" (P/N: 5A)	4'-6 1/4" [1378mm]
BOTTOM	1/4" [6mm]	N/A	5" X 5" X 3/4" (P/N: 5B)	6'-6 3/4" [2000mm]

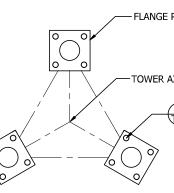
	ET 1 E	NO					
N	FILE	NO.					
-			REVISI	ONS			
	REV.	DES	CRIPTION		DWN	СНК	APP
	3				JHY	JDM	НА
[PIPE 51mm STD]		DATE: Aug/9/2	2012				
[PIPE 51mm STD]							
[L 38x38x3]							
[L 38x38x3]							
[L 38x38x3]							
[L 38x38x3]							
[L 38x38x3]							
[M13x32]							
[M16x64] [M16x178]							
AND MUST BE MBLY.							
HE SECTION.							
NLY AND SHALL IERWISE APPROVED							
							-
	-						_
PLATE							
		ŀ	\mathbf{X}				
				PRODUCTS			
		PF		X 5999 61601-59'	99		
XIS				00-727-RC			
(a)		HIS DRAWING IS ODUCED, COPIED					
AYT AYT	. SEF P			EN CONSENT			
		-					
				ASSEME			
		DE	AILSF	or SSV	7 N		
			CHI/D		D		
	DW	N: AED	CHK'D:	MWD	DATE Se	: p/9/19	978
	ENG	'R:		SHEET #	<i>t</i> :	-	
			.S	D5 - ··	1 OF	1	
	PRJ.	ENG'R:		PRJ. MA	NG'R:		
	DRA	WING NO:				RE	V:
		A	78013	9			3

	S	ECT	ION ASSEMBLY P/N: 6	N
		[BILL OF MATERIAL	
ITEM	PART NO.	QTY	DESCRIPTION	
1	VL347	2	LEG SSV 6N 2STD 20' 45BEV 5	[
2	VL347S	1	LEG SSV 6N 2STD 20' 45BEV 5	[
3	N61	6	BRACE DS SS6T L1.5X.13X4.39'	[[
4	N62	6	BRACE DS SS6T L1.5X.13X4.61'	[
5	N63	6	BRACE DS SS6T L1.5X.13X4.86'	[
6	N64	6	BRACE DS SS6T L1.5X.13X5.14'	[]
7	N65	6	BRACE DS SS6T L1.5X.13X5.28'	[
8	210017GA	75	BOLT ASSY 1/2 X 1-1/4 HSB A325	[
9	210033GA	12	BOLT ASSY 5/8 X 2-1/2 HSB A325	[
10	5/8STEP	16	BOLT ASSY STEP 5/8X7 W/DBN	[

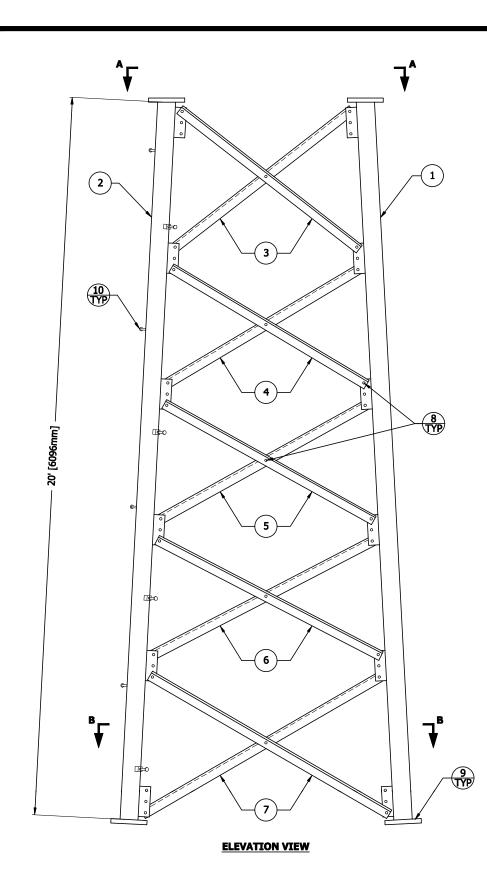
- GENERAL NOTES: 1. LEG PART NUMBER IS STAMPED AT THE BOTTOM OF EACH LEG A LOCATED AT THE BOTTOM OF THE SECTION FOR PROPER ASSEM
- STEP BOLTS ARE PROVIDED ON 1 LEG ONLY.
 FLANGE BOLTS ARE FOR FLANGE PLATES AT THE BOTTOM OF THE
- 4. DRAWING IS N.T.S. AND IS FOR ASSEMBLY PURPOSES ONLY.
- NOMINAL METRIC EQUIVALENTS ARE GIVEN FOR REFERENCE ON NOT BE SUBSTITUTED FOR THE DESCRIBED SIZES UNLESS OTHER BY ROHN PRODUCTS.



VIEW A-A

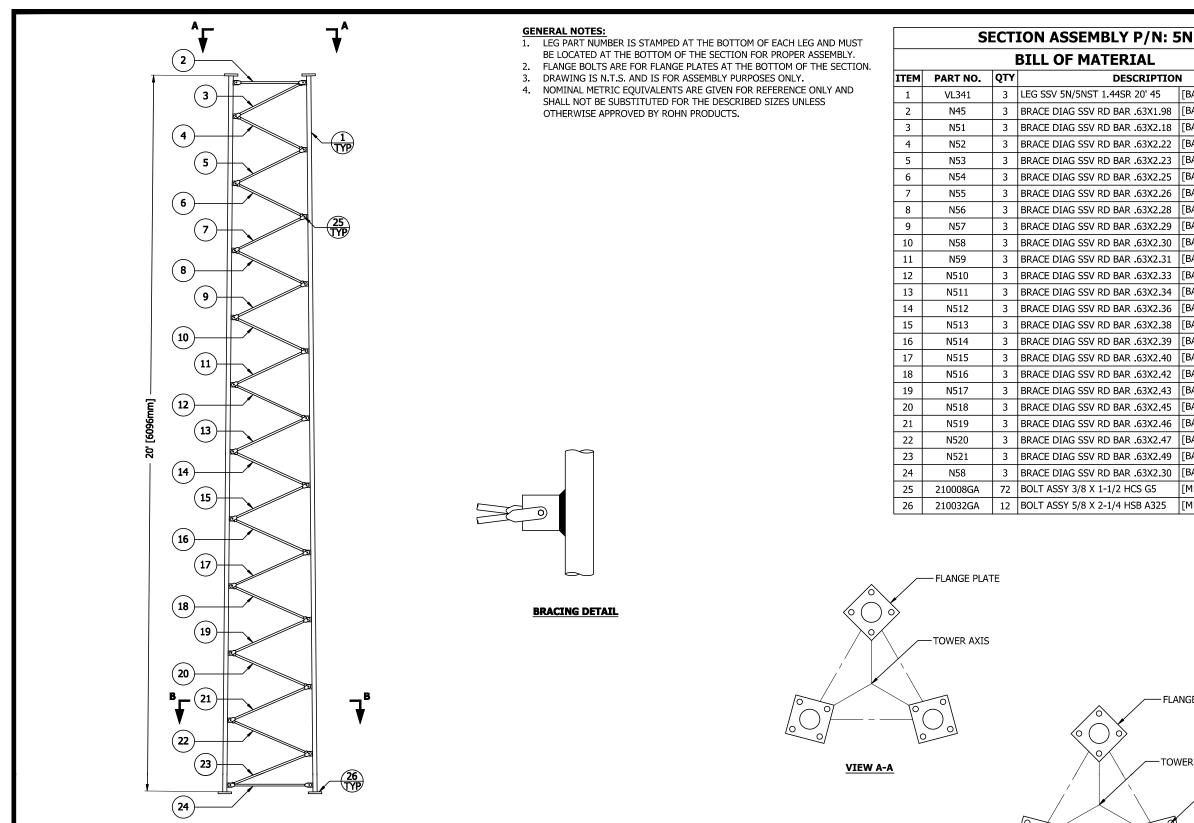


VIEW B-B



FLANGE	OFFSET	BEVEL	FLANGE PLATE (P/N)	SPREAD
TOP	N/A	3 1/3° REV	4 1/2" X 4 1/2" X 5/8" (P/N: VL906)	2'-6" [762mm]
BOTTOM	N/A	N/A	5" X 5" X 3/4" (P/N: 5A)	4'-6 1/4" [1378mm]

	FILE	NO.					
			REVISI				
	REV.	DES REDRAWN	CRIPTION		DWN	СНК	APP
E 51mm STD]	6				ЭНҮ	JDM	НА
E 51mm STD]		DATE: Aug/9/	2012				
Bx38x3]							
3x38x3]							
3x38x3]							
Bx38x3]							
Bx38x3]							
3x32]							
5x64]							
5x178]							
,,,,,,,,,,,,,,,,,,,,,,,,,,,,,,,,,,,,,,,							
MUST BE							
ECTION.							
and shall /Ise approved							
-							
ΓE				HN			
				PRODUCTS			
				X 5999			
			EORIA, IL	61601 - 59			
			LL FREE 8				
1		HIS DRAWING IS	OR TRACED	IN WHOLE	OR IN PA		
			OUR WRITTE	IN CONSENT			
		CE	CTION		a v		
			CTION / TAILS F				
				511 554			
					DATE		
	שעם	N:	CHK'D.				
	DW	N: AED	CHK'D:	WDU	DATE Oct	 t/18/1	978
	DW	AED		WDU SHEET #	Oct	t/18/1	978
	ENG	AED 'R: T	CHK'D: NS	SHEET #	Oct #: 1 OF	t/18/1	978
	ENG	AED			Oct #: 1 OF	t/18/1	978
	ENG PRJ.	AED 'R: T		SHEET #	Oct #: 1 OF	t/18/1	



ELEVATION VIEW

[FLANGE	<u>OFFSET</u>	BEVEL	FLANGE PLATE (P/N)	SPREAD
ſ	TOP	N/A	N/A	4 1/2" X 4 1/2" X 5/8" (P/N: VL901)	2'-2" [660mm]
	BOTTOM	N/A	N/A	4 1/2" X 4 1/2" X 5/8" (P/N: VL901)	2'-6" [762mm]

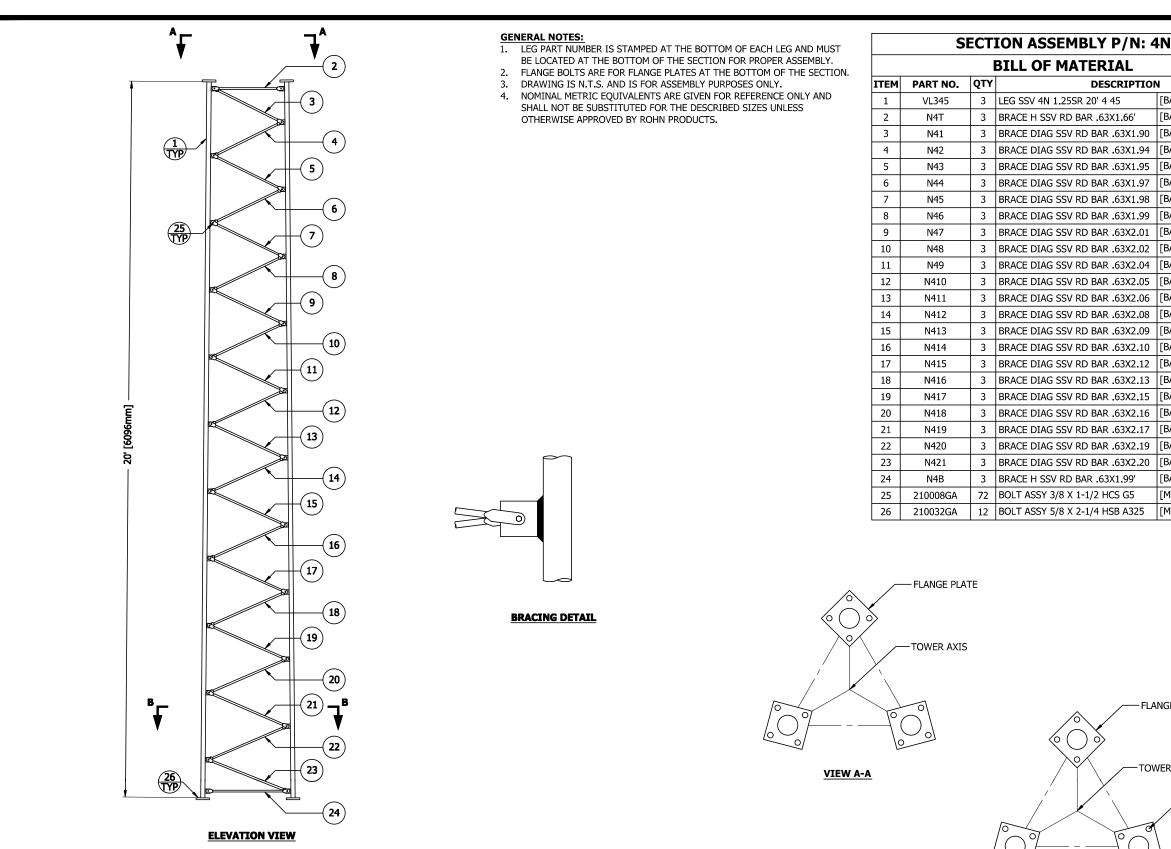
DESCRIPTION

BILL OF MATERIAL

	FLANGE
	TOWER
~	

VIEW B-B

REVISIONS REVISIONS <th< th=""><th>5</th><th>N</th><th>FILE</th><th>NO.</th><th></th><th></th><th></th><th></th></th<>	5	N	FILE	NO.				
Image: State of the state							-	
Image: Section Assembly to the products of the product of	\ <i>P</i>					DWN	CHK	APP
IBAR RND 16mm] IBAR R	Л		5			JHY	JDM	HA
BAR RND 16mm] BAR RN				DATE: Aug/9/2012				
[BAR RND 16mm] [BAR R		2 3						
BAR RND 16mm] [BAR RN								
BAR RND 16mm] [BAR RN								
BAR RND 16mm] [BAR RND 16mm] [M10x38] [M16x57] WER AXIS VER AXIS VER AXIS SECTION ASSEMBLY DETAILS FOR SSV 5N DWN: SHEET #: 10F 1 PRJ, ENGR: PRJ, MANG'R: PRJ, ENGR: PRJ, MANG'R: PRJ, ENGR: PRJ, MANG'R:								
BAR RND 16mm] [BAR RND 16mm] [M10x38] [M16x57] WER AXIS \$								
BAR RND 16mm] BAR RND 16mm] <td< th=""><th></th><th></th><th></th><th></th><th></th><th></th><th></th><th></th></td<>								
BAR RND 16mm] BAR RND 16mm] <td< th=""><th></th><th></th><th></th><th></th><th></th><th></th><th></th><th></th></td<>								
BAR RND 16mm] BAR RND 16mm] <td< th=""><th></th><th></th><th></th><th></th><th></th><th></th><th></th><th></th></td<>								
IBAR RND 16mm] IBAR R								
IBAR RND 16mm] IBAR R								
IBAR RND 16mm] IBAR R								
IBAR RND 16mm] IBAR R								
IBAR RND 16mm] IBAR R								
IBAR RND 16mm] IM10x383 IM10x383 IM16x573 PO BOX 5999 PEORIA, IL 61601-5999 PEORIA,								
Image: Bar RND 16mm] [BAR RND 16mm] [M10x38] [M16x57] PRODUCTS PRODUCTS PO BOX 5999 PEORIA, IL 61601-5999 TOLL FRE 800-722-ROHN THIS DRAWING IS THE PROPERTY OF ROHN, IT IS NOT TO BE REPRODUCED, COPIED OR TRACED IN WHOLE OR IN PART WITHOUT OWN: AED Imat/22/1979 ENGIR: TWS PRJ, ENGIR: PRJ, MANG'R: DRAWING NO: REV:								
[BAR RND 16mm] [M10x38] [M16x57] ANGE PLATE WER AXIS (1)								
IBAR RND 16mm] IM10x38] IM16x57] ANGE PLATE WER AXIS Image: Comparison of the property or Robust Till Software Reproduced, copied on Traces on In Part Without Our WRITTEN CONSENT. Image: Comparison of the property or Robust Till Software Reproduced, copied on Traces on In Part Without Our WRITTEN CONSENT. Image: Chick Discover of the property or Robust Till Software Reproduced, copied on Traces on In Part Without Our WRITTEN CONSENT. Image: Chick Discover of the property or Robust Till Software Reproduced Copied on Traces on In Part Without Our WRITTEN CONSENT. Image: Chick Discover of the property or Robust Till Software Reproduced Copied on Traces on In Part Without Our WRITTEN CONSENT. Image: Chick Discover of the property or Robust Till Software Reproduced Copied on Traces on In Part Without Our WRITTEN CONSENT. Image: Chick Discover Or Robust Till Discover								
BAR RND 16mm] [BAR RND 16mm] [BAR RND 16mm] [BAR RND 16mm] [M10x38] [M16x57] ANGE PLATE WER AXIS 20 20 20 20 20 21 26 26 27 28 29 20 20 20 21 22 23 24 25 26 26 27 28 29 20 20 21 22 23 24 25 26 26 27 28 29 20 20 21 22 23 24 25 26 26								
[BAR RND 16mm] [BAR RND 16mm] [M10x38] [M16x57] ANGE PLATE WER AXIS 20 THIS DRAWING IS THE PROPERTY OF ROMN. IT IS NOT TO BE REPRODUCED, COPIED OR TRACED IN WHOLE OR IN PART WITHOUT OUR WRITTEN CONSENT. WER AXIS 20 THIS DRAWING IS THE PROPERTY OF ROMN. IT IS NOT TO BE REPRODUCED, COPIED OR TRACED IN WHOLE OR IN PART WITHOUT OUR WRITTEN CONSENT. DWN: AED LOF 1 PRJ, ENG'R: PRJ, MANG'R:								
IBAR RND 16mm] [BAR RND 16mm] [M10x38] [M16x57] ANGE PLATE WER AXIS 26 Image: Section Assembly Detrails For SSV 5N DWN: AED CHK'D: JD DWN: AED CHK'D: JD DATE: Mar/22/1979 ENG'R: TWS SHEET #: 1 OF 1 PRJ, ENG'R: DRAWING NO:								
[BAR RND 16mm] [M10x38] [M16x57] ANGE PLATE PO BOX 5999 PEORLA, IL 61601-5999 TOLL FREE 800-727-ROHN THIS DRAWING IS THE PROPERTY OF ROHN, IT IS NOT TO BE REPRODUCED, COPIED OR TRACED IN WHOLE OR IN PART WITHOUT OUR WRITTEN CONSENT. O Image: Section Assembly Detrails For SSV 5N DWN: CHK'D: Image: Sheet #: TWS PRJ, ENG'R: DRAWING NO:								
ANGE PLATE WER AXIS Constant in the property of problem of the property of the p								
ANGE PLATE IMI6x57 ANGE PLATE WER AXIS Constrained by the property of point, it is not to be reproduced, copied of the property of point, it is not to be reproduced, copied of the property of point, it is not to be reproduced, copied of the property of point, it is not to be reproduced, copied of the property of point, it is not to be reproduced, copied of the property of point, it is not to be reproduced. Copied of the property of point, it is not to be reproduced, copied of the property of point and the property of point. WER AXIS Copied of the property of point is not to be reproduced to a point of the property of point. Diverse and the property of point of the property of point of the property of point. Diverse and the property of point of the property of point of the property of point. End of the property of point of the property of point of the property of point. Diverse and the property of point of the property of point of the property of point. End of the property of point of the property of point of the property of point. Diverse and the property of point of the property of point of the property of point. End of the property of point of the property of point of the property of the property of point of the property of point. End of the property of point of the property of point of the property of th								
ANGE PLATE WER AXIS			-					
ANGE PLATE PO BOX 5999 PEORIA, IL 61601-5999 TOLL FREE 800-727-ROHN THIS DRAWING IS THE PROPERTY OF ROHN. IT IS NOT TO BE REPRODUCED, COPIED OR TRACED IN WHOLE OR IN PART WITHOUT OUR WRITTEN CONSENT.								
REPRODUCED, COPIED OR TRACED IN WHOLE OR IN PART WITHOUT OUR WRITTEN CONSENT.	A	NGE PLATE		PO BO PEORIA, IL	X 5999 61601-599			
Z6 SECTION ASSEMBLY DETAILS FOR SSV 5N DWN: AED AED CHK'D: JD Mar/22/1979 ENG'R: TWS TWS 1 OF 1 PRJ, ENG'R: PRJ, MANG'R: DRAWING NO: REV:	w	/ER AXIS		ODUCED, COPIED OR TRACED	IN WHOLE C			
AED JD Mar/22/1979 ENG'R: TWS SHEET #: 1 OF 1 PRJ, ENG'R: PRJ, MANG'R: DRAWING NO: REV:	3	26 [YP						
ENG'R: SHEET #: TWS 1 OF 1 PRJ. ENG'R: PRJ. MANG'R: DRAWING NO: REV:	~)	DW					970
PRJ. ENG'R: PRJ. MANG'R: DRAWING NO: REV:	-		ENG	'R:	SHEET #	:		515
			PRJ.				Ŧ	
A790119 5			DRA	WING NO:			RE	/ :
					9			



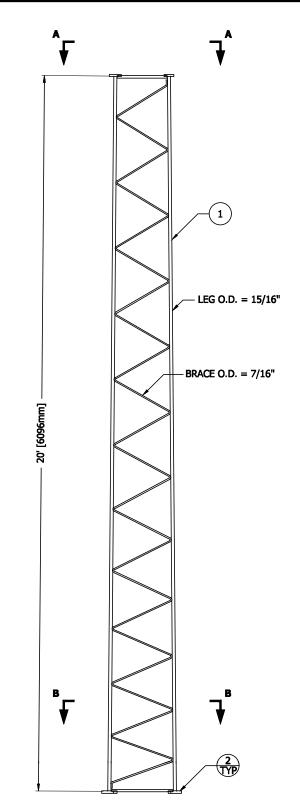
FLANGE	OFFSET	BEVEL	FLANGE PLATE (P/N)	SPREAD
TOP	N/A	N/A	4" X 4" X 1/2" (P/N: 4A)	1'-10" [559mm]
BOTTOM	N/A	N/A	4 1/2" X 4 1/2" X 5/8" (P/N: 45A)	2'-2" [660mm]

VIEW B-B

DESCRIPTION

_		FILE	NO.					
N: 4	N	L		DEVIC	ONC			
		REV.	DES	REVISI CRIPTION		DWN	СНК	APP
TION	ı		REDRAWN					
	[BAR RND 32mm SR]	4	DATE: Aug/9/2	2012		JHY	JDM	HA
1	[BAR RND 16mm]	┢──	DATE: AUG/9/	2012				
.90	[BAR RND 16mm]	1						
94	[BAR RND 16mm]	Í						
95	[BAR RND 16mm]	Í						
.97	[BAR RND 16mm]	1						
.98	[BAR RND 16mm]	1						
.99	[BAR RND 16mm]	Í						
2.01	[BAR RND 16mm]	Í						
2.02	[BAR RND 16mm]	1						
2.04	[BAR RND 16mm]	1						
2.05	[BAR RND 16mm]	Í						
2.06	[BAR RND 16mm]	Í						
2.08	[BAR RND 16mm]	1						
2.09	[BAR RND 16mm]	1						
2.10	[BAR RND 16mm]							
2.12	[BAR RND 16mm]	┢──						
2.13	[BAR RND 16mm]	1						
2.15	[BAR RND 16mm]	Í						
2.16	[BAR RND 16mm]	1						
2.17	[BAR RND 16mm]	1						
2.19	[BAR RND 16mm]	1						
2.20	[BAR RND 16mm]	1						
'	[BAR RND 16mm]	1						
25	[M10x38]	L						
25	[M16x57]	ĺ						
		1						
		1						
		Í						
		1						
		Í						
		Í						
		⊢						
		Í						
		1						
– FI Δ	NGE PLATE	1			PRODUCTS			
I LA		Í	PF		X 5999 61601-599	99		
		1			00-727-RC			
			HIS DRAWING IS ODUCED, COPIED					
-том	/ER AXIS	KEPR			EN CONSENT.		usi VVII	
		1						
	26	1			ASSEMB			
		1	DE	IAILSF	OR SSV	4N		
-01		<u> </u>				-		
\mathcal{L}_{c}		DWI	N: AED	CHK'D:	RAM	DATE Mar	: 7/17/1	979
		ENG			SHEET #		, , 1	
			T١	NS		1 OF :	1	
		PRJ.	ENG'R:		PRJ. MAI	NG'R:		
		DRA	WING NO:				RE	/ :
				79011	0			4
		1		_				





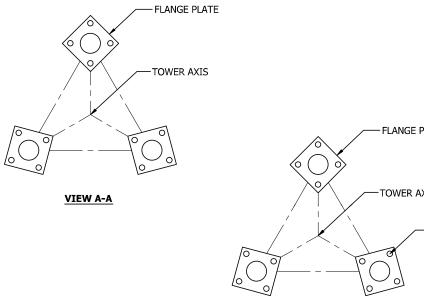
ELEVATION VIEW

	FLANGE	OFFSET	BEVEL	FLANGE PLATE (P/N)	SPREAD
	ТОР	N/A	1/2° REV	3" X 3" X 3/8" (P/N: 3A)	1'-6" [457mm]
	BOTTOM	N/A	1/2° STD	4" X 4" X 1/2" (P/N: 4C)	1'10" [559mm]

		SE	CTI	ON ASSEMBLY P/N: 3	WN
				BILL OF MATERIAL	
[ITEM	PART NO.	QTY	DESCRIPTIO	N
	1	VS3	1	SECTION 20' 3WN WELDED HDG	
	2	210020GA	12	BOLT ASSY 1/2 X 2 HSB A325	[M13x51]

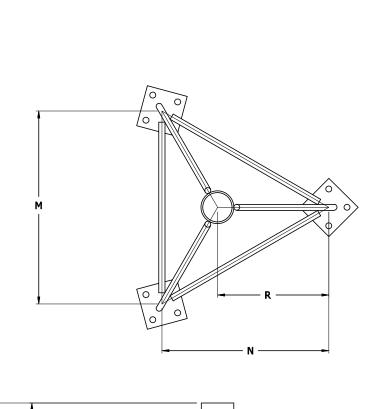
- GENERAL NOTES:
 1. LEG PART NUMBER IS STAMPED AT THE BOTTOM OF EACH LEG AND MUST BE LOCATED AT THE BOTTOM OF THE SECTION FOR PROPER ASSEMBLY.
 2. FLANGE BOLTS ARE FOR FLANGE PLATES AT THE BOTTOM OF THE SECTION.

- DRAWING IS N.T.S. AND IS FOR ASSEMBLY PURPOSES ONLY.
 NOMINAL METRIC EQUIVALENTS ARE GIVEN FOR REFERENCE ONLY AND SHALL NOT BE SUBSTITUTED FOR THE DESCRIBED SIZES UNLESS OTHERWISE APPROVED BY ROHN PRODUCTS.



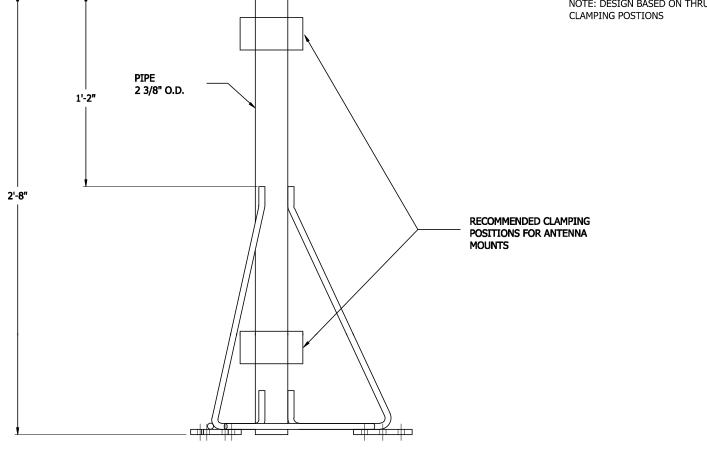
VIEW B-B

TE T		E NO.			
TE REV DESCRIPTION DWN CHK APP 6 DATE: 0d/30/2012 JHY JDM HA 6 DATE: 0d/30/2012 JHY JDM HA 0 DATE: 0d/30/2012 JHY JDM HA 0 DATE: 0d/30/2012 JHY JDM HA 0 DATE: 0d/30/2012 JHY JDM HA 10 DATE: 0d/30/2012 JHY JDM HA 10 DATE: 0d/30/2012 JHY JDM HA 10 DATE: DOWN: DOWN			IC		_
6 REDRAWN JHY JDM HA 6 DATE: 0:0(730/2012 JHY JDM HA 7 DATE: 0:0(730/2012 JHY JDM HA 10 DATE: 0:0(730/2012 JHY JDM HA 11 DATE: 0:0(730/2012 JHY JDM HA 11 DATE: 0:0(730/2012 JHY JDM HA 11 DECOMPOSITION CONCENTRATION OF CONCENTRATION OF CONCENTRATION OF CONCENTRATION OF CONCENTRATION OF CONCENTRATION OF CONCENTRATION	RE			VN CHK	APP
TE T	<u>KL</u>				
TE	6		١L	MDL YI	НА
TE PO BOX 5999 PEORIA, IL 61601-5999 TOLL FREE 800-727-ROHN THIS DRAWING IS THE PROPERTY OF ROHN. IT IS NOT TO BE REPRODUCED, COPIED OR TRACED IN WHOLE OR IN PART WITHOUT OUR WRITTEN CONSENT. SECTION ASSEMBLY DETAILS FOR SSV 3WN DWN: AED CHK'D: DATE: Mar/14/1979 ENG'R: SHEET #: 1 OF 1 PRJ, ENG'R: PRJ, MANG'R: DRAWING NO: REV:		DATE: Oct/30/2012			
TE PO BOX 5999 PEORIA, IL 61601-5999 TOLL FREE 800-727-ROHN THIS DRAWING IS THE PROPERTY OF ROHN. IT IS NOT TO BE REPRODUCED, COPIED OR TRACED IN WHOLE OR IN PART WITHOUT OUR WRITTEN CONSENT. SECTION ASSEMBLY DETAILS FOR SSV 3WN DWN: AED CHK'D: DATE: Mar/14/1979 ENG'R: SHEET #: 1 OF 1 PRJ, ENG'R: PRJ, MANG'R: DRAWING NO: REV:					
TE PO BOX 5999 PEORIA, IL 61601-5999 TOLL FREE 800-727-ROHN THIS DRAWING IS THE PROPERTY OF ROHN. IT IS NOT TO BE REPRODUCED, COPIED OR TRACED IN WHOLE OR IN PART WITHOUT OUR WRITTEN CONSENT. SECTION ASSEMBLY DETAILS FOR SSV 3WN DWN: AED CHK'D: DATE: Mar/14/1979 ENG'R: SHEET #: 1 OF 1 PRJ, ENG'R: PRJ, MANG'R: DRAWING NO: REV:					
TE PO BOX 5999 PEORIA, IL 61601-5999 TOLL FREE 800-727-ROHN THIS DRAWING IS THE PROPERTY OF ROHN. IT IS NOT TO BE REPRODUCED, COPIED OR TRACED IN WHOLE OR IN PART WITHOUT OUR WRITTEN CONSENT. SECTION ASSEMBLY DETAILS FOR SSV 3WN DWN: AED CHK'D: DATE: Mar/14/1979 ENG'R: SHEET #: 1 OF 1 PRJ, ENG'R: PRJ, MANG'R: DRAWING NO: REV:					
TE PO BOX 5999 PEORIA, IL 61601-5999 TOLL FREE 800-727-ROHN THIS DRAWING IS THE PROPERTY OF ROHN. IT IS NOT TO BE REPRODUCED, COPIED OR TRACED IN WHOLE OR IN PART WITHOUT OUR WRITTEN CONSENT. SECTION ASSEMBLY DETAILS FOR SSV 3WN DWN: AED CHK'D: DATE: Mar/14/1979 ENG'R: SHEET #: 1 OF 1 PRJ, ENG'R: PRJ, MANG'R: DRAWING NO: REV:					
TE PO BOX 5999 PEORIA, IL 61601-5999 TOLL FREE 800-727-ROHN THIS DRAWING IS THE PROPERTY OF ROHN. IT IS NOT TO BE REPRODUCED, COPIED OR TRACED IN WHOLE OR IN PART WITHOUT OUR WRITTEN CONSENT. SECTION ASSEMBLY DETAILS FOR SSV 3WN DWN: AED CHK'D: DATE: Mar/14/1979 ENG'R: SHEET #: 1 OF 1 PRJ, ENG'R: PRJ, MANG'R: DRAWING NO: REV:					
TE PO BOX 5999 PEORIA, IL 61601-5999 TOLL FREE 800-727-ROHN THIS DRAWING IS THE PROPERTY OF ROHN. IT IS NOT TO BE REPRODUCED, COPIED OR TRACED IN WHOLE OR IN PART WITHOUT OUR WRITTEN CONSENT. SECTION ASSEMBLY DETAILS FOR SSV 3WN DWN: AED CHK'D: DATE: Mar/14/1979 ENG'R: SHEET #: 1 OF 1 PRJ, ENG'R: PRJ, MANG'R: DRAWING NO: REV:					
TE PO BOX 5999 PEORIA, IL 61601-5999 TOLL FREE 800-727-ROHN THIS DRAWING IS THE PROPERTY OF ROHN. IT IS NOT TO BE REPRODUCED, COPIED OR TRACED IN WHOLE OR IN PART WITHOUT OUR WRITTEN CONSENT. SECTION ASSEMBLY DETAILS FOR SSV 3WN DWN: AED CHK'D: DATE: Mar/14/1979 ENG'R: SHEET #: 1 OF 1 PRJ, ENG'R: PRJ, MANG'R: DRAWING NO: REV:					
TE PO BOX 5999 PEORIA, IL 61601-5999 TOLL FREE 800-727-ROHN THIS DRAWING IS THE PROPERTY OF ROHN. IT IS NOT TO BE REPRODUCED, COPIED OR TRACED IN WHOLE OR IN PART WITHOUT OUR WRITTEN CONSENT. SECTION ASSEMBLY DETAILS FOR SSV 3WN DWN: AED CHK'D: DATE: Mar/14/1979 ENG'R: SHEET #: 1 OF 1 PRJ, ENG'R: PRJ, MANG'R: DRAWING NO: REV:					
TE PO BOX 5999 PEORIA, IL 61601-5999 TOLL FREE 800-727-ROHN THIS DRAWING IS THE PROPERTY OF ROHN. IT IS NOT TO BE REPRODUCED, COPIED OR TRACED IN WHOLE OR IN PART WITHOUT OUR WRITTEN CONSENT. SECTION ASSEMBLY DETAILS FOR SSV 3WN DWN: AED CHK'D: DATE: Mar/14/1979 ENG'R: SHEET #: 1 OF 1 PRJ, ENG'R: PRJ, MANG'R: DRAWING NO: REV:					
TE PO BOX 5999 PEORIA, IL 61601-5999 TOLL FREE 800-727-ROHN THIS DRAWING IS THE PROPERTY OF ROHN. IT IS NOT TO BE REPRODUCED, COPIED OR TRACED IN WHOLE OR IN PART WITHOUT OUR WRITTEN CONSENT. SECTION ASSEMBLY DETAILS FOR SSV 3WN DWN: AED CHK'D: DATE: Mar/14/1979 ENG'R: SHEET #: 1 OF 1 PRJ, ENG'R: PRJ, MANG'R: DRAWING NO: REV:					
TE PO BOX 5999 PEORIA, IL 61601-5999 TOLL FREE 800-727-ROHN THIS DRAWING IS THE PROPERTY OF ROHN. IT IS NOT TO BE REPRODUCED, COPIED OR TRACED IN WHOLE OR IN PART WITHOUT OUR WRITTEN CONSENT. SECTION ASSEMBLY DETAILS FOR SSV 3WN DWN: AED CHK'D: DATE: Mar/14/1979 ENG'R: SHEET #: 1 OF 1 PRJ, ENG'R: PRJ, MANG'R: DRAWING NO: REV:					
TE PO BOX 5999 PEORIA, IL 61601-5999 TOLL FREE 800-727-ROHN THIS DRAWING IS THE PROPERTY OF ROHN. IT IS NOT TO BE REPRODUCED, COPIED OR TRACED IN WHOLE OR IN PART WITHOUT OUR WRITTEN CONSENT. SECTION ASSEMBLY DETAILS FOR SSV 3WN DWN: AED CHK'D: DATE: Mar/14/1979 ENG'R: SHEET #: 1 OF 1 PRJ, ENG'R: PRJ, MANG'R: DRAWING NO: REV:					
TE PO BOX 5999 PEORIA, IL 61601-5999 TOLL FREE 800-727-ROHN THIS DRAWING IS THE PROPERTY OF ROHN. IT IS NOT TO BE REPRODUCED, COPIED OR TRACED IN WHOLE OR IN PART WITHOUT OUR WRITTEN CONSENT. SECTION ASSEMBLY DETAILS FOR SSV 3WN DWN: AED CHK'D: DATE: Mar/14/1979 ENG'R: SHEET #: 1 OF 1 PRJ, ENG'R: PRJ, MANG'R: DRAWING NO: REV:					
TE PO BOX 5999 PEORIA, IL 61601-5999 TOLL FREE 800-727-ROHN THIS DRAWING IS THE PROPERTY OF ROHN. IT IS NOT TO BE REPRODUCED, COPIED OR TRACED IN WHOLE OR IN PART WITHOUT OUR WRITTEN CONSENT. SECTION ASSEMBLY DETAILS FOR SSV 3WN DWN: AED CHK'D: DATE: Mar/14/1979 ENG'R: SHEET #: 1 OF 1 PRJ, ENG'R: PRJ, MANG'R: DRAWING NO: REV:					
TE PRODUCTS PO BOX 5999 PEORIA, IL 61601-5999 TOLL FREE 800-727-ROHN THIS DRAWING IS THE PROPERTY OF ROHN. IT IS NOT TO BE REPRODUCED, COPIED OR TRACED IN WHOLE OR IN PART WITHOUT OUR WRITTEN CONSENT. SECTION ASSEMBLY DETAILS FOR SSV 3WN DWN: AED CHK'D: DATE: Mar/14/1979 ENG'R: SHEET #: 1 OF 1 PRJ, ENG'R: PRJ, MANG'R: DRAWING NO: REV:					
TE PRODUCTS PO BOX 5999 PEORIA, IL 61601-5999 TOLL FREE 800-727-ROHN THIS DRAWING IS THE PROPERTY OF ROHN. IT IS NOT TO BE REPRODUCED, COPIED OR TRACED IN WHOLE OR IN PART WITHOUT OUR WRITTEN CONSENT. SECTION ASSEMBLY DETAILS FOR SSV 3WN DWN: AED CHK'D: DATE: Mar/14/1979 ENG'R: SHEET #: 1 OF 1 PRJ, ENG'R: PRJ, MANG'R: DRAWING NO: REV:					
TE PRODUCTS PO BOX 5999 PEORIA, IL 61601-5999 TOLL FREE 800-727-ROHN THIS DRAWING IS THE PROPERTY OF ROHN. IT IS NOT TO BE REPRODUCED, COPIED OR TRACED IN WHOLE OR IN PART WITHOUT OUR WRITTEN CONSENT.					
TE PRODUCTS PO BOX 5999 PEORIA, IL 61601-5999 TOLL FREE 800-727-ROHN THIS DRAWING IS THE PROPERTY OF ROHN. IT IS NOT TO BE REPRODUCED, COPIED OR TRACED IN WHOLE OR IN PART WITHOUT OUR WRITTEN CONSENT.					
Image: Constraint of the product is product of the property of rohm. It is not to be reproduced, copied or traced in whole or impart without our written consent. Image: Chick of the product is product is product in the product of the product is product in the product of the produ	L_				
Image: Constraint of the product is product of the property of rohm. It is not to be reproduced, copied or traced in whole or impart without our written consent. Image: Chick of the product is product is product in the product of the product is product in the product of the produ					
Image: Constraint of the product is product of the property of rohm. It is not to be reproduced, copied or traced in whole or impart without our written consent. Image: Chick of the product is product is product in the product of the product is product in the product of the produ					
Image: Constraint of the product is product of the property of rohm. It is not to be reproduced, copied or traced in whole or impart without our written consent. Image: Chick of the product is product is product in the product of the product is product in the product of the produ					
Image: Constraint of the product is product of the property of rohm. It is not to be reproduced, copied or traced in whole or impart without our written consent. Image: Chick of the product is product is product in the product of the product is product in the product of the produ					
Image: Constraint of the product is product of the property of rohm. It is not to be reproduced, copied or traced in whole or impart without our written consent. Image: Chick of the product is product is product in the product of the product is product in the product of the produ					
Image: Constraint of the product is product of the property of rohm. It is not to be reproduced, copied or traced in whole or impart without our written consent. Image: Chick of the product is product is product in the product of the product is product in the product of the produ					
Image: Constraint of the product is product of the property of rohm. It is not to be reproduced, copied or traced in whole or impart without our written consent. Image: Chick of the product is product is product in the product of the product is product in the product of the produ					
Image: Constraint of the product is product of the property of rohm. It is not to be reproduced, copied or traced in whole or impart without our written consent. Image: Chick of the product is product is product in the product of the product is product in the product of the produ					
Image: Constraint of the product is product of the property of rohm. It is not to be reproduced, copied or traced in whole or impart without our written consent. Image: Chick of the product is product is product in the product of the product is product in the product of the produ					
Image: Constraint of the product is product of the property of rohm. It is not to be reproduced, copied or traced in whole or impart without our written consent. Image: Chick of the product is product is product in the product of the product is product in the product of the produ					
TE PRODUCTS PO BOX 5999 PEORIA, IL 61601-5999 TOLL FREE 800-727-ROHN THIS DRAWING IS THE PROPERTY OF ROHN. IT IS NOT TO BE REPRODUCED, COPIED OR TRACED IN WHOLE OR IN PART WITHOUT OUR WRITTEN CONSENT.	l l l l l l l l l l l l l l l l l l l				
TE PRODUCTS PO BOX 5999 PEORIA, IL 61601-5999 TOLL FREE 800-727-ROHN THIS DRAWING IS THE PROPERTY OF ROHN. IT IS NOT TO BE REPRODUCED, COPIED OR TRACED IN WHOLE OR IN PART WITHOUT OUR WRITTEN CONSENT.					
Image: Constraint of the product is product of the property of rohm. It is not to be reproduced, copied or traced in whole or impart without our written consent. Image: Chick of the product is product is product in the product of the product is product in the product of the produ					
TE PRODUCTS PO BOX 5999 PEORIA, IL 61601-5999 TOLL FREE 800-727-ROHN THIS DRAWING IS THE PROPERTY OF ROHN. IT IS NOT TO BE REPRODUCED, COPIED OR TRACED IN WHOLE OR IN PART WITHOUT OUR WRITTEN CONSENT.					
TE PRODUCTS PO BOX 5999 PEORIA, IL 61601-5999 TOLL FREE 800-727-ROHN THIS DRAWING IS THE PROPERTY OF ROHN. IT IS NOT TO BE REPRODUCED, COPIED OR TRACED IN WHOLE OR IN PART WITHOUT OUR WRITTEN CONSENT.					
TE PRODUCTS PO BOX 5999 PEORIA, IL 61601-5999 TOLL FREE 800-727-ROHN THIS DRAWING IS THE PROPERTY OF ROHN. IT IS NOT TO BE REPRODUCED, COPIED OR TRACED IN WHOLE OR IN PART WITHOUT OUR WRITTEN CONSENT.					
Image: Constraint of the product is product of the property of rohm. It is not to be reproduced, copied or traced in whole or impart without our written consent. Image: Chick of the product is product is product in the product of the product is product in the product of the produ					
Image: Constraint of the product is product of the property of rohm. It is not to be reproduced, copied or traced in whole or impart without our written consent. Image: Chick of the product is product is product in the product of the product is product in the product of the produ					
Image: Construction of the product is product is product is product is product is product is producted in the property of rohm. It is not to be reproduced, copied on traced in whole or impart without our written consent. Image: Chick of the product is product in the property of rohm. It is not to be reproduced, copied on traced in whole or impart without our written consent. Image: Chick of the product is product in the property of rohm. It is not to be reproduced, copied on traced in whole or impart without our written consent. Image: Chick of the product is product in the property of rohm. It is not to be reproduced in the product of the product of the product our written consent. Image: Chick of the product is product in the product of the p					
Image: Constraint of the product is product of the property of rohm. It is not to be reproduced, copied or traced in whole or impart without our written consent. Image: Chick of the product is product is product in the product of the product is product in the product of the produ					
Image: Construction of the product is product is product is product is product is product is producted in the property of rohm. It is not to be reproduced, copied on traced in whole or impart without our written consent. Image: Chick of the product is product in the property of rohm. It is not to be reproduced, copied on traced in whole or impart without our written consent. Image: Chick of the product is product in the property of rohm. It is not to be reproduced, copied on traced in whole or impart without our written consent. Image: Chick of the product is product in the property of rohm. It is not to be reproduced in the product of the product of the product our written consent. Image: Chick of the product is product in the product of the p					
Image: Construction of the product is product is product is product is product is product is producted in the property of rohm. It is not to be reproduced, copied on traced in whole or impart without our written consent. Image: Chick of the product is product in the property of rohm. It is not to be reproduced, copied on traced in whole or impart without our written consent. Image: Chick of the product is product in the property of rohm. It is not to be reproduced, copied on traced in whole or impart without our written consent. Image: Chick of the product is product in the property of rohm. It is not to be reproduced in the product of the product of the product our written consent. Image: Chick of the product is product in the product of the p					
Image: Constraint of the product is product of the property of rohm. It is not to be reproduced, copied or traced in whole or impart without our written consent. Image: Chick of the product is product is product in the product of the product is product in the product of the produ					
Image: Construction of the product is product is product is product is product is product is producted in the property of rohm. It is not to be reproduced, copied on traced in whole or impart without our written consent. Image: Chick of the product is product in the property of rohm. It is not to be reproduced, copied on traced in whole or impart without our written consent. Image: Chick of the product is product in the property of rohm. It is not to be reproduced, copied on traced in whole or impart without our written consent. Image: Chick of the product is product in the property of rohm. It is not to be reproduced in the product of the product of the product our written consent. Image: Chick of the product is product in the product of the p		RM	N		
PC BOX 5999 PEORIA, IL 61601-5999 TOLL FREE 800-727-ROHN THIS DRAWING IS THE PROPERTY OF ROHN, IT IS NOT TO BE REPRODUCED, COPIED OR TRACED IN WHOLE OR IN PART WITHOUT OUR WRITTEN CONSENT. SECTION ASSEMBLY DETAILS FOR SSV 3WN DWN: CHK'D: AED RAM DWN: AED RAM Mar/14/1979 ENG'R: SHEET #: TWS 1 OF 1 PRJ, ENG'R: PRJ, MANG'R: DRAWING NO: REV:					
PEO BUX 3999 PEORIA, IL 61601-5999 TOLL FREE 800-727-ROHN THIS DRAWING IS THE PROPERTY OF ROHN, IT IS NOT TO BE REPRODUCED, COPIED OR TRACED IN WHOLE OR IN PART WITHOUT OUR WRITTEN CONSENT. OWN: DWN: AED CHK'D: RAM DWN: AED CHK'D: RAM DATE: Mar/14/1979 ENG'R: TWS 1 OF 1 PRJ, ENG'R: DRAWING NO:	re I				
TOLL FREE 800-727-ROHN THIS DRAWING IS THE PROPERTY OF ROHN. IT IS NOT TO BE REPRODUCED, COPIED OR TRACED IN WHOLE OR IN PART WITHOUT OUR WRITTEN CONSENT. SECTION ASSEMBLY DETAILS FOR SSV 3WN DWN: AED CHK'D: MARM DATE: Mar/14/1979 ENG'R: PRJ, ENG'R: PRJ, MANG'R: DRAWING NO:					
2 THIS DRAWING IS THE PROPERTY OF ROHN, IT IS NOT TO BE REPRODUCED, COPIED OR TRACED IN WHOLE OR IN PART WITHOUT OUR WRITTEN CONSENT. 2 SECTION ASSEMBLY DETAILS FOR SSV 3WN DWN: CHK'D: AED CHK'D: RAM DATE: Mar/14/1979 ENG'R: SHEET #: TWS 1 OF 1 PRJ, ENG'R: PRJ, MANG'R: DRAWING NO: REV:				I	
Image: Section assembly details for ssv 3wn Image: Section assembly details for ssv 3wn Image: Dwn: AED CHK'D: RAM AED CHK'D: RAM Image: Dwn: AED CHK'D: RAM					
OUR WRITTEN CONSENT. SECTION ASSEMBLY DETAILS FOR SSV 3WN DWN: CHK'D: AED CHK'D: RAM DATE: Mar/14/1979 ENG'R: TWS PRJ, ENG'R: PRJ, MANG'R: DRAWING NO: REV:	RF	THIS DRAWING IS THE PROPERTY PRODUCED, COPIED OR TRACED IN	OF ROHN. IT	IS NOT TO	BE HOUT
DETAILS FOR SSV 3WN DWN: CHK'D: DATE: AED CHK'D: Mar/14/1979 ENG'R: TWS SHEET #: 1 OF 1 PRJ, ENG'R: PRJ, MANG'R: DRAWING NO: REV:	NLI	OUR WRITTEN C	CONSENT.		
DETAILS FOR SSV 3WN DWN: CHK'D: DATE: AED CHK'D: Mar/14/1979 ENG'R: TWS SHEET #: 1 OF 1 PRJ, ENG'R: PRJ, MANG'R: DRAWING NO: REV:					
DETAILS FOR SSV 3WN DWN: CHK'D: DATE: AED CHK'D: Mar/14/1979 ENG'R: TWS SHEET #: 1 OF 1 PRJ, ENG'R: PRJ, MANG'R: DRAWING NO: REV:			SEMBI V	,	
DWN: CHK'D: DATE: AED RAM DATE: Mar/14/1979 BAET Mar/14/1979 ENG'R: TWS SHEET #: TWS 1 OF 1 PRJ, ENG'R: PRJ, MANG'R: DRAWING NO: REV:	2)			'N	
AED RAM Mar/14/1979 ENG'R: TWS SHEET #: 1 OF 1 PRJ. ENG'R: PRJ. MANG'R: DRAWING NO: REV:		DETAILS FUR	324 344	N	
AED RAM Mar/14/1979 ENG'R: TWS SHEET #: 1 OF 1 PRJ. ENG'R: PRJ. MANG'R: DRAWING NO: REV:	YP/				
ENG'R: TWS SHEET #: 1 OF 1 PRJ. ENG'R: PRJ. MANG'R: DRAWING NO: REV:	YP			_	
TWS 1 OF 1 PRJ. ENG'R: PRJ. MANG'R: DRAWING NO: REV:	TYP/	VN: CHK'D:			
PRJ. ENG'R: PRJ. MANG'R: DRAWING NO: REV:	TYP/				979
DRAWING NO: REV:		AED R G'R: S	AM I		979
		AED R G'R: S	AM I HEET #:	Mar/14/1	.979
	EN	AED R G'R: S TWS	AM HEET #:	Mar/14/1 DF 1	.979
Δ790097 6	EN	AED R G'R: S TWS	AM HEET #:	Mar/14/1 DF 1	979
	EN	AED R G'R: TWS S J. ENG'R: P	AM HEET #:	Mar/14/1 DF 1 R:	



TAPERED TOP ASSY BILL OF MATERIALS DETAIL

			-					
	TOWER SEC.				FLANGE PLATE		FLANGE BOLT	rs
ASSY P/N	NUMBER	м	N	R	SIZE	QTY	SIZE	
177	1W, 1WB, 2W	1'-2"	1'-0 1/8"	0'-8 1/16"	3 X 3 X 3/8	9	3/8 X 1-1/2	
ЗТТ	2WST, 2WB, 3WN	1'-6"	1'-3 9/16"	0'-10 3/8"	3 X 3 X 3/8	9	3/8 X 1-1/2	
4TTN	3WNST, 3WNB, 4N	1'-10"	1'-7 1/16"	1'-0 11/16"	4 X 4 X 1/2	9	1/2 X 2	
5TTN	4NST, 4NA, 4WB, 4NC, 5N	2'-2"	1'-10 1/2"	1'-3"	4-1/2 X 4-1/2 X 5/8	9	5/8 X 2-1/4	
6ТТ	5NST, 5NA, 5NB, 5NC, 6N	2'-6"	2'-2"	1'-5 5/16"	4-1/2 X 4-1/2 X 5/8	9	5/8 X 2-1/4	



NOTE: DESIGN BASED ON THRUST OF 500# AT CLAMPING POSTIONS

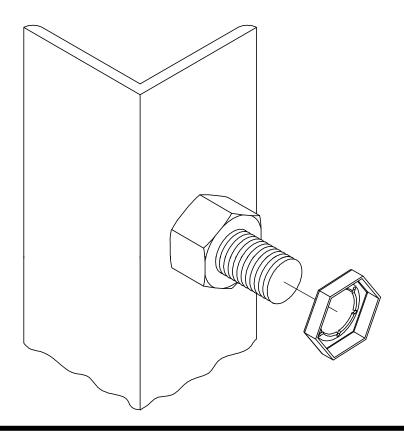
REV DESCRIPTION DWN CHK APP P/N 12 0xte: 97/29/11 3ec kT. DWG 210008GA 10002GA 1 1 1 1 1 21002GA 10032GA 1		FILE	NO.						
REV DESCRIPTION DWN CHK APP 12 UPARTED TO NEW STANDARDS JEC IT. DWG 210008GA 210003GA JEC IT. DWG 210003GA 210032GA JEC IT. DWG 210032GA JEC IT. JEC IT. DWG 210032GA JEC IT. JEC IT. DWG 210032GA JEC IT. JEC JEC <t< th=""><th></th><th></th><th></th><th></th><th></th><th>STONS</th><th></th><th></th><th></th></t<>						STONS			
P/N JEC KTL DWG 210008GA		REV.			CRIPTIC	N	DWN	СНК	APP
P/N DMTE: 07/29/11 210008GA 210020GA 210032GA 210032GA 210032GA 10032GA 210032GA 10032GA 210032GA 10032GA 210032GA 10032GA 210032GA 10032GA 210032GA 10032GA 1001000000000000000000000000000000000		12	UPDAT	ed to nev	W STANDA	RDS	IEC	KTI	DWG
2100366A 2100326A 2100326A <t< th=""><th>P/N</th><th>12</th><th>DATE:</th><th>07/29/1</th><th>1</th><th></th><th>JEC</th><th>KIL</th><th>DWG</th></t<>	P/N	12	DATE:	07/29/ 1	1		JEC	KIL	DWG
210020GA 210032GA 21002GA 21002GA 210102GA 210102GA 210102GA 210102GA 210102GA <td< th=""><th>210008GA</th><th></th><th></th><th></th><th></th><th></th><th></th><th></th><th></th></td<>	210008GA								
210032GA 210032GA 210032GA 210032GA Image: Second State Stat	210008GA								
210032GA	210020GA								
POBOLICES, CARACTER STATES AND	210032GA								
PRODUCTS PO BOX 5999 PEORIA, IL 61601-5999 TOLL FREE 800-727-ROHN THIS DRAWING IS THE PROPERTY OF ROHN. IT IS NOT TO BE REPRODUCED, COPIED OR TRACED IN WHOLE OR IN PART WITHOUT OUR WRITTEN CONSENT. TAPERED TOP ASSEMBLY DWN: CHK'D: MDI OH DATE: JAN/03/1967 ENG'R: SHEET #: CW 1 OF 1 DRAWING NO: REV:	210032GA								
PRODUCTS PO BOX 5999 PEORIA, IL 61601-5999 TOLL FREE 800-727-ROHN THIS DRAWING IS THE PROPERTY OF ROHN. IT IS NOT TO BE REPRODUCED, COPIED OR TRACED IN WHOLE OR IN PART WITHOUT OUR WRITTEN CONSENT. TAPERED TOP ASSEMBLY DWN: CHK'D: MDI OH DATE: JAN/03/1967 ENG'R: SHEET #: CW 1 OF 1 DRAWING NO: REV:		Í							
PRODUCTS PO BOX 5999 PEORIA, IL 61601-5999 TOLL FREE 800-727-ROHN THIS DRAWING IS THE PROPERTY OF ROHN. IT IS NOT TO BE REPRODUCED, COPIED OR TRACED IN WHOLE OR IN PART WITHOUT OUR WRITTEN CONSENT. TAPERED TOP ASSEMBLY DWN: CHK'D: MDI OH DATE: JAN/03/1967 ENG'R: SHEET #: CW 1 OF 1 DRAWING NO: REV:									
PRODUCTS PO BOX 5999 PEORIA, IL 61601-5999 TOLL FREE 800-727-ROHN THIS DRAWING IS THE PROPERTY OF ROHN. IT IS NOT TO BE REPRODUCED, COPIED OR TRACED IN WHOLE OR IN PART WITHOUT OUR WRITTEN CONSENT. TAPERED TOP ASSEMBLY DWN: CHK'D: MDI OH DATE: JAN/03/1967 ENG'R: SHEET #: CW 1 OF 1 DRAWING NO: REV:									
PRODUCTS PO BOX 5999 PEORIA, IL 61601-5999 TOLL FREE 800-727-ROHN THIS DRAWING IS THE PROPERTY OF ROHN. IT IS NOT TO BE REPRODUCED, COPIED OR TRACED IN WHOLE OR IN PART WITHOUT OUR WRITTEN CONSENT. TAPERED TOP ASSEMBLY DWN: CHK'D: MDI OH DATE: JAN/03/1967 ENG'R: SHEET #: CW 1 OF 1 DRAWING NO: REV:									
PRODUCTS PO BOX 5999 PEORIA, IL 61601-5999 TOLL FREE 800-727-ROHN THIS DRAWING IS THE PROPERTY OF ROHN. IT IS NOT TO BE REPRODUCED, COPIED OR TRACED IN WHOLE OR IN PART WITHOUT OUR WRITTEN CONSENT. TAPERED TOP ASSEMBLY DWN: CHK'D: MDI OH DATE: JAN/03/1967 ENG'R: SHEET #: CW 1 OF 1 DRAWING NO: REV:									
PRODUCTS PO BOX 5999 PEORIA, IL 61601-5999 TOLL FREE 800-727-ROHN THIS DRAWING IS THE PROPERTY OF ROHN. IT IS NOT TO BE REPRODUCED, COPIED OR TRACED IN WHOLE OR IN PART WITHOUT OUR WRITTEN CONSENT. TAPERED TOP ASSEMBLY DWN: CHK'D: MDI OH DATE: JAN/03/1967 ENG'R: SHEET #: CW 1 OF 1 DRAWING NO: REV:									
PRODUCTS PO BOX 5999 PEORIA, IL 61601-5999 TOLL FREE 800-727-ROHN THIS DRAWING IS THE PROPERTY OF ROHN. IT IS NOT TO BE REPRODUCED, COPIED OR TRACED IN WHOLE OR IN PART WITHOUT OUR WRITTEN CONSENT. TAPERED TOP ASSEMBLY DWN: CHK'D: MDI OH DATE: JAN/03/1967 ENG'R: SHEET #: CW 1 OF 1 DRAWING NO: REV:		Í							
PRODUCTS PO BOX 5999 PEORIA, IL 61601-5999 TOLL FREE 800-727-ROHN THIS DRAWING IS THE PROPERTY OF ROHN. IT IS NOT TO BE REPRODUCED, COPIED OR TRACED IN WHOLE OR IN PART WITHOUT OUR WRITTEN CONSENT. TAPERED TOP ASSEMBLY DWN: CHK'D: MDI OH DATE: JAN/03/1967 ENG'R: SHEET #: CW 1 OF 1 DRAWING NO: REV:									
PRODUCTS PO BOX 5999 PEORIA, IL 61601-5999 TOLL FREE 800-727-ROHN THIS DRAWING IS THE PROPERTY OF ROHN. IT IS NOT TO BE REPRODUCED, COPIED OR TRACED IN WHOLE OR IN PART WITHOUT OUR WRITTEN CONSENT. TAPERED TOP ASSEMBLY DWN: CHK'D: MDI OH DATE: JAN/03/1967 ENG'R: SHEET #: CW 1 OF 1 DRAWING NO: REV:									
PRODUCTS PO BOX 5999 PEORIA, IL 61601-5999 TOLL FREE 800-727-ROHN THIS DRAWING IS THE PROPERTY OF ROHN. IT IS NOT TO BE REPRODUCED, COPIED OR TRACED IN WHOLE OR IN PART WITHOUT OUR WRITTEN CONSENT. TAPERED TOP ASSEMBLY DWN: CHK'D: MDI OH DATE: JAN/03/1967 ENG'R: SHEET #: CW 1 OF 1 DRAWING NO: REV:									
PRODUCTS PO BOX 5999 PEORIA, IL 61601-5999 TOLL FREE 800-727-ROHN THIS DRAWING IS THE PROPERTY OF ROHN. IT IS NOT TO BE REPRODUCED, COPIED OR TRACED IN WHOLE OR IN PART WITHOUT OUR WRITTEN CONSENT. TAPERED TOP ASSEMBLY DWN: CHK'D: MDI OH DATE: JAN/03/1967 ENG'R: SHEET #: CW 1 OF 1 DRAWING NO: REV:									
PRODUCTS PO BOX 5999 PEORIA, IL 61601-5999 TOLL FREE 800-727-ROHN THIS DRAWING IS THE PROPERTY OF ROHN. IT IS NOT TO BE REPRODUCED, COPIED OR TRACED IN WHOLE OR IN PART WITHOUT OUR WRITTEN CONSENT. TAPERED TOP ASSEMBLY DWN: CHK'D: MDI OH DATE: JAN/03/1967 ENG'R: SHEET #: CW 1 OF 1 DRAWING NO: REV:									
PRODUCTS PO BOX 5999 PEORIA, IL 61601-5999 TOLL FREE 800-727-ROHN THIS DRAWING IS THE PROPERTY OF ROHN. IT IS NOT TO BE REPRODUCED, COPIED OR TRACED IN WHOLE OR IN PART WITHOUT OUR WRITTEN CONSENT. TAPERED TOP ASSEMBLY DWN: CHK'D: MDI OH DATE: JAN/03/1967 ENG'R: SHEET #: CW 1 OF 1 DRAWING NO: REV:									
PRODUCTS PO BOX 5999 PEORIA, IL 61601-5999 TOLL FREE 800-727-ROHN THIS DRAWING IS THE PROPERTY OF ROHN. IT IS NOT TO BE REPRODUCED, COPIED OR TRACED IN WHOLE OR IN PART WITHOUT OUR WRITTEN CONSENT. TAPERED TOP ASSEMBLY DWN: CHK'D: MDI OH DATE: JAN/03/1967 ENG'R: SHEET #: CW 1 OF 1 DRAWING NO: REV:									
PRODUCTS PO BOX 5999 PEORIA, IL 61601-5999 TOLL FREE 800-727-ROHN THIS DRAWING IS THE PROPERTY OF ROHN. IT IS NOT TO BE REPRODUCED, COPIED OR TRACED IN WHOLE OR IN PART WITHOUT OUR WRITTEN CONSENT. TAPERED TOP ASSEMBLY DWN: CHK'D: MDI OH DATE: JAN/03/1967 ENG'R: SHEET #: CW 1 OF 1 DRAWING NO: REV:									
PRODUCTS PO BOX 5999 PEORIA, IL 61601-5999 TOLL FREE 800-727-ROHN THIS DRAWING IS THE PROPERTY OF ROHN. IT IS NOT TO BE REPRODUCED, COPIED OR TRACED IN WHOLE OR IN PART WITHOUT OUR WRITTEN CONSENT. TAPERED TOP ASSEMBLY DWN: CHK'D: MDI OH DATE: JAN/03/1967 ENG'R: SHEET #: CW 1 OF 1 DRAWING NO: REV:									
PRODUCTS PO BOX 5999 PEORIA, IL 61601-5999 TOLL FREE 800-727-ROHN THIS DRAWING IS THE PROPERTY OF ROHN. IT IS NOT TO BE REPRODUCED, COPIED OR TRACED IN WHOLE OR IN PART WITHOUT OUR WRITTEN CONSENT. TAPERED TOP ASSEMBLY DWN: CHK'D: MDI OH DATE: JAN/03/1967 ENG'R: SHEET #: CW 1 OF 1 DRAWING NO: REV:									
PRODUCTS PO BOX 5999 PEORIA, IL 61601-5999 TOLL FREE 800-727-ROHN THIS DRAWING IS THE PROPERTY OF ROHN. IT IS NOT TO BE REPRODUCED, COPIED OR TRACED IN WHOLE OR IN PART WITHOUT OUR WRITTEN CONSENT. TAPERED TOP ASSEMBLY DWN: CHK'D: MDI OH DATE: JAN/03/1967 ENG'R: SHEET #: CW 1 OF 1 DRAWING NO: REV:									
PRODUCTS PO BOX 5999 PEORIA, IL 61601-5999 TOLL FREE 800-727-ROHN THIS DRAWING IS THE PROPERTY OF ROHN. IT IS NOT TO BE REPRODUCED, COPIED OR TRACED IN WHOLE OR IN PART WITHOUT OUR WRITTEN CONSENT. TAPERED TOP ASSEMBLY DWN: CHK'D: MDI OH DATE: JAN/03/1967 ENG'R: SHEET #: CW 1 OF 1 DRAWING NO: REV:									
PRODUCTS PO BOX 5999 PEORIA, IL 61601-5999 TOLL FREE 800-727-ROHN THIS DRAWING IS THE PROPERTY OF ROHN. IT IS NOT TO BE REPRODUCED, COPIED OR TRACED IN WHOLE OR IN PART WITHOUT OUR WRITTEN CONSENT. TAPERED TOP ASSEMBLY DWN: CHK'D: MDI OH DATE: JAN/03/1967 ENG'R: SHEET #: CW 1 OF 1 DRAWING NO: REV:									
PRODUCTS PO BOX 5999 PEORIA, IL 61601-5999 TOLL FREE 800-727-ROHN THIS DRAWING IS THE PROPERTY OF ROHN. IT IS NOT TO BE REPRODUCED, COPIED OR TRACED IN WHOLE OR IN PART WITHOUT OUR WRITTEN CONSENT. TAPERED TOP ASSEMBLY DWN: CHK'D: MDI OH DATE: JAN/03/1967 ENG'R: SHEET #: CW 1 OF 1 DRAWING NO: REV:									
PRODUCTS PO BOX 5999 PEORIA, IL 61601-5999 TOLL FREE 800-727-ROHN THIS DRAWING IS THE PROPERTY OF ROHN. IT IS NOT TO BE REPRODUCED, COPIED OR TRACED IN WHOLE OR IN PART WITHOUT OUR WRITTEN CONSENT. TAPERED TOP ASSEMBLY DWN: CHK'D: MDI OH DATE: JAN/03/1967 ENG'R: SHEET #: CW 1 OF 1 DRAWING NO: REV:									
PRODUCTS PO BOX 5999 PEORIA, IL 61601-5999 TOLL FREE 800-727-ROHN THIS DRAWING IS THE PROPERTY OF ROHN. IT IS NOT TO BE REPRODUCED, COPIED OR TRACED IN WHOLE OR IN PART WITHOUT OUR WRITTEN CONSENT. TAPERED TOP ASSEMBLY DWN: CHK'D: MDI OH DATE: JAN/03/1967 ENG'R: SHEET #: CW 1 OF 1 DRAWING NO: REV:									
PRODUCTS PO BOX 5999 PEORIA, IL 61601-5999 TOLL FREE 800-727-ROHN THIS DRAWING IS THE PROPERTY OF ROHN. IT IS NOT TO BE REPRODUCED, COPIED OR TRACED IN WHOLE OR IN PART WITHOUT OUR WRITTEN CONSENT. TAPERED TOP ASSEMBLY DWN: CHK'D: MDI OH DATE: JAN/03/1967 ENG'R: SHEET #: CW 1 OF 1 DRAWING NO: REV:									
PRODUCTS PO BOX 5999 PEORIA, IL 61601-5999 TOLL FREE 800-727-ROHN THIS DRAWING IS THE PROPERTY OF ROHN. IT IS NOT TO BE REPRODUCED, COPIED OR TRACED IN WHOLE OR IN PART WITHOUT OUR WRITTEN CONSENT. TAPERED TOP ASSEMBLY DWN: CHK'D: MDI OH DATE: JAN/03/1967 ENG'R: SHEET #: CW 1 OF 1 DRAWING NO: REV:		 							
PRODUCTS PO BOX 5999 PEORIA, IL 61601-5999 TOLL FREE 800-727-ROHN THIS DRAWING IS THE PROPERTY OF ROHN. IT IS NOT TO BE REPRODUCED, COPIED OR TRACED IN WHOLE OR IN PART WITHOUT OUR WRITTEN CONSENT. TAPERED TOP ASSEMBLY DWN: CHK'D: MDI OH DATE: JAN/03/1967 ENG'R: SHEET #: CW 1 OF 1 DRAWING NO: REV:		Í							
PO BOX 5999 PEORIA, IL 61601-5999 TOLL FREE 800-727-ROHN THIS DRAWING IS THE PROPERTY OF ROHN. IT IS NOT TO BE REPRODUCED, COPIED OR TRACED IN WHOLE OR IN PART WITHOUT OUR WRITTEN CONSENT. TAPERED TOP ASSEMBLY DWN: CHK'D: DATE: JAN/03/1967 ENG'R: CW 1 OF 1 DRAWING NO: REV:		Í			\mathbf{X}	T			
PEORIA, IL 61601-5999 TOLL FREE 800-727-ROHN THIS DRAWING IS THE PROPERTY OF ROHN. IT IS NOT TO BE REPRODUCED, COPIED OR TRACED IN WHOLE OR IN PART WITHOUT OUR WRITTEN CONSENT. TAPERED TOP ASSEMBLY DWN: CHK'D: DATE: JAN/03/1967 ENG'R: CW 1 OF 1 DRAWING NO: REV:		Í			≪v∕ □0 -		S		
THIS DRAWING IS THE PROPERTY OF ROHN, IT IS NOT TO BE REPRODUCED, COPIED OR TRACED IN WHOLE OR IN PART WITHOUT OUR WRITTEN CONSENT. TAPERED TOP ASSEMBLY DWN: MDI CHK'D: DATE: JAN/03/1967 ENG'R: CW 1 OF 1 DRAWING NO: REV:		Í			ORIA, I	L 61601 - 5			
REPRODUCED, COPIED OR TRACED IN WHOLE OR IN PART WITHOUT OUR WRITTEN CONSENT. TAPERED TOP ASSEMBLY DWN: CHK'D: DATE: MDI OH JAN/03/1967 ENG'R: SHEET #: OF 1 DRAWING NO: REV:									
TAPERED TOP ASSEMBLY DWN: CHK'D: DATE: MDI CHK'D: OH DRG'R: CW SHEET #: CW 1 OF 1 DRAWING NO: REV:		REPR	HIS DRA	D, COPIED	OR TRAC	ed in whol	e or in p	NOT TO I	BE HOUT
DWN: CHK'D: DATE: MDI OH JAN/03/1967 ENG'R: SHEET #: 1 OF 1 DRAWING NO: REV:					SOLVINI				
DWN: CHK'D: DATE: MDI OH JAN/03/1967 ENG'R: SHEET #: 1 OF 1 DRAWING NO: REV:				TAPE	red t	OP ASS	EMBL	(
MDI OH JAN/03/1967 ENG'R: SHEET #: 1 OF 1 DRAWING NO: REV: REV:		Í							
MDI OH JAN/03/1967 ENG'R: SHEET #: 1 OF 1 DRAWING NO: REV: REV:									
ENG'R: SHEET #: CW 1 OF 1 DRAWING NO: REV:		DWI		1DI	CHK'D				967
DRAWING NO: REV:		ENG			1	-		., 55/1	
			WINC		W		1 OF		()
		DRA	WING		(6704	07			
				34	0704	57			. ~

ASSEMBLY BOLT INSTALLATION

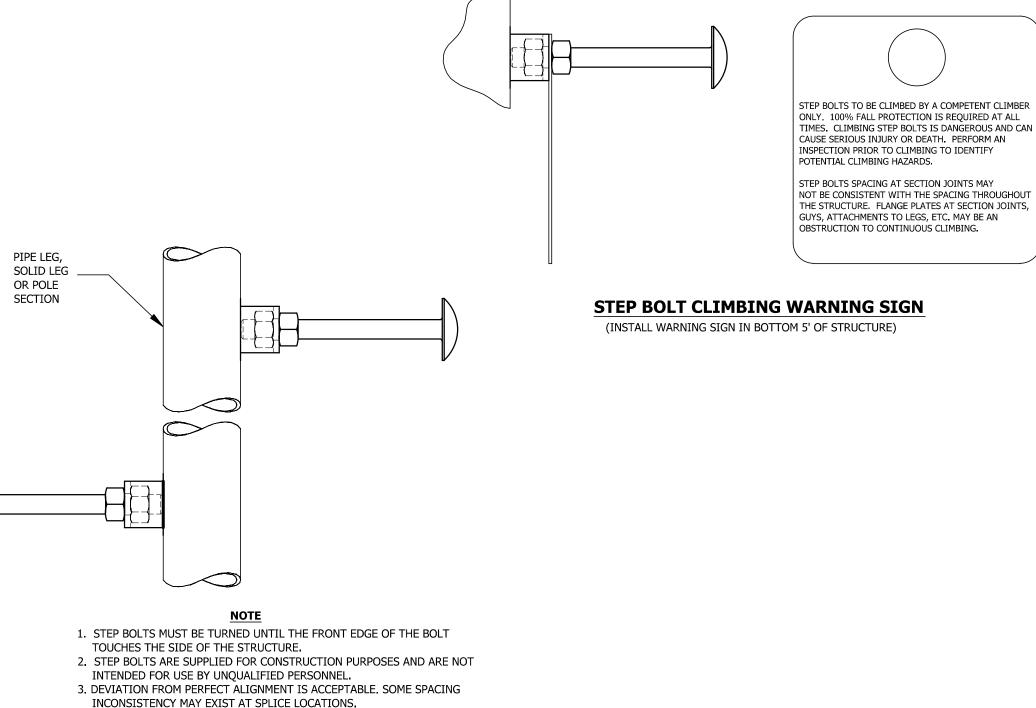
- 1. UNLESS OTHERWISE SPECIFIED, ASSEMBLY BOLTS AND ANCHOR BOLTS ARE TO BE TIGHTENED TO A SNUG TIGHT CONDITION (MEMBERS IN FIRM CONTACT) AND MUST INCLUDE A NUT LOCKING DEVICE. NO MINIMUM BOLT TENSION OR TORQUE VALUES ARE REQUIRED. WHEN LOCK WASHERS ARE PROVIDED AS A NUT LOCKING DEVICE, REPLACE ANY DAMAGED WASHERS DUE TO OVER TIGHTENING.
- 2. WASHERS ARE TO BE INSTALLED OVER SLOTTED HOLES.

PAL NUT INSTALLATION

1. PAL NUTS ARE TO BE INSTALLED AFTER NUTS ARE TIGHT AND WITH EDGE LIP OUT (SEE PICTURE). PAL NUTS ARE NOT REQUIRED WHEN SELF-LOCKING NUTS OR LOCK WASHERS ARE PROVIDED.

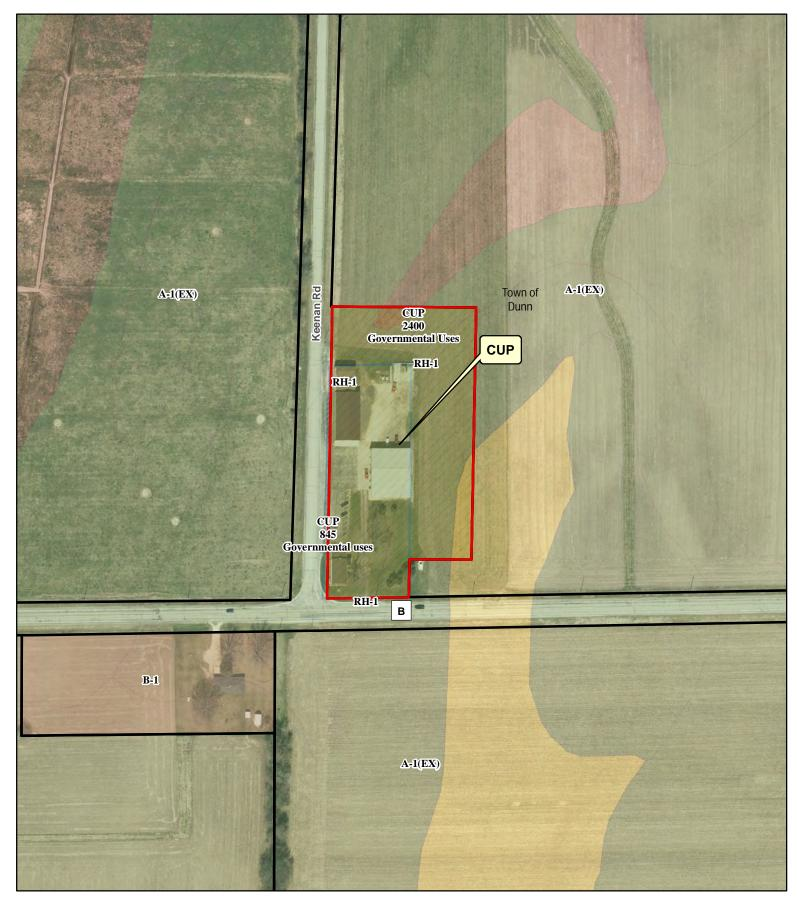



FILE	NO.			
	REVISIONS			
REV.	DESCRIPTION	DWN	СНК	APP
	CHANGE NOTATION.			
7		JEC	JDM	HA
	DATE: 01/11/12			
	DAIN			
	ROHN			
	PRODUCTS			
	PO BOX 5999			
	PEORIA, IL 61601-59	99		
	TOLL FREE 800-727-RC			
Т	HIS DRAWING IS THE PROPERTY OF ROHM	I. IT IS I	NOT TO	BE
REPR	ODUCED, COPIED OR TRACED IN WHOLE OUR WRITTEN CONSENT	OR IN PA	ART WIT	HOUT
	BOLT ASSEMBLY INSTA	LLAI	ION	
DWI		DATE		70
-N · C	OH GHB		7/05/	/9
ENG		t: 1 OF 1		
	WING NO:	1011	RE	<i>.</i> .
DIVA				
	A790135			7



 IF STEP BOLTS ARE BELIEVED TO PRESENT SAFETY PROBLEMS TO PERSONNEL, DO NOT INSTALL THE STEP BOLTS.

	Standard-SS	5V		
REV.	REVISIONS DESCRIPTION	DWN	СНК	APP
·\∟V.		DVVIN		APP
1				
1	DATE: Aug/21/2005			
	DATE: Aug/21/2005	-		
2				
-	DATE: Aug/21/2005			
	UPDATED			
3		JDM	на	НА
	DATE: Aug/22/2005			
	ADDED WARNING SIGN	1		
4		JDM	JWS	н.а
	DATE: Mar/15/2006			,
	REVISED GENERAL NOTES			
5		JDM	M.F	н.а
	DATE: Feb/28/2007	1 3011		
	UNIC: FEU/20/200/		I	
DW	/G REFERENCE			
TI REPR	FUNCTION OF THE PROPERTY OF THE ODUCED, COPIED OR TRADET IN STREP BOLT INSTALLAT.	4 ROHN DHN. IT IS I LE OR IN PA NT.	ART WIT	HOUT
TI REPR	G718 WEST PLANK F PEORIA, IL 6160 TOLL FREE 800-727- HIS DRAWING IS THE PROPERTY OF R ODUCED, COPIED OR TRACED IN WHO OUR WRITTEN CONSE	ROAD 4 ROHN HIN. IT IS LE OR IN P. NT.	TAIL	HOUT
DWI	CHK'D: CK CK CK CK CALL FREE 800-727- CALL FREE 800-727- CALL FREE 800-727- HIS DRAWING IS THE PROPERTY OF RC OUR WRITTEN CONSE OUR WRITTEN CONSE CHK'D: TWS	ROAD 4 ROHN HIN. IT IS LE OR IN P. NT.	TAIL	ноџт 974
DWI	CHK'D: CHK'D: CHK'D: COLUENCED CONTENT OF RECENT OF R	ROAD 4 ROHN HIN. IT IS LE OR IN P. NT.	TAIL	ноџт 974





CUP 02434 DUNN, TOWN OF