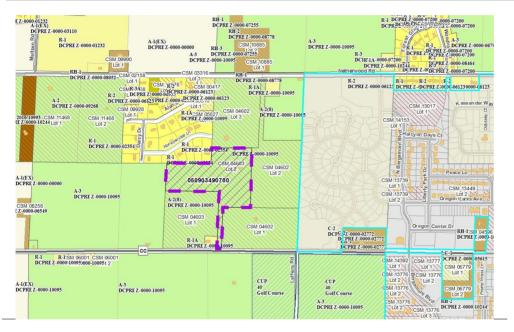
IMPORTANT NOTE: ACREAGE VALUES AND OWNERSHIP HEREIN ARE DERIVED FROM HISTORICAL AND CURRENT RECORDS LOCATED AT THE DANE COUNTY DEPARTMENT OF PLANNING AND DEVELOPMENT (EG. GIS, PLAT BOOKS, ZONING PERMIT DATA, CSM'S, ETC). DENSITY POLICIES VARY AMONG TOWNS AND MAY REQUIRE INTERPRETATION.

Public Hearing Date 11/27/2018		Petition Number 11353		Applicant: Patrick Hermsen	
Town	Oregon		A-1EX Adoption	1/5/1995	Orig Farm Owner Patrick and Mary Jo Hermsen
Section:	03		<b>Density Number</b>	35	Original Farm Acres 18.9
Density Study Date 11/12/2018		<b>Original Splits</b>	0.54	Available Density Unit(s) 0	



#### Reasons/Notes:

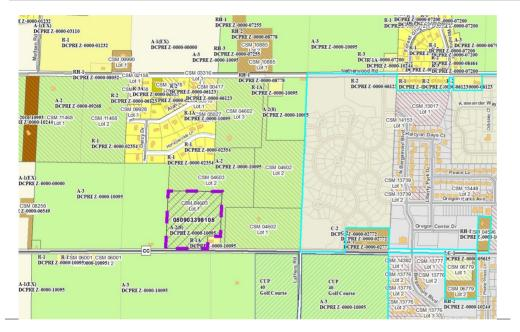
Property was a legal, nonconforming parcel in 1995 (CSM 4603, Lot2). There is an existing home on the property. Town/county plan does not allow redivision of such parcels.

<u>Parcel #</u>	<u>Acres</u>	Owner Name	<u>CSM</u>
050903490700	18.9	PATRICK J HERMSEN & PATRICIA D HOLT-HERMSEN	04603



IMPORTANT NOTE: ACREAGE VALUES AND OWNERSHIP HEREIN ARE DERIVED FROM HISTORICAL AND CURRENT RECORDS LOCATED AT THE DANE COUNTY DEPARTMENT OF PLANNING AND DEVELOPMENT (EG. GIS, PLAT BOOKS, ZONING PERMIT DATA, CSM'S, ETC). DENSITY POLICIES VARY AMONG TOWNS AND MAY REQUIRE INTERPRETATION.

Public Hearing Date 11/27/2018		Petition Number 11353		Applicant: Patrick Hermsen	
Town	Oregon		A-1EX Adoption	1/5/1995	Orig Farm Owner Patrick and Mary Jo Hermsen
Section:	03		<b>Density Number</b>	35	Original Farm Acres 15.07
Density Study Date 11/12/2018		<b>Original Splits</b>	0.43	Available Density Unit(s) 1	



### Reasons/Notes:

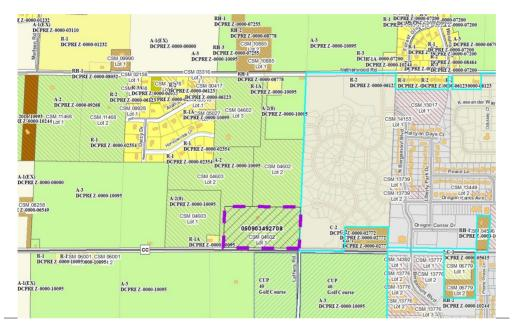
Property was a legal, nonconforming A-1(ex) parcel in 1995 (CSM 4603, Lot 1). The property is currently vacant. The town/county plan allows one homesite for such parcels, but does not allow re-division.

<u>Parcel #</u>	<u>Acres</u>	Owner Name	<u>CSM</u>
050903398105	15.07	PATRICK J HERMSEN	04603



IMPORTANT NOTE: ACREAGE VALUES AND OWNERSHIP HEREIN ARE DERIVED FROM HISTORICAL AND CURRENT RECORDS LOCATED AT THE DANE COUNTY DEPARTMENT OF PLANNING AND DEVELOPMENT (EG. GIS, PLAT BOOKS, ZONING PERMIT DATA, CSM'S, ETC). DENSITY POLICIES VARY AMONG TOWNS AND MAY REQUIRE INTERPRETATION.

Public Hearing Date 11/27/2018		Petition Number 1	11353	Applicant: Patrick Hermsen	
Town	Oregon		A-1EX Adoption	1/5/1995	Orig Farm Owner Patrick and Mary Jo Hermsen
Section:	03		<b>Density Number</b>	35	Original Farm Acres 15.97
Density Study Date 11/12/2018		Original Splits	0.46	Available Density Unit(s) 0	



### Reasons/Notes:

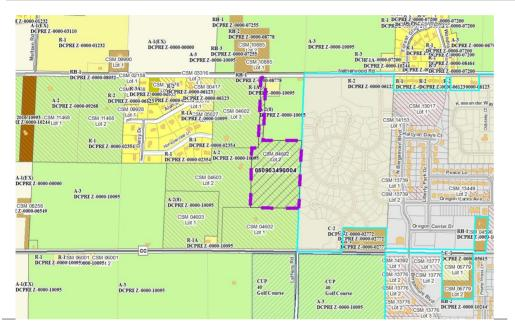
Property was a legal, nonconforming parcel in 1995 (CSM 4602, Lot1). There is an existing home on the property. Town/county plan does not allow redivision of such parcels.

Parcel #	<u>Acres</u>	Owner Name	<u>CSM</u>
050903492708	15.97	PATRICK J HERMSEN	04602



IMPORTANT NOTE: ACREAGE VALUES AND OWNERSHIP HEREIN ARE DERIVED FROM HISTORICAL AND CURRENT RECORDS LOCATED AT THE DANE COUNTY DEPARTMENT OF PLANNING AND DEVELOPMENT (EG. GIS, PLAT BOOKS, ZONING PERMIT DATA, CSM'S, ETC). DENSITY POLICIES VARY AMONG TOWNS AND MAY REQUIRE INTERPRETATION.

Public Hearing Date 11/27/2018		Petition Number 11353		Applicant: Patrick Hermsen	
Town	Oregon		A-1EX Adoption	1/5/1995	Orig Farm Owner Patrick and Mary Jo Hermsen
Section:	03		<b>Density Number</b>	35	Original Farm Acres 18.09
Density Study Date 11/12/2018		Original Splits	0.52	Available Density Unit(s) 1	



#### Reasons/Notes:

Property was a legal, nonconforming A-1(ex) parcel in 1995 (CSM 4602, Lot 2). The property is currently vacant. The town/county plan allows one homesite for such parcels, but does not allow re-division.

<u>Parcel #</u>	<u>Acres</u>	Owner Name	<u>CSM</u>
050903490004	18.09	PATRICK J HERMSEN	04602

