Dane County Rezone & Conditional Use Permit

Application Date	Petition Number	
11/15/2018	DCPREZ-2018-11381	
Public Hearing Date	C.U.P. Number	
01/22/2019		

ow	NER INFORMATI	ON	A	GENT INFORMA	ATION
OWNER NAME CHRIS HENDRICKS	ON	PHONE (with Area Code) (608) 577-4340	AGENT NAME WYSER ENGINEE	ERING	PHONE (with Area Code) (608) 437-1980
BILLING ADDRESS (Number 211 LAKE ST	& Street)		ADDRESS (Number & Stre 312 E MAIN ST	eet)	
(City, State, Zip) MOUNT HOREB, WI	53572		(City, State, Zip) MT HOREB, WI 53	3572	
E-MAIL ADDRESS CJHENDRICKSON@	GMAIL.COM		E-MAIL ADDRESS JULIUS.SMITH@\	WYSERENGINEE	ERING.COM
ADDRESS/LC	CATION 1	ADDRESS	/LOCATION 2	ADDRE	SS/LOCATION 3
ADDRESS OR LOCATION OF REZONE/CUP		ADDRESS OR LOCATION OF REZONE/CUP		ADDRESS OR LOCATION OF REZONE/CUP	
7595 W MINERAL PO	DINT RD				
TOWNSHIP MIDDLETON	SECTION 29	TOWNSHIP	SECTION	TOWNSHIP	SECTION
PARCEL NUMBER	S INVOLVED	PARCEL NUMBERS INVOLVED		PARCEL NUMBERS INVOLVED	
0708-292-	8501-6				
REAS	SON FOR REZONE			CUP DESCRIPT	TION
FROM DISTRICT:	TO DIST	RICT: ACRES	DANE COUNTY	CODE OF ORDINANC	E SECTION ACRES
B-1 Local Business District	C-1 Commerc	cial District 1.6			
A-1 Agriculture Distric	ct C-1 Commerc	cial District 6.2			
C.S.M REQUIRED?	PLAT REQUIRED?	DEED RESTRICTION REQUIRED?	INSPECTOR'S INITIALS	SIGNATURE:(0	wner or Agent)
Yes 🗹 No	Yes No	Yes 🗹 No	HJH3	Cu	1
Applicant Initials CJA A	Applicant Initials CALA	_ Applicant Initials	4	PRINT NAME:	
	,	,		Chris	Hendrickson
				DATE:	
				, , , , , , ,	. •

Form Version 03.00.03



Zoning Change Application

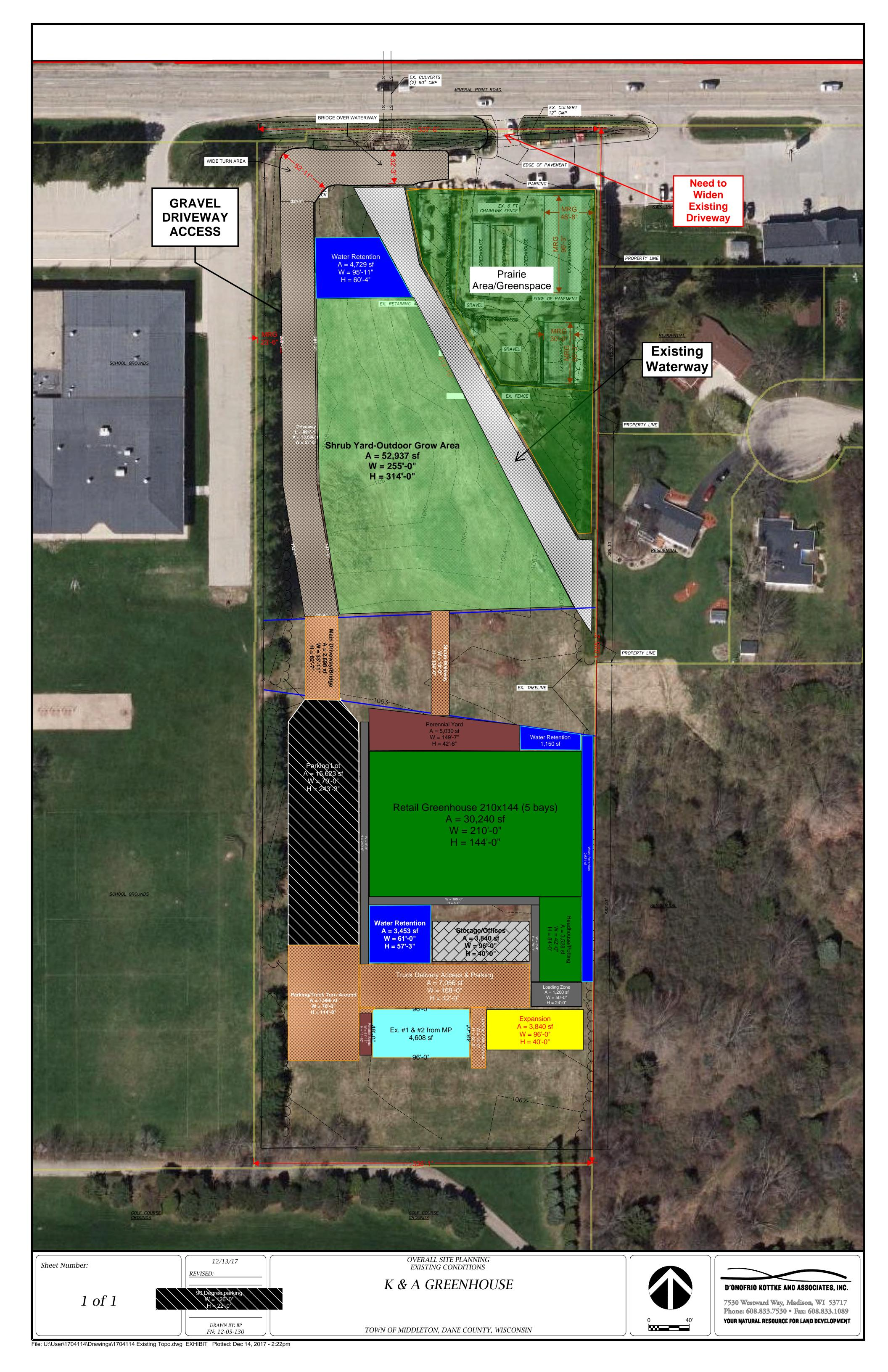
Zoning Division Room 116, City-County Building 210 Martin Luther King Jr. Blvd. Madison, Wisconsin 53703-3342 Phone: (608) 266-4266

Fax: (608) 267-1540

Items that must be submitted with your application:

- Written Legal Description of the proposed Zoning Boundaries Legal description of the land that is proposed to be changed. The description may be a lot in a plat, Certified Survey Map, or an exact metes and bounds description. A separate legal description is required for each zoning district proposed. The description shall include the area in acres or square feet.
- Scaled Drawing of the location of the proposed Zoning Boundaries The drawing shall include the existing and proposed zoning boundaries of the property. All existing

Jwner's N	Name Chris Hendric	kson	Agent's N	lame _{Wyser} Engineering	
Address	dress 211 Lake St		Address	312 East Main Street Mount Horeb, WI 53572	
Phone (608):	Mount Horeb,	Mount Horeb, WI 53572			
	(608) 577-4340 cjhendrickson@gmail.com		Phone Email		
				julius.smith@wyserengineering.com	
Town: Mic	ddleton	Parcel numbers affected: 07	708-292-8501-6		
Section:_2	29	Property address or location	: 7595 W Mi	neral Point Rd Verona WI 53593	
Zoning Di	strict change: (To /	From / # of acres) To C-1 fron	- A 1 9 D	4	
		100111011	171100		
O Separ	ation of buildings for ion of a residential	e, intended land use, size of farn from farmland	n, time sche	dule)	
		lot structures and/or land uses			



Rezone Tax Parcel 0708-292-8501-6 TO C-1

A part of the Northwest Quarter of the Northwest Quarter of Section 29, Town 7 North, Range 8 East, Town of Middleton, Dane County, Wisconsin, Being more fully described as follows:

Commencing at the North Quarter Corner of aforesaid Section 29;

thence along the North line of the aforesaid Northwest Quarter of Section 29 North 89 degrees 52 minutes 17 seconds West, 1327.83 feet to the Northeast Corner of the Northwest Quarter of the Northwest Quarter of said Section 29, also being the Point of Beginning;

thence along the East line of said Northwest Quarter of the Northwest Quarter South 00 degrees 32 minutes 47 seconds West, 1039.58 feet to the northerly line of the Lands that make up Tumbledown Golf Course;

thence along said northerly line North 89 degrees 54 minutes 21 seconds West, 328.25 feet to easterly line of the lands that make up the West Middleton Elementary School;

thence along said easterly line North 00 degrees 32 minutes 47 seconds East, 1039.79 feet to the aforesaid North line of the Northwest Quarter of Section 29;

thence along said North line of the Northwest Quarter South 89 degrees 52 minutes 17 seconds West, 328.25 feet back to the point of beginning.

Excluding there from the Right-of-Way of County Trunk Highway "S" also known as Mineral Point Road. As acquired in the Right-of-Plat for C.T.H. "S" Project no. 1219 Pine Bluff – Middleton Junction Road dated Sept 14. 1964.



RE-ZONE EXHIBIT A PART OF THE NORTHWEST QUARTER OF THE NORTHWEST QUARTER OF SECTION 29, TOWN 7 NORTH, RANGE 8 EAST, TOWN OF MIDDLETON, DANE COUNTY, WISCONSIN. TAX PARCEL 038/0708-292-8501-6 LOT I LOT 2 **IOUTLOT 6** NW CORNER OF SW-SW CSM NO. 7672 CSM NO. 7672 **SECTION 29-7-8** N 1/4 CORNER OF SF-5W P.O.B **SECTION 29-7-8** COUNTY TRUNK HIGHWAY 'S' MINERAL POINT ROAD SECTION 20 S89° 52' 17"E 328.25' S 89° 52' 17" E 2655.65' RIGHT-OF-WAY EXCLUDED NW-NW 1327.83 SECTION 29 NE-NW NORTH LINE OF THE ZONING: (B-1) NORTHWEST QUARTER OF LOT 2 SECTION 29 MONUMENT CSM NO. 7415 TO MONUMENT LANDS **KWIK TRIP STORE #323** EXISTING LANDS ZONING: (B-1) ZONING: (R-1) K&A OWNER: JERE L SABOTA & **GREENHOUSE** CAROL K SABOTA OWNER: CHRIS HENDRICKSON AND ANGIE HENDRICKSON PIONEER PLACE LANDS 1039.79 PROPOSED ZONING C-1 ZONING: LANDS **OVER COMBINED PARCEL** (A-1) ZONING: LANDS OWNER: (A-1) 47"E ZONING: (A-1) WARREN N OWNER: SARBACKER OWNER: MIDDLETON CROSS LANDS TRESS & JEANNE R PLAINS JOINT SCHOOL DISTRICT 4 35, MANN EXISTING ZONING: (A-1) KOZMINSKI 9 WEST MIDDLETON 1039.58' **ELEMENTARY SCHOOL** 32' 47"W LANDS ZONING: (A-1) OWNER: SHIRLEY MATHISON N89° 54' 21"W 328.25' TUMBLEDOWN GOLF COURSE LEGEND SECTION/QUARTER LINE PARCEL TO BE RE-ZONED ouse\180583_KA RIGHT-OF-WAY LINE ---- EXISTING PARCEL LINE CENTERLINE NOTES: NORTH REFERENCE FOR THIS EXHIBIT AND MAP ARE BASED ON NORTH LINE OF THE NORTHWEST QUARTER ,180583_K&A OF SECTION 29 BEARING S 89'52' 17" E PREPARED BY: PREPARED FOR: SURVEYED BY: NORTH K&A GREENHOUSE 312 EAST MAIN STREET PROJECT NO: 18-0583 DRAWN BY: IWS 7595 W MINERAL POINT RD MOUNT HOREB, WI 53572

SHEET NO:

1 of 1

JWS

APPROVED BY:

VERONA, WI 53593

www.wyserengineering.com

Easy Peel® Address Labels
Bend along line to expose Pop-up Edge®

Go to avery.com/templates | Use Avery Template 5160

TUMBLE POWN TRAILS GOLF COURSE LLC 77(1 W MINERAL POINT RD VERONA WI 53593 OWNERS OF CHERRYWOOD FOREST INC 2412 AMHERST RD MIDDLETON WI 53862

WILLIAM H-WEBER JR & LAURA A WEBER 3960 VILAS HOPE RD COTTAGE GROVE WI 53527

SAUK POINT I STATES HOMEOWNERS ASSO 801 S KLEIN DR WAUNAKEE WI 53597 M DDLETON, TOWN OF 7555 W OLD SAUK RD VERONA WI 53593

11381

KIG PROPERTIES LLC 801 S KLEIN DR WAUNAKEE WI 53597 WATTS FAMILY TR 7701 W MINERAL POINT RD VERONA WI 53593

DINGCHENG REN & ZHENGSHEN YIN 3783 BAY LAUREL LN VERONA WI 53593

WELCOME DEVELOPMENT LLC 6200 NESBITT RD STE 7 FITCHBURG WI 53719 ZEN BALA 8408 AMHERST RD MIDDLETON WI 58562

JOANNA KUSMIREK 3773 BAY LAUREL LN VERONA WI 53593

JAMIE L FIEBER 9407 ANCIENT DAK LN VERONA WI 53593

11380

MREC VH MADISON LLC 6801 SOUTH TOWNE DR MADISON WI 53713

STEVEN JAMES LEROY & DENISE SHARI LEROY 3668 WELCOME DR VERONA WI 53593

EUGENE HOMBURG & DIANE HOMBURG 605 N MAIN ST COTTAGE GROVE WI 53527 ASSOCIATION INC
6801 SOUTH TOWNE DR
MADISON WI 53713

BRENT P BURG & BOBB A BURG 3676 WELCOME IR VERONA VI 53593 WINDSOR QUARRY LLC 4607 OAK SPRINGS CIR DEFOREST WI 53532 MEIER REV LIVING TR, ROGER J 7616 W MINERAL POINT RD VERONA WI 53593

TONYA USCHRAN 7700 KEMPFER IN VERONA WI 5359 RANDALL J GABER & MAUREEN F GABER 3895 VILAS HOPE RD COTTAGE GROVE WI 53527 NIDIA ARGENTINA JIMENEZ OSORIO 7562 PIONEER PL VERONA WI 53593

ANDREW BALL & KELLY BALL 3667 WELCOME DR VERONA WI 53593 VICTORY HMONG ALLIANCE CHURCH 602 ACEWOOD BLVD MADISON WI 53714 7567 PIONEER PL VERONA WI 53593

STEVEN J PAULS & COURTNEY PAULS 416 LITTLE BEAR DR MADISON WI 53562

DEBRA W TOMESH 3990 VILAS HOPE RD COTTAGE GROVE WI 53527 MICHAEL W PHILLIPS & TRACEY S PHILLIPS
7575 PIONEER PL
VERONA WI 53593

TUMBLEDOWN TRAILS GOLF COURSE LLC Y701 W MINERAL POINT RD VERONA WI 53593

ZRH 1626 OAK ST LACROSSE WI 54603

WARREN N SARBACKER & JEANNE
WARREN N SARBACKER & JEANNE

THOMAS W ZIEGLER & PHYLLIS M ZIEGLER 7574 PIONEER PL VERONA WI 53593

LACROSSE WI 54603 1626 OAK ST KWIK TRIP INC

JERE L SABOTA & CAROL K SABOTA 7580 PIONEER PL VERONA WI 53593

SHIRLEY MATHISON 3719 PIONEER RD VERONA WI 53593

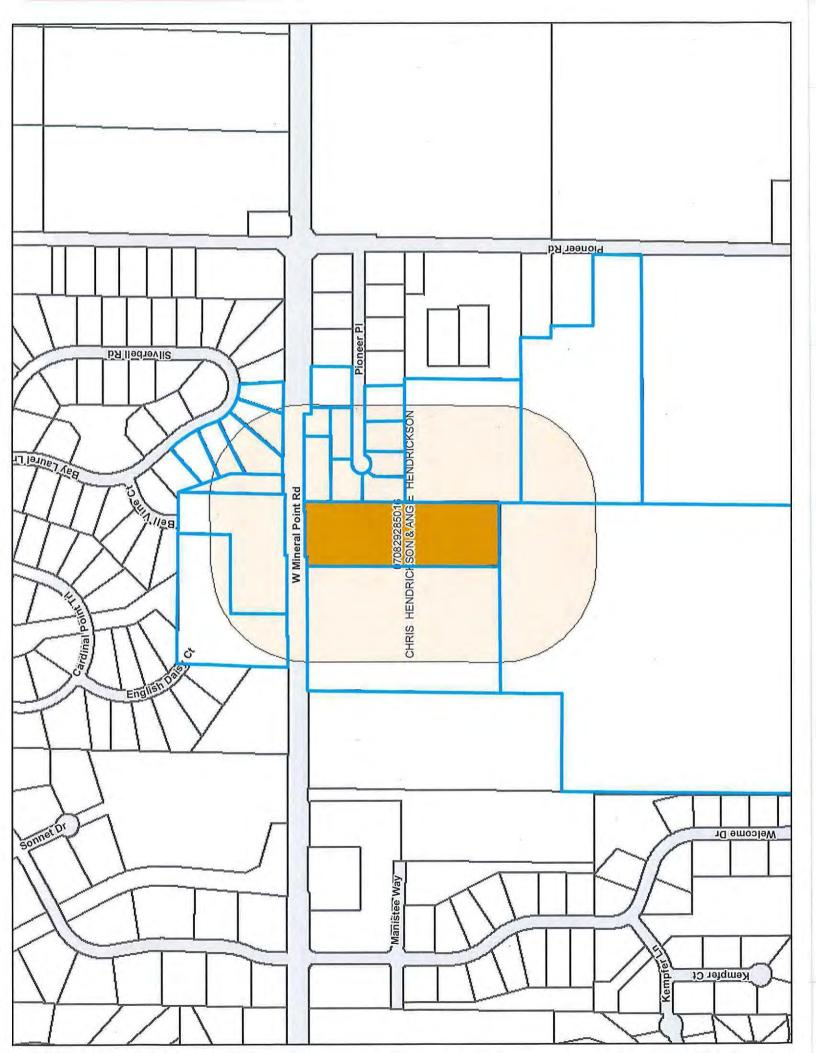
VERONA WI 53593

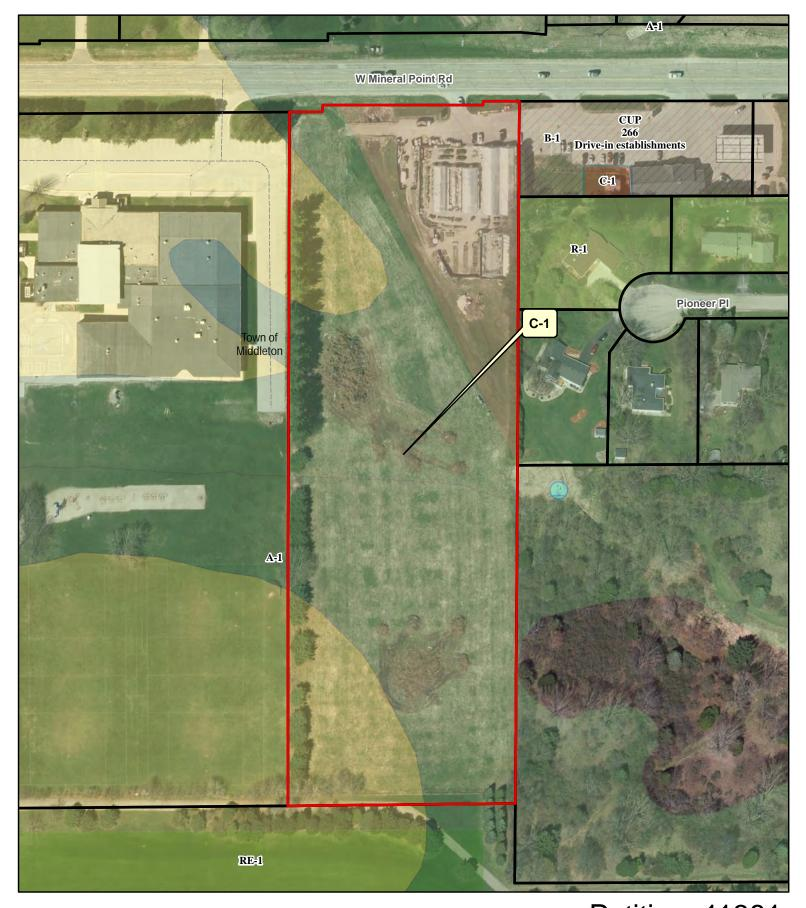
CHRIS HENDRICKSON & ANGIE

TRESSA MANN 7579 PIONEER PL VERONA WI 53593

MT HOREB WI 53572

JT SCHOOL DISTRICT 4 7106 SOUTH AVE MIDDLETON WI 53562





LegendWetland > 2 Acres Significant Soils

Wetland > 2 Acres Significant Solls

Wetland Class 1

Floodplain Class 2



180 Feet

0 45 90

Petition 11381 CHRIS HENDRICKSON