Dane County Rezone & Conditional Use Permit

Application Date	Petition Number
02/25/2019	DCPREZ-2018-11382
Public Hearing Date	C.U.P. Number
02/26/2019	

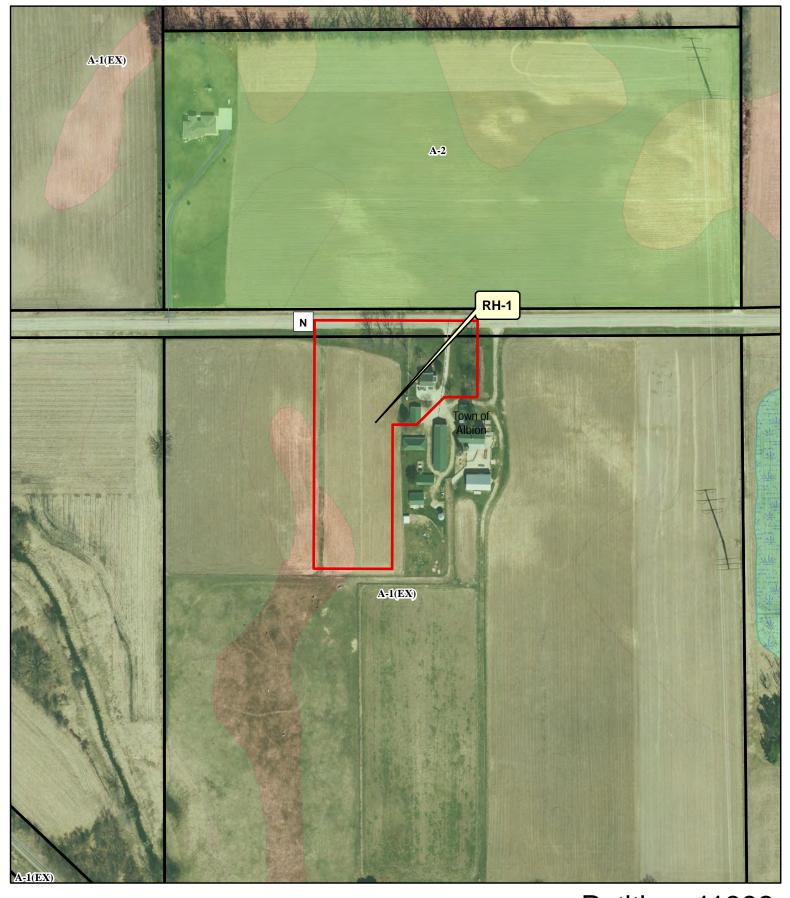
ON	<i>INEF</i>	RINFORMATIO	N			AGE	ENT INFORMATION	1	
OWNER NAME ROGER W HERMAI	NSOI	N	PHONE (with Code) (608) 884		AGENT NAME COMBS & A	SSOCIAT	TES INC	PHONE (with Code) (608) 752	
BILLING ADDRESS (Numbe			•		ADDRESS (Numb		ST		
(City, State, Zip) EDGERTON, WI 53	534				(City, State, Zip) JANESVILLE	Ξ, WI 535	48		
E-MAIL ADDRESS DYLAN.NELSON70	 70@'	YAHOO.COM			E-MAIL ADDRESS RJCOMBS@		SURVEY.COM		
ADDRESS/L	OCA	TION 1	AD	DRESS/L	OCATION 2		ADDRESS/LO	OCATION	3
ADDRESS OR LOCATION	ON OF	REZONE/CUP	ADDRESS	OR LOCATI	ON OF REZON	E/CUP	ADDRESS OR LOCATION	ON OF REZO	ONE/CUP
127 COUNTY HWY	N								
TOWNSHIP ALBION		SECTION T	OWNSHIP		SECTION	I T	OWNSHIP	SECTIO	NC
PARCEL NUMBE	RS IN	VOLVED	PAR	CEL NUMBE	ERS INVOLVED		PARCEL NUMBE	RS INVOLV	ED
0512-311	-8000	0-3							
REA	SON	FOR REZONE				(CUP DESCRIPTION		
FROM DISTRICT:		TO DISTRI	ICT:	ACRES	DANE CO	UNTY COD	E OF ORDINANCE SEC	TION	ACRES
FP-35 (General Farmland Preservati District	ion)	RR-2 (Rural Residential, 2 t acres) District	io 4	2.85					
C.S.M REQUIRED?	PL	AT REQUIRED?		STRICTION UIRED?	INSPECT INITIAL		SIGNATURE:(Owner of	or Agent)	
☑ Yes ☐ No		Yes 🗹 No	Yes	☑ No	SL	J3]		
Applicant Initials	Applic	cant Initials	Applicant Init	tials	_		PRINT NAME:		
COMMENTS: ZONII TOWN ADOPTION :			EW ORDI	INANCE D	DISTRICTS D	DUE TO			
							DATE:		

Form Version 03.00.03

Dane County Rezone & Conditional Use Permit

01	NNER INFORMATI	ION	AC	GENT INFORMATION	
OWNER NAME ROGER W HERMA		PHONE (with Area Code) (608) 884-8759	AGENT NAME COMBS & ASSOCI		PHONE (with Area Code) (608) 752-0575
BILLING ADDRESS (Number 127 COUNTY HIGH			ADDRESS (Number & Stree 109 W MILWAUKEI		,
(City, State, Zip) EDGERTON, WI 53	534		(City, State, Zip) JANESVILLE, WI 5	3548	
E-MAIL ADDRESS DYLAN.NELSON70	70@YAHOO.COM		E-MAIL ADDRESS RJCOMBS@COMB	SSURVEY.COM	3.070
ADDRESS/L	OCATION 1	ADDRESS/L	OCATION 2	ADDRESS/LO	OCATION 3
ADDRESS OR LOCATI	ON OF REZONE/CUP	ADDRESS OR LOCATI	ON OF REZONE/CUP	ADDRESS OR LOCATIO	ON OF REZONE/CUP
127 COUNTY HWY	N				*
TOWNSHIP ALBION	SECTION 31	TOWNSHIP	SECTION	TOWNSHIP	SECTION
PARCEL NUMBE	RS INVOLVED	PARCEL NUMBE	ERS INVOLVED	PARCEL NUMBER	RS INVOLVED
0512-311	-8000-3	5			
REA	SON FOR REZONE			CUP DESCRIPTION	
SEPARATING RESI FARMLAND AND FA		GS FROM			8 .
	SEE	REV	ISED		
FROM DISTRICT:	TO DISTR	RICT: ACRES	DANE COUNTY CO	DE OF ORDINANCE SECT	TION ACRES
A-1Ex Exclusive Ag District	R-HI Residen	ce District 2.85Ac		,	28
C.S.M REQUIRED?	PLAT REQUIRED?	DEED RESTRICTION REQUIRED?	INSPECTOR'S INITIALS	SIGNATURE:(Owner o	r Agent)
☑ Yes ☐ No	☐ Yes ☑ No	☐ Yes ☑ No	SLJ3	Ruld 1	Cale
pplicant Initials RJC	Applicant Initials R JC	Applicant Initials_RJC_		PRINT NAME:	
				Rovald J.	Combs
	je je			DATE: 11/z0/2	018

Form Version 03.00.03



Legend
Wetland > 2 Acres Significant Soils

Wetland Class 1
Floodplain Class 2



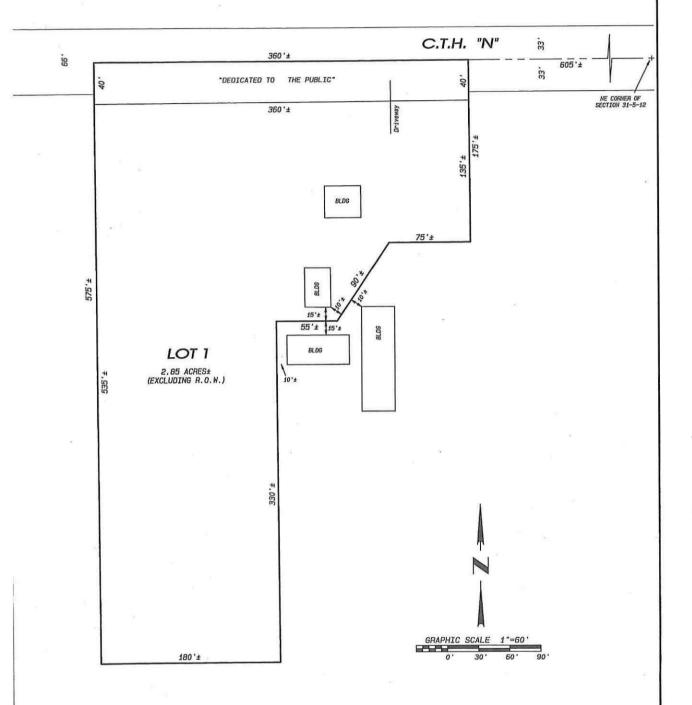
300 Feet

0 75 150

Petition 11382 ROGER W HERMANSON

PRELIMINARY CERTIFIED SURVEY MAP

PART OF THE NE 1/4 OF THE NE 1/4 OF SECTION 31, T.5N., R.12E. OF THE 4TH P.M., TOWN OF ALBION, DANE COUNTY, WISCONSIN.

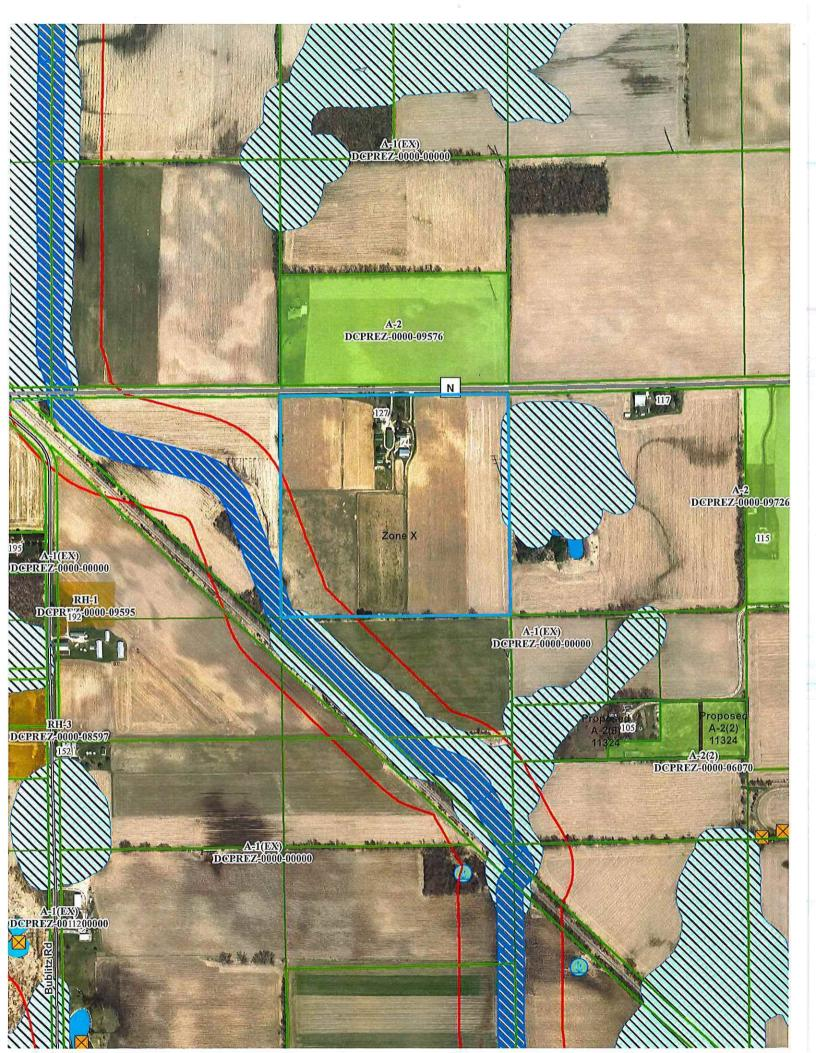


DATE: DECEMBER 11, 2018

NOTE: THIS MAP IS SUBJECT TO ANY AND ALL EASEMENTS AND AGREEMENTS, RECORDED AND UNRECORDED.

THE BASIS OF BEARINGS IS ASSUMED.

Project No. 118 - 456 For: HERMANSON





PLANNING DEVELOPMENT

Zoning Change Application

Zoning Division Room 116, City-County Building 210 Martin Luther King Jr. Blvd. Madison, Wisconsin 53703-3342 Phone: (608) 266-4266

Fax: (608) 267-1540

Items	that	must	be	submitted	with	vour	app	lication	on:

- Written Legal Description of the proposed Zoning Boundaries Legal description of the land that is proposed to be changed. The description may be a lot in a plat. Certified Survey Map, or an exact metes and bounds description. A separate legal description is required for each zoning district proposed. The description shall include the area in acres or square feet.
- Scaled Drawing of the location of the proposed Zoning Boundaries The drawing shall include the existing and proposed zoning boundaries of the property. All existing

Owner's I	Name Roger Hermanson	Agent's N	ame COMBS & ASSOCIATES, INC.
Address		Address	109 W. MILWAUKEE STREET
Phone	WISCONSIN, 53534	Phone	JANESVILLE, WISCONSIN 53548
	(608) 884-8759	Si vocasero carector	(608) 752-0575
Email	dylan.nelson7070@yahoo.com	Email	RJCOMBS@COMBSSURVEY.COM
Fown: Alt	bion Parcel numbers affected: _	66 0	1512-311-8000-3
Section:_	32 Property address or location	: 127 CTH N	EDGERTON, WISCONSIN 53534
· · ·	Satrict changes (To / France / # of course)	R-#1	From A-1EX Total
Zoning Di	istrict change: (To / From / # of acres)		TION TEV INC.
	ifications of area (percentages) Class I soils:		2. 85 Acres Class II soils: 100% Other: %
Soil classi Narrative: Separ O Creati O Comp	ifications of area (percentages) Class I soils: (reason for change, intended land use, size of farmoration of buildings from farmland ion of a residential lot bliance for existing structures and/or land uses	0 %	2.85 Acres Class II soils: 100% Other: %
Soil classi Narrative: Separ O Creati O Comp	ifications of area (percentages) Class I soils: (reason for change, intended land use, size of farmoration of buildings from farmland ion of a residential lot bliance for existing structures and/or land uses	0_% n, time scheo	2.85 Acres Class II soils: 100% Other: % dule)
Soil classi Narrative: Separ Creati Comp	ifications of area (percentages) Class I soils: (reason for change, intended land use, size of farm ration of buildings from farmland ion of a residential lot bliance for existing structures and/or land uses: Separating Vestdent	0_% n, time scheo	2.85 Acres Class II soils: 100% Other: % dule)
Soil classi Narrative: Separ Creati Comp	ifications of area (percentages) Class I soils: (reason for change, intended land use, size of farm ration of buildings from farmland ion of a residential lot bliance for existing structures and/or land uses: Separating Vestdent	0_% n, time scheo	2.85 Acres Class II soils: 100% Other: % dule)
Soil classi Narrative: Separ O Creati O Comp	ifications of area (percentages) Class I soils: (reason for change, intended land use, size of farm ration of buildings from farmland ion of a residential lot bliance for existing structures and/or land uses: Separating Vestdent	0_% n, time scheo	2.85 Acres Class II soils: 100% Other: % dule)



- Land Surveying
- · Land Planning
- · Civil Engineering

DATE: December 11, 2018

TO: Roger Hermanson

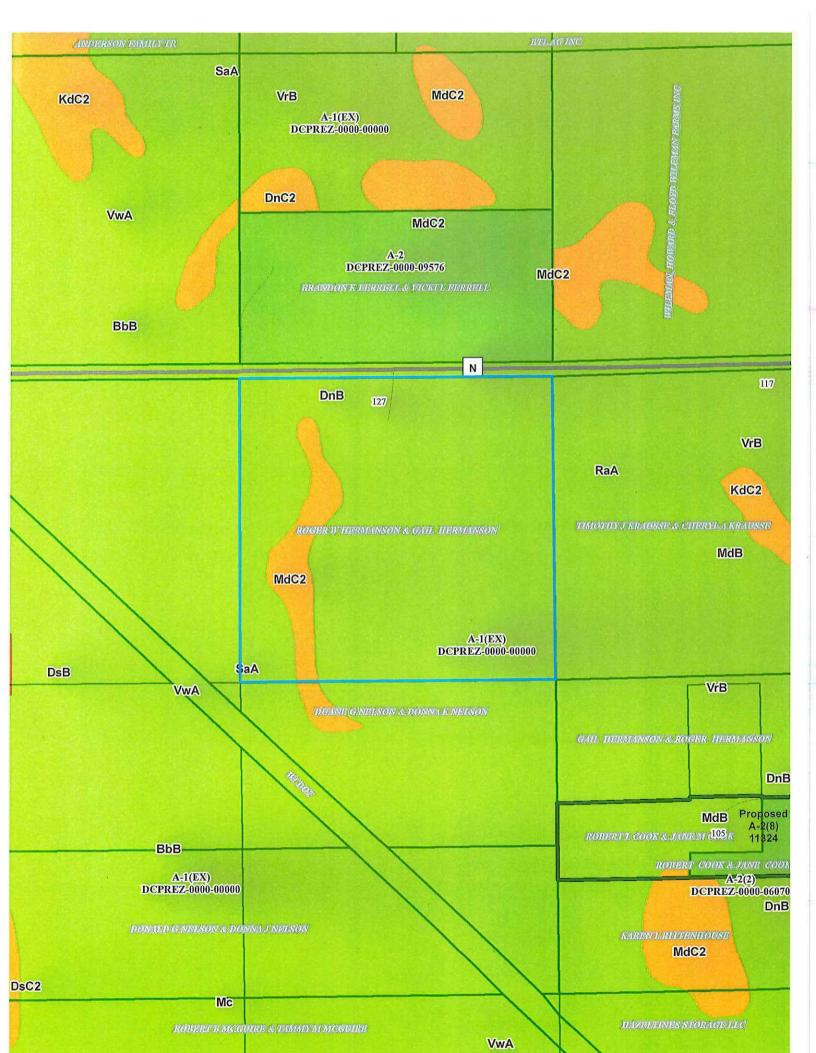
RE: Description for Rezoning Purposes Only

PART OF THE NE 1/4 OF THE NE 1/4 OF SECTION 31, T.5N., R.12E., OF THE 4TH P.M., TOWN OF ALBION, DANE COUNTY, WISCONSIN.

DESCRIBED AS FOLLOWS: Commencing at the NE Corner of said Section 31; thence Westerly along the North line of the NE 1/4 of said Section, 605 feet more or less to the place of beginning for the land to be herein described; thence Southerly 175 feet more or less; thence Westerly 75 feet more or less; thence Southwesterly 90 feet more or less; thence Westerly 55 feet more or less; thence Southerly 330 feet more or less; thence Westerly 180 feet more or less; thence Northerly 575 feet more or less to said North Line; thence Easterly along said North Line, 360 feet more or less to place of beginning.

NOTE: The above description is subject to any and all easements and agreements, recorded or unrecorded.

Project No. 118-456A For: HERMANSON



WI DOT 2101 WRIGHT ST MADISON, WI 53704

ROGER W HERMANSON 127 COUNTY HIGHWAY N EDGERTON, WI 53534

DUANE G NELSON 5729 W STATE HIGHWAY 59 EDGERTON, WI 53534

WILEMAN, HOWARD & FLOYD WILEMAN FARMS INC 399 COUNTY HIGHWAY X EDGERTON, WI 53534

DUANE G NELSON 5729 W STATE HIGHWAY 59 EDGERTON, WI 53534

BRANDON K FERRELL 132 COUNTY HIGHWAY N EDGERTON, WI 53534

DUANE G NELSON 5729 W STATE HIGHWAY 59 EDGERTON, WI 53534

DUANE G NELSON 5729 W STATE HIGHWAY 59 EDGERTON, WI 53534

TIMOTHY J KRAUSSE 11747 DALLMAN RD EDGERTON, WI 53534

GAIL HERMANSON 127 COUNTY HIGHWAY N EDGERTON, WI 53534

