# Dane County Rezone & Conditional Use Permit

Application Date	Petition Number
02/20/2019	DCPREZ-2018-11391
Public Hearing Date	C.U.P. Number
03/26/2019	

ON	<i>INE</i>	R INFORMATIO	N			AG	SENT INFORMATION	٧	
OWNER NAME LARRY G SKAAR			PHONE (with Code) (608) 692		AGENT NAME BIRRENKOTT SURVEYING PHONE (with			ı Area	
BILLING ADDRESS (Numbe 4374 SECRETARIA	r & Stre	et)	•			SS (Number & Stree N BRISTOL S			
(City, State, Zip) COTTAGE GROVE,	, WI 5	<del></del> 53527				tate, Zip) PRAIRIE, WI 5	<del></del> 53590		
E-MAIL ADDRESS						ADDRESS NNONEN@BIF	RRENKOTT.COM		
ADDRESS/L	OCA	TION 1	AD	DDRESS/L	.OCA	TION 2	ADDRESS/L	OCATION	<i>1</i> 3
ADDRESS OR LOCATION	ON OF	REZONE/CUP	ADDRESS	OR LOCATI	ON OF	REZONE/CUP	ADDRESS OR LOCATION	ON OF REZO	ONE/CUP
EAST OF 3380 NOR	 ₹TH \$	STAR RD							
TOWNSHIP COTTAGE GROV	√E	SECTION 34	TOWNSHIP			SECTION	TOWNSHIP	SECTIO	ON
PARCEL NUMBE	RS IN	VOLVED	PAR	CEL NUMBE	ERS IN	VOLVED	PARCEL NUMBE	RS INVOLV	ED
0711-342	-872	5-0							
REA	ASON	FOR REZONE					CUP DESCRIPTION		
_									
FROM DISTRICT:		TO DISTR	ICT:	ACRES	D	ANE COUNTY CO	ODE OF ORDINANCE SEC	CTION	ACRES
FP-1 (Small Lot Farmland Preservati District	ion)	RM-16 (Rural I Use, 16 acres District		18.294					
C.S.M REQUIRED?	PL/	AT REQUIRED?		STRICTION UIRED?		INSPECTOR'S INITIALS	SIGNATURE:(Owner	or Agent)	
☑ Yes ☐ No		Yes 🗹 No	Yes	☐ No		SLJ3	Ī		
Applicant Initials	Applica	ant Initials	Applicant Init	tials	_		PRINT NAME:		
						<del></del>			
							DATE:		SECTION  NVOLVED  ACRES

Form Version 03.00.03

# Dane County Rezone & Conditional Use Permit

Application Date	Petition Number
12/28/2018	DCPREZ-2018-11391
Public Hearing Date	C.U.P. Number
00/19/2019	3/26/2019

owi	NER INFORMATI	ON	AGENT INFORMATION			
OWNER NAME LARRY G SKAAR		PHONE (with Area Code) (608) 692-5510	AGENT NAME BIRRENKOTT SUI	RVEYING	PHONE (with Area Code)	
BILLING ADDRESS (Number of 4374 SECRETARIAT			ADDRESS (Number & Street) 1677 N BRISTOL ST  (City, State, Zip) SUN PRAIRIE, WI 53590  E-MAIL ADDRESS MPYNNONEN@BIRRENKOTT.COM			
(City, State, Zip) COTTAGE GROVE, \	WI 53527					
E-MAIL ADDRESS						
ADDRESS/LO	CATION 1	ADDRESS	/LOCATION 2	ADDRE	SS/LOCATION 3	
ADDRESS OR LOCATION OF REZONE/CUP ADDRESS OR LOCA			TION OF REZONE/CUP	ADDRESS OR LOCATION OF REZONE/CU		
EAST OF NORTH ST	AR RD					
TOWNSHIP COTTAGE GROVE	SECTION 34	TOWNSHIP	SECTION	TOWNSHIP	SECTION	
PARCEL NUMBER	S INVOLVED	PARCEL NUM	BERS INVOLVED	PARCEL N	UMBERS INVOLVED	
0711-342-8	3725-0					
REAS	ON FOR REZONE			CUP DESCRIPT	TION	
SEE REV	ISED P	DISTI		NEW Z	ONING	
FROM DISTRICT:	TO DIST	RICT: ACRES	DANE COUNTY O	ODE OF ORDINANC	E SECTION ACRES	
A-4 Agriculture Distric	t A-2 Agricultui	re District 18.294				
C.S.M REQUIRED?	PLAT REQUIRED?	DEED RESTRICTIO REQUIRED?	INSPECTOR'S INITIALS	SIGNATURE:(O		
Yes No Applicant Initials May	Yes V No	Yes No	SL 13	PRINT NAME:	A. Pymarer	
	7		is a	DATE:	A. TYNNONEN	
				12/	28/18	

Form Version 03.00.03



## PLANNING DEVELOPMENT

### **Zoning Change Application**

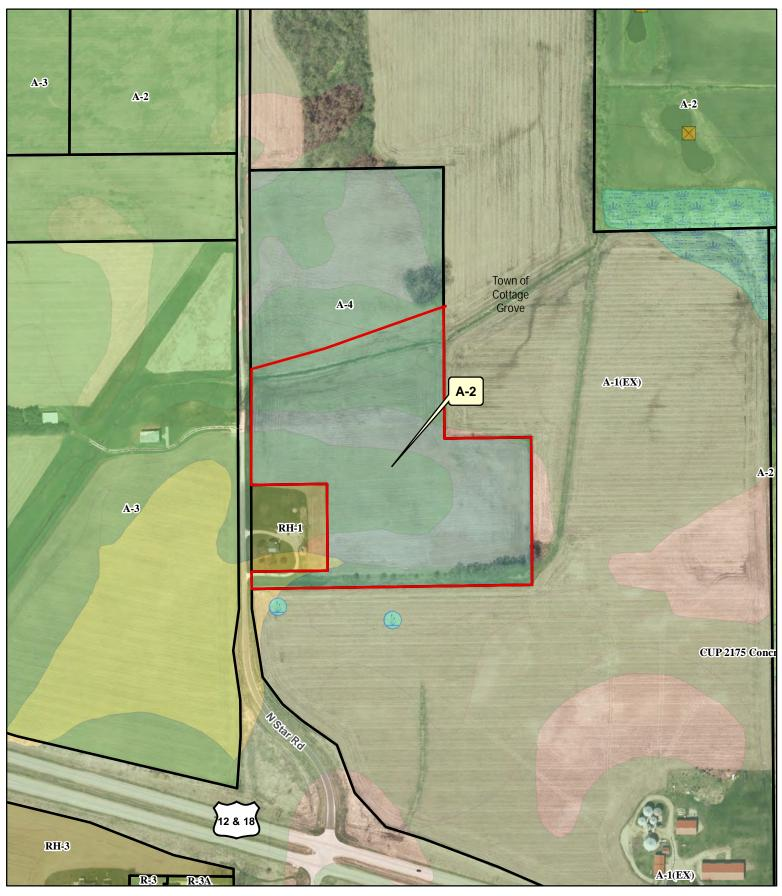
Zoning Division Room 116, City-County Building 210 Martin Luther King Jr. Blvd. Madison, Wisconsin 53703-3342 Phone: (608) 266-4266

Fax: (608) 267-1540

Items that must be submitted with your application:

- Written Legal Description of the proposed Zoning Boundaries
   Legal description of the land that is proposed to be changed. The description may be a lot in a plat,
   Certified Survey Map, or an exact metes and bounds description. A separate legal description is required for each zoning district proposed. The description shall include the area in acres or square feet.
- Scaled Drawing of the location of the proposed Zoning Boundaries
   The drawing shall include the existing and proposed zoning boundaries of the property. All existing buildings shall be shown on the drawing. The drawing shall include the area in acres or square feet.

Owner's Name LARRY SKAAR	Agent's Name BIRRENKOTT SURVEYING
Address $\frac{4374}{5}$ SECRETARIAT Court  Phone $\frac{Cottage}{608-692-5510}$ Email	Phone  Phone  Sun Pizalizie, WI 53590  608-837-7463  Email  MPYNNONEN & BIRZENKOTT
Town: COTTAGE CIROVE Parcel numbers affected: _ Section: 27, 34 Property address or locatio  Zoning District change: (To / From / # of acres) A - 2	n: NORTH STAR ROAD
Soil classifications of area (percentages)  Class I soils:  Narrative: (reason for change, intended land use, size of far O Separation of buildings from farmland	
Creation of a residential lot Compliance for existing structures and/or land uses Other:	
I authorize that I am the owner or have permission to act on behalf of the o Submitted By:  Mark A. Famaew	wner of the property.  Date: 12/28/18



### Legend

Wetland > 2 Acres Significant Soils

Wetland > 2 Acres Significant Solis

Wetland Class 1

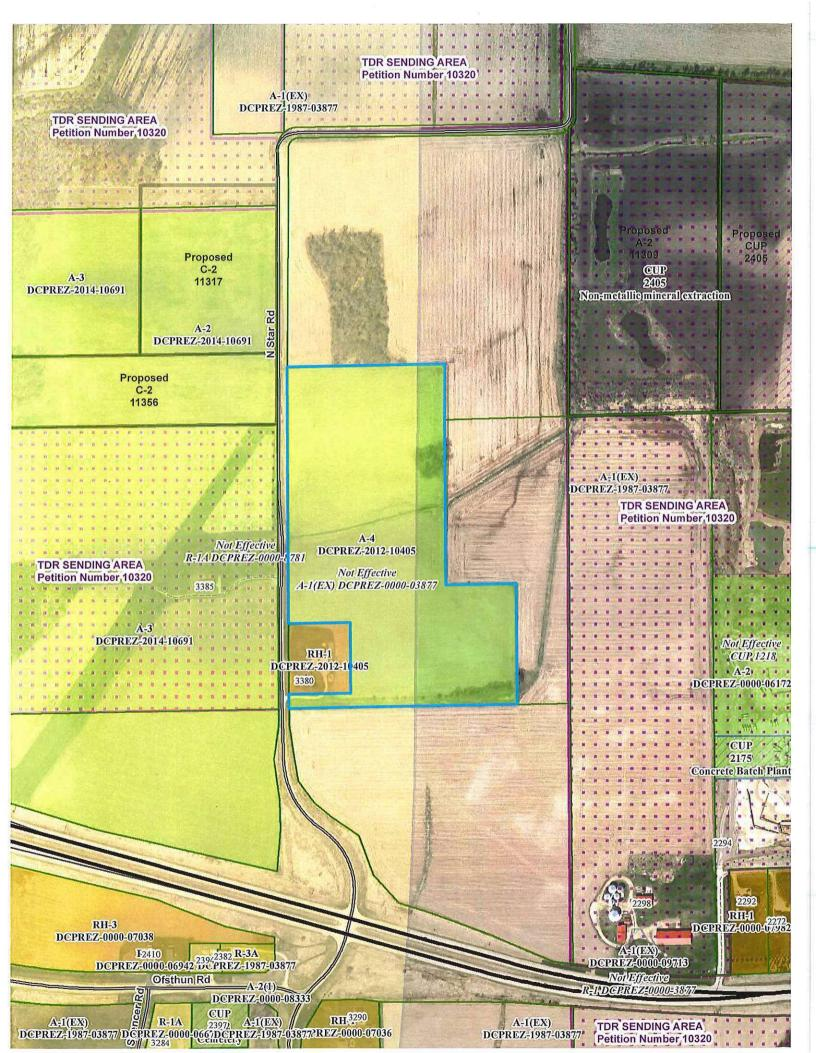
Floodplain Class 2

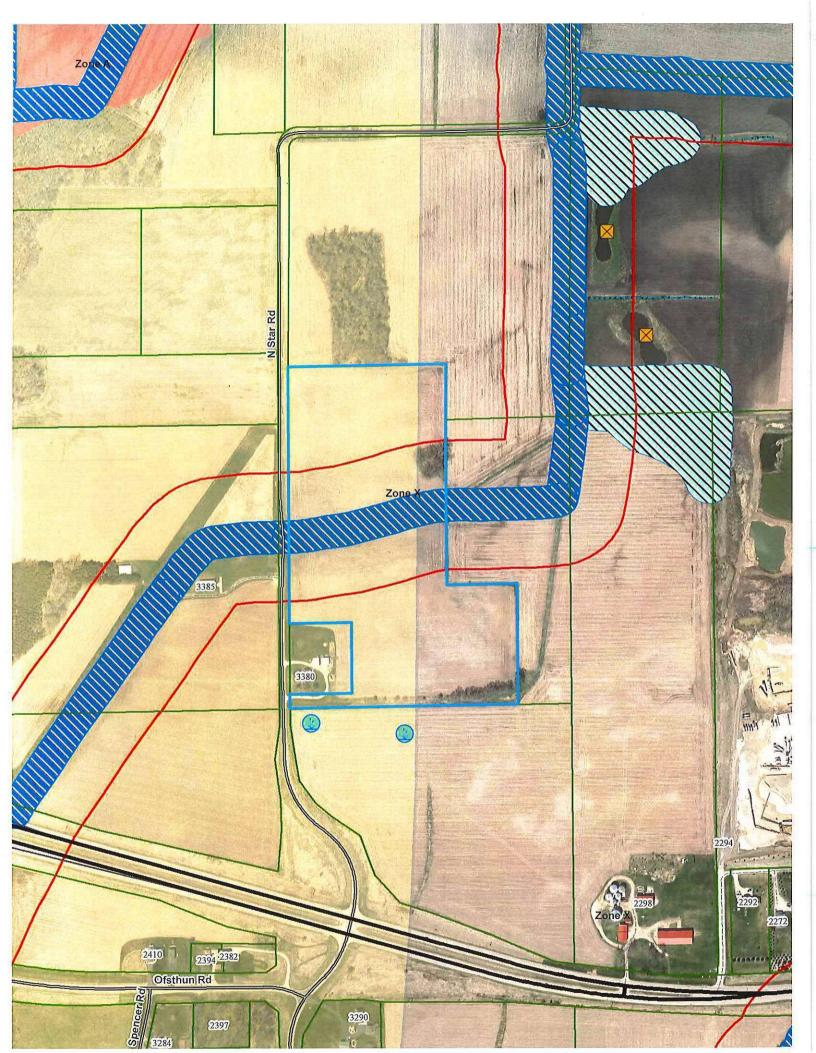


500 Feet

0 125 250

Petition 11391 LARRY G SKAAR





#### **BIRRENKOTT ZONING MAP** SURVEYING, INC. PART OF THE SW1/4 OF THE SW1/4 SECTION 27 AND PART OF P.O. Box 237 1677 N. Bristol Street Sun Prairie, Wl. 53590 Phone (608) 837–7463 THE NW1/4 OF THE NW1/4 OF SECTION 34, T7N, R11E, TOWN OF COTTAGE GROVE, DANE COUNTY, WISCONSIN Fax (608) 837-1081 Prepared For: WEST 1/4 CORNER SECTION 27, T7N, R11E. DANE CO. ALUM. MON. Larry Skaar 4374 Secretariat Court Cottage Grove, WI 53527 (N89'27'E) (N89'27'17"E) N89"27'26"E 2 SCALE 1" = 200' 759.00 739.46 SWIA 200 19,54 264.29' West line of the Southwest ¼ of Section 27 739.46 South line of the Southwest 1/4 of the Southwest 1/4 N89'27'26"E (N89'27'E) (N89'27'17"E) 759.00 Proposed Lot 2 NORTHWEST CORNER SECTION 34, T7N, R11E. DANE CO. ALUM. MON. 475,900 S.F. 10.925 Acres To remain A-4 N00°00'17"E (NORTH) N 70'30'16" 489.86 N 74'09'42" 510.77 288.64 North Star Road PANT | W 018/0711-342-8725-0 UNPLATTED\_LANDS Soils 0% Туре 60% Туре II 40% Other (N89°25'48"E) N89°32'58\*E 330.00 West line of the Northwest X of Section 34 Owner Larry Skaar 4374 Secretariat Court 34 Cottage Grove, WI 53527 608-692-5510 S89'32'58'W 269.84 LOT 2 1326.43 CSM No. 13360 Proposed Lot 1 796,895 S.F. (563.30') 18.294 Acres From A-4 to A-2 ngs 1069.35 S89°32'58"W Legend: ● = Found 1" Iron Pipe ▲ = Found 'PK' Nail ◎ = Found '3/4" Bar ◎ = Found "LandMark" Yellow Cap ○ = Set 1"x24" Iron Pipe min. wght. 1.13 lbs./ft. (S89'25'48"W) CERTIFIED SURVEY MAP NO. WEST 1/4 CORNER SECTION 34, T7N, R11E. DANE CO. ALUM. MON. VOLUME PAGE $\Delta = Set 'PK' Nail$ DOCUMENT NO. Septic Tank

-= Existing Wire Fence

( ) = "Recorded as" Information

Office Map No. 181166

#### Parcel Number - 018/0711-342-8725-0

Current

**≺** Parcel Parents

**Summary Report** 

Parcel Detail	Less —
Municipality Name	TOWN OF COTTAGE GROVE
State Municipality Code	018
PLSS (T,R,S,QQ,Q)	07N 11E 34 NW NW (Click link above to access images for Qtr-Qtr)
Section	07N 11E 34 (Click link above to access images for Section)
Plat Name	CSM 13360 (Click link above to access images for Plat) CSM 13360 (Click link above to access images for Surveys within Plat)
Block/Building	
Lot/Unit	1 (Click link above to see images for this Lot)
Parcel Description	LOT 1 CSM 13360 CS86/254&256-9/11/2012 DESCR AS SEC 27-7-11 PRT SW1/4SW1/4 & SEC 34-7-11 PRT NW1/4NW1/4 (29.21 ACRES EXCL R/W) This property description is for tax purposes. It may be abbreviated. For the complete legal description please refer to the deed.
Current Owner	LARRY G SKAAR
Primary Address	No parcel address available.
Billing Address	4374 SECRETARIAT CT COTTAGE GROVE WI 53527

Assessment Summary	More -
Assessment Year	2018
Valuation Classification	G4 G5 G5M
Assessment Acres	29.210
Land Value	\$8,700.00
Improved Value	\$0.00
Total Value	\$8,700.00

Show Valuation Breakout

Show Assessment Contact Information >

#### **Zoning Information**

For the most current and complete zoning information, contact the Division of Zoning.

#### Zoning

A-4 DCPREZ-2012-10405

NOTICE: Some portion of this parcel either contains or is in close proximity to sensitive environmental features (i.e. shorelands, floodplains, or wetlands), and Dane County regulations may apply. Please contact the Dane County Zoning Division at (608) 266-4266 for additional permitting information.

**Zoning District Fact Sheets** 

**Parcel Maps** 

Maps are unavailable for this parcel.

**Surveyor Map** 

**DCiMap** 

#### Tax Summary (2018)

More +

\$156.92

	E-Statement	E-Bill	E-Receipt	
Assessed Land Value	Assessed Im	provemen	t Value	Total Assessed Value
\$8,700.00			\$0.00	\$8,700.00
Taxes:				\$156.92
Lottery Credit(-):				\$0.00
First Dollar Credit(-):				\$0.00
Specials(+):				\$0.00

District Information				
State Code	Description			
5621	STOUGHTON SCHOOL DIST			
0400	MADISON TECH COLLEGE			
09DG	DEERGROVE EMS			
09CG	COTTAGE GROVE FIRE			
	5621 0400 09DG			

Recorded Documents						
Doc. Type	Date Recorded	Doc. Number	Volume	Page		
QCD	01/13/1994	2566653	26285	55		

Show More >

#### DocLink

Amount:

DocLink is a feature that connects this property to recorded documents. If you'd like to use DocLink, all you need to do is select a link in this section. There is a fee that will require either a credit card or user account. Click here for instructions.

By Parcel Number: 0711-342-8725-0

PLEASE TURN OFF YOUR POP UP BLOCKER TO VIEW DOCLINK DOCUMENTS. If you're unsure how to do this, please contact your IT support staff for assistance. You will be unable to view any documents purchased if your pop up blocker is on.

#### PET 11391

#### Description (A-4 to A-2):

Part of the Southwest ¼ of the Southwest ¼ of Section 27 and part of the Northwest ¼ of the Northwest ¼ of Section 34, T7N, R11E, Town of Cottage Grove, Dane County, Wisconsin, described as follows:

thence N00°05'14"W, 66.00 feet; thence N89°32'58"E, 269.84 feet; thence N00°00'17"E, 329.10 feet; thence S89°32'58"W, 269.84 feet; thence N00°00'15"E, 440.23 feet; thence N74°09'42"E, 288.64 feet; thence N70°30'16"E, 489.86 feet; thence S00°00'17"W, 510.77 feet; thence N89°32'58"E, 330.00 feet; thence S00°00'17"W, 561.00 feet; thence S89°32'58"W, 1069.35 feet to the point of beginning; Containing 796,895 square feet, or 18.294 acres.

JODI L COON

SWALHEIM 2011 REV TR, DUANE P & CANDACE J

LARRY G SKAAR

LARRY G SKAAR

Current Owner 3380 N STAR RD COTTAGE GROVE, WI 53527

SWALHEIM 2011 REV TR, DUANE P & CANDACE J

STEVE J BANOVETZ

JODI L COON 1805 TOWER DR STOUGHTON, WI 53589

SWALHEIM 2011 REV TR, DUANE P & CANDACE J

SWALHEIM 2011 REV TR, DUANE P & CANDACE J 436 CONNIE ST COTTAGE GROVE, WI 53527

#### Description (A-4 to A-2):

Part of the Southwest ¼ of the Southwest ¼ of Section 27 and part of the Northwest ¼ of the Northwest ¼ of Section 34, T7N, R11E, Town of Cottage Grove, Dane County, Wisconsin, described as follows:

thence N00°05'14"W, 66.00 feet; thence N89°32'58"E, 269.84 feet; thence N00°00'17"E, 329.10 feet; thence S89°32'58"W, 269.84 feet; thence N00°00'15"E, 440.23 feet; thence N74°09'42"E, 288.64 feet; thence N70°30'16"E, 489.86 feet; thence S00°00'17"W, 510.77 feet; thence N89°32'58"E, 330.00 feet; thence S00°00'17"W, 561.00 feet; thence S89°32'58"W, 1069.35 feet to the point of beginning; Containing 796,895 square feet, or 18.294 acres.

