# Dane County Rezone & Conditional Use Permit

Application Date	Petition Number
03/15/2019	DCPREZ-2019-11418
Public Hearing Date	C.U.P. Number
05/28/2019	

OV	VNEF	R INFORMATIO	N			AG	SENT INFORMATION	ON		
OWNER NAME SKI LANE PROPERTIES LLC PHONE (with Area Code) (608) 220-7777  BILLING ADDRESS (Number & Street)					AGENT NAME TOM JACOBS  PHONE (with Area Code) (608) 220-7777					
BILLING ADDRESS (Numbe 2740 SKI LN	r & Stre	eet)	•			ESS (Number & Stree E DAYTON ST				
MÁDISON, WI 53713					State, Zip) DISON, WI 5370	)3				
E-MAIL ADDRESS						L ADDRESS 1J@JTHOMAS	JACOBS.COM			
ADDRESS/L	OCA	TION 1	AL	DRESS/L	OC,	ATION 2	ADDRESS/	/LOCATION 3		
ADDRESS OR LOCATION	ON OF	REZONE/CUP	ADDRESS	OR LOCATI	ON O	F REZONE/CUP	ADDRESS OR LOCA	TION OF REZONE/CUP		
2733 SKI LN										
TOWNSHIP MADISON		SECTION T	OWNSHIP			SECTION	TOWNSHIP	SECTION		
PARCEL NUMBE	RS IN	IVOLVED	PAR	CEL NUMBI	ERS I	NVOLVED	PARCEL NUMI	BERS INVOLVED		
0709-354	-994	0-6								
REA	ISON	FOR REZONE					CUP DESCRIPTION	V		
OWNER										
FROM DISTRICT:		TO DISTRI	СТ:	ACRES		DANE COUNTY CO	ODE OF ORDINANCE S	ECTION ACRES		
RR-2 (Rural Resider 2 to 4 acres) District		GC (General Commercial) D		1.5						
C.S.M REQUIRED?	PL	AT REQUIRED?		STRICTION UIRED?		INSPECTOR'S INITIALS	SIGNATURE:(Owne	er or Agent)		
Yes 🗹 No		Yes 🗹 No	Yes	☑ No		HJH3				
Applicant Initials	Applic	ant Initials	Applicant Ini	tials	_		PRINT NAME:			
ZONING CODE CHANGED ZONING ORDINANCE. 3/1-			DISON ADOF	PTING THE NE	EW DA	NE COUNTY	DATE:			

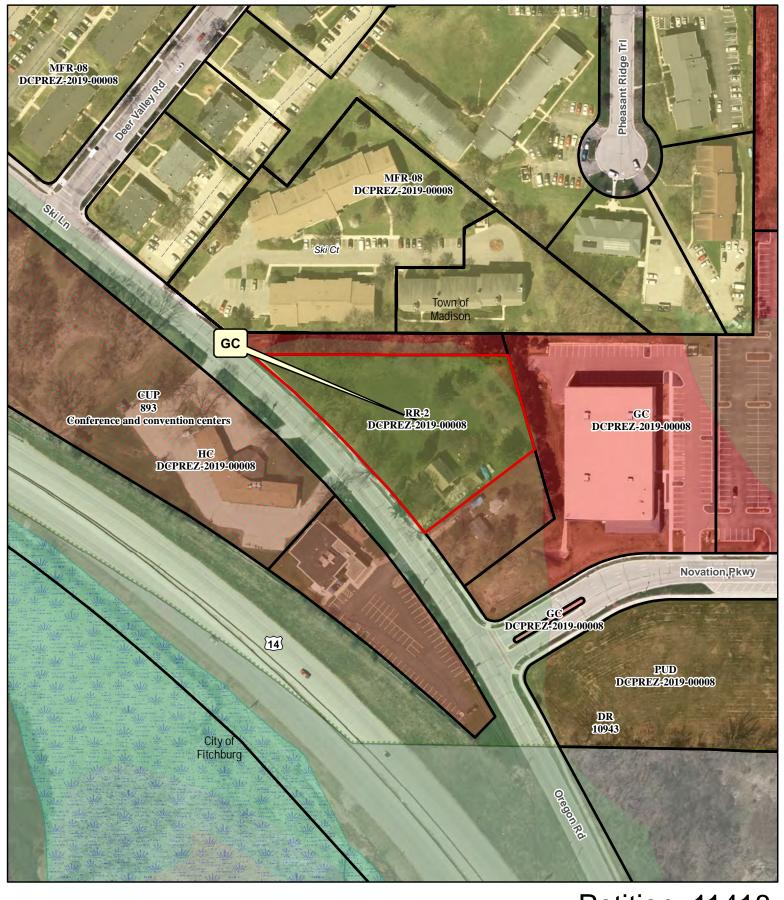
Form Version 03.00.03

## Dane County Rezone & Conditional Use Permit

Application Date	Petition Number
03/15/2019	DCPREZ-2019-11418
Public Hearing Date	C.U.P. Number
05/28/2019	

OV	VNER INFORMATION	ON			AC	BENT INFORMATI	ON	
OWNER NAME SKI LANE PROPER	TIES LLC	PHONE (with Area Code) (608) 220-777	TOM JACOBS			<i>n</i>	PHONE (with Area Code) (608) 220-7777	
BILLING ADDRESS (Numbe 2740 SKI LN	r & Street)	-1		ADDRESS (Number & Street) 812 E DAYTON ST #1507				
(City, State, Zip) MADISON, WI 53713			() N	(City, State, Zip) MADISON, WI 53703				
E-MAIL ADDRESS				-MAIL ADDRE		JACOBS.COM		
ADDRESS/L	OCATION 1	ADDRE	SS/L	OCATION	2	ADDRESS	S/LOCATION 3	
ADDRESS OR LOCATI	ON OF REZONE/CUP	ADDRESS OR L	OCATIO	ON OF REZO	NE/CUP	ADDRESS OR LOCA	ATION OF REZONE/CUP	
2733 SKI LN								
TOWNSHIP MADISON	SECTION 35	TOWNSHIP		SECTIO	ON	TOWNSHIP	SECTION	
PARCEL NUMBE	RS INVOLVED	PARCEL	UMBE	RS INVOLVE	D	PARCEL NUN	IBERS INVOLVED	
0709-354	-9940-6							
REA	SON FOR REZONE					CUP DESCRIPTIO	N	
ZONING ON ADJAC OWNER	SENT PARCELS UI	NDER SAME						
FROM DISTRICT:	TO DIST	RICT: ACI	RES	DANE C	OUNTY C	ODE OF ORDINANCE	SECTION ACRES	
RR-2 (Rural Resider 2 to 4 acres) District		1.5 District						
C.S.M REQUIRED?	PLAT REQUIRED?	DEED RESTRIC			CTOR'S TALS	SIGNATURE:(Owr	ner or Agent)	
Yes 🗹 No	☐ Yes ☑ No	Yes 🗹	No	» Н.	JH3			
Applicant Initials	Applicant Initials	_ Applicant Initials		ű		PRINT NAME:		
ZONING CODE CHANGED ZONING ORDINANCE. 3/14		ADISON ADOPTING	THE NEV	W DANE COU	NTY	DATE:		

Form Version 03.00.03



### Legend

Wetland > 2 Acres Significant Soils





Petition 11418 SKI LANE PROPERTIES

0 50 100 200 Feet

### Dane County Rezone & **Conditional Use Permit**

Application Date	Petition Number	
03/13/2019	DCPREZ-2019-11418	
Public Hearing Date	C.U.P. Number	
05/28/2019		

OWNER INFORMATION				AGENT INFORMATION				
OWNER NAME SKI LANE PROPERTIES LLC PHONE (with Area Code) (608) 220-7777			TATA DE SOUS	AGENT NAME TOM JACOBS		PHONE (with Area Code) (608) 220-7777		
BILLING ADDRESS (Number & Street) 2740 SKI LN		•		ADDRESS (Number & Stre 812 E DAYTON ST				
(City, State, Zip) MADISON, WI 53713				(City, State, Zip) MADISON, WI 537	03			
E-MAIL ADDRESS				E-MAIL ADDRESS TOMJ@JTHOMAS	JACOBS.COM			
ADDRESS/LOCATION	ON 1	AD	DRESS/L	OCATION 2	ADDRESS/L	OCATION 3		
ADDRESS OR LOCATION OF R	EZONE/CUP	ADDRESS	OR LOCATI	ON OF REZONE/CUP	ADDRESS OR LOCATIO	ON OF REZONE/CUP		
2733 SKI LN								
TOWNSHIP S MADISON	ECTION 35	TOWNSHIP		SECTION	TOWNSHIP	SECTION		
PARCEL NUMBERS INVO	LVED	PAR	CEL NUMBE	RS INVOLVED	PARCEL NUMBE	RS INVOLVED		
0709-354-9940-6	3							
REASON FO	OR REZONE				CUP DESCRIPTION			
ZONING ON ADJACENT P OWNER	ARCELS UN	IDER SAM	E					
FROM DISTRICT:	TO DISTR	ICT:	ACRES	DANE COUNTY C	ODE OF ORDINANCE SEC	TION ACRES		
RH-1 Rural Homes Constrict	-1 Commerci	ial District	1.5					
C.S.M REQUIRED? PLAT	REQUIRED?		STRICTION JIRED?	INSPECTOR'S INITIALS	SIGNATURE: Owner	or Agent)		
Yes No Ye  Applicant Initials Applicant	-9	Yes Applicant Initi	☑ No	НЈН3	PRINT NAME:	<u> </u>		
0	0	***************************************	0		Tom Ja	cobs mm		
					DATE: 3/13	[19		

Form Version 03.00.03

REVISED



### DANE COUNTY

### PLANNING DEVELOPMENT

### **Zoning Change Application**

**Zoning Division** Room 116, City-County Building 210 Martin Luther King Jr. Blvd. Madison, Wisconsin 53703-3342 Phone: (608) 266-4266

Fax: (608) 267-1540

Items that must be submitted with your application:

Written Legal Description of the proposed Zoning Boundaries Legal description of the land that is proposed to be changed. The description may be a lot in a plat, Certified Survey Map, or an exact metes and bounds description. A separate legal description is required for <u>each</u> zoning district proposed. The description shall include the area in acres or square feet.

See Exhibit A

Scaled Drawing of the location of the proposed Zoning Boundaries The drawing shall include the existing and proposed zoning boundaries of the property. All existing buildings shall be shown on the drawing. The drawing shall include the area in acres or square feet.

Owner's Name 5	Ki Lane Properties LLC	Agent's Nar	ne Tom	Jacobs	
Address & 12	E. Dayton St. # 150	Address	812 E. Day	ton 5t., +	1507
riione —	08 - 220 - 7777	– Phone –	608-220	1-7777 \ 1 thomas jac	53703
Email (	-0:4:	Email _			
Town: M	Parcel numbers affected:	032/07	09 - 354 -	9940-6	
Section:	Property address or local	tion: 2733	3 Ski La	ne, Madisin	WI 5391
Zoning District ch	nange: (To / From / # of acres)	From 6	SH-1 -	to (C-)	
Soil classifications	ns of area (percentages) Class I soi	ls:% C	ilass II soils:	_% Other: %	
O Separation of O Creation of a O Compliance for Other:  I bought  0 32 - 070  Novation  Lave, is  adjacent  2733 Ski	for existing structures and/or land uses  It this parcel in 2016 of  109-9920-4 (zoned C-1)  Cruter is zoned C-1. The  Zoned C-2. Cha  Inic the property in  It C-1 uses. This will  Lane and 27475ki Lane	along with  in the said  the parcel  using the  conformance  Il allow us  in uses	2747 Ski me transact across the s subject pa e with t to develop consistent	Lane, para tion, the a trest 2740 reel to C the immedia the entire with imm	ski -)



### **Dane County Planning and Development**

Room 116, City-County Building, Madison, Wisconsin 53703 Fax (608) 267-1540

March 15, 2019

Planning (608)266-4251, Rm. 116

Records & Support (608)266-4251, Rm. 116

Zoning (608)266-4266, Rm. 116

SKI LANE PROPERTIES, LLC 2733 SKI LANE MADISON WI 53713

RE: Update of Zoning Codes for Rezone Petition #11418

This letter is to confirm that the <u>Town of Madison</u> has adopted the new Dane County Zoning Ordinance. The only thing that changes your application are the titles of the zoning codes now used.

Attached is a copy of the text of the actual zoning ordinance code that now applies to your petition.

Please note that future development of the property may need additional Dane County permits. Information about other permits can be found on the Zoning Division website at <a href="https://www.countyofdane.com/zoning/">www.countyofdane.com/zoning/</a>, or by contacting the zoning office at 608-266-4251.

Please keep a copy of this letter for your records. If you have any questions, please contact the Dane County zoning office at 266-4251.

Sincerely,

Roger W. Lane III Zoning Administrator

### SURVEY PLAT

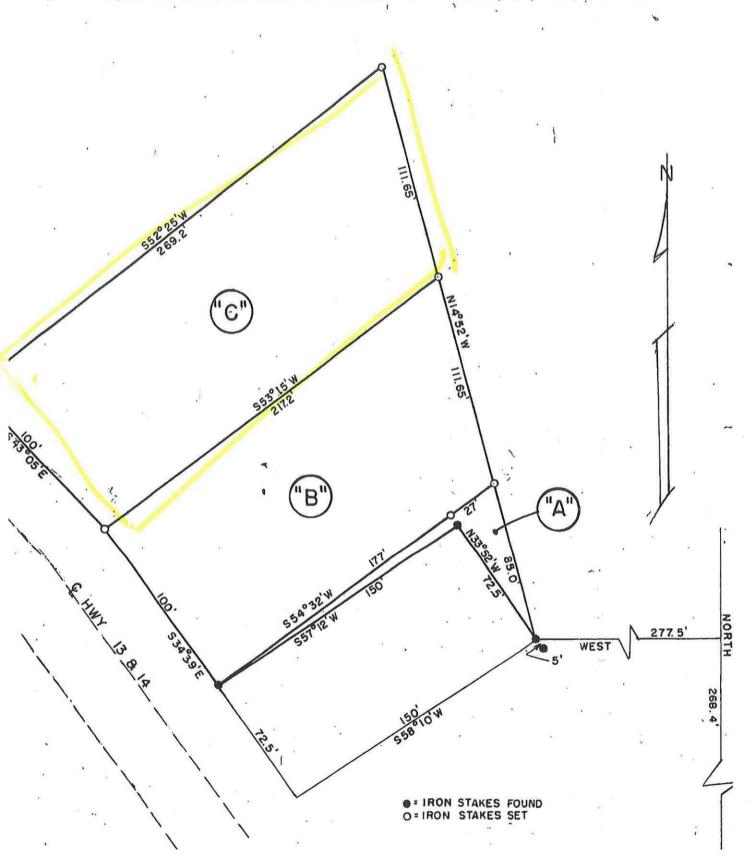
ALEX W. ELY DANE COUNTY COURT HOUSE MADISON, WISCONSIN DIAL 5-9411 EXT. 56

Map No. 2256

Name Address Description

JOHANNA SKOLASKI OREGON ROAD, MADISON, WIS. -

THREE PARCELS OF LAND IN THE SEI/4SEI/4 SEC. 35, T7N, R9E (MADISON).



### SURVEY PLAT

#### ALEX W. ELY

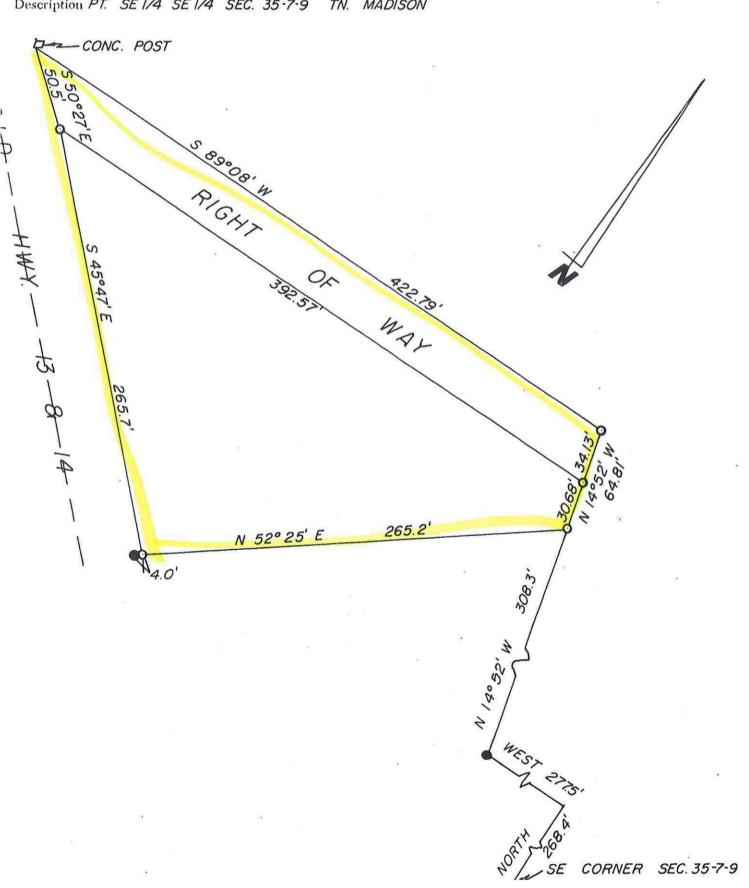
DANE COUNTY SURVEYOR

DANE COUNTY COURT HOUSE

MADISON, WISCONSIN

ALPINE 7-4611 - EXT. 365

Name MRS. J. SKOLASKI Address OREGON RD. MADISON, WIS. Description PT. SE I/4 SE I/4 SEC. 35-7-9 TN. MADISON Map No. 2723

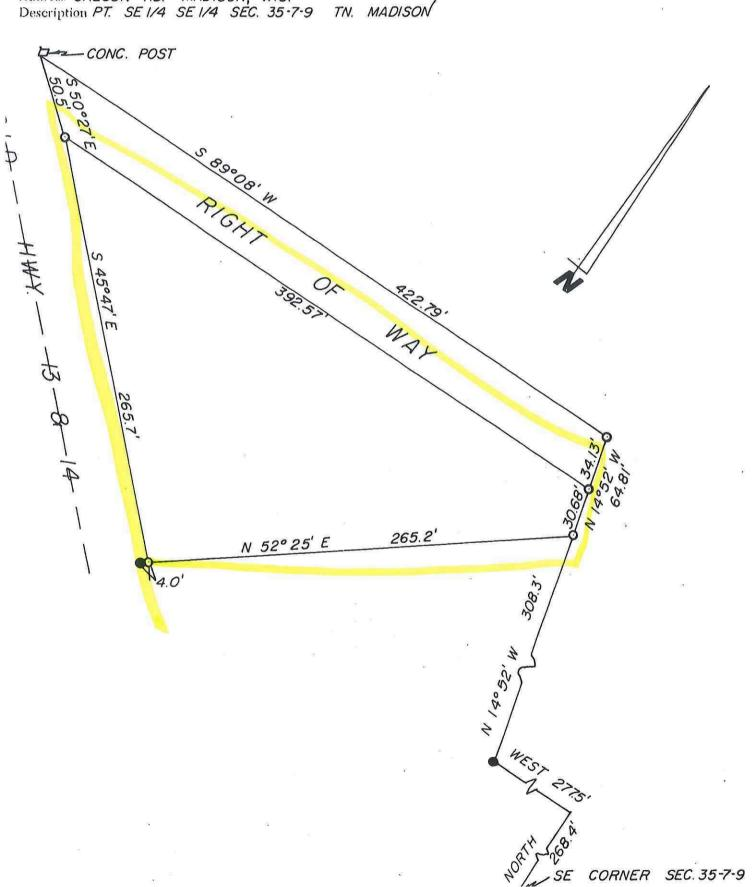


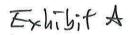
### SURVEY PLAT

#### ALEX W. ELY

DANE COUNTY SURVEYOR
DANE COUNTY COURT HOUSE
MADISON, WISCONSIN
ALPINE 7-4811 - EXT. 365

Name MRS. J. SKOLASKI Address OREGON RD. MADISON, WIS. Description PT. SE I/4 SE I/4 SEC. 35-7-9 TN. MAD Map No... 2723





DOCUMENT NO.



### State Bar of Wisconsin Form 1-2003 WARRANTY DEED

Document Name

THIS DEED, made between EDWIN R. WRIGHT a/k/a EDWIN R. WRIGHT, JR AND JULIA G. WRIGHT a/k/a JULIA WRIGHT, Husband and Wife ("Grantor", whether one or more), and SKI LANE PROPERTIES, LLC, ("Grantee", whether one or more).

Grantor for a valuable consideration, conveys to Grantee the following described real estate, together with the rents, profits, fixtures and other appurtenant interests, in **DANE** County, State of Wisconsin ("Property") (if more space is needed, please attach addendum):

See Attached Exhibit "A"

Grantor warrants that the title to the Property is good, indefeasible in fee simple and free and clear of encumbrances except: Municipal and zoning ordinances and agreements entered under them, recorded easements for the distribution of utility and municipal services, recorded building and use restrictions and covenants, present uses of the Property in violation of the foregoing disclosed in Seller's Real Estate Condition Report, general taxes levied in the year of closing and:

2747 Ski Ln, tax roll parcel number: 032/0709-354-9920-0 is income property 2733 Ski Ln, tax roll parcel number: 032/0709-354-9940-6 is homestead property



#### KRISTI CHLEBOWSKI DANE COUNTY REGISTER OF DEEDS

### DOCUMENT # 5006769

07/16/2013 3:21 PM Trans. Fee: 1365.00 Exempt #: Rec. Fee: 30.00 Pages: 2

Recording Area

Name and Return Address:

SKI LANE PROPERTIES, LLC 2740 SKI LN MADISON, WI 53713

STATE OF STA

032/0709-354-9940-6

See Attached for Additional Parcels

Parcel Identification Number (PIN)

Dated July 1, 2013

Darrill J. Wright as POA FOR Edwin R. (SEAL)  DARRILL J. WRIGHT AS POA FOR EDWIN R,  WRIGHT  WRIGHT	Las POA for Julia G. Wrig
---	---------------------------

AUTHENTICATION  Signature(s) authenticated this day of, 20	ACKNOWLEDGMENT STATE OF WISCONSIN COUNTY OF DANE  ss	
TITLE: MEMBER STATE BAR OF WISCONSIN  (If not, authorized by § 706.06, Wis. Stats.)	Personally came before me this July 1, 2013, the above named  EDWIN R. WRIGHT AND JULIA G. WRIGHT to me known to be the person(s) who executed the foregoing instrument and acknowledge the same.	)
THIS INSTRUMENT WAS DRAFTED BY Dane County Title Company	* Dande G. Schmitt	_
ATTY E. Kanikula / WS / C-13058263	Notary Public, State of WISCONSIN	
Except as to manner grantee takes title	My Commission is permanent. (If not, state expiration date: 🐰 🛮 🖊 🖟	)

(Signatures may be authenticated or acknowledged. Both are not necessary.)

NOTE: THIS IS A STANDARD FORM. ANY MODIFICATIONS TO THIS FORM SHOULD BE CLEARLY IDENTIFIED.

\*Type name below signatures.

FORM NO. 1-2003\_

Exhibit A

These parcels are currently

EXHIBIT "A"

#### PARCEL A:

A piece or parcel of land located in the Southeast One-Quarter of the Southeast One-Quarter (SE1/4 SE1/4) of Section Thirty-five (35), Township Seven (7) North, Range Nine (9) East, in the Town of Madison, Dane County, Wisconsin, and described more fully as follows: Beginning at an iron stake which is North 268.4 feet and West 277.5 feet and North 14° 52' West, 196.65 feet from the Southeast corner of said Section 35; thence continue North 14° 52' West, 111.65 feet; thence South 52° 25' West, 269.2 feet to an iron stake on the Northeasterly line of U.S. Highway 13 & 14; thence South 43° 05' East, 100 feet; thence North 53° 15' East, 217.2 feet to the point of beginning.

#### AND

A parcel of land located in the Southeast One-Quarter of the Southeast One-Quarter (SE1/4 SE1/4) of Section Thirty-five (35), Township Seven (7) North, Range Nine (9) East, in the Town of Madison, Dane County, Wisconsin, more particularly described as follows: Commencing at the Southeast corner of said Section 35; thence North along the East section line, 268.4 feet; thence West, 277.5 feet to an iron stake; thence North 14° 52' West, 308.3 feet to an iron stake at the point of beginning of this description; thence continuing North 14° 52' West, 30.68 feet to an iron stake; thence South 89° 08' West, 392.57 feet to an iron stake on the Northerly right-of-way line of old highway #13 & #14; thence South 45° 47' East, along said old right-of-way line, 265.7 feet to an iron stake; thence North 52° 25' East, 265.2 feet to the point of beginning.

TAX ROLL PARCEL NUMBER: 032/0709-354-9940-6 ADDRESS PER TAX ROLL: 2733 SKI LN.

#### PARCEL B:

A parcel of land located in the Southeast One-Quarter of the Southeast One-Quarter (SE1/4 SE1/4) of Section Thirty-five (35), Township Seven (7) North, Range Nine (9) East, in the Town of Madison, Dane County, Wisconsin, more fully described as follows: Commencing at the Southeast corner of said Section 35; thence North, 268.4 feet; thence West, 277.5 feet to an iron stake; thence North 14° 52' West, 85.0 feet to an iron stake and the point of beginning of this description; thence continuing North 14° 52' West, 111.65 feet to an iron stake; thence South 53° 15' West, 217.2 feet to an iron stake on the Northeast right of way line of Ski Lane; thence South 34° 39' East, 100 feet to an iron stake; thence North 54° 32' East, 177 feet to the point of beginning.

TAX ROLL PARCEL NUMBER: 032/0709-354-9920-0 ADDRESS PER TAX ROLL: 2747 SKI LN.

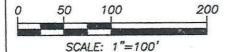
this parcel is already

# NOVATION CAMPUS II

ALL OF LOTS 7, 8, 9, AND 10 OF NOVATION TECHNOLOGY CAMPUS, ALL OF LOT 1, CERTIFIED SURVEY MAP 10614, ALL OF LOTS 1, 2, 3, AND 4, OF CERTIFIED SURVEY MAP 6012, ALL OF VACATED LAKE GEORGE ROAD, ALL OF VACATED ROMA ROAD, PART OF THE NORTHEAST 1/4 AND SOUTHEAST 1/4 OF THE SOUTHEAST 1/4 OF SECTION 35, AND PART OF THE NORTHWEST 1/4 AND SOUTHWEST 1/4 OF THE SOUTHWEST 1/4 OF SECTION 36, ALL IN TOWNSHIP 7 NORTH, RANGE 9 EAST, TOWN OF MADISON, DANE COUNTY. WISCONSIN



#4483892



#### LEGEND

SECTION CORNER MONUMENT AS NOTED

3/4" REBAR FOUND

■ 1-1/4" REBAR FOUND

1" IRON PIPE FOUND

RAILROAD SPIKE FOUND

O 1-1/4" X 30" REBAR SET, WEIGHING 4.30 LB/LN.FT.,
ALL OTHER LOT CORNERS ARE MARKED BY A 3/4" X 24"

REBAR SET, WEIGHING 1.50 LB/LN. FT.

PREVIOUSLY RECORDED INFORMATION

///////////////////// BUILDING

PLAT BOUNDARY LINE

LOT LINE

RIGHT-OF-WAY LINE

EXISTING LOT LINE

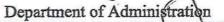
EASEMENT LINE

OCNITED! INIE

There are no objections to this plat with respect to Secs. 236.15, 236.16, 236.20 and 236.21(1) and (2), Wis Stats. as provided by s. 236.12, Wis. Stats.

Certified November 18,20 DF

Reni h. Down



			CUR	VE TABLE	-
CURVE	RADIUS	DELTA	CHORD BEARING	CHORD	A
C1	1943.08'	06*07'16"	N 31°54'57" W	207.49	20
C2	1943.08'	00'44'57"	N 29°13'48" W	25.41	2.
C3	1943.08'	03'47'08"	N 31°29'50" W	138.36	13
C4	1943.08'	01°35'11"	N 34'11'00" W	53.80'	5
C5	1947.08'	01*29'26"	N 49°25'11" W	50.65	. 5
C6	183.00'	15*04'29"	S 81'49'41" E	48.01'	4
C7	15.00'	105'00'00"	N 53'12'34" E	23.80'	2
C8	285.00'	74*37'16"	N 38'01'12" E	345.50	37
C9	285.00'	03'39'12"	N 02'32'10" E	18.17	1
C10	285.00'	70°58'04"	N 39°50'48" E	330.87	35
C11	15.00'	89*40'53"	N 44*07'53" W	21.15	2
C12	215.00'	90°16'42"	N 45'50'55" E	304.79	33
C13	215.00'	07'12'18"	N 04°18'43" E	27.02	2
C14	215.00'	83'04'24"	N 49°27'04" F	285 13'	.31

N 68'31'40" W

26.19"

13.04'34"

115.00



THE RIGHT TO SERVE THIS
ITS IS NOT TO BE
RIVATE UTILITIES SUCH AS
WATER UTILITIES, EXCEPT
PLAT.

SURFACE DRAINAGE SWALE AT RAINAGE SWALE SHALL BE EACH PRINCIPAL STRUCTURE UNLESS MODIFIED WITH THE N ENGINEER. THE FINAL GRADE HAN 6 INCHES WITHOUT PRIOR MADISON ENGINEER AND THE COMPANIES.

NCED TO THE WISCONSIN THE WEST LINE OF THE TH, RANGE 9 EAST, BEARS

IDARY ARE HEREBY

iTHS.

5, DRIVE LANES) ON LOTS
YEAR STORM EVENT
STRUCTURE OPENING IN
THRESHOLD, WINDOW SILL)
20-YEAR STORM EVENT
ON CITY OF MADISON
845.60.

RETAINED BY MID-TOWN

EN GRANTED A
WHICH ALLOWS THE
UNTIL SUCH TIME AS
PERTY.

CESS HIGHWAY PURSUANT

Y CUL-DE-SAC PROVIDED 10. 4480414

CTIONS FOR MAINTENANCE ENT NO. 4472984.

GAS PUMPS

GAS PUMPS -

		The Control Of Control			U1.U1	J 10 14 00 E	3 20 38 26 E
C28	115.00	27'40'59"	S 13'07'56" E	55.02'	55.56'	S 26'58'26" E	S 00°42'34" W
C29	188.93'	55*17'38"	S 28'21'23" W	175.34	182.33'	S 00'42'34" W	S 56°00'12" W
C30	215.00'	33°56'10"	S 72°58'17" W	125.49	127.34	S 56'00'12" W	S 89'56'22" W
C31	200.00'	30°50'31"	S 74°31'06" W	106.36	107.66'	S 89'56'22" W	S 59°05'50" W
C32	25.00'	87'30'46"	N 77°08'47" W	34.58'	38.18'	S 59'05'50" W	N 33'23'24" W
C33	25.00'	88'42'06"	N 14°44'47" E	34.95	38.70'	N 29°36'16" W	N 59'05'50" E
C34	200.00'	30.50,31"	N 74°31'06" E	106.36	107.66	N 59°05'50" E	N 89'56'22" E
C35	285.00'	33°56'10"	N 72°58'17" E	166.35	168.80'	N 89°56'22" E	N 56°00'12" E
C36	258.93'	09*53'51"	N 51°03'16" E	44.67	44.73'	N 56'00'12" E	N 46'06'21" E
C37	15.00'	75'40'44"	N 83°56'42" E	18.40	19.81	N 46°06'21" E	S 58'12'56" E
C38	185.00'	16°51'02"	S 66°38'27" E	54.21	54.41	S 58°12'56" E	S 75'03'57" E
C39	5.00'	180'00'00"	N 08'35'34" E	10.00	15.71'	N 81°24'26" W	S 81°24'26" E
C40	5.00'	180°00'00"	S 08'35'34" W	10.00	15.71	S 81°24'26" E	N 81°24'26" W
C41	4.00'	180°00'00"	N 30°54'10" W	8.00'	12.57'	S 59°05'50" W	N 59°05'50" E
C42	4.00'	180°00'00"	S 30°54'10" E	8.00'	12.57	N 59'05'50" E	S 59'05'50" W
C43	60.00'	152*52'17"	S 81°32'25" E	116.65	160.09'	.S 05°06'16" E	N 22°01'27" E
C44	25.00'	68*36'38"	N 56°19'46" E	28.18'	29.94	N 22°01'27" E	S 89°21'55" E

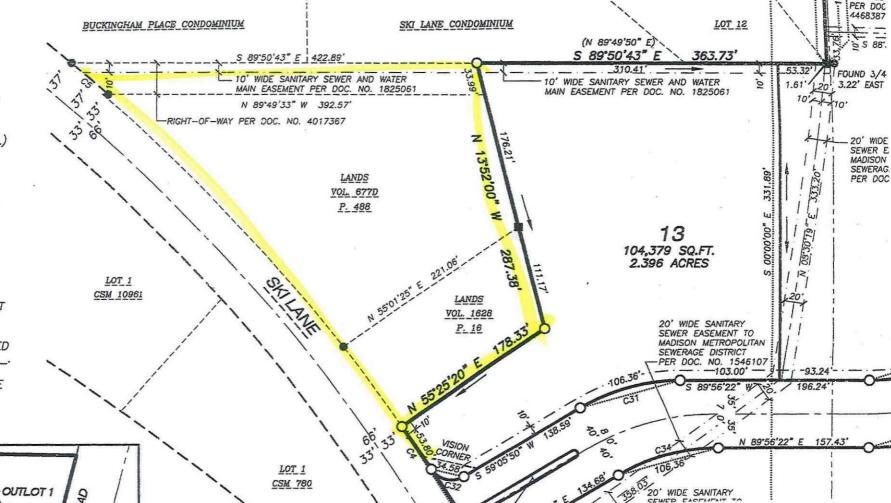
107 H

01

NO.'S 44758 & 44

> MA!N DOC.

SEWER A MAIN EAS DOC. NO PARTIALL



2851 SKI LANE LLC UNIT #301 345 W WASHINGTON AVE MADISON, WI 53703

LAURA J WRIGHT UNIT C 201 SKI CT MADISON, WI 53713 LALMANI SINGH 202H SKI CT MADISON, WI 53713

CASTILLE AFFORDABLE HOUSING STE 310 402 GAMMON PL MADISON, WI 53719 PHEASANT RIDGE APARTMENTS LLC STE 301 345 W WASHINGTON AVE MADISON, WI 53703 DANIEL H ANDERSON UNIT A 204 SKI CT MADISON, WI 53713

MOORE APARTMENTS LLC 1819 ST ALBERT DR SUN PRAIRIE, WI 53590 JAMES A BANDT UNIT D 201 SKI CT MADISON, WI 53713

ANGELO BANFI UNIT #22 608 SAN VICENTE BLVD SANTA MONICA, CA 90402

MICHAEL R MOTIFF 1508 BLUE HERON WAY OREGON, WI 53575

VIRGIL A HOUFF 16983 79TH AVE N MAPLE GROVE, MN 55311 JANEL R BRANNIGAN UNIT D 206 SKI CT MADISON, WI 53713

WH MISTWOOD LLC STE 300 1525 KAUTZ RD WEST CHICAGO, IL 60185

SANDRA L GRUNKE UNIT H 201 SKI CT MADISON, WI 53713 ANGELO BANFI APT 22 608 SANVICENTE BLVD SANTA MONICA, CA 90402

LUE VUE 5258 NATURE DR SUN PRAIRIE, WI 53590 ANGELO BANFI APT 22 608 SAN VECENTE BLVD SANTA MONICA, CA 90402 SAMUEL JAMES 6907 SILVER DAWN DR MADISON, WI 53718

PHEASANT RIDGE APARTMENTS LLC STE 301 345 W WASHINGTON AVE MADISON, WI 53703

MARIE G DANEK UNIT D 202 SKI CT MADISON, WI 53713 ANGLINIA WASHINGTON UNIT H 204 SKI CT MADISON, WI 53713

WH MISTWOOD LLC STE 109 324 W STATE ST GENEVA, IL 60134 MARIA T TEJEDA UNIT E 203 SKI CT MADISON, WI 53713 TAMRA M ABBOTT UNIT A 206 SKI CT MADISON, WI 53713

LUE VUE APT C 5004 CAMDEN RD MADISON, WI 53716 WARREN R WERNER UNIT F 203 SKI CT MADISON, WI 53713 IDELFONSO BANDERAS UNIT B 206 SKI CT MADISON, WI 53713

JULIE A BANGS UNIT B 201 SKI CT MADISON, WI 53713 BRUNER LIVING TR, IVAN L 5555 ODANA RD MADISON, WI 53719 ANGELO BANFI APT 22 608 SAN VICENTE BLVD SANTA MONICA, CA 90402 ANGELO BANFI UNIT #22 608 SAN VICENTE BLVD SANTA MONICA, CA 90402 JEROME G MURPHY APT 305 5815 AMERICAN PKWY MADISON, WI 53718 BRIAN P MILLER 123 SKI CT MADISON, WI 53713

DEBRA D MCCUSKY 7126 VALEWOOD SAN ANTONIO, TX 78240

BARBARA A PRESCOTT APT 126 5815 AMERICAN PKWY MADISON, WI 53718 Current Owner UNIT #301 345 W WASHINGTON AVE MADISON, WI 53703

JUAN ELIAS 202-G SKI CT MADISON, WI 53713 AARON TRUTTSCHEL UNIT G 204 SKI CT MADISON, WI 53716 NOVATION TECHNOLOGY CAMPUS OWNERS ASSOCIATION INC STE 200 145 E BADGER RD MADISON, WI 53713

MARJORIE L REYNOLDS UNIT C 203 SKI CT MADISON, WI 53713 ANDREW JACKSON UNIT G 206 SKI CT MADISON, WI 53713 MID-TOWN CENTER LLC UNIT #301 345 W WASHINGTON AVE MADISON, WI 53703

ALAN HEIDEMANN 203D SKI LN MADISON, WI 53713 ALISON BROOKS 103 SKI CT MADISON, WI 53713 SKI LANE PROPERTIES LLC 2740 SKI LN MADISON, WI 53713

JOHN A KOCH UNIT A 203 SKI CT MADISON, WI 53713 JAMES D KLEIN 206-H SKI CT MADISON, WI 53713 JACOBS COOPERAGE LLC 6204 S HIGHLANDS AVE MADISON, WI 53705

WISCONSIN ELITE SPORTS WARHAWKS LLC 379 GROVE ST LAKE MILLS , WI 53551 DANIEL N HATCH 101 SKI CT MADISON, WI 53713 2650 NOVATION PARKWAY LLC UNIT #301 345 W WASHINGTON AVE MADISON, WI 53703

JASON M BEDNAR 203 G SKI LN MADISON, WI 53713 CHARLES D WHITE 117 SKI CT MADISON, WI 53713

COURTNEY J ROBINSON 203 SKI CT MADISON, WI 53713 MICHAEL M PIECHOWSKI 119 SKI CT MADISON, WI 53713

STEVEN E TOPP 2021 MUSTANG DR PRAIRIE DU SAC, WI 53578 KIERSTEN J KANSTEINER 121 SKI CT MADISON, WI 53713 AVERY KANSTEINER 105 SKI CT MADISON, WI 53713 BLACK HAWK COUNCIL OF GIRL SCOUTS INC 2710 SKI LN MADISON. WI 53713 WH MISTWOOD LLC STE 300 1525 KAUTZ RD WEST CHICAGO, IL 60185

PESANTE REV TR 815 RANCHETTE PL CALHAN, CO 80808

SKI LANE PROPERTIES LLC 2740 SKI LN MADISON, WI 53713 WH MISTWOOD LLC STE 300 1525 KAUTZ RD WEST CHICAGO, IL 60185

MCNEIL 1997 REV TR 111 SKI CT MADISON, WI 53713

JOHANNA SKOLASKI NOT PROVIDED NOT PROVIDED, WI 99999 WH MISTWOOD LLC STE 300 1525 KAUTZ RD WEST CHICAGO, IL 60185

Current Owner 113 SKI CT MADISON, WI 53705 MID-TOWN CENTER LLC UNIT #301 345 W WASHINGTON AVE MADISON, WI 53703 PORCHLIGHT INC 306 N BROOK ST MADISON, WI 53715

GEORGE W GJERMUNDSON 107 SKI CT MADISON, WI 53713 DANE COUNTY RM 114 210 MARTIN LUTHER KING JR BLVD MADISON, WI 53703 LUE VUE APT C 5004 CAMDEN RD MADISON, WI 53716

NANCY R KELLY 115 SKI CT MADISON, WI 53713 CASTILLE AFFORDABLE HOUSING STE 310 402 GAMMON PL MADISON, WI 53719 JEANINE M BATTERTON 201A SKI CT MADISON, WI 53713

WH MISTWOOD LLC STE 109 324 W STATE ST GENEVA, IL 60134 CASTILLE AFFORDABLE HOUSING STE 310 402 GAMMON PL MADISON, WI 53719 JOSHUA S NELSON 210 N YELLOWSTONE DR MADISON, WI 53705

WH MISTWOOD LLC STE 109 324 W STATE ST GENEVA, IL 60134 CASTILLE AFFORDABLE HOUSING STE 310 402 GAMMON PL MADISON, WI 53719 Current Owner UNIT 201F 201 SKI CT MADISON, WI 53713

WH MISTWOOD LLC STE 109 324 W STATE ST GENEVA, IL 60134 C&L CONSTRUCTION LLC APT 9 219 DEER VALLEY RD MADISON, WI 53713 KEVIN M SISCO 1255 EDWARDS AVE LAKEWOOD, OH 44107

BLACK HAWK COUNCIL OF GIRL SCOUTS INC 2710 SKI LN MADISON, WI 53713 C&L CONSTRUCTION LLC APT 9 219 DEER VALLEY RD MADISON, WI 53713 SHELLEY LEWIS UNIT A 202 SKI CT MADISON, WI 53713

