Dane County Rezone & Conditional Use Permit

Application Date	Petition Number
04/19/2019	DCPREZ-2019-11399
Public Hearing Date	C.U.P. Number
03/26/2019	

OV	VNER INFORMATI	ON	A	GENT INFORMATION	I	
OWNER NAME CHADWICK IRREV	TR, BETTY J	PHONE (with Area Code) (608) 438-6783	AGENT NAME □		PHONE (with Area Code)	
BILLING ADDRESS (Numbe 3334 COUNTY HIG		•	ADDRESS (Number & Stree	et)		
(City, State, Zip) DEERFIELD, WI 53	531		(City, State, Zip)			_
E-MAIL ADDRESS bettybooprt34@gma	ail.com		E-MAIL ADDRESS			_
ADDRESS/L	OCATION 1	ADDRESS	/LOCATION 2	ADDRESS/LO	OCATION 3	
ADDRESS OR LOCATI	ON OF REZONE/CUP	ADDRESS OR LOCA	TION OF REZONE/CUP	ADDRESS OR LOCATION	ON OF REZONE/CUP	
south of 1466 SCHA	DEL RD					
TOWNSHIP CHRISTIANA	SECTION 6	TOWNSHIP	SECTION	TOWNSHIP	SECTION	
PARCEL NUMBE	ERS INVOLVED	PARCEL NUM	BERS INVOLVED	PARCEL NUMBE	RS INVOLVED	
0612-061	-8500-9					
REA	ASON FOR REZONE			CUP DESCRIPTION		
FROM DISTRICT:	TO DIST	RICT: ACRES	DANE COUNTY C	ODE OF ORDINANCE SEC	TION ACRES	
FP-35 (General Farmland Preservati District	RR-2 (Rural Residential, 2 acres) Distric					
C.S.M REQUIRED?	PLAT REQUIRED?	DEED RESTRICTION REQUIRED?	INSPECTOR'S INITIALS	SIGNATURE:(Owner o	or Agent)	
☑ Yes ☐ No	Yes 🗹 No	Yes 🗹 No	SSA1			
Applicant Initials	Applicant Initials	Applicant Initials	_	PRINT NAME:		
				DATE:		

Form Version 03.00.03

Dane County Rezone & Conditional Use Permit

Application Date	Petition Number	
01/15/2019	DCPREZ-2019-11399	
Public Hearing Date	C.U.P. Number	
03/26/2019		

Code) Code)	OI	TON		A	AGENT INFORMATION			
Colly, State, Zip) Colly, State, Zip, Col		Code)				PHONE (with Area Code)		
DEERFIELD, WI 53531 E-MAIL ADDRESS bettybooprt34@gmail.com ADDRESS/LOCATION 1 ADDRESS/LOCATION 2 ADDRESS/LOCATION 2 ADDRESS/LOCATION 2 ADDRESS OR LOCATION OF REZONE/CUP SOUth of 1466 SCHADEL RD TOWNSHIP CHRISTIANA 6 PARCEL NUMBERS INVOLVED O612-061-8500-9 REASON FOR REZONE CREATING ONE RESIDENTIAL LOT SEE PROM DISTRICT: A-1Ex Exclusive Ag District C.S.M REQUIRED? PLAT REQUIRED? DEED RESTRICTION REQUIRED? DEED RESTRICTION INSPECTOR'S SIGNATURE:(Owner or Agent) REQUIRED? PARCEL NUMBERS INVOLVED DISTRICT: A-1Ex Exclusive Ag District C.S.M REQUIRED? PLAT REQUIRED? DEED RESTRICTION REQUIRED? DEED RESTRICTION INSPECTOR'S SIGNATURE:(Owner or Agent) REQUIRED? PLAT REQUIRED? PLAT REQUIRED? DEED RESTRICTION REQUIRED?	BILLING ADDRESS (Number 3334 COUNTY HIG							
ADDRESS/LOCATION 1 ADDRESS/LOCATION 2 ADDRESS/LOCATION 2 ADDRESS OR LOCATION OF REZONE/CUP BOUTH OF 1466 SCHADEL RD TOWNSHIP CHRISTIANA SECTION CHRISTIANA 6 PARCEL NUMBERS INVOLVED PARCEL NUMBERS INVOLVED O612-061-8500-9 REASON FOR REZONE CREATING ONE RESIDENTIAL LOT SEE REVISED FROM DISTRICT: A-1EX Exclusive Ag District C.S.M REQUIRED? PLAT REQUIRED		531			(City, State, Zip)			
ADDRESS OR LOCATION OF REZONE/CUP ADDRESS OR LOCATION OF REZONE/CUP ADDRESS OR LOCATION OF REZONE/CUP SOUTH OF 1466 SCHADEL RD TOWNSHIP CHRISTIANA SECTION FOR RECTION O612-061-8500-9 REASON FOR REZONE CREATING ONE RESIDENTIAL LOT SEE REVISED FROM DISTRICT: TO DISTRICT: A-1EX Exclusive Ag District C.S.M REQUIRED? PLAT REQUIRED? DEED RESTRICTION INSPECTOR'S INITIALS SIGNATURE:(Owner or Agent) REQUIRED? PLAT REQUIRED? PLAT REQUIRED? DEED RESTRICTION REQUIRED? NO SSA1 BELLY C.S.M. BELLY C.S.M. BELLY C.S.M.		ail.com			E-MAIL ADDRESS			
SOUTH OF 1466 SCHADEL RD TOWNSHIP CHRISTIANA SECTION TOWNSHIP CHRISTIANA SECTION TOWNSHIP SECTION PARCEL NUMBERS INVOLVED PARCEL NUMBERS INVOLVED PARCEL NUMBERS INVOLVED PARCEL NUMBERS INVOLVED CUP DESCRIPTION SEE RESULTSED FROM DISTRICT: TO DISTRICT: A-1Ex Exclusive Ag District A-1Ex Exclusive Ag District C.S.M REQUIRED? PLAT REQUIRED? DEED RESTRICTION REQUIRED? INSPECTOR'S INITIALS SIGNATURE:(Owner or Agent) REQUIRED? PLAT REQUIRED?	ADDRESS/L	OCATION 1			OCATION 2	ADDRESS/LOCATION 3 ADDRESS OR LOCATION OF REZONE/CU		
TOWNSHIP CHRISTIANA SECTION 6 TOWNSHIP SECTION TOWNSHIP SECTION TOWNSHIP SECTION TOWNSHIP SECTION TOWNSHIP SECTION TOWNSHIP SECTION SECTION OF A TEXA SECTION TOWNSHIP SECTION TOWNSHIP SECTION SECTION OF A TEXA SECTION TOWNSHIP SECTION TOWNSHIP SECTION SE	ADDRESS OR LOCAT	ON OF REZONE/CUP			ON OF REZONE/CUP			
CHRISTIANA 6 PARCEL NUMBERS INVOLVED D612-061-8500-9 REASON FOR REZONE CREATING ONE RESIDENTIAL LOT SEE REVISED FROM DISTRICT: TO DISTRICT: A-1Ex Exclusive Ag Objective District C.S.M REQUIRED? PLAT REQUIRED? DEED RESTRICTION DEED RESTRICTION INSPECTOR'S INITIALS SIGNATURE:(Owner or Agent) REQUIRED? NO Yes No Yes No SSA1	south of 1466 SCHA	ADEL RD						
REASON FOR REZONE CREATING ONE RESIDENTIAL LOT SEE REVISED FROM DISTRICT: TO DISTRICT: ACRES DANE COUNTY CODE OF ORDINANCE SECTION A-1Ex Exclusive Ag District C.S.M REQUIRED? PLAT REQUIRED? DEED RESTRICTION REQUIRED? INSPECTOR'S INITIALS Yes NO Yes NO Yes NO SSA1			TOWNSHIP		SECTION	TOWNSHIP	SECTION	
REASON FOR REZONE CREATING ONE RESIDENTIAL LOT SEE REVISED FROM DISTRICT: TO DISTRICT: ACRES DANE COUNTY CODE OF ORDINANCE SECTION A-1Ex Exclusive Ag District District District District District District SIGNATURE: (Owner or Agent) C.S.M REQUIRED? PLAT REQUIRED? DEED RESTRICTION REQUIRED? INITIALS Yes No Yes No Yes No SSA1	PARCEL NUMBI	RS INVOLVED	PA	RCEL NUMBI	ERS INVOLVED	PARCEL NU	MBERS INVOLVED	
SEE REVISED FROM DISTRICT: TO DISTRICT: ACRES DANE COUNTY CODE OF ORDINANCE SECTION A-1EX Exclusive Ag RH-1 Rural Homes District C.S.M REQUIRED? PLAT REQUIRED? DEED RESTRICTION REQUIRED? INITIALS Yes No Yes No Yes No SSA1	0612-061	-8500-9						
SEE REVISED FROM DISTRICT: TO DISTRICT: ACRES DANE COUNTY CODE OF ORDINANCE SECTION A-1Ex Exclusive Ag District C.S.M REQUIRED? PLAT REQUIRED? DEED RESTRICTION REQUIRED? INITIALS Yes No Yes No Yes No SSA1	RE/	ASON FOR REZONE				CUP DESCRIPTION	ON	
A-1Ex Exclusive Ag			5.	EE	KEVI.	SED		
C.S.M REQUIRED? PLAT REQUIRED? DEED RESTRICTION INSPECTOR'S INITIALS Ves No Yes No Yes No SSA1 District District District District Deed Restriction INSPECTOR'S INITIALS SIGNATURE:(Owner or Agent) REQUIRED? SSA1	FROM DISTRICT:	TO DIST	RICT:	ACRES	DANE COUNTY O	ODE OF ORDINANCE	SECTION ACRES	
Yes □ No □ Yes ☑ No □ Yes ☑ No □ SSA1 Betty ○ Chadu			lomes	2.0				
SSA1 Belly Chadle	C.S.M REQUIRED?	PLAT REQUIRED?				SIGNATURE:(Ow	ner or Agent)	
		BC-	- 0.0		SSA1		Chadwiel	
Betty J CHADW						Betty J	CHADWICK	
DATE: 1-15-19						1	19	

Form Version 03.00.03



PLANNING DEVELOPMENT

Zoning Change Application

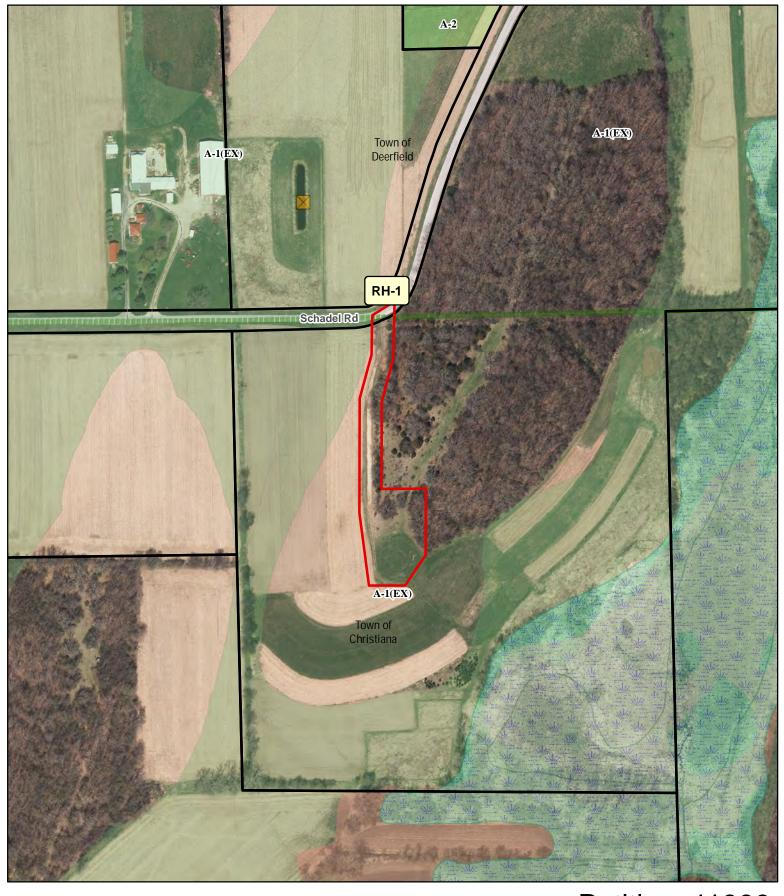
Zoning Division Room 116, City-County Building 210 Martin Luther King Jr. Blvd. Madison, Wisconsin 53703-3342

Phone: (608) 266-4266 Fax: (608) 267-1540

Items that must be submitted with your application:

- Written Legal Description of the proposed Zoning Boundaries
 Legal description of the land that is proposed to be changed. The description may be a lot in a plat,
 Certified Survey Map, or an exact metes and bounds description. A separate legal description is required for each zoning district proposed. The description shall include the area in acres or square feet.
- Scaled Drawing of the location of the proposed Zoning Boundaries
 The drawing shall include the existing and proposed zoning boundaries of the property. All existing buildings shall be shown on the drawing. The drawing shall include the area in acres or square feet.

	and the state of t	
Owner's N	Name Botty CHADWICK Agent's Name 0612-00	61-8500-9
	3334 Cty Rd W Deerfiel Address	
Phone	608-438-6783 Phone —	
Email	betty boop rt 34@gmail Email	
Town: ()	Phristiana Parcel numbers affected: 66/2-06/-8500	-9
Section:_	South of 1466 Property address or location: Schadel Rd, Dec	erfield
Zoning Dis	District change: (To / From / # of acres) Qq & RHI 2 acre	D :
	<u> </u>	
Narrative: O Separ	e: (reason for change, intended land use, size of farm, time schedule) aration of buildings from farmland ation of a residential lot appliance for existing structures and/or land uses er:	Constant and the second
	eation of hot for House - Current	rouse:
loc	cated at 3334 Cty Rd W. Dearfie	2/4
- bu	urned down on Oct 25, 2018, 1	vent to
rel	locate to another part of farm	n .
t ====		
		<i>y</i>
m	and the state of t	Ho Union
	that I am the owner or have permission to act on behalf of the owner of the property. Date:	1-15-19



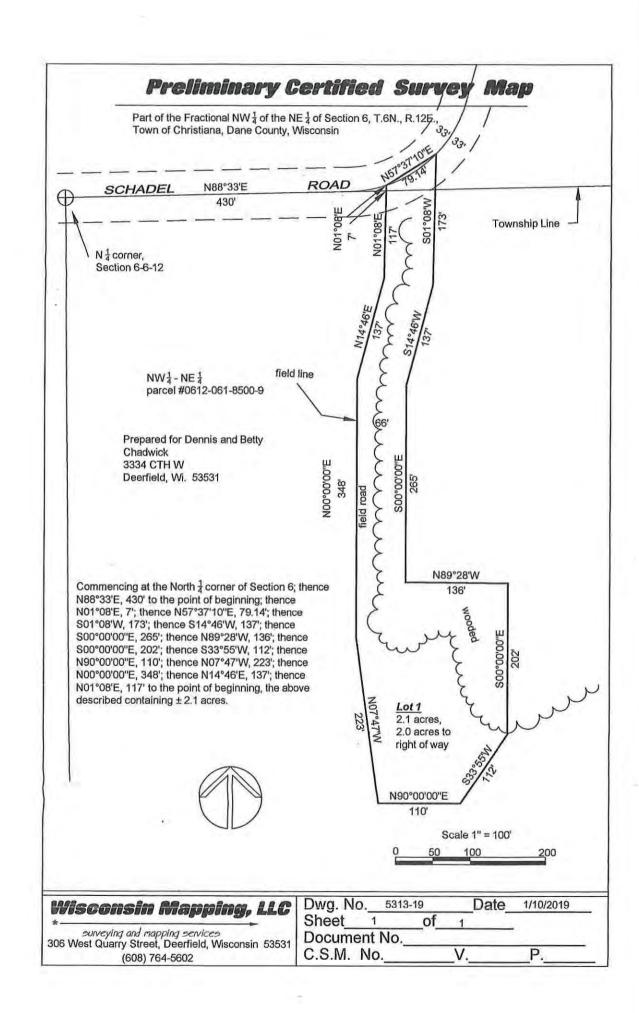
Legend
Wetland > 2 Acres Significant Soils

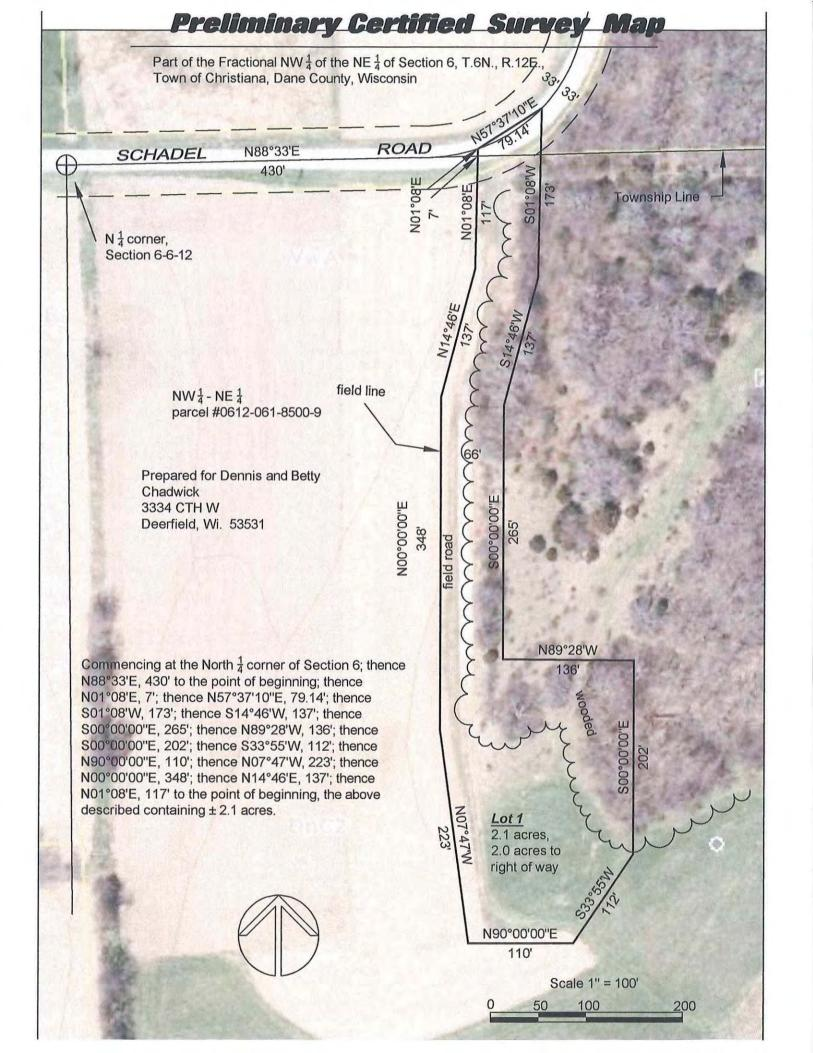
Wetland Class 1
Floodplain Class 2

0 100 200

400 Feet







GARY D GOPLEN 2300 SKAALEN RD STOUGHTON, WI 53589 THOMAS W BOLEY 3060 BOSBEN RD DEERFIELD, WI 53531

LJUBOMIR KLANCHICH 3037 COUNTY HIGHWAY W DEERFIELD, WI 53531 THOMAS W BOLEY 3060 BOSBEN RD DEERFIELD, WI 53531

CHADWICK IRREV TR, DENNIS G 3334 COUNTY HIGHWAY W DEERFIELD, WI 53531 SKAAR JT REV LIVING TR, DUANE L & DOROTHY J 1466 SCHADEL RD DEERFIELD, WI 53531

CHADWICK IRREV TR, DENNIS G 3334 COUNTY HIGHWAY W DEERFIELD, WI 53531

GARY D GOPLEN 2300 SKAALEN RD STOUGHTON, WI 53589

GARY D GOPLEN 2300 SKAALEN RD STOUGHTON, WI 53589

CHADWICK IRREV TR, DENNIS G 3334 COUNTY HIGHWAY W DEERFIELD, WI 53531

DAVID W SMITHBACK 1469 KRABY DR DEERFIELD, WI 53531

THOMAS W BOLEY 3060 BOSBEN RD DEERFIELD, WI 53531

SKAAR JT REV LIVING TR, DUANE L & DOROTHY J 1466 SCHADEL RD DEERFIELD, WI 53531

