

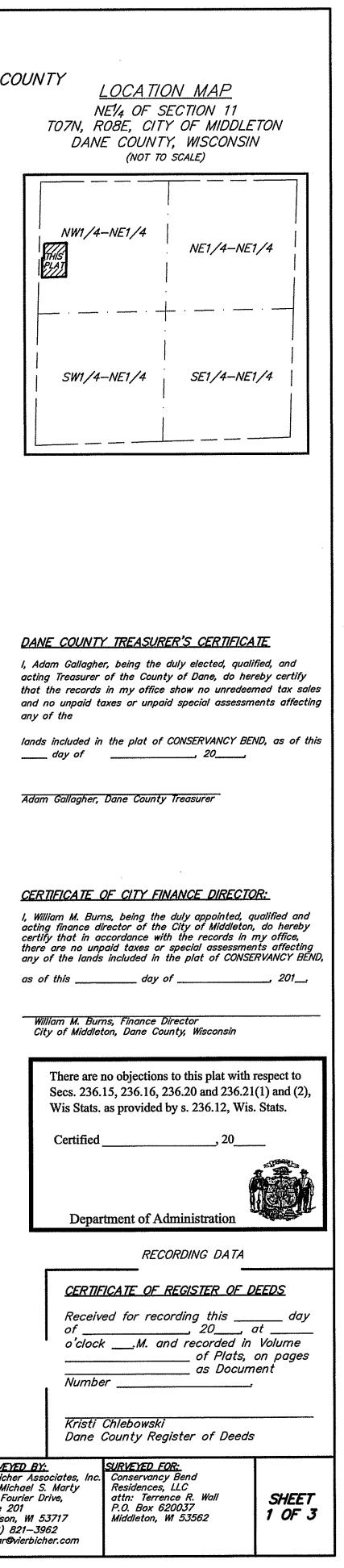
all Enterprises LLC\190044_Conservancy Residences\CADD\190044_PPlat.dwg by: n

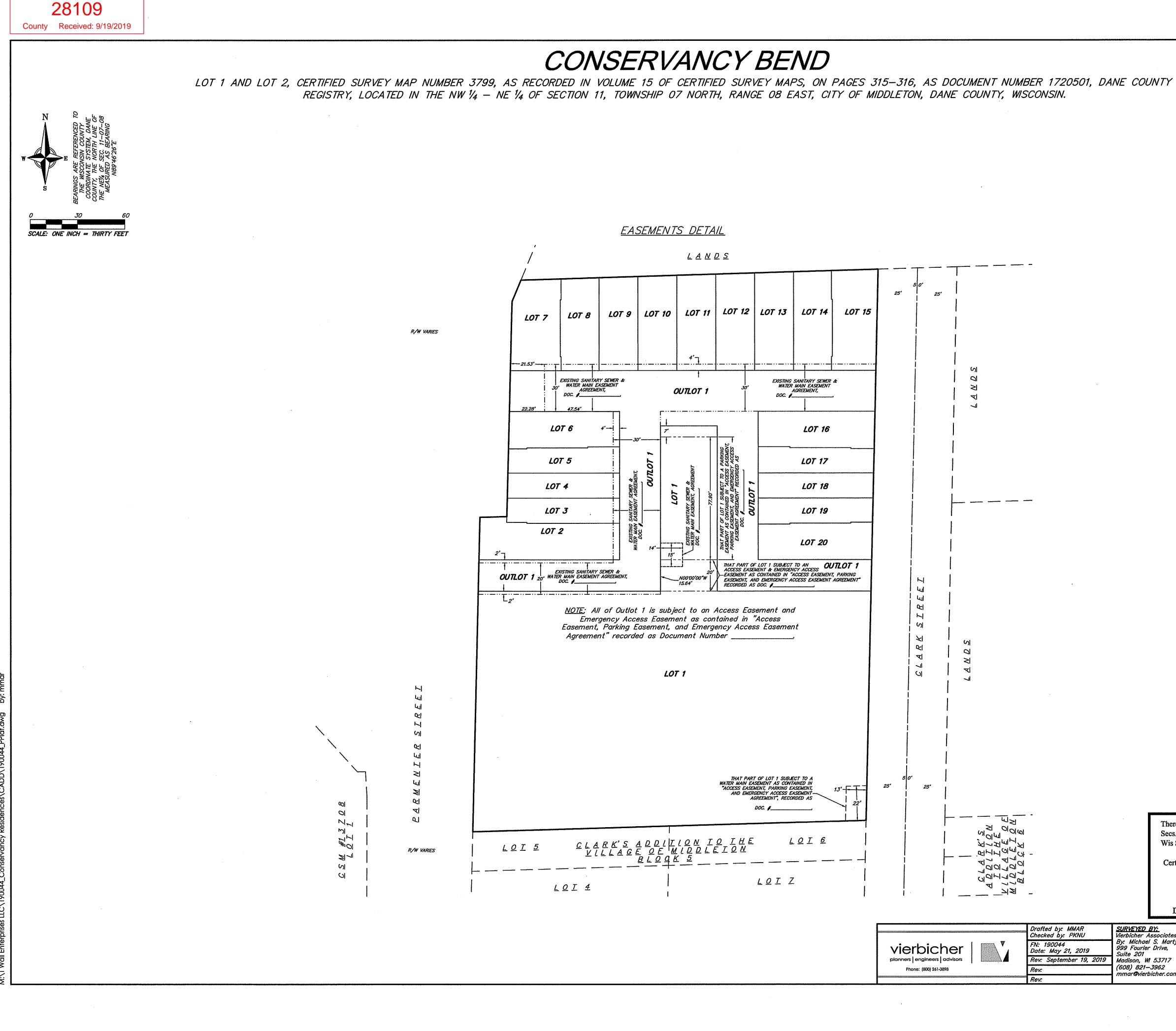
28109

CONSERVANCY BEND

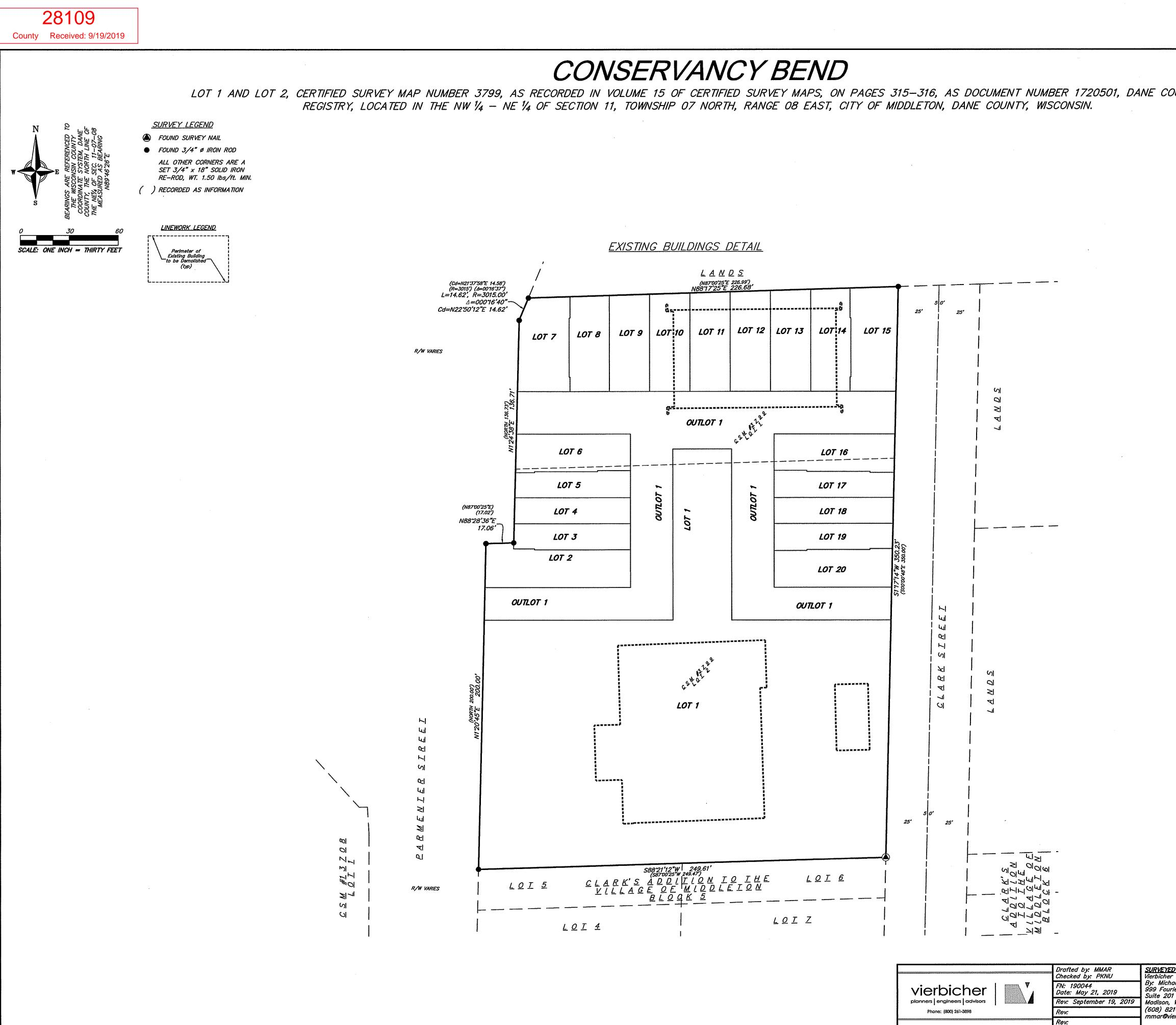
LOT 1 AND LOT 2, CERTIFIED SURVEY MAP NUMBER 3799, AS RECORDED IN VOLUME 15 OF CERTIFIED SURVEY MAPS, ON PAGES 315-316, AS DOCUMENT NUMBER 1720501, DANE COUNTY REGISTRY, LOCATED IN THE NW 1/4 - NE 1/4 OF SECTION 11, TOWNSHIP 07 NORTH, RANGE 08 EAST, CITY OF MIDDLETON, DANE COUNTY, WISCONSIN.

ce with the provisions of on and under the said land, I have exterior boundaries and ertified Survey Map boument Number 1720501, East, City of Middleton,	LIMITED LIABILITY COMPANY OWNER'S CERTIFICATE Conservancy Bend Residences, LLC, a limited liability company, duly organized and existing under and by virtue of the laws of the State of Wisconsin, as owner, hereby certifies that it caused the land described on this Plat to be surveyed, divided, mapped, and dedicated as represented on this Plat. Conservancy Bend Residences, LLC does further certify that this Plat is required by s.236.10 or 236.12 Wisconsin Statutes, to be submitted to the following for approval or objection: - City of Middleton Common Council - City of Middleton Common Council - Wisconsin Department of Administration - Dane County Zoning and Land Regulation Committee IN WITNESS WHEREOF, Conservancy Bend Residences, LLC, has caused these presents to be signed by Terrence R. Wall, President of T. Wall Enterprises Manager, LLC, Manager of Conservancy Bend Residences, LLC, on this day of day of ZO By:
)ss. DANE COUNTY) Personally came before me this day of, 20, the above-named Terrence R. Wall, to me known to be the President of T. Wall Enterprises Manager, LLC, and to me known to be the person who executed the foregoing instrument and acknowledged that he executed the same as the deed of said company, by its authority.
	Notary Public, Dane County, Wisconsin Notary Public, Dane County, Wisconsin
29.63' <u>MOODOO'E</u> 18.28' 25' 25' 25' 25' 25' 25' 25' 25	LIMITED LIABILITY COMPANY OWNER'S CERTIFICATE Conservancy Townhomes, LLC, a limited liability company, duly organized and existing under and by virtue of the laws of the State of Wisconsin, as owner, hereby certifies that it caused the land described on this Plat to be surveyed, divided, mapped, and dedicated as represented on this Plat. Conservancy Townhomes, LLC does further certify that this Plat is required by s.236.10 or 236.12 Wisconsin Statutes, to be submitted to the following for approval or objection: - City of Middleton Common Council - Wisconsin Department of Administration - Dane County Zoning and Land Regulation Committee IN WITNESS WHEREOF, Conservancy Townhomes, LLC, has caused these presents to be signed by Terrence R. Wolk, President of T. Wall Enterprises Manager, LLC, Manager of Conservancy Townhomes, LLC, on this day of Conservancy Townhomes, LLC, its Manager STATE OF WISCONSIN)
145.77 145.77 145.77 145.77 145.96	My Commission Expires/is Permanent: Notary Public, Dane County, Wisconsin CITY OF MIDDLETON COMMON COUNCIL APPROVAL Resolved that the plat of CONSERVANCY BEND, located in the City of Middleton, is hereby approved by the Common Council of the City of Middleton. Date Gurdip Brar, Mayor I hereby certify that the foregoing is a copy of a resolution adopted by the Common Council of the City of Middleton. Date Lorie J. Burns, City of Middleton Clerk STATE OF WISCONSIN) Jss. DANE COUNTY) I, Lorie J. Burns, being the duly appointed, qualified and acting clerk of the City of Middleton, Dane County do hereby certify that the Common Council of the City of Middleton authorized me on
25' 25' 25' 25'	Lorie J. Burns, City of Middleton Clerk City of Middleton, Dane County, Wisconsin CITY OF MIDDLETON ACCESS THROUGH PRIVATE OUTLOT, MINIMUM LOT WDTH, & MINIMUM LOT AREA I, Lorie J. Burns, being the duly appointed, qualified and acting clerk of the City of Middleton, Dane County, Wisconsin, do hereby certify that the approved SIP, approved on through private Outlot reserved for Ingress/Egress as provided for by s.236.16(2), Wis. Stats., as shown on the plat of CONSERVANCY BEND. I further certify that said SIP allows for minimum Lot widths of fifteen feet (15'), and minimum Lot areas of 1,000 sq. ft. The City of Middleton's approval of this plat will signify that this layout complies with all local ordinances. Dated this day of 201 Lorie J. Burns, City of Middleton Clerk City of Middleton, Dane County, Wisconsin Vierbicher Planners engineers advisors Phone: (800) 241-3878 Phone: (800) 241-3878





Secs. 236.	no objections to this plat wit 15, 236.16, 236.20 and 236. as provided by s. 236.12, W	21(1) and (2),
Certified		
Depar	tment of Administration	
SURVEYED BY: Vierbicher Associates, Inc. By: Michael S. Marty 999 Fourier Drive, Suite 201 Madison, WI 53717 (608) 821–3962 mmar@vierbicher.com	SURVEYED FOR: Conservancy Bend Residences, LLC attn: Terrence R. Wall P.O. Box 620037 Middleton, W1 53562	SHEET 2 OF 3
	1	1 1



וטכ	\mathbf{V}	7	V
<i>J</i> UI	V	/	T

	There are no objections to this plat with respect to Secs. 236.15, 236.16, 236.20 and 236.21(1) and (2), Wis Stats. as provided by s. 236.12, Wis. Stats.				
	Certified	, 20			
	Depar	tment of Administration			
SURVEYED E Vierbicher As By: Michael 999 Fourier Suite 201 Madison, WI (608) 821, mmar®vierb	ssociates, Inc. S. Marty Drive, 53717 3962	SURVEYED FOR: Conservancy Bend Residences, LLC attn: Terrence R. Wall P.O. Box 620037 Middleton, WI 53562	SHEET 3 OF 3		