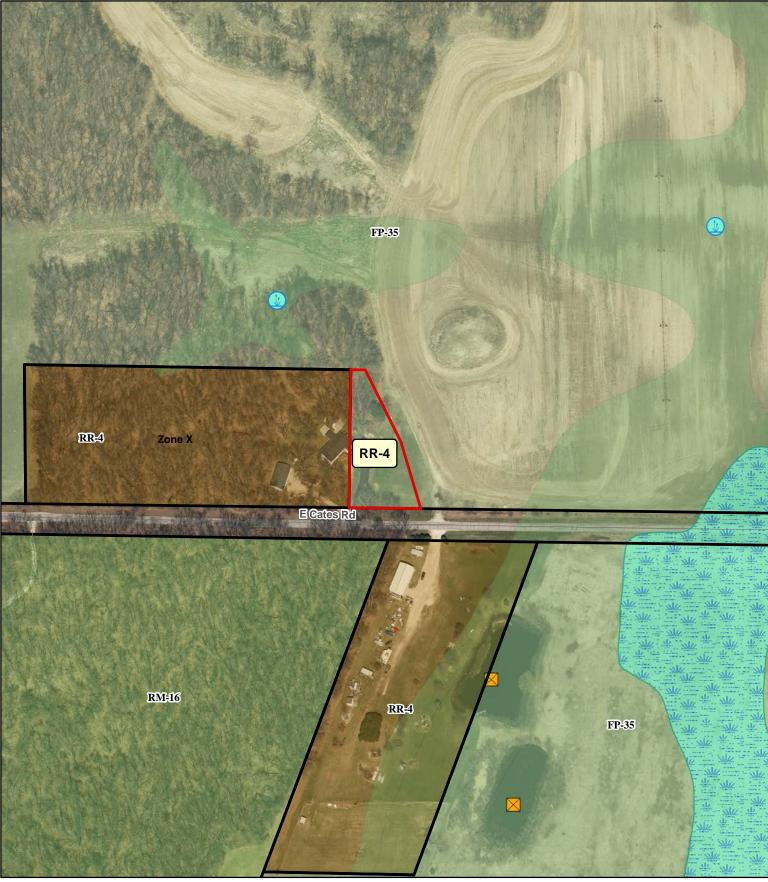
| Dane Count | v R | ezone & | | | A | pplication Date | Petition I | Number |
|---|-----------------------|--|----------------------------------|-----------|----------------|------------------------------------|----------------------|--|
| Conditional | | | | | | 12/17/2019 | DCPREZ-2 | 019-11519 |
| Conditional | 00 | C I CIIIII | 20 | | | lic Hearing Date | C.U.P. N | lumber |
| | | | | | | 02/25/2020 | | |
| OV | VNER | RINFORMATIC | DN | | | AG | ENT INFORMATIO | V |
| OWNER NAME GOBEL REV TR, MA | ARIO | & KATHLEEN | PHONE (with Code) (608) 23 | | | T NAME OME GOBEL | | PHONE (with Area ^{Code)} (608) 698-9392 |
| BILLING ADDRESS (Numbe 7263 COUNTY HIG | | | | | | ESS (Number & Stree E CATES RD. | | |
| (City, State, Zip) BELLEVILLE, WI 53 | 508 | _ | × | | | State, Zip) eville, WI 53508 | | |
| E-MAIL ADDRESS gobelmk@gmail.con | n | | | | 111-1-2012 302 | L ADDRESS el@gmail.com | | |
| ADDRESS/L | OCA | TION 1 | AD | DDRESS/L | OCA | TION 2 | ADDRESS/L | OCATION 3 |
| ADDRESS OR LOCATI | ON OF | REZONE/CUP | ADDRESS | OR LOCAT | ION O | F REZONE/CUP | ADDRESS OR LOCATI | ON OF REZONE/CUP |
| lands east of 7230 E | Cate | es Rd., | | | | | | |
| TOWNSHIP MONTROSE | | SECTION 21 | TOWNSHIP | | | SECTION | TOWNSHIP | SECTION |
| PARCEL NUMBE | RS IN | VOLVED | PAR | RCEL NUMB | ERS II | VOLVED | PARCEL NUMBE | ERS INVOLVED |
| 0508-211 | -900 | 1-0 | | | | | | |
| REA | ason | FOR REZONE | | | | | CUP DESCRIPTION | المحجم والمحجم |
| SHIFTING OF PROI LAND OWNERS | PERT | Y LINES BET | WEEN AD | JACENT | | | | |
| FROM DISTRICT: | | TO DISTR | ICT: | ACRES | | DANE COUNTY CO | DDE OF ORDINANCE SEG | CTION ACRES |
| FP-35 (General Farmland Preservati District | ion) | RR-4 (Rural Residential, 4 acres) District | | .759 | | - | Ð | |
| C.S.M REQUIRED? | PL/ | AT REQUIRED? | | STRICTION | | INSPECTOR'S INITIALS | SIGNATURE:(Owner | or Agent) |
| 🗹 Yes 🗌 No | 3 0 - 10 0 | Yes 🗹 No | Yes | 🗹 No | | SCW1 | feront. | Nobel |
| | | ant Initials | Applicant Init | | -0 | | PRINT NAME: | |
| COMMENTS: ADD I WILL BE LOCATED | | | | SO ALL IN | ИPRC | OVEMENTS | JEROME | GOBEL |
| | | | | | | | DATE: | |
| | | | | | | | 17 DEC S | 2019 |

Form Version 03.00.03

L



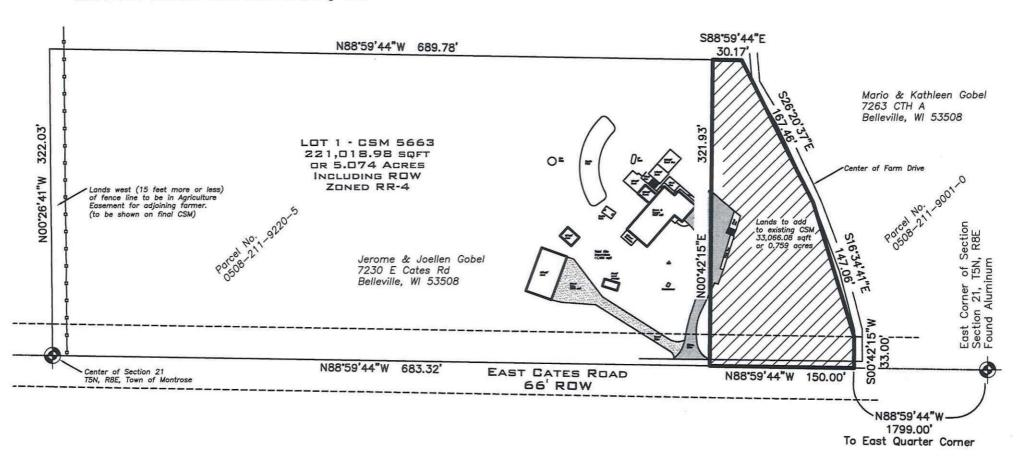
Legend Wetland > 2 Acres Significant Soils Wetland Floodplain Class 2 Vetland Class 2 Vetland Class 2 Class 2 Vetland Vetland

Rezone from FT-35 to RR-4

Part of the SW 1/4 of the NW 1/4, Section 21, Town 5 North, Range 8 East, Town of Montrose, Dane County, Wisconsin, described as follows:

Commencing at the East Quarter Corner of Said Section 21; Thence along the South Line of the NE 1/4, N88'59'44"W, 1799.00 feet to a point also known as the Point of Beginning; Thence continuing along said South Line, N88'59'44"W, 150.00 feet to the SE Corner of Certified Survey Map No. 5663, Dane County Register of Deeds; Thence along the East Line of said Certified Survey Map, N00'42'15"E, 321.93 feet to the NW Corner of said Certified Survey Map; Thence S88'59'44"E, 30.17 feet; Thence S26'20'37"E, 167.46 feet; Thence S16'34'41"E, 147.06 feet to the North Right of Way of East Cates Road; Thence S00'42'15"W, 33.00 feet to the Point of Beginning.

Said Parcel Contains 0.759 acres including ROW.



100

| | 16.247 | LOPMEN | 210 Martin Luther King Jr. Blvc Madison, Wisconsin 53703-334 |
|---|--|--|---|
| CONST | Zoning Change A | pplication | Phone: (608) 266-4266 Fax: (608) 267-1540 |
| Items that mus | st be submitted with your application: | | |
| Legal o Certifie | en Legal Description of the prop description of the land that is propose ed Survey Map, or an exact metes and ed for <u>each</u> zoning district proposed. | d to be changed. T bounds descriptio | he description may be a lot in a plat, |
| The dr | d Drawing of the location of the awing shall include the existing and p gs shall be shown on the drawing. Th | roposed zoning bou | |
| Owner's Name | Mario & Kathleen Gobel | Agent's Name | Jerome Gobel |
| Address 726 | 3 СТН А | Address 72 | 30 E. Cates Rd. Belleville, WI 5350 |
| Phone | eville, WI 53508 | - Phone - | |
| | 2351787 | | 86989392 |
| Email gobe | elmk@gmail.com | Email jgo | bel@gmail.com |
| - Montroso | | . 0508-211-9001-0 | \$ 508 211 97205 |
| Town: Montrose | Parcel numbers affected | | |
| | | | |
| Section: 21 | Property address or loca | | C GA |
| | Property address or loca change: (To / From / # of acres) to RR-4 | ation: SW 1/4 of the N | . 50021190 |
| Zoning District o | change: (To / From / # of acres <u>) to RR-</u> - | ation: SW 1/4 of the N 4 from FT-35 (0.7 bils:% Clas | . 50021190 |
| Zoning District of Soil classification Narrative: (reas O Separation O Creation of | change: (To / From / # of acres) to RR-4 ons of area (percentages) Class I so Class I so Clas | ation <u>: SW 1/4 of the N</u> 4 from FT-35 (0.7 pils:% Clas | 59 acres) 0 5082/1 90 |
| Zoning District of Soil classification Soil classification Narrative: (reas O Separation O Creation of O Compliance O Other: | change: (To / From / # of acres) to RR-4 ons of area (percentages) Class I so Class I so So So So So So So So So So So So So So | ation <u>: SW 1/4 of the N</u> 4 from FT-35 (0.7 pils:% Clas | 59 acres) 0 5082/(90 ss Il soils:% Other: % |
| Zoning District of Soil classification Narrative: (reas O Separation O Creation of O Compliance O Other: To add Ian | change: (To / From / # of acres) to RR-4 ons of area (percentages) Class I so Class I so So So for change, intended land use, size of of buildings from farmland a residential lot of for existing structures and/or land uses ds to Lot 1 of CSM 5663 so th | ation <u>: SW 1/4 of the N 4 from FT-35 (0.7</u> pils:% Class farm, time schedule; | nents will be located within |
| Zoning District of Soil classification Narrative: (reas O Separation O Creation of O Compliance O Other: To add Ian | change: (To / From / # of acres) to RR-4 ons of area (percentages) Class I so Class I so So So So So So So So So So So So So So | ation <u>: SW 1/4 of the N 4 from FT-35 (0.7</u> pils:% Class farm, time schedule; | nents will be located within |
| Zoning District of Soil classification Narrative: (reas O Separation O Creation of O Compliance O Other: To add Ian | change: (To / From / # of acres) to RR-4 ons of area (percentages) Class I so Class I so So So for change, intended land use, size of of buildings from farmland a residential lot of for existing structures and/or land uses ds to Lot 1 of CSM 5663 so th | ation <u>: SW 1/4 of the N 4 from FT-35 (0.7</u> pils:% Class farm, time schedule; | ss II soils:% Other: % |
| Zoning District of Soil classification Narrative: (reas O Separation O Creation of O Compliance O Other: To add Ian | change: (To / From / # of acres) to RR-4 ons of area (percentages) Class I so Class I so So So for change, intended land use, size of of buildings from farmland a residential lot of for existing structures and/or land uses ds to Lot 1 of CSM 5663 so th | ation <u>: SW 1/4 of the N 4 from FT-35 (0.7</u> pils:% Class farm, time schedule; | ss II soils:% Other: % |
| Zoning District of Soil classification Narrative: (reas O Separation O Creation of O Compliance O Other: To add Ian | change: (To / From / # of acres) to RR-4 ons of area (percentages) Class I so Class I so So So for change, intended land use, size of of buildings from farmland a residential lot of for existing structures and/or land uses ds to Lot 1 of CSM 5663 so th | ation <u>: SW 1/4 of the N 4 from FT-35 (0.7</u> pils:% Class farm, time schedule; | ss II soils:% Other: % |
| Zoning District of Soil classification Narrative: (reas O Separation O Creation of O Compliance O Other: To add Ian | change: (To / From / # of acres) to RR-4 ons of area (percentages) Class I so Class I so So So for change, intended land use, size of of buildings from farmland a residential lot of for existing structures and/or land uses ds to Lot 1 of CSM 5663 so th | ation <u>: SW 1/4 of the N 4 from FT-35 (0.7</u> pils:% Class farm, time schedule; | ss II soils:% Other: % |
| Zoning District of Soil classification Narrative: (reas O Separation O Creation of O Compliance O Other: To add Ian | change: (To / From / # of acres) to RR-4 ons of area (percentages) Class I so Class I so So So for change, intended land use, size of of buildings from farmland a residential lot of for existing structures and/or land uses ds to Lot 1 of CSM 5663 so th | ation <u>: SW 1/4 of the N 4 from FT-35 (0.7</u> pils:% Class farm, time schedule; | nents will be located within |

Rezone from FT-35 to RR-4

Part of the SW 1/4 of the NW 1/4, Section 21, Town 5 North, Range 8 East, Town of Montrose, Dane County, Wisconsin, described as follows:

Commencing at the East Quarter Corner of Said Section 21; Thence along the South Line of the NE 1/4, N88°59'44"W, 1799.00 feet to a point also known as the Point of Beginning; Thence continuing along said South Line, N88°59'44"W, 150.00 feet to the SE Corner of Certified Survey Map No. 5663, Dane County Register of Deeds; Thence along the East Line of said Certified Survey Map, N00°42'15"E, 321.93 feet to the NW Corner of said Certified Survey Map; Thence S88°59'44"E, 30.17 feet; Thence S26°20'37"E, 167.46 feet; Thence S16°34'41"E, 147.06 feet to the North Right of Way of East Cates Road; Thence S00°42'15"W, 33.00 feet to the Point of Beginning.

Said Parcel Contains 0.759 acres including ROW.

Parcel Number - 040/0508-211-9220-5

Current

Parcel Parents

Summary Report

| Parcel Summary | | More + |
|--------------------|--|--------|
| Municipality Name | TOWN OF MONTROSE | |
| Parcel Description | LOT 1 CSM 5663 CS26/192-194 R12102/81-10 | |
| Owner Names | JEROME P GOBEL JOELLEN J GOBEL | |
| Primary Address | 7230 E CATES RD | |
| Billing Address | 7230 E CATES RD BELLEVILLE WI 53508 | |

| Assessment Summary | More + |
|--------------------------|-------------------|
| Assessment Year | 2019 |
| Valuation Classification | G1 |
| Assessment Acres | 4.550 F. 759 (5-3 |
| Land Value | \$109,100.00 |
| Improved Value | \$224,800.00 |
| Total Value | \$333,900.00 |

Show Valuation Breakout

Open Book

Open Book dates have passed for the year

Starts: -09/18/2019 - 03:00 PM Ends: -09/18/2019 - 05:00 PM

About Open Book

Board Of Review

Board of Review dates have passed for the year

Starts: <u>-09/25/2019 - 06:00 PM</u> Ends: <u>-09/25/2019 - 08:00 PM</u>

About Board Of Review

Show Assessment Contact Information 🗸

Zoning Information

For the most current and complete zoning information, contact the Division of Zoning.

Zoning

RR-4 DCPREZ-2019-00014

Zoning District Fact Sheets

| District Information | | | | |
|----------------------|------------|------------------------|--|--|
| Туре | State Code | Description | | |
| REGULAR SCHOOL | 0350 | BELLEVILLE SCHOOL DIST | | |
| TECHNICAL COLLEGE | 0400 | MADISON TECH COLLEGE | | |

| Parcel Maps | | |
|-------------------------|-----------------------------|----------------------|
| + - | | |
| DCiN Tax Information | lap Google Map Bing | Мар |
| E-Stateme | nt E-Bill E-Receipt Pay Tax | es Online |
| 2 | (| |
| ~ | Tax Year 2019 | |
| Assessed Land Value | Assessed Improvement Value | Total Assessed Value |
| \$109,100.00 | \$224,800.00 | \$333,900.00 |
| Taxes: | | \$5,696.16 |
| Lottery Credit(-): | | \$206.07 |
| First Dollar Credit(-): | | \$74.27 |
| Specials(+): | | \$191.52 |
| Amount: | | \$5,607.34 |
| 2019 Tax Info Details | | Tax Payment History |

| Doc. Type | Date Recorded | Doc. Number | Volume | Page |
|-----------|---------------|-------------|--------|------|
|-----------|---------------|-------------|--------|------|

Show More 🗸

DocLink

DocLink is a feature that connects this property to recorded documents. If you'd like to use DocLink, all you need to do is select a link in this section. There is a fee that will require either a credit card or user account. Click here for instructions.

By Parcel Number: 0508-211-9220-5

PLEASE TURN OFF YOUR POP UP BLOCKER TO VIEW DOCLINK DOCUMENTS. If you're unsure how to do this, please contact your IT support staff for assistance. You will be unable to view any documents purchased if your pop up blocker is on.



Access Dane is a product of Dane County Land Information Council © Copyright 2001 210 Martin Luther King Jr. Blvd City-County Bldg. Room 116 Madison, WI 53703



Home | Disclaimer | Privacy | Resources | Contact Us

ſ

Parcel Number - 040/0508-211-9001-0

| Parcel Summary | | More + |
|--------------------|--|--|
| Municipality Name | TOWN OF MONTROSE | |
| Parcel Description | SEC 21-5-8 SW1/4 NE1/4 EXC CSM 5663 | |
| Owner Name | GOBEL REV TR, MARIO & KATHLEEN | La construction de la constructi |
| Primary Address | No parcel address available. | |
| Billing Address | 7263 COUNTY HIGHWAY A BELLEVILLE WI 53508 | |

| Assessment Summary | More 🕇 |
|--------------------------|-------------|
| Assessment Year | 2019 |
| Valuation Classification | G4 G5 G5M |
| Assessment Acres | 36.000759 |
| Land Value | \$43,900.00 |
| Improved Value | \$0.00 |
| Total Value | \$43,900.00 |

Show Valuation Breakout

Open Book

Open Book dates have passed for the year

Starts: <u>-09/18/2019 - 03:00 PM</u> Ends: <u>-09/18/2019 - 05:00 PM</u>

About Open Book

Board Of Review

Board of Review dates have passed for the year

Starts: <u>-09/25/2019 - 06:00 PM</u> Ends: <u>-09/25/2019 - 08:00 PM</u>

About Board Of Review

Show Assessment Contact Information 🗸

Zoning Information

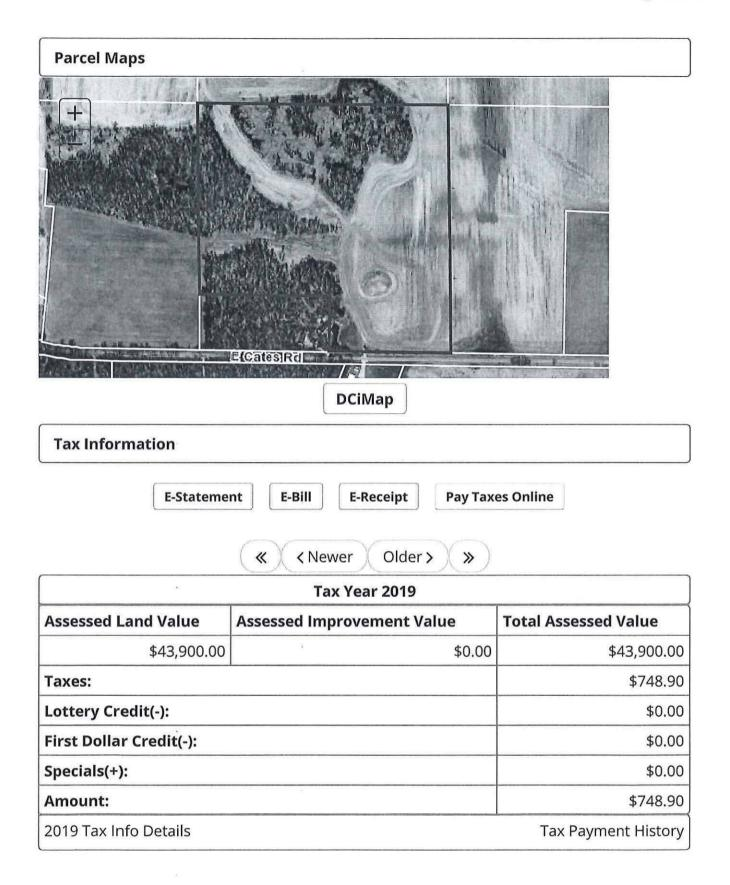
For the most current and complete zoning information, contact the Division of Zoning.

Zoning

FP-35 DCPREZ-2019-00014

Zoning District Fact Sheets

| District Information | | | | |
|----------------------|------------|------------------------|--|--|
| Туре | State Code | Description | | |
| REGULAR SCHOOL | 0350 | BELLEVILLE SCHOOL DIST | | |
| TECHNICAL COLLEGE | 0400 | MADISON TECH COLLEGE | | |



| Recorded Documents | | | | | | |
|--------------------|---------------|-------------|--------|------|--|--|
| Doc. Туре | Date Recorded | Doc. Number | Volume | Page | | |
| QCD | 06/27/2007 | 4327678 | | | | |

Show More 🗸

DocLink

DocLink is a feature that connects this property to recorded documents. If you'd like to use DocLink, all you need to do is select a link in this section. There is a fee that will require either a credit card or user account. Click here for instructions.

By Parcel Number: 0508-211-9001-0

PLEASE TURN OFF YOUR POP UP BLOCKER TO VIEW DOCLINK DOCUMENTS. If you're unsure how to do this, please contact your IT support staff for assistance. You will be unable to view any documents purchased if your pop up blocker is on.



Access Dane is a product of Dane County Land Information Council © Copyright 2001 210 Martin Luther King Jr. Blvd City-County Bldg. Room 116 Madison, WI 53703



Home | Disclaimer | Privacy | Resources | Contact Us

JEROME P GOBEL JOELLEN J GOBEL 7230 E CATES RD BELLEVILLE, WI 53508

GOBEL REV TR, MARIO & KATH... 7263 COUNTY HIGHWAY A BELLEVILLE, WI 53508

GOBEL REV TR, MARIO & KATH... 7263 COUNTY HIGHWAY A BELLEVILLE, WI 53508

THOMAS J KELENY 7257 E CATES RD BELLEVILLE, WI 53508

GREGORY T MCDONALD 7225 E CATES RD BELLEVILLE, WI 53508

GOBEL REV TR, MARIO & KATH... 7263 COUNTY HIGHWAY A BELLEVILLE, WI 53508

GOBEL REV TR, MARIO & KATH... 7263 COUNTY HIGHWAY A BELLEVILLE, WI 53508

GOBEL REV TR, MARIO & KATH... 7263 COUNTY HIGHWAY A BELLEVILLE, WI 53508

GOBEL REV TR, MARIO & KATH... 7263 COUNTY HIGHWAY A BELLEVILLE, WI 53508

LAWRENCE BROKASKE 817 E 19TH ST CHEYENNE, WY 82001

