Dane County Rezone &

Conditional Use Permit			01/22/2020		DCPREZ-2019-11514				
Conultional	103	se remm	L		Public Hearing Dat	e	C.U.P. Number		
					02/25/2020				
01	WNE	R INFORMATI	ON			AGEN	T INFORMA	ATION	
OWNER NAME DOERR TR				AGENT NAME COMBS & ASSO	CIATE	ATES INC.		E (with Area) 752-0575	
BILLING ADDRESS (Number & Street) 18 COUNTY HIGHWAY N					ADDRESS (Number & St 109 W MILWAUK		Г		
(City, State, Zip) EDGERTON, WI 53534				(City, State, Zip) JANESVILLE, WI 53548					
E-MAIL ADDRESS TSDOERR_64@YA	HOC	D.COM			E-MAIL ADDRESS RJCOMBS@COMBSSURVEY.COM				
ADDRESS/L	.OCA	TION 1	AL	DRESS/L	OCATION 2		ADDRE	SS/LOCAT	10N 3
ADDRESS OR LOCATION OF REZONE/CUP			ADDRESS	OR LOCATI	ON OF REZONE/CUP	A	DDRESS OR LO	OCATION OF	REZONE/CUP
WEST OF 10 COUN	1TY F	IGHWAY N							
TOWNSHIP ALBION		SECTION 33	TOWNSHIP		SECTION	TOV	VNSHIP	S	ECTION
PARCEL NUMB	ERS IN	IVOLVED	PAR	CEL NUMBE	ERS INVOLVED		PARCEL N	UMBERS INV	OLVED
0512-333	3-950	0-0							
REA	ason	FOR REZONE		237		cu	P DESCRIPT	ION	1
CREATING ONE R	ESIDI	ENTIAL LOT							
FROM DISTRICT:		TO DISTR	RICT:	ACRES	DANE COUNTY	CODE	OF ORDINANC	E SECTION	ACRES
FP-35 (General Farmland Preservati District	ion)	RR-2 (Rural Residential, 2 acres) District		2.0					
C.S.M REQUIRED?	PL	AT REQUIRED?		STRICTION	INSPECTOR'S INITIALS	S	IGNATURE:(O	wner or Agen	it)
Yes No	_	Yes 🗹 No	Yes	No No	HJH3		Rull	16	-l
Applicant Initials RJC	Applica	ant Initials RJC	Applicant Init	tials <u>RSC</u>	-	Р	RINT NAME:	t	
							\cap 1	A . /	- 1

Application Date

Ronald J. Combs DATE: 1/22/2020

Petition Number

Form Version 03.00.03

SE	E REV	VISED			
Dane County Rezone &		Application Date	Petition 1	Number	
Conditional Use Permit		11/26/2019	DCPREZ-20	019-11514	
conditional use Fermin		Public Hearing Date	C.U.P. N	umber	
		02/25/2020			
OWNER INFORMATIO	N	AG	GENT INFORMATION	V	
OWNER NAME DOERR TR	PHONE (with Area Code) (608) 346-1486	AGENT NAME COMBS & ASSOCI	ATES INC.	PHONE (with Area ^{Code)} (608) 752-0575	
BILLING ADDRESS (Number & Street) 18 COUNTY HIGHWAY N		ADDRESS (Number & Stree 109 W MILWAUKEE			
(City, State, Zip) EDGERTON, WI 53534		(City, State, Zip) JANESVILLE, WI 53	3548		
E-MAIL ADDRESS TSDOERR_64@YAHOO.COM		E-MAIL ADDRESS RJCOMBS@COMB	SSURVEY.COM	EY.COM	
ADDRESS/LOCATION 1	ADDRESS/I	LOCATION 2	ADDRESS/L	OCATION 3	
ADDRESS OR LOCATION OF REZONE/CUP	ADDRESS OR LOCAT	ION OF REZONE/CUP	ADDRESS OR LOCATI	ON OF REZONE/CUP	
WEST OF 10 COUNTY HIGHWAY N	s.				
TOWNSHIP SECTION ALBION 33	TOWNSHIP	SECTION	TOWNSHIP	SECTION	
PARCEL NUMBERS INVOLVED	PARCEL NUMB	ERS INVOLVED	PARCEL NUMBE	RS INVOLVED	
0512-333-9500-0					
REASON FOR REZONE			CUP DESCRIPTION		
CREATING ONE RESIDENTIAL LOT	B.				
FROM DISTRICT: TO DIST		DANE COUNTY CO	ODE OF ORDINANCE SEC	CTION ACRES	
FP-35 (General Farmland Preservation) District Residential, 1 acres) District			(c)		
C.S.M REQUIRED? PLAT REQUIRED?	DEED RESTRICTION REQUIRED?	I INSPECTOR'S INITIALS	SIGNATURE:(Owner	or Agent)	
Yes No Yes No	Yes 🗹 No	HJH3	Rel	Jul	
Applicant Initials RJC Applicant Initials RJC	Applicant Initials RIC		PRINT NAME: Rouald	J. Combs	
	а Л		DATE: 11/26		

Form Version 03.00.03



Legend

Wetland > 2 Acres Significant Soils



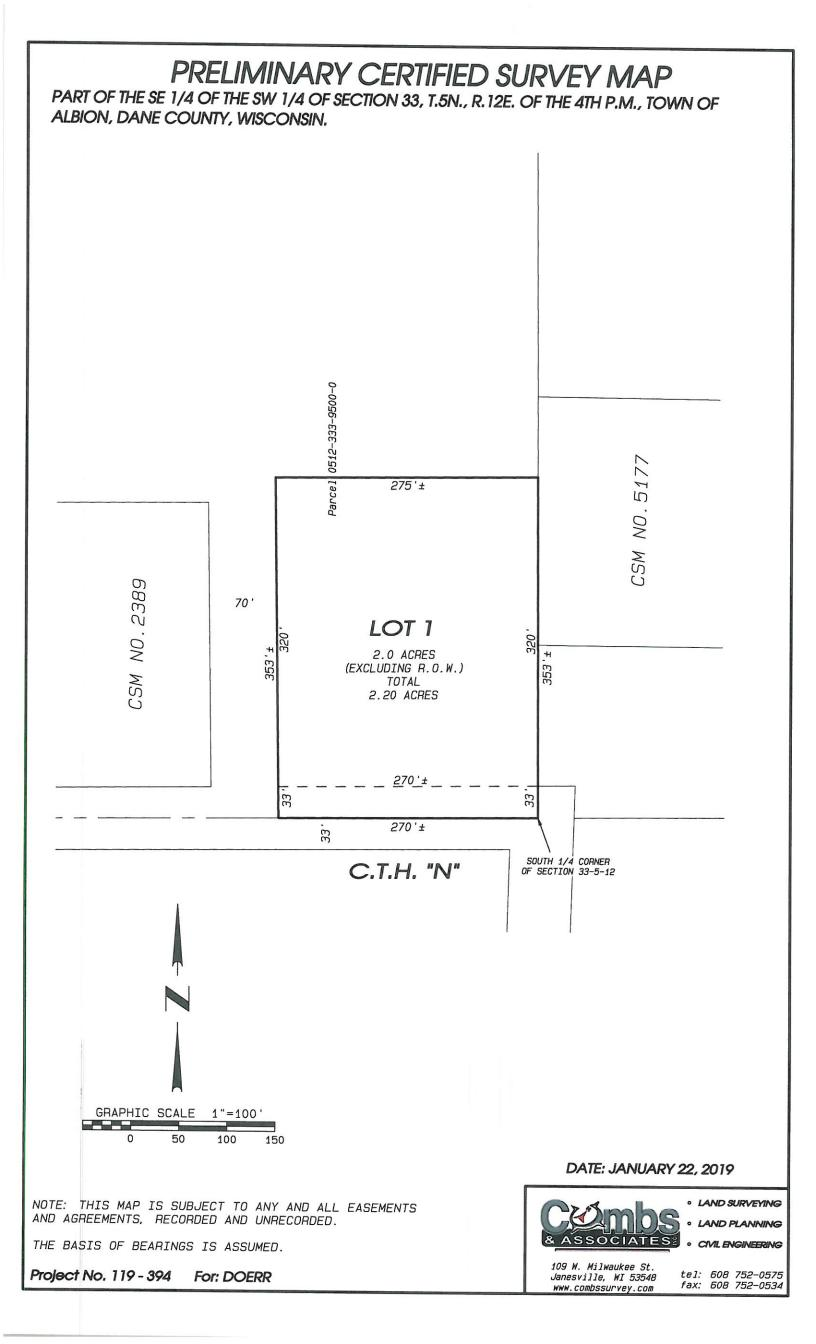
Class 1

Floodplain

Class 2

0 50 100 200 Feet

Petition 11514 DOERR TR





Land Surveying

Land Planning

Civil Engineering

DATE: November 19, 2019

TO: Travis Doerr

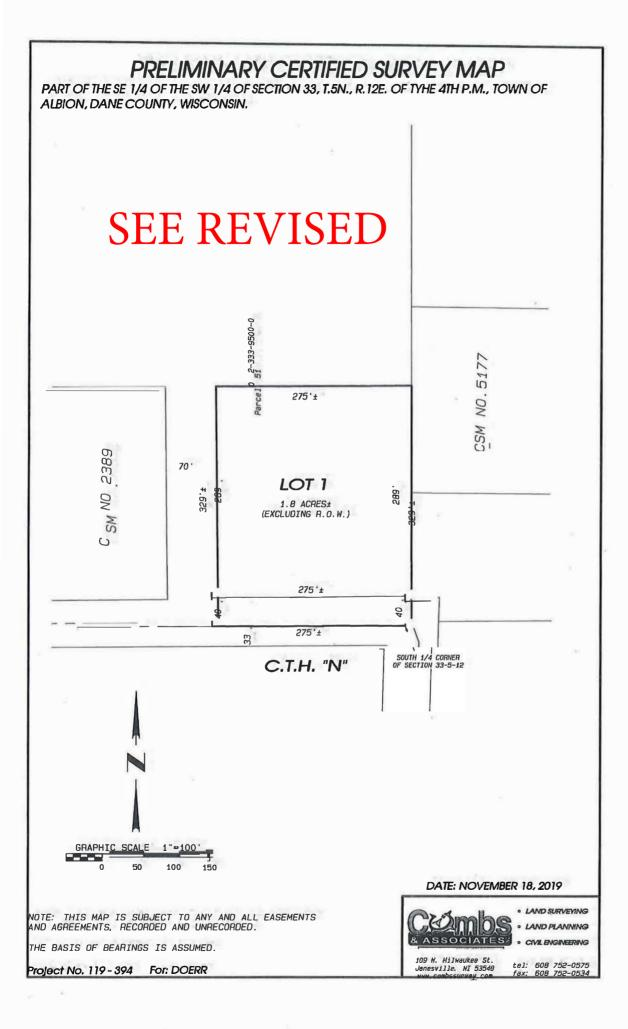
RE: Description for Rezoning purposes only

PART OF THE SE 1/4 OF THE SW 1/4 OF SECTION 33, T.5N., R.12E., OF THE 4TH P.M., TOWN OF ALBION, DANE COUNTY, WISCONSIN.

DESCRIBED AS FOLLOWS: Commencing at the South 1/4 Corner of said Section; thence Westerly along the South Line of the SW 1/4 of said Section, 275 feet more or less; thence Northerly 360 feet more or less; thence Easterly 275 feet more or less to the North-South Centerline of said Section; thence Southerly along said North-South Centerline, 360 feet more or less to the place of beginning.

NOTE: The above description is subject to any and all easements and agreements, recorded or unrecorded.

Project No. 119-394 For: Doerr





Land Surveying
Land Planning
Civil Engineering

SEE REVISED

DATE: November 19, 2019

TO: Travis Doerr

RE: Description for Rezoning purposes only

PART OF THE SE 1/4 OF THE SW 1/4 OF SECTION 33, T.5N., R.12E., OF THE 4TH P.M., TOWN OF ALBION, DANE COUNTY, WISCONSIN.

DESCRIBED AS FOLLOWS: Commencing at the South 1/4 Corner of said Section; thence Westerly along the South Line of the SW 1/4 of said Section, 275 feet more or less; thence Northerly 329 feet more or less; thence Easterly 275 feet more or less to the North-South Centerline of said Section; thence Southerly along said North-South Centerline, 329 feet more or less to the place of beginning.

NOTE: The above description is subject to any and all easements and agreements, recorded or unrecorded.

Project No. 119-394 For: Doerr

	PLANNING	DEVELO	1 1		Zoning Division Room 116, City-County Building 210 Martin Luther King Jr. Blvd. Madison, Wisconsin 53703-3342	
A CONSTRUCTION	Zoning Change Application			on	Phone: (608) 266-4266 Fax: (608) 267-1540	
	ist be submitted with your					
Legal Certifi requir feet.	ied Survey Map, or an exa ed for <u>each zoning</u> distric	at is proposed to k ct metes and bou t proposed. The c	be change nds descri descriptio	d. The d ption. A n shall in	escription may be a lot in a plat, separate legal description is clude the area in acres or square	
The di	ed Drawing of the loca rawing shall include the ex ngs shall be shown on the	kisting and propos	sed zoninc	bounda	Soundaries ries of the property. All existing the area in acres or square feet.	
Owner's Name	Travis Doerr		Agent's N	lame Com	nbs & Associates, Inc.	
	2 Watts Springs Rd. Edg sconsin 53534	jerton,	Address		. Milwaukee Street, Janesville, nsin 53548	
Phone —			Phone	(608) 75		
Email	9) 346-1486 err_64@yahoo.com		Email		@combssurvey.com	
	Droporty	darage or location:	18 County	Jidhway "	N" Edgerton W/ 53534	
Town: <u>Albion</u> Section: <u>33</u> Zoning District	Property a change: (To / From / # of ac	-	18 County	And the second second	N" Edgerton, WI 53534 2 Acres	
Section: 33 Zoning District	and a sector respectively and	-	to R	'R-1		
Section: 33 Zoning District Soil classificati Narrative: (rea O Separation	change: (To / From / # of ac	cres) <u>FP35</u> Class I soils: d use, size of farm	+0 R	Class II	2 ALVES	
Section: 33 Zoning District Soil classificati Narrative: (rea O Separation Creation o O Complianc	change: (To / From / # of ac ions of area (percentages) son for change, intended lan n of buildings from farmland f a residential lot se for existing structures and ST	Class I soils: Class I soils: nd use, size of farm /or land uses <u>`AFF NOTE: App</u>	Ho R %	Class II dule)	2 Acres soils: <u>90</u> % Other: <u>10</u> %	
Section: 33 Zoning District Soil classificati Narrative: (rea Separation Creation o Complianc	change: (To / From / # of ac ions of area (percentages) son for change, intended lan n of buildings from farmland f a residential lot se for existing structures and ST	Class I soils: Class I soils: nd use, size of farm /or land uses <u>`AFF NOTE: App</u>	Ho R %	Class II dule)	2 Acres soils: 90% Other: 10 %	
Section: 33 Zoning District Soil classificati Narrative: (rea O Separation Creation o O Complianc	change: (To / From / # of ac ions of area (percentages) son for change, intended lan n of buildings from farmland f a residential lot se for existing structures and ST	Class I soils: Class I soils: nd use, size of farm /or land uses <u>`AFF NOTE: App</u>	Ho R %	Class II dule)	2 Acres soils: <u>90</u> % Other: <u>10</u> %	
Section: 33 Zoning District Soil classificati Narrative: (rea O Separation Creation o O Complianc	change: (To / From / # of ac ions of area (percentages) son for change, intended lan n of buildings from farmland f a residential lot se for existing structures and ST	Class I soils: Class I soils: nd use, size of farm /or land uses <u>`AFF NOTE: App</u>	Ho R %	Class II dule)	2 Acres soils: <u>90</u> % Other: <u>10</u> %	

Parcel Number - 002/0512-333-9500-0

Current

A Parcel Parents

Summary Report

Parcel Detail		Less —
Municipality Name	TOWN OF ALBION	
State Municipality Code	002	
PLSS (T,R,S,QQ,Q)	05N 12E 33 SE SW (Click link above to access images for Qtr-Qtr)	
Section	05N 12E 33 (Click link above to access images for Section)	
Plat Name	METES AND BOUNDS (Click link above to access images for Plat) METES AND BOUNDS (Click link above to access images for Surveys within Plat)	
Block/Building		
Lot/Unit	(Click link above to see images for this Lot)	
Parcel Description	SEC 33-5-12 SE1/4 SW1/4 EXC CSMS 657 & 2839 This property description is for tax purposes. It may be abbreviated. For the complete legal description please re the deed.	efer to
Current Owner	DOERR TR	_
Primary Address	18 COUNTY HIGHWAY N	
Billing Address	18 COUNTY HIGHWAY N EDGERTON WI 53534	

Assessment Summary		
Assessment Year	2019	
Valuation Classification	G4 G5 G5M G7	
Assessment Acres	35.100	
Land Value	\$20,200.00	
Improved Value	\$6,200.00	
Total Value	\$26,400.00	

Show Valuation Breakout

Show Assessment Contact Information 🗸

Zoning Information

For the most current and complete zoning information, contact the Division of Zoning.

Zoning

FP-35 DCPREZ-2019-00003

NOTICE: Some portion of this parcel either contains or is in close proximity to sensitive environmental features (i.e. shorelands, floodplains, or wetlands), and Dane County regulations may apply. Please contact the Dane County Zoning Division at (608) 266-4266 for additional permitting information.

Zoning District Fact Sheets

District Information				
Туре	State Code	Description		
REGULAR SCHOOL	1568	EDGERTON SCHOOL DIST		
TECHNICAL COLLEGE	0400	MADISON TECH COLLEGE		
DRAINAGE DISTRICT	DD17	DRAINAGE DISTRICT 17		
OTHER DISTRICT	01EE	EDGERTON EMS		
OTHER DISTRICT	01EF	EDGERTON FIRE		

Parcel Maps		
	CTHIN	
Surveyor Map	DCiMap Google Map	Bing Map
Tax Information		
E-Stateme	nt E-Bill E-Receipt Pay Tax	es Online
	Tax Year 2018	
Assessed Land Value	Assessed Improvement Value	Total Assessed Value
\$20,700.00	\$6,200.00	\$26,900.00
Taxes:		\$454.88
Lottery Credit(-):		\$0.00
First Dollar Credit(-):		\$73.08
Specials(+):		\$0.00
Amount:		\$381.80
2018 Tax Info Details		Tax Payment History

Recorded Documents						
Doc. Туре	Date Recorded	Doc. Number	Volume	Page		
WD	05/30/2007	4314330				

Show More 🗸

DocLink

DocLink is a feature that connects this property to recorded documents. If you'd like to use DocLink, all you need to do is select a link in this section. There is a fee that will require either a credit card or user account. Click here for instructions.

By Parcel Number: 0512-333-9500-0

PLEASE TURN OFF YOUR POP UP BLOCKER TO VIEW DOCLINK DOCUMENTS. If you're unsure how to do this, please contact your IT support staff for assistance. You will be unable to view any documents purchased if your pop up blocker is on.



Access Dane is a product of Dane County Land Information Council © Copyright 2001 210 Martin Luther King Jr. Blvd City-County Bldg. Room 116 Madison, WI 53703



Home | Disclaimer | Privacy | Resources | Contact Us

SAYRE FAMILY IRREV TR 8203 N COUNTY HIGHWAY H EDGERTON, WI 53534

DOERR TR 18 COUNTY HIGHWAY N EDGERTON, WI 53534

SHARON I FUGATE 38 COUNTY HIGHWAY N EDGERTON, WI 53534

DOERR TR 18 COUNTY HIGHWAY N EDGERTON, WI 53534

DOERR TR 18 COUNTY HIGHWAY N EDGERTON, WI 53534

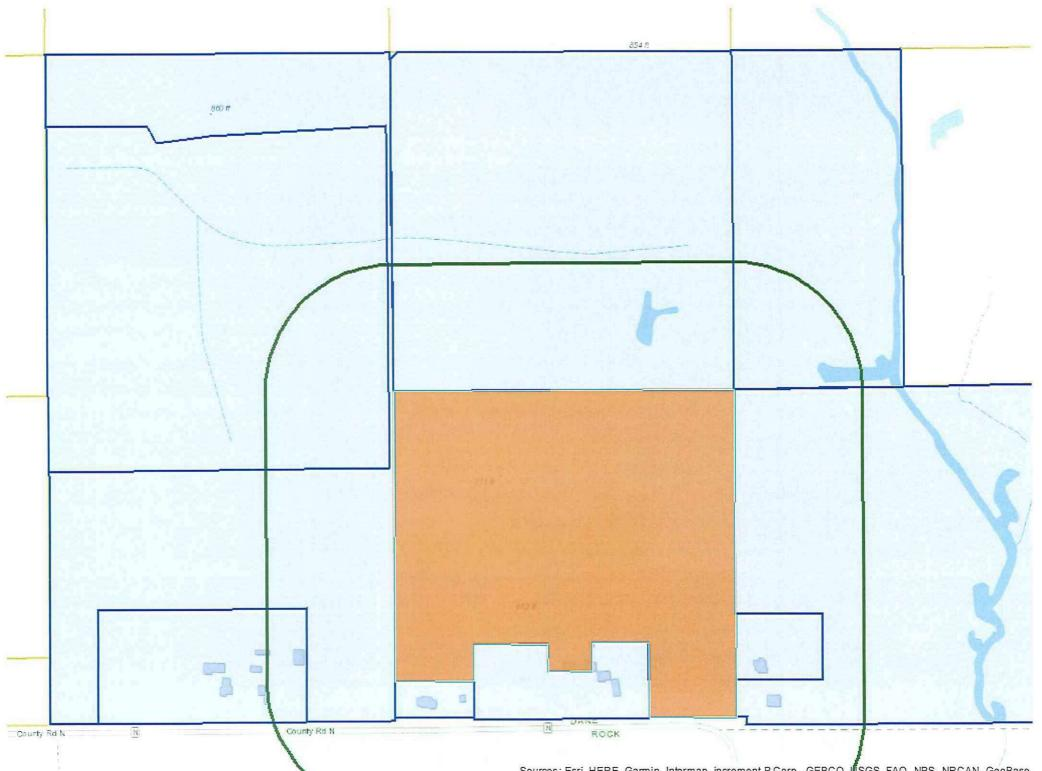
PATRICK L DEEGAN 26 COUNTY HIGHWAY N EDGERTON, WI 53534

SAYRE FAMILY IRREV TR 8203 N COUNTY HIGHWAY H EDGERTON, WI 53534

DOERR TR 18 COUNTY HIGHWAY N EDGERTON, WI 53534

TIMOTHY L DICKINSON 10 COUNTY HIGHWAY N EDGERTON, WI 53534

TIMOTHY L DICKINSON 10 COUNTY HIGHWAY N EDGERTON, WI 53534



Sources: Esri, HERE, Garmin, Intermap, increment P Corp., GEBCO, USGS, FAO, NPS, NRCAN, GeoBase, IGN, Kadaster NL, Ordnance Survey, Esri Japan, METI, Esri China (Hong Kong), (c) OpenStreetMap