## Dane County Rezone & Conditional Use Permit

Application Date	Petition Number
05/22/2020	DCPREZ-2020-11571
Public Hearing Date	C.U.P. Number
07/28/2020	

ON	<i>INER</i>	RINFORMATIO	N			AG	SENT INFORMA	TION	
OWNER NAME REISOP FARMS LL	С		PHONE (with Code) (608) 764		AGENT WISC	NAME CONSIN MAPP	ING LLC	PHONE (wit Code) (608) 22	
BILLING ADDRESS (Number 306 W QUARRY ST	r & Stre	et)				SS (Number & Stree V QUARRY ST		•	
(City, State, Zip) DEERFIELD, WI 535	531					tate, Zip) iield, WI 53531			
E-MAIL ADDRESS wismapping@charte	r.net					ADDRESS apping@charte	er.net		
ADDRESS/L	OCA <sup>*</sup>	TION 1	AL	DDRESS/L	.OCA	TION 2	ADDRES	S/LOCATIO	V 3
ADDRESS OR LOCATION	ON OF	REZONE/CUP	ADDRESS	OR LOCATI	ION OF	REZONE/CUP	ADDRESS OR LO	CATION OF REZ	ONE/CUP
South of 5408 Lange	er Roa	ad S	South of 5	408 Lange	er Roa	ıd			
TOWNSHIP MEDINA		SECTION T	OWNSHIP			SECTION 20	TOWNSHIP	SECT	ION
PARCEL NUMBE	RS IN	VOLVED	PAR	RCEL NUMBI	ERS IN	VOLVED	PARCEL NU	JMBERS INVOLV	/ED
0812-203	-8570	)-9		0812-203	3-9000	)-6			
FROM DISTRICT:		TO DISTRI	ICT:	ACRES		ANE COUNTY CO	ODE OF ORDINANCE	SECTION	ACRES
FP-35 Farmland Preservation District		RR-4 Rural Re District	sidential	9.1					
FP-35 Farmland Preservation District		RR-2 Rural Re District	sidential	3.5	l				
C.S.M REQUIRED?	PL	AT REQUIRED?		STRICTION UIRED?		INSPECTOR'S INITIALS	SIGNATURE:(Ov	vner or Agent)	
☑ Yes ☐ No		Yes 🗹 No	Yes	☑ No		RWL1			
Applicant Initials	Applica	ant Initials	Applicant Init	tials			PRINT NAME:		
							DATE:		

Form Version 03.00.03



## **Dane County Department of Planning and Development**

**Zoning Division** Room 116, City-County Building 210 Martin Luther King Jr. Blvd. Madison, Wisconsin 53703 (608) 266-4266

Application	Fees
General:	\$395
Farmland Preservation:	\$495
Commercial:	\$545

PERMIT FEES DOUBLE FOR VIOLATIONS.

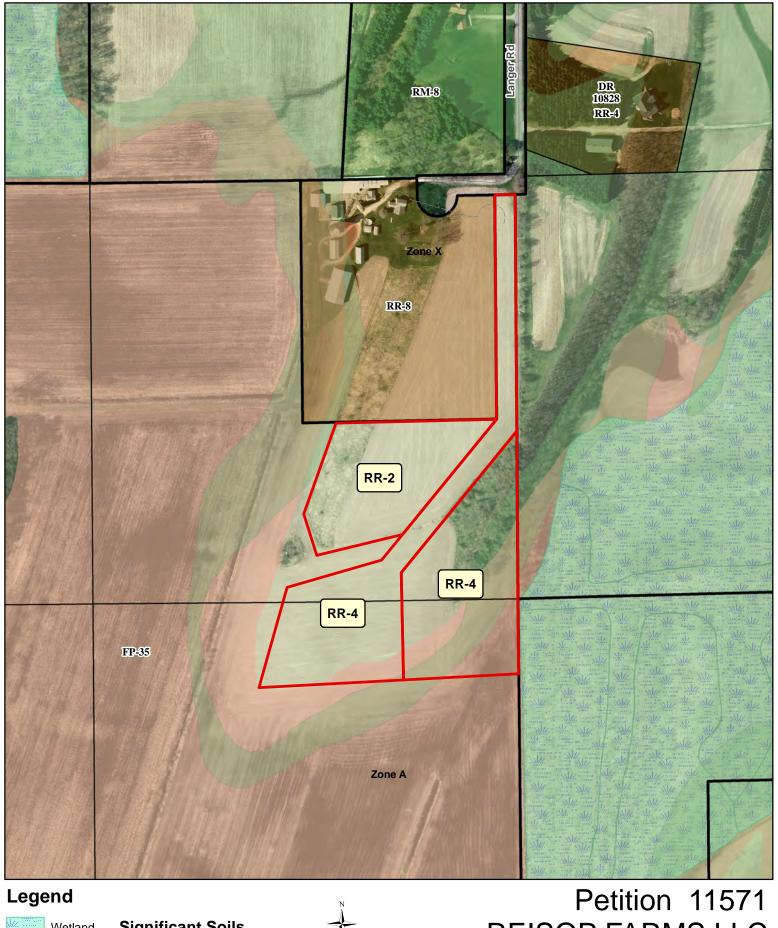
ADDITIONAL FEES MAY APPLY. CONTACT DANE COUNTY ZONING AT 608-266-4266 FOR MORE INFORMATION.

			A Kanada de Cole, and a cole				
			APPLICANT I	NFORMATION			
Property Ov	vner Name:	Riesop Farms, L	LC	Agent Name:	David Rie	sop	
Address (Nu	Address (Number & Street): 306 West Quarry St		/ St	Address (Number & Street): 30		306 West quarry Street	
Address (Cit	Address (City, State, Zip): Deerfield, Wi. 53531		3531	Address (City, State, Zip):	Deerfield,	Wi. 53531	
Emall Address: wismapping@charter.r		arter.net	Email Address:	wismapping@charter.net			
Phone#: 608-764-5602			Phone#: 608-225-		5864		
			PROPERTY IN	NFORMATION			
Township:	Medina		Parcel Number(s):	0812-203-8570-9, 08	12-203-900	00-6	
Section:	20	Pro	perty Address or Location:	no parcel address, South end of Langer Road			
			REZONE D	ESCRIPTION			
request. In	clude both cur	rent and proposed la	ease provide a brief but det nd uses, number of parcels	or lots to be created, and a	ny other	submitted to correct a violation?	
relevant in I am prop along a 60	osing 3 resid	more significant dev lential lots on a 1 ccess strip I now	elopment proposals, attach 90 acre farm under my own. The area is comp Southern side of a hill. I	ownership. The acces	s to Lange	r Road will be shared grassed steep slope areas and ith the Town Plan commission.	
relevant in I am prop along a 60	osing 3 residents of the foot wide a larea. The lo	more significant dev lential lots on a 1 ccess strip I now ots are all on the s	90 acre farm under my own. The area is comp Southern side of a hill. I	ownership. The acces	s to Lange	r Road will be shared grassed steep slope areas and	
relevant in I am prop along a 60	osing 3 residences of the second seco	more significant dev lential lots on a 1 ccess strip I now ots are all on the S	90 acre farm under my own. The area is comp Southern side of a hill. I	ownership. The acces losed of hillside cropla have had an informal posed Zoning	s to Lange	r Road will be shared grassed steep slope areas and gith the Town Plan commission.	
relevant in I am prop along a 60	osing 3 residents for some services of the foot wide a services of the local formation. The local formation is the foot services of the	more significant dev lential lots on a 1 ccess strip I now ots are all on the S g Zoning rict(s)	90 acre farm under my own. The area is comp Southern side of a hill. I	ownership. The acces losed of hillside cropla have had an informal posed Zoning District(s)	s to Lange	r Road will be shared grassed steep slope areas and with the Town Plan commission.  Acres	

I certify by my signature that all information provided with this application is true and correct to the best of my knowledge and understand that submittal of false or incorrect information may be grounds for denial. Permission is hereby granted for Department staff to access the property if necessary to collect information as part of the review of this application. Any agent signing below verifies that he/she has the consent of the owner to file the application.

Owner/Agent Signature

Date 5/19/2020



Wetland Floodplain

**Significant Soils** 

Class 1 Class 2

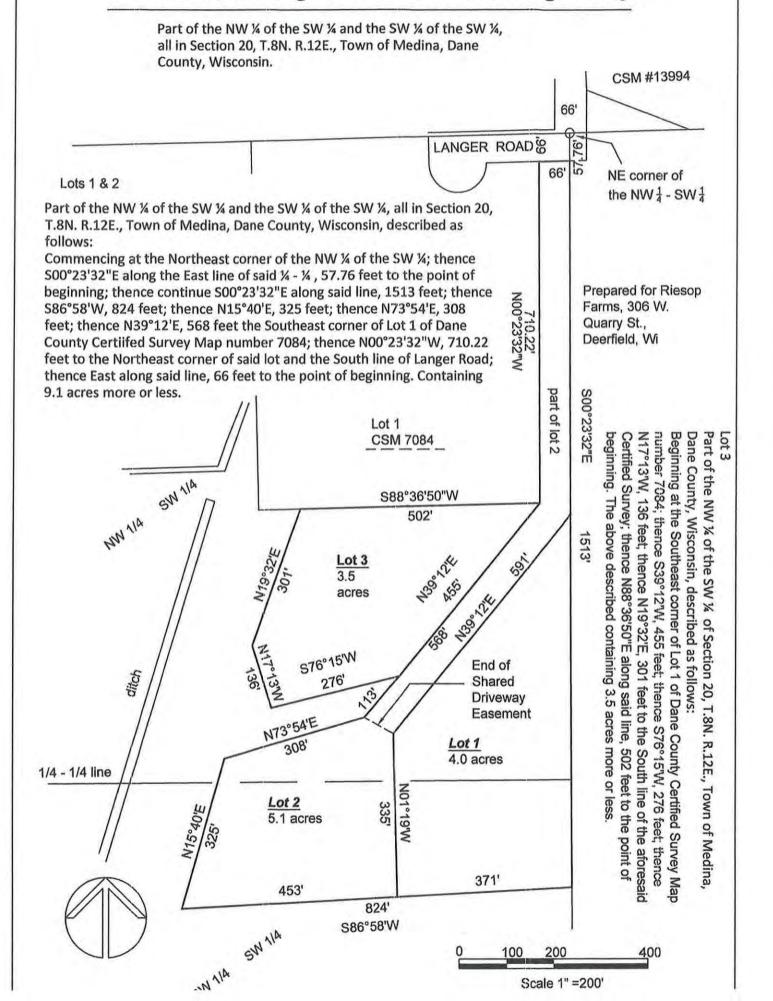


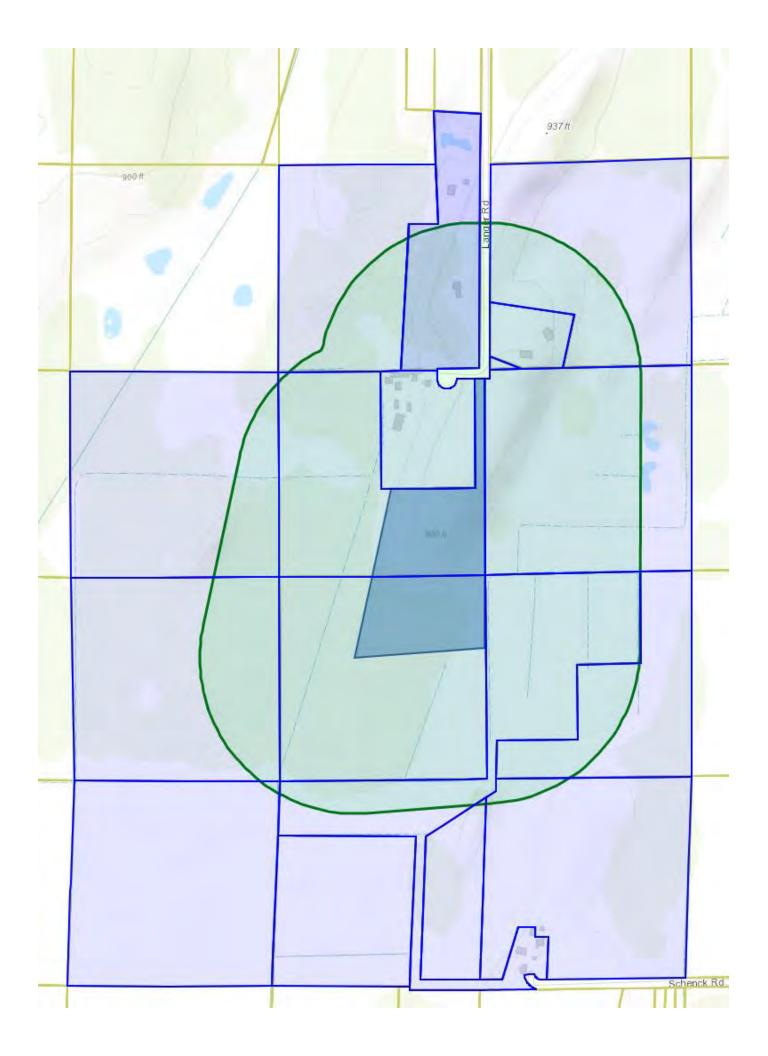
0 75 150

300 Feet

**REISOP FARMS LLC** 

## **Preliminary Certified Survey Map**





REISOP FARMS LLC 306 W QUARRY ST DEERFIELD, WI 53531

REISOP FARMS LLC 306 W QUARRY ST DEERFIELD, WI 53531

PATRICK D FORTUNATO DIANE M FORTUNATO 5481 LANGER RD MARSHALL, WI 53559

PATRICK D FORTUNATO DIANE M FORTUNATO 5481 LANGER RD MARSHALL, WI 53559

SCOTT W FISCHER CARLA S FISCHER 5408 LANGER RD MARSHALL, WI 53559

REISOP FARMS LLC 306 W QUARRY ST DEERFIELD, WI 53531

Current Owner Current Owner 4955 KNUTSON DR DEERFIELD, WI 53531

DANIEL L HELLENBRAND DAWN M HELLENBRAND 1238 SCHENCK RD MARSALL, WI 53559

PARPART REV TR 234 JUNIPER ST MARSHALL, WI 53559

EUGENE F WILCENSKI PATRICIA A WILCENSKI 365 HOOVER ST SUN PRAIRIE, WI 53590 EUGENE F WILCENSKI PATRICIA A WILCENSKI 5422 LANGER RD MARSHALL, WI 53559

EUGENE F WILCENSKI PATRICIA A WILCENSKI 5422 LANGER RD MARSHALL, WI 53559

REISOP FARMS LLC 306 W QUARRY ST DEERFIELD, WI 53531

Current Owner Current Owner 4955 KNUTSON DR DEERFIELD, WI 53531

Current Owner Current Owner 4955 KNUTSON DR DEERFIELD, WI 53531

HUGGETT FARMS LLC 5146 RIDGE RD MARSHALL, WI 53559