C C

Dane Count	v R	ezone &	t		Application Date	Petition Number		
	-				08/13/2020	DCPREZ-2020-11597		17
Conditional Use Permit					Public Hearing Date	C.U.P. Number		
					10/27/2020			
OV	VNEF	R INFORMATIO	ON		AC	GENT INFORMAT	ION	
OWNER NAME PHILLIP J VAN KAMPEN			PHONE (with Area Code) (608) 335-4426 AGENT NAME WILLIAMSON SUR		VEYING	PHONE (with Code) (608) 255		
BILLING ADDRESS (Numbe 5418 HONEYSUCK			_		ADDRESS (Number & Street) 104A W MAIN ST			
(City, State, Zip) OREGON, WI 5357	5				(City, State, Zip) WAUNAKEE, WI 53597			
E-MAIL ADDRESS phil.vankampen@ch	narter	.net			E-MAIL ADDRESS CHRIS@WILLIAMSONSURVEYING.COM			
ADDRESS/L	OCA	TION 1	AL	ADDRESS/LOCATION 2 ADDRESS/LOCATION			13	
ADDRESS OR LOCATI	ON OF	REZONE/CUP	ADDRESS OR LOCATION OF REZONE/CUP		ADDRESS OR LOCATION OF REZONE/CUP		ONE/CUP	
5418 HONEYSUCKLE LANE								
TOWNSHIP OREGON			TOWNSHIP SECTION		SECTION	TOWNSHIP	OWNSHIP SECTION	
PARCEL NUMBE	ERS IN	VOLVED	PARCEL NUMBERS INVOLVED			PARCEL NU	MBERS INVOLV	ED
0509-034	1-8580	0-0						
REA	ASON	FOR REZONE				CUP DESCRIPTIC	ON	
ADDING ADDITION RESIDENTIAL LOT		ANDS ONTO A	AN EXISTI	NG				
FROM DISTRICT:		TO DISTI	RICT:	ACRES	DANE COUNTY C	ODE OF ORDINANCE	SECTION	ACRES
		RR-2 Rural R District	esidential	0.74				
C.S.M REQUIRED?	PL	AT REQUIRED?		STRICTION	INSPECTOR'S INITIALS	SIGNATURE:(Owner or Agent)		
🗹 Yes 🗌 No		Yes 🗹 No	Yes	🗹 No	RWL1			
Applicant Initials Applicant Initials		ant Initials	Applicant Initials		-	PRINT NAME:		
						DATE:		

Form Version 03.00.03



boundaries

Dane County

Department of Planning and Development Zoning Division Room 116, City-County Building 210 Martin Luther King Jr. Blvd. Madison, Wisconsin 53703 (608) 266-4266

,	Application Fees
General:	\$395
Farmland Preservation Area:	\$495
Commercial:	\$545
PERMIT FEES DOUBLE FO	R VIOLATIONS.
ADDITIONAL FEES MAY A	PPLY. CONTACT DANE COUNTY ZONING
AT 509 366 4366 500 M	OPEINEORMATION

REZONE APPLICATION

	APPLICAN	IT INFORMATION			
Property Owner Name: Phil &	Liz Van Kampen	Agent Name: Williamson Surveying	& Assoc. LLC		
Mailing Address: 5418 Hot	neysuckle Ln, Oregon WI	Mailing Address: 104A W. Main St, Waunakee, W			
Email Address: phil.vankamp	en@charter.net	Email Address: chris@williamsonsurveying.com			
Phone#: 608-335-4426		Phone#: 608-255-5705			
	PROPERT	Y INFORMATION			
Township: Oregon	nship: Oregon Parcel Number(s): 0509-034-8580-0				
Section: 3	Property Address or Location: 5418 Honeysuckle Ln				
	REZON	E DESCRIPTION			
request. Include both current a	space below, please provide a brief buind proposed land uses, number of para significant development proposals, at	cels or lots to be created, and any other	Is this application being submitted to correct a violation? Yes No 🗸		
Existing Zon					
		Proposed Zoning District(s)	Acres		
District(s) FP-1		Proposed Zoning District(s) RR-2	Acres 0.74		
FP-1 Applications will not be determine that all nec information from the c	accepted until the applicant h essary information has been p hecklist below must be include	District(s)	0.74 review the application and tions will be accepted. All on submittal requirements		

I certify by my signature that all information presented herein is true and correct to the best of my knowledge. I hereby give permission for staff of the Dane County Department of Planning and Development to enter my property for the purpose of collecting information to be used as part of the review of this application. I acknowledge that submittal of false or incorrect information may be grounds for denial of this application.

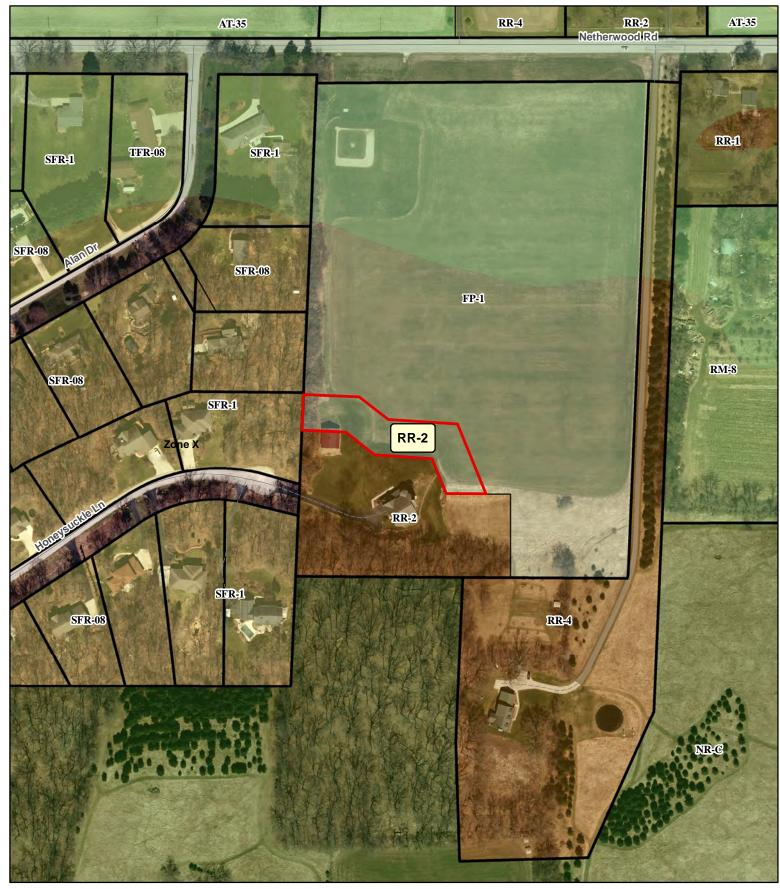
(if applicable)

Owner/Agent Signature

boundaries

Date 8-12-2020

Dane County Treasurer



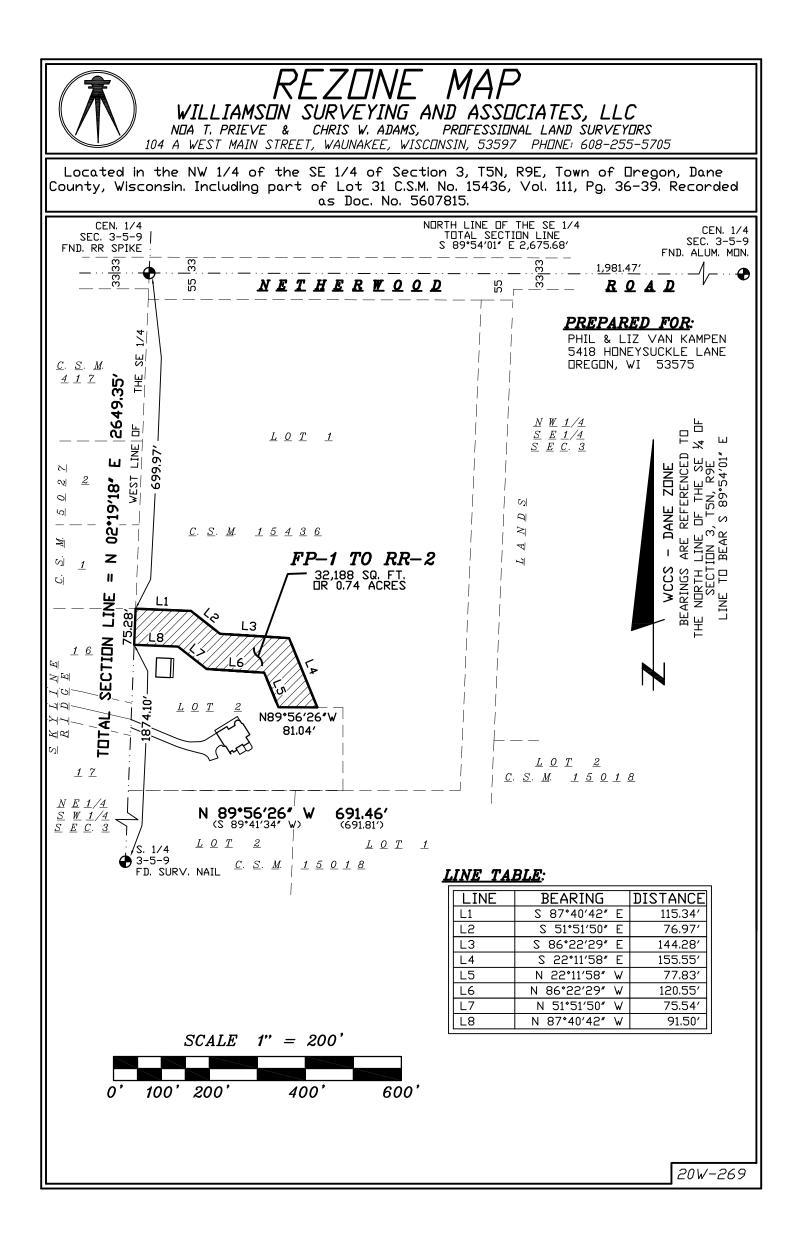
Legend

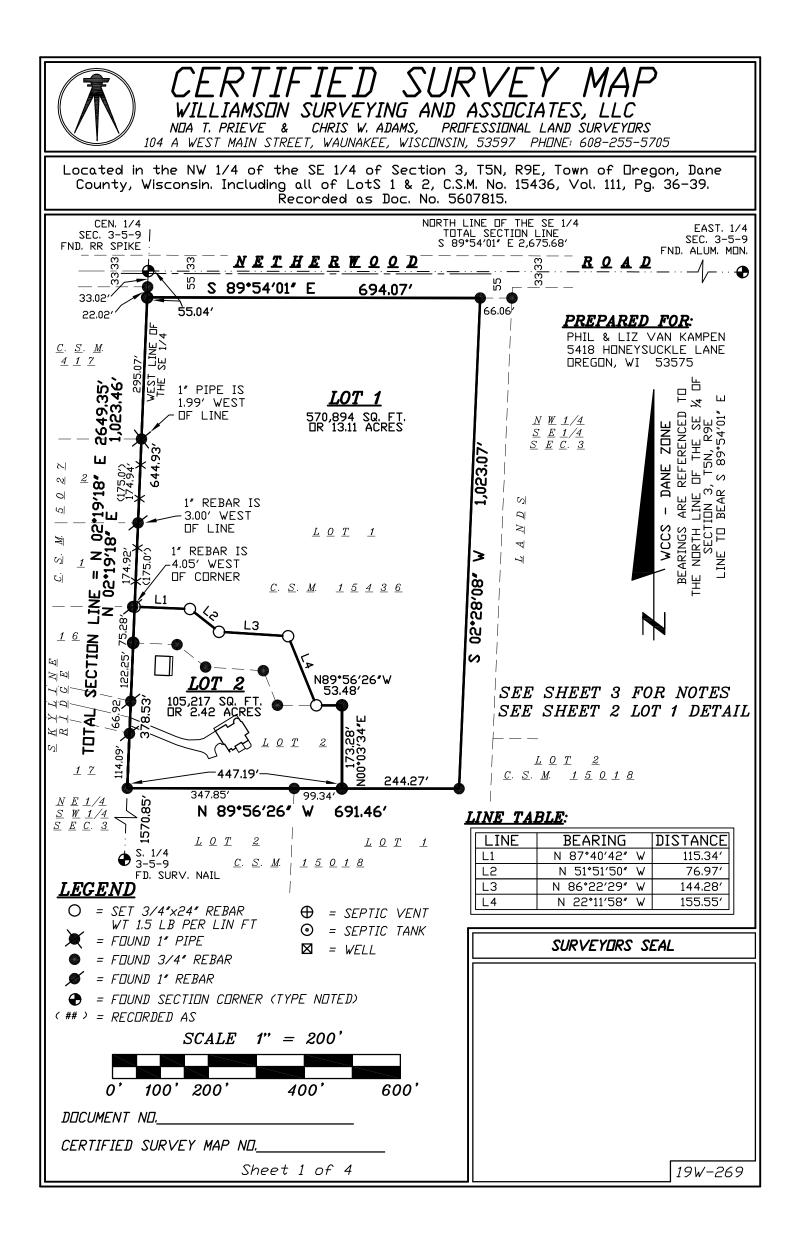
Wetland	Significant Soils		
Floodplain		Class 1	
		Class 2	

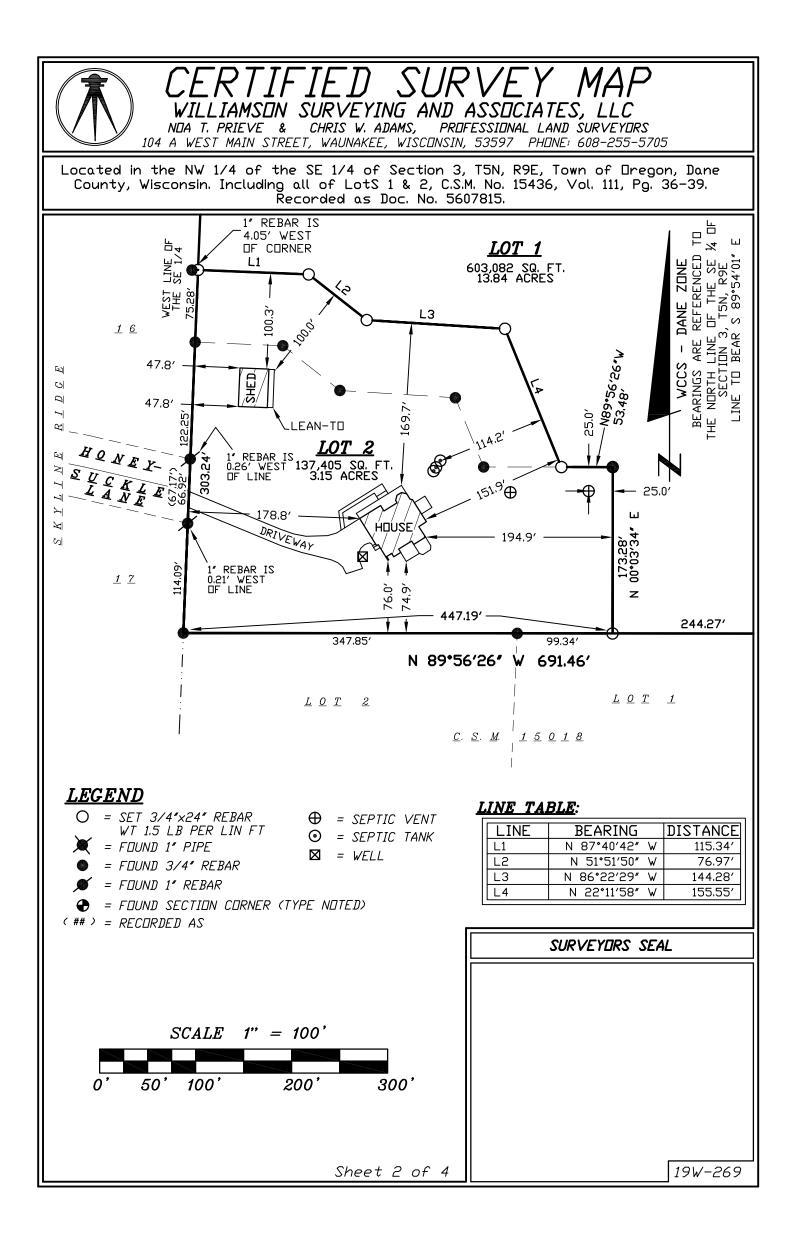




0 50 100 200 Feet







FP-1 to RR-2

A parcel of land located in the NW ¼ of the SE ¼ of Section 3, T5N, R9E, Town of Oregon, Dane County, Wisconsin also being part of Lot 1, Certified Survey Map No. 15436, Recorded in Volume 111, Pages 36-39 as Document No. 5607815, more particularly described as follows:

Commencing at the South ¼ corner of said Section 3; thence N 02°19'18" E, 1874.10 feet to the point of beginning.

Thence continue N 02°19'18" E, 75.28 feet; thence S 87°40'42" E, 115.34 feet; thence S 51°51'50" E, 76.97 feet; thence S 86°22'29" E, 144.28 feet; thence S 22°11'58" E, 155.55 feet; thence N 22°11'58" W, 77.83 feet; thence N 86°22'29" W, 120.55 feet; thence N 51°51'50" W, 75.54 feet; thence N 87°40'42" W, 91.50 feet to the point of beginning. This described parcel contains 0.74 acres.