Onsrud Pond (New Name)

Recommended Name of Feature: Onsrud Pond

Current Name of Feature: Unnamed (WBIC 5576565)

Local Names	БэтвппU
USGS Topography	Unnamed
Google Maps	Unnamed
County GIS	Unnamed
24k Hydrology	Unnamed
WDNR – Register of Waterbodies	Unnamed
Geographic Names Information System	Unnamed

Location & Description: T06N, R10E, Sec 35

The feature is about 55 acres and is located in the Town of Dunn and the Town of Rutland, Dane County. The feature is located on privately owned land and WDNR owned land. There are currently no waterbodies in Wisconsin with the name "Onsrud Pond."

Proponent: Gale A Stone - Rutland, WI

Summary: The proponent states that the feature was once a marsh but is now capable of accommodating kayakers and canoeists. The WDNR 24k Hydro Layer has this waterbody separated into three separate features, but based of the proponent recommends the name the three separate features are one waterbody. The proponent recommends the name "Onsrud Pond" because the Onsruds owned land on both sides of the pond since the turn of the century.

Geographic Name Proposal Form 2200-124 (R 7/16) Page 1 of 2

State of Wisconsin Department of Natural Resources Geographic Names Council PO Box 7921, Madison WI 53707-7921

dnr.wi.gov

Notice: Pursuant to a. 23.25, Wis. Stats., complete and submit this form to the address in the upper left hand corner with requested geographic name proposal. See page 2 for naming guidelines. Personal information collected will be used for administrative purposes and may be made available to requesters to the extent required by Wisconsin's Open Records law (ss. 19.31 - 19.39, Wis. Stats.).

gnature of Investigator			Date Signed	I	
idings and Recommendations					
ecial Concerns					
Person Contacted	ssəibbA			0	copation
Name of Map or Other Reference		Date of Ref.		lame Given F	eature
M - VINO esU AND	Map Search	h and Field Investiga	<u> </u>		
gnature of Applicant	(4) []		mail., con	1	්_/්්/
JAKVIND WITH BUDILYED DIS	Y-200	D1000/20	VI V	()/)	F 5
ssapp	I Company	CIA	7	State	ZIP Code
ame A A A A A A A A A A A A A A A A A A A	ି (∀ପeuc)	7	309	∑	7 (5)
plicant Information			,daoloT	Jobo Phisphor	soae oprijoui
	OW O				
	Պ ∍⊙	JSGS Quad. Name		төдтим хэри	
Secs. T , R] MO	JeJ		fuo	
ke, Village, etc.				0	
Ends: Sec. , T , Sec.	MO ∃O		· F0	fuo	
Heads: Sec. , T N, R	OE	0	i i i i i i i i i i i i i i i i i i i	0	1
.csm				B	
JANC!)°7		Buo o	
onnty Sature Location	10		DNR Use	yInO :	
(ORUNO: HOUNIGHE FUCKAGE & COLAS	7-11-00)	-1 V) - 110V	4 5005 7) p 11/1/2	/203y
100 NO LOW AS AS ANT SALISMO I	K12 A	LIT TO W.	US YOU	HU DV	VM"
A PARYT & CANDERST. ONSTAL Mane - Attach Suign and Significance of Recommended Name - Attach Su		,	th solitation noi	(2) etel	77 B) SS
are 2010 such the true on elternon		The seed on the second	To San	~シンク +9	with orm
sason for this Proposal - Identify Problem and Need (Attac			sessary)		* / * * * * * * * * * * * * * * * * * *
	MU 11/95	20 1N) X4) کے کی ان کا ان کی کر کا الف	OVON ROWA	
	JV4) 30198		valo / 11 to	L OV	
		searbbA bns emsN)	(9		
of 2000 wet 934Th MIXAD FON BIN BS		7/1	4 pass	puc,	
escription of Feature - Include size (acres), length (miles)		mmooeAl .ote mit	ended Name of	Lesture	· · · · · · · · · · · · · · · · · · ·
silable to requesters to the extent required by Wisconsin's Ope eographic Feature Information	spinosvi usd		of AAISt Organity		
me proposal. See page 2 for naming guidelines. Personal infor				bnıboses suq ı	nay be mad

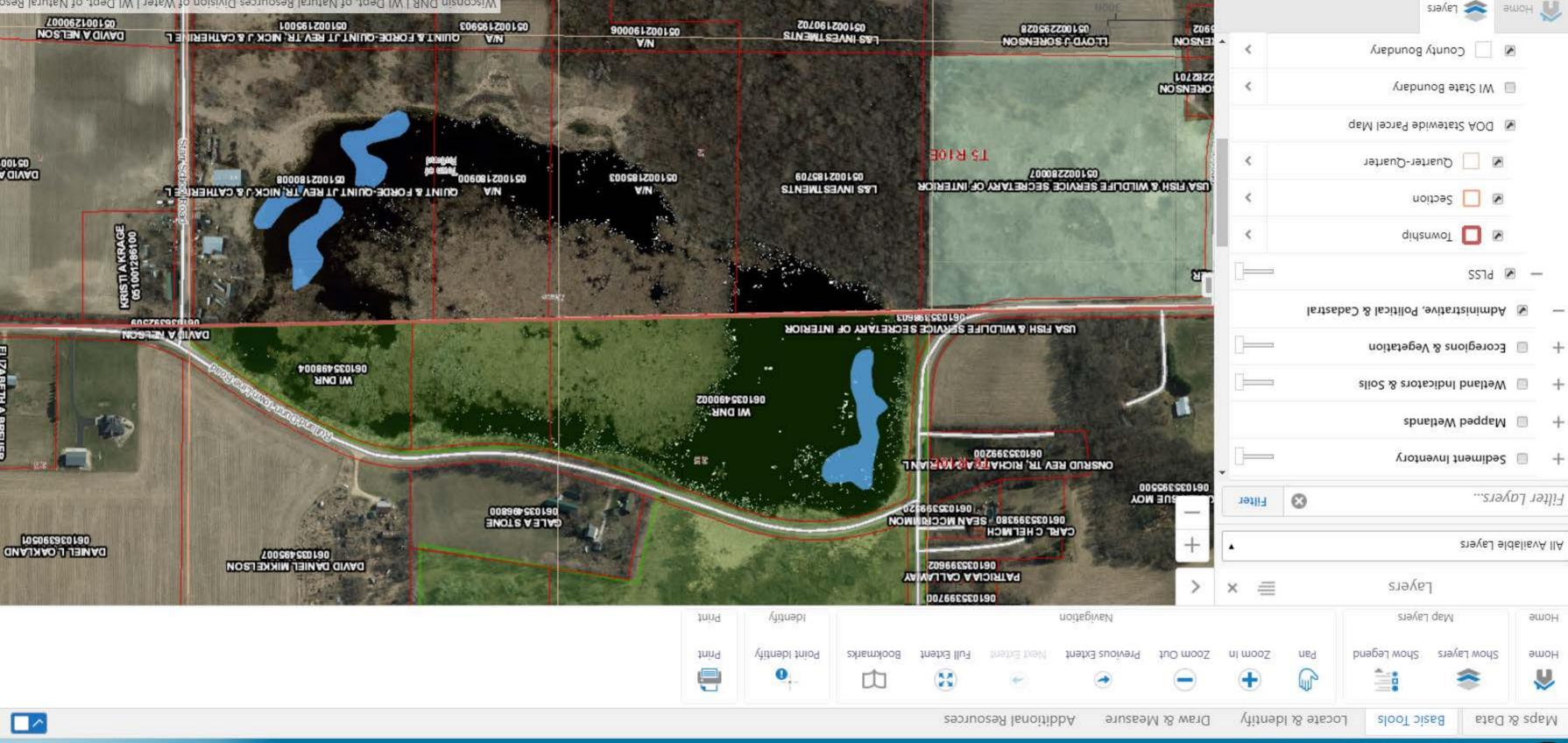
vetropismo noh of new Analt can man. I Ason Sily, no accoss to a prate. This is the mu vetstare Instablished ANC per that greet looks mets ged toog prest symmel nond-hustend ped Ation Dounded on west by Easte Legensa Road

The state of the s

Surface Water Data Viewer

WKID: 4326 Lat/Long ▲ Lon: 89.27817° W 150 Scale 1: 3,960

09

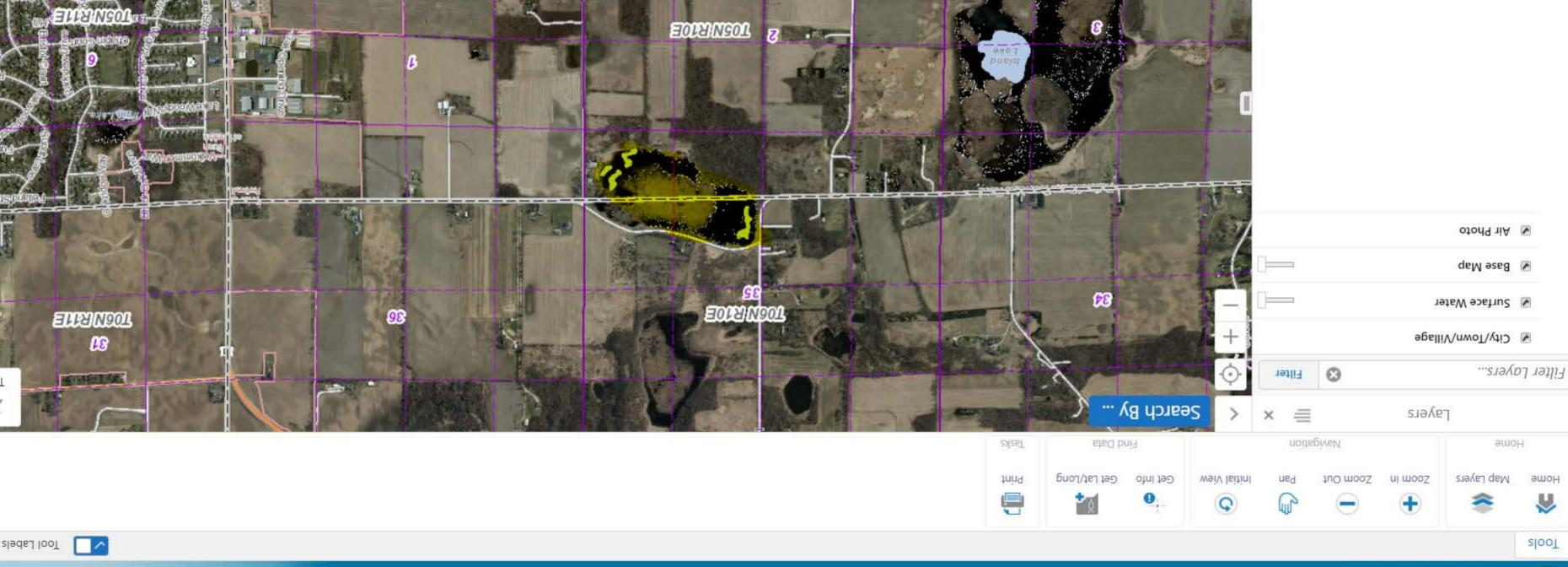


Wisconsin DNR | WI Dept. of Matural Resources Division of Water | WI Dept. of Matural Reso

Search.



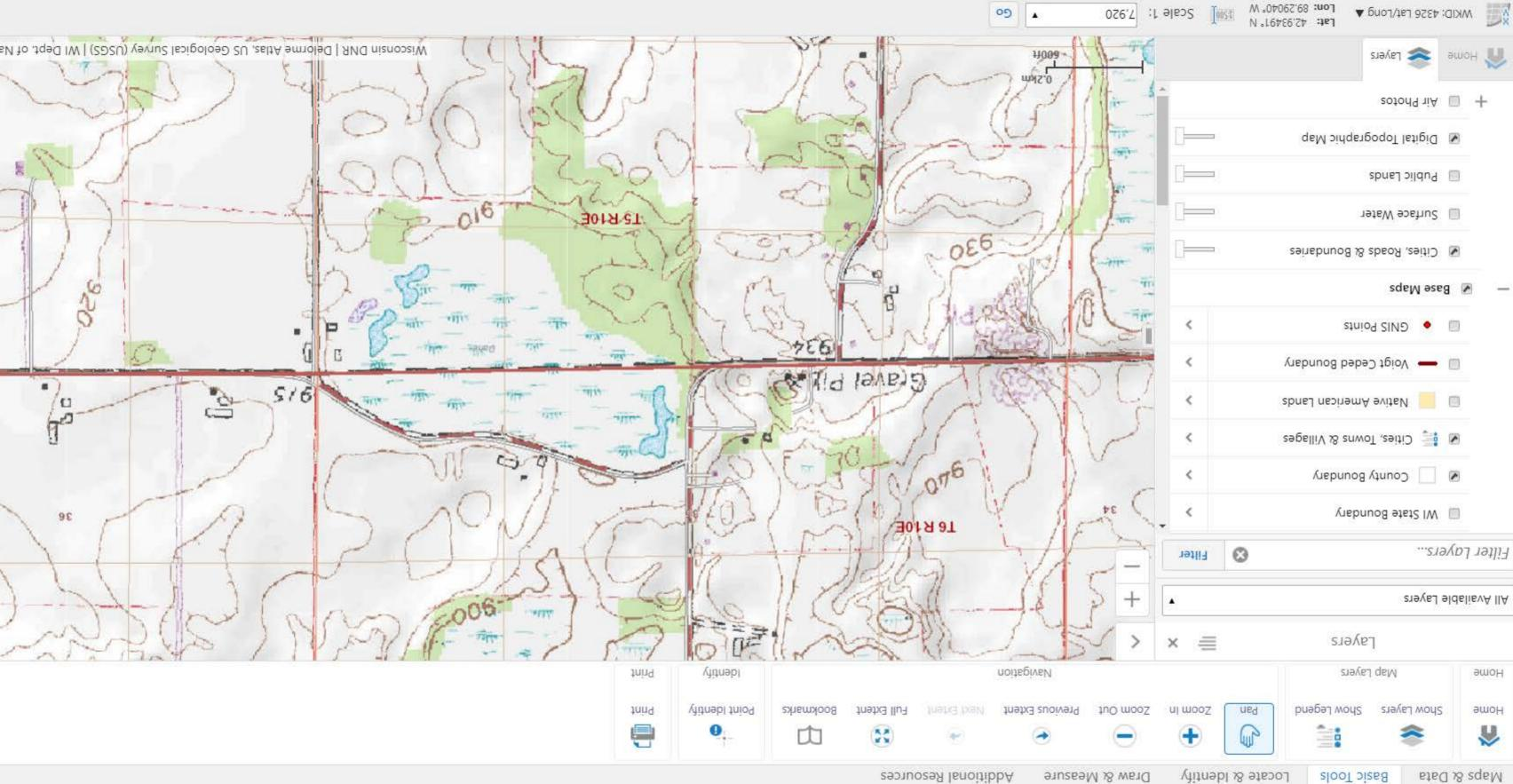
U Home strangers



Uat: 42.93773° W

WKID: 4326 Lat/Long ▲

WiDNR, USGS, and other data | WI DNR Bureau of Facilities and Land



09

V *41995.29914° W

Lat: 42,94686° N

Scale 1:

23,760

WKID: 4326 Lat/Long ▲

1213400

DNR Website SWIMS WATERS NHI Portal Comments

Terms of Use

Surface Water Data Viewer



