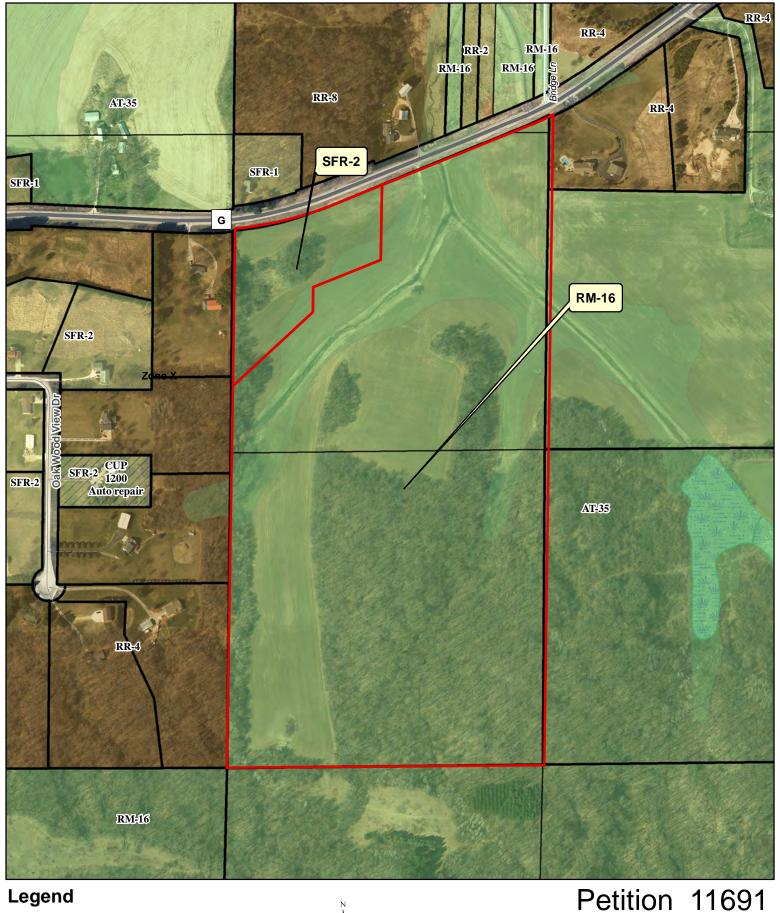
Dane County Rezone Petition

OWNER INFORMATION				AGENT INFORMATION				
OWNER NAME ADAM LEE CARRIC	PHONE (with Code) (608) 213	WILLIAMSON SUR		EVEYING AND	PHONE (with Area Code) (608) 255-5705			
BILLING ADDRESS (Numbe				ADDRESS (Number & Street) 104A W MAIN ST				
(City, State, Zip) VERONA, WI 53593			(City, State, Zip) WAUNAKEE, WI 53597					
E-MAIL ADDRESS adam@carricoengin	eering.com		E-MAIL ADDRESS noa@williamsonsurveying.com					
ADDRESS/L	OCATION 1	ADDRESS/LOCATION 2			ADDRESS/LOCATION 3			
ADDRESS OR LOCA	TION OF REZONE	ADDRESS OR LOCATION OF REZONE			ADDRESS OR LOCATION OF REZONE			
East of 8191 County	Hwy G							
TOWNSHIP SPRINGDALE		OWNSHIP		SECTION	TOWNSHIP	SECTION		
PARCEL NUMBE	RS INVOLVED	PAR	CEL NUMBER	RS INVOLVED	PARCEL NUMB	PARCEL NUMBERS INVOLVED		
0607-253	-8500-8	0607-252	2-9360-7,	0607-253-9000-1				
		RE	ASON FOR	R REZONE				
FROM DISTRICT:				ACRES				
AT-35 Agriculture Transition District			SFR-2 Sir	6				
AT-35 Agriculture Transition District			RM-16 Ru	68.23				
C.S.M REQUIRED?	PLAT REQUIRED?		STRICTION JIRED?	INSPECTOR'S INITIALS	SIGNATURE:(Owne	SIGNATURE:(Owner or Agent)		
☑ Yes ☐ No	Yes 🗹 No	☑ Yes	☐ No	RWL1				
Applicant Initials	Applicant Initials	Applicant Initi	als	_	PRINT NAME:			
DISTRICT DUE PROPERTY. N	E PROPERTY MAY E TO POSSIBLE INT NAVIGABILITY DETE	DATE:						
HIGHWAY ACC	PMENT FRONTS ON CESS REQUIRED. OF PROPERTY HAVI							

Form Version 04.00.00









ADAM LEE CARRICO

0 100 200 400 Feet



Dane County Department of Planning and Development

Zoning Division Room 116, City-County Building 210 Martin Luther King Jr. Blvd. Madison, Wisconsin 53703 (608) 266-4266

Owner/Agent Signature_____

Application Fees						
General:	\$395					
Farmland Preservation:	\$495					
Commercial:	\$545					

- PERMIT FEES DOUBLE FOR VIOLATIONS.
 ADDITIONAL FEES MAY APPLY. CONTACT DANE COUNTY ZONING AT 608-266-4266 FOR MORE INFORMATION.

REZONE APPLICATION									
APPLICANT INFORMATION									
Property Own	perty Owner Name:				Agent Name:				
Address (Num	ber & Street):				Address	(Number & Street):			
Address (City,	State, Zip):				Address	(City, State, Zip):			
Email Address	:				Email A	ddress:			
Phone#:					Phone#	:			
PROPERTY INFORMATION									
Township:				Parcel Number(s):					
Section:		Property		Address or Location:	tion:				
				REZONE D	ESCRIP	TION			
Reason for the request. In the space below, please provide a brief but detailed explanation of the rezoning request. Include both current and proposed land uses, number of parcels or lots to be created, and any other relevant information. For more significant development proposals, attach additional pages as needed. Is this application being submitted to correct a violation? Yes No									
Existing Zoning District(s)			Proposed Zoning District(s)				Acres		
· ·									
				I			I		
Applications will not be accepted until the applicant has contacted the town and consulted with department staff to determine that all necessary information has been provided. Only complete applications will be accepted. All information from the checklist below must be included. Note that additional application submittal requirements apply for commercial development proposals, or as may be required by the Zoning Administrator.									
Scaled dr proposed boundarie	property	Legal description of zoning boundaries	otion 🗆	Information for commercial develop (if applicable)	oment	☐ Pre-application consultation vand departme	vith town	☐ Application fee (non- refundable), payable to the Dane County Treasurer	
I certify by my signature that all information provided with this application is true and correct to the best of my knowledge and understand that submittal of false or incorrect information may be grounds for denial. Permission is hereby granted for Department staff to access the property if necessary to collect information as part of the review of this application. Any agent signing below verifies that he/she has the consent of the owner to file the application.									

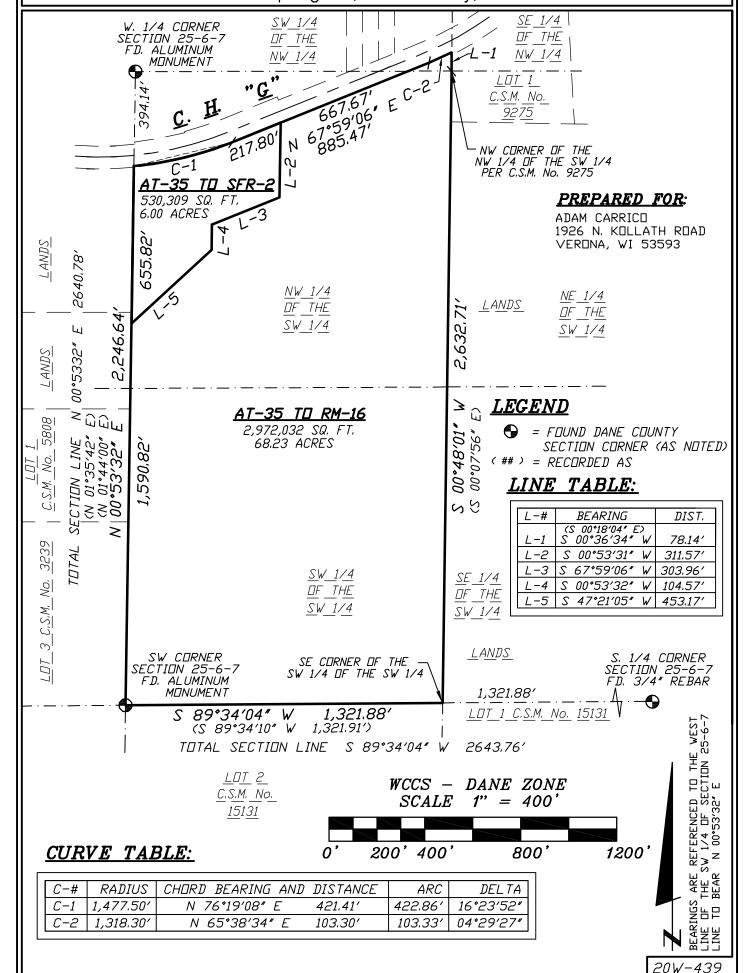


REZONE

WILLIAMSON SURVEYING AND ASSOCIATES, LLC

NDA T. PRIEVE & CHRIS W. ADAMS, PROFESSIONAL LAND SURVEYORS 104 A WEST MAIN STREET, WAUNAKEE, WISCONSIN, 53597 PHONE: 608-255-5705

Located in all of the SW 1/4 of the SW 1/4 and part of the NW 1/4 of the SW 1/4 and part of the SW 1/4 of the NW 1/4 all in Section 25, T6N, R7E, Town of Springdale, Dane County, Wisconsin.





104A WEST MAIN STREET, WAUNAKEE, WI 53597 NOA T. PRIEVE and CHRIS W. ADAMS

PHONE: 1-608-255-5705 WEB: WILLIAMSONSURVEYING.COM

AT-35 TO RM-16

A parcel of land located in all of the SW 1/4 of the SW 1/4, part of the NW 1/4 of the SW 1/4 and part of the SW 1/4 of the NW 1/4 all in Section 25, T6N, R7E, Town of Springdale, Dane County, Wisconsin., more particularly described as follows:

Beginning at the Southwest Corner of said Section 25; thence N 00°53'32" E along the west line of the said Southwest 1/4 and Northwest 1/4 of the Southwest 1/4 and the east line of Lot 3, Certified Survey Map No. 3239 and Lot 1, Certified Survey Map No. 5808, 1,590.82 feet; thence N 47°21'05" E, 453.17 feet; thence N 00°53'32" E, 104.57 feet; thence N 67°59'06" E, 303.96 feet; thence N 00°53'31" E, 311.57 feet to the south right-of-way of County Highway "G" per Highway Conveyance in Volume 233, Page 172; thence along said south right-of-way for the next 2 courses N 67°59'06" E, 667.67 feet; thence along an arc of a curve concaved northwesterly having a radius of 1,318.30 feet and a long chord bearing and distance of N 65°38'34" E, 103.30 feet to extension of the west line of Lot 1. Certified Survey Map No. 9275: thence along said west line for the next two course S 00°36'34" W, 78.15 feet to the Northeast Corner of the said Northwest 1/4 of the Southwest 1/4; thence S 00°48'01" W along the east line of the said Northwest 1/4 and Southwest 1/4 of the Southwest 1/4, 2,632,71 feet to the Southeast Corner of the said Southwest 1/4 of the Southwest 1/4 and the Northeast Corner of Lot 2, Certified Survey Map No. 15131; thence S 89°34'04" W along the south line of the said Southwest 1/4 of the Southwest 1/4 and the north line of said Lot 2, 1,321.88 feet to the point of beginning. This parcel contains 2,972,032 sq. ft. or 68.23 acres thereof.

AT-35 TO SFR-2

A parcel of land located part of the NW 1/4 of the SW 1/4 of Section 25, T6N, R7E, Town of Springdale, Dane County, Wisconsin., more particularly described as follows:

Commencing at the Southwest Corner of said Section 25; thence N 00°53'32" E along the west line of the said Southwest 1/4 and Northwest 1/4 of the Southwest 1/4 and the east line of Lot 3, Certified Survey Map No. 3239 and Lot 1, Certified Survey Map No. 5808, 1,590.82 feet to the point of beginning.

Thence continue N 00°53'32" E along said west line, 655.82 feet to south right-of-way of County Highway "G" per Highway Conveyance in Volume 233, Page 172; thence along said south right-of-way for the next 2 courses along an arc of a curve concaved northwesterly having a radius of 1,477.50 feet and a long chord bearing and distance of N 76°19'08" E, 421.41 feet; thence N 67°59'06" E, 217.80 feet; thence S 00°53'31" W, 311.57 feet; thence S 67°59'06" W, 303.96 feet; thence S 00°53'32" W, 104.57 feet; thence S 47°21'05" W, 453.17 feet to the point of beginning. This parcel contains 530,309 sq. ft. or 6.00 acres thereof.

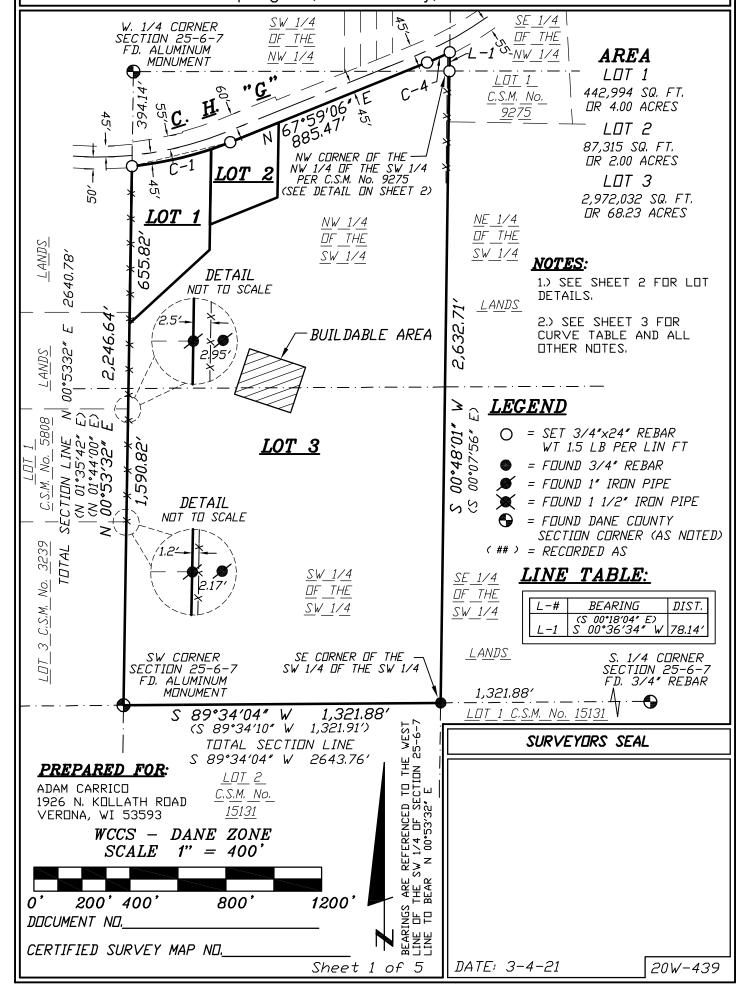


CERTIFIED SURVEY MAP

WILLIAMSON SURVEYING AND ASSOCIATES, LLC

NOA T. PRIEVE & CHRIS W. ADAMS, PROFESSIONAL LAND SURVEYORS
104 A WEST MAIN STREET, WAUNAKEE, WISCONSIN, 53597 PHONE: 608-255-5705

Located in all of the SW 1/4 of the SW 1/4, part of the NW 1/4 of the SW 1/4 and part of the SW 1/4 of the NW 1/4 all in Section 25, T6N, R7E, Town of Springdale, Dane County, Wisconsin.



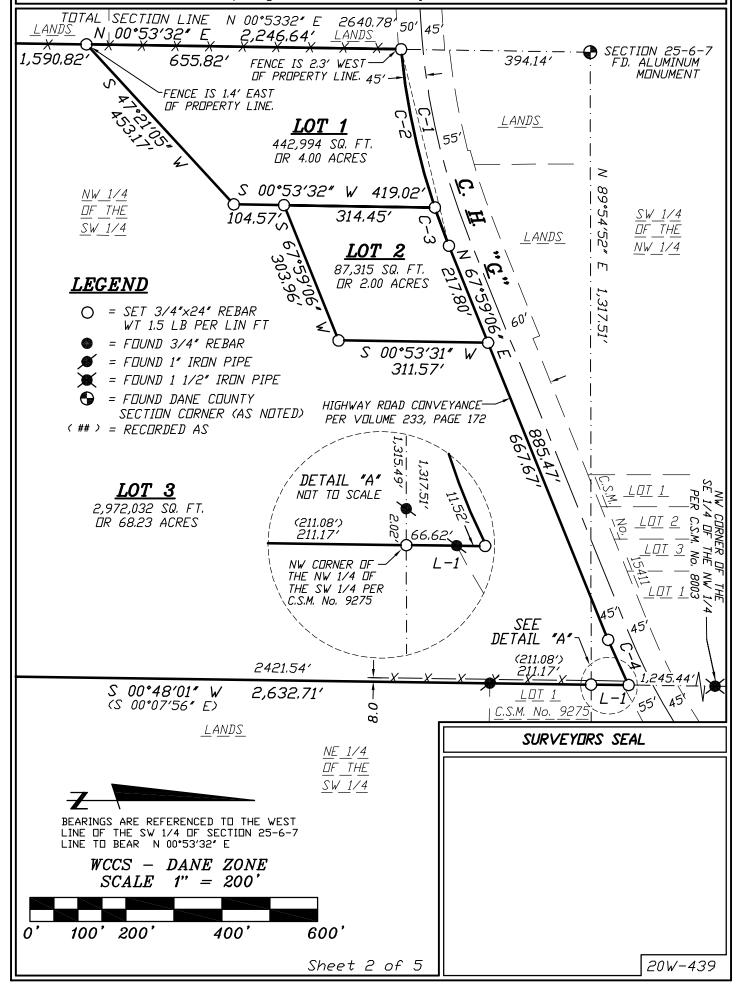


CERTIFIED SURVEY MAP

WILLIAMSON SURVEYING AND ASSOCIATES, LLC

NDA T. PRIEVE & CHRIS W. ADAMS, PROFESSIONAL LAND SURVEYORS 104 A WEST MAIN STREET, WAUNAKEE, WISCONSIN, 53597 PHONE: 608-255-5705

Located in all of the SW 1/4 of the SW 1/4, part of the NW 1/4 of the SW 1/4 and part of the SW 1/4 of the NW 1/4 all in Section 25, T6N, R7E, Town of Springdale, Dane County, Wisconsin.





Legend

Depth to Water Table



