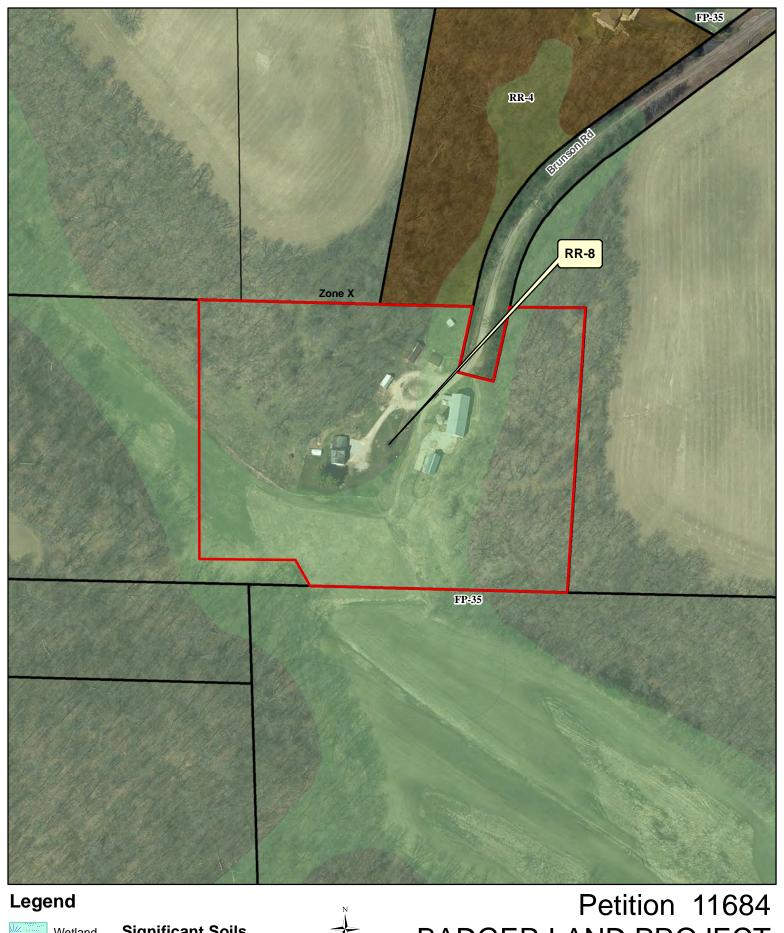
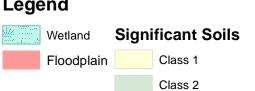
## **Dane County Rezone Petition**

Application Date	Petition Number
02/19/2021	
Public Hearing Date	DCPREZ-2021-11684
04/27/2021	

OWNER INFORMATION				AG	ENT INFORMATION		
OWNER NAME BADGER LAND PROJECT LLC C/O FILIP SANNA		PHONE (with Code) (608) 636	IT.	GENT NAME ALARCZYK LAND	SURVEYS	PHONE (with Code) [608] 527	
BILLING ADDRESS (Number & Street) PO Box 576				ADDRESS (Number & Street) 517 2ND AVE			
(City, State, Zip) New Glarus, WI 53574			(City, State, Zip) New Glarus, WI 53574				
E-MAIL ADDRESS filsanna@yahoo.com			E-MAIL ADDRESS bob@talarczysurveys.com				
ADDRESS/LOCATION 1			DRESS/LC	OCATION 2	ADDRESS/LO	CATION	V 3
ADDRESS OR LOCA	ADDRESS OR LOCATION OF REZONE		ADDRESS OR LOCATION OF REZONE		EZONE		
277 Brunson Road							
TOWNSHIP PRIMROSE	SECTION T	OWNSHIP		SECTION	TOWNSHIP	SECTI	ION
PARCEL NUMBE	RS INVOLVED	PARC	EL NUMBER	RS INVOLVED	PARCEL NUMBER	S INVOLV	ED
0507-352	-8560-8						
		RE	ASON FOR	RREZONE			
FROM DISTRICT:			TO DISTRICT:				ACRES
FP-35 Farmland Preservation District			RR-8 Rural Residential District			10.9	
C.S.M REQUIRED?	PLAT REQUIRED?		STRICTION JIRED?	INSPECTOR'S INITIALS	SIGNATURE:(Owner or	r Agent)	
☑ Yes ☐ No	Yes 🗹 No	Yes	☑ No	RWL1			
Applicant Initials Applicant Initials Applicant Initials		Applicant Initi	als		PRINT NAME:		
					DATE:		

Form Version 04.00.00







Petition 11684
BADGER LAND PROJECT
LLC c/o Filip Sanna



## **Dane County Department of Planning and Development**

**Zoning Division** Room 116, City-County Building 210 Martin Luther King Jr. Blvd. Madison, Wisconsin 53703 (608) 266-4266

Application	Fees
General:	\$395
Farmland Preservation:	\$495
Commercial:	\$545

## DETONIE ADDITION

			APPLICANT I	NFORMATION			
Property Ow	ner Name:	Badger Land Project LLC		Agent Name:	Robert Ta	alarczyk	
	mber & Street):			Address (Number & Street):	517 2nd A	Avenue	
Address (City	y, State, Zip):			Address (City, State, Zip):	New Glar	us, WI 53574	
Email Addres			com	Email Address:	bob@talarczyksurveys.com		
Phone#:				Phone#:	(608) 527-5216		
			PROPERTY IN	NFORMATION	1		
Tarronalistas	Primrose		Barrel Number (A)	050735385608			
Township:		Parcel Number		(s): 050735285608			
Section:	35	Pro	perty Address or Location:	277 Brunson Rd., Be	lleville, WI	53508	
			REZONE D	ESCRIPTION			
Reason for	the request. Ir			ailed explanation of the rez or lots to be created, and a	ny other	Is this application being submitted to correct a violation?	
request. Ind relevant inf he existir emainder	formation. For ng buildings of the parce	more significant deve are being split off I will be joined wit	lopment proposals, attach from the remainder of	additional pages as needed the parcel in order to c 35295008 to the South	reate a re		
request. Ind relevant inf The existir emainder	formation. For ng buildings of the parce	more significant deve are being split off I will be joined wit ftless Area Land (	from the remainder of h parcel number 0507 Conservancy, Inc.	the parcel in order to o	reate a re	sidential lot. The	
request. Ind relevant inf he existir emainder	formation. For ng buildings of the parce art of the Dri	more significant deve are being split off I will be joined wit ftless Area Land (	from the remainder of h parcel number 0507 Conservancy, Inc.	the parcel in order to c 35295008 to the South	reate a re	sidential lot. The remainder parcel will	
request. Ind relevant inf The existir emainder	formation. For ng buildings of the parce art of the Dri	more significant deve are being split off I will be joined wit ftless Area Land ( Zoning ct(s)	from the remainder of h parcel number 0507 Conservancy, Inc.	the parcel in order to dispense to the South	reate a re	sidential lot. The remainder parcel will	

Department staff to access the property if necessary to collect information as part of the review of this application. Any

agent signing below verifies that he/she has the consent of the owner to file the application.

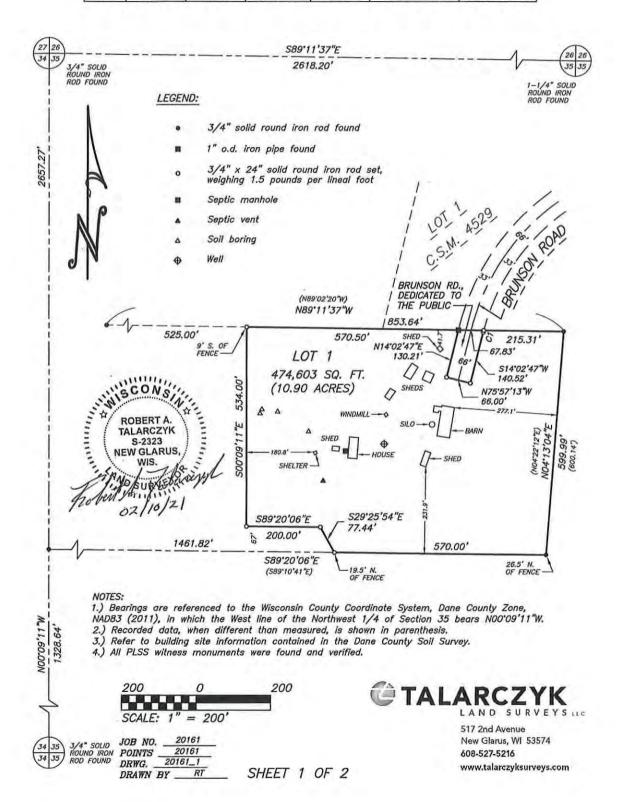
Owner/Agent Signature\_

ADDITIONAL FEES MAY APPLY. CONTACT DANE COUNTY ZONING AT 608-266-4266 FOR MORE INFORMATION.

## CERTIFIED SURVEY MAP NO.

Part of the Northeast and Northwest 1/4s of the Northwest 1/4 of Section 35, Town 5 North, Range 7 East, Town of Primrose, Dane County, Wisconsin.

CURVE	RADIUS	ARC	DELTA	CHORD	CHORD BEARING	TAN.BEARING-IN
CI	567.00'	5.22'	0'31'40"	5.22'	S14'18'37"W	S14'34'27"W



CERTIFIED SUI	RVEY MAP NO.
Town of Primrose, Dane County, Wisconsin, bounded an Commencing at the West 1/4 corner of said Section of the North 1/2 of the Northwest 1/4 of Section 35, 1461.82' to the NO4*13'04'E. 599.99': thence N89'11'37'W. 853.64': th	e Northwest 1/4 of Section 35, Town 5 North, Range 7 East, and described as follows: 35; thence N00'09'11"W, 1328.64' to the Southwest corner 5; thence S89'20'06"E along the South line of the North 1/2 point of beginning; thence S89'20'06"E, 570.00'; thence nence S00'09'11"E, 534.00'; thence S89'20'06"E, 200.00'; subject to a public road right of way as shown and to any
I hereby certify that this survey is in compliance with surveyed, monumented, and mapped the lands describ thereof in accordance with the information provided.	Chap. 236.34 of the Wis. Statutes, and that I have ed hereon, and that this map is a correct representation
February 10, 2021	Robert A. Valarent
caused the land described on this Certified Survey Ma represented hereon. Badaer Land Project, LLC does fu	company, as owner, does hereby certify that said company up to be surveyed, divided, mapped and dedicated as urther certify that this map is required by s.236.10 or county Code of Ordinances, to be submitted to the following
WITNESS the hand and seal of said owner this	day of, 20In presence of:
	mond Ryan Kubly, Managing Director ger Land Project, LLC
STATE OF WISCONSIN) COUNTY) SS  Personally came before me this day of	, 20, the above named Raymond Ryan liability company, to me known to be the same person who
ROBERT A. TALARCZYK S-2323 NEW GLARUS, WIS.  TOWNSHIP APPROVAL: This Certified Survey Map and the state of th	My commission expires
TOWNSHIP APPROVAL: This Certified Survey Map and t this day of, 20	the public dedication shown hereon is approved for recording _ by the Town of Primrose.
	Town Clerk
COUNTY APPROVAL: Approved for recording per Dane , by	County Zoning and Land Regulation Committee action of
	Authorized Representative
REGISTER OF DEEDS CERTIFICATE: Received for recordo'clockM., and recorded in Vol	
	Register of Deeds

PREPARED FOR: Filip Sanna P.O. Box 576 New Glarus, WI 53574 (608) 636–6222 TALARCZYK

517 2nd Avenue New Glarus, WI 53574 608-527-5216 www.talarczyksurveys.com

JOB NO. 20161
POINTS 20161
DRWG, 20161\_1
DRAWN BY RT

SHEET 2 OF 2