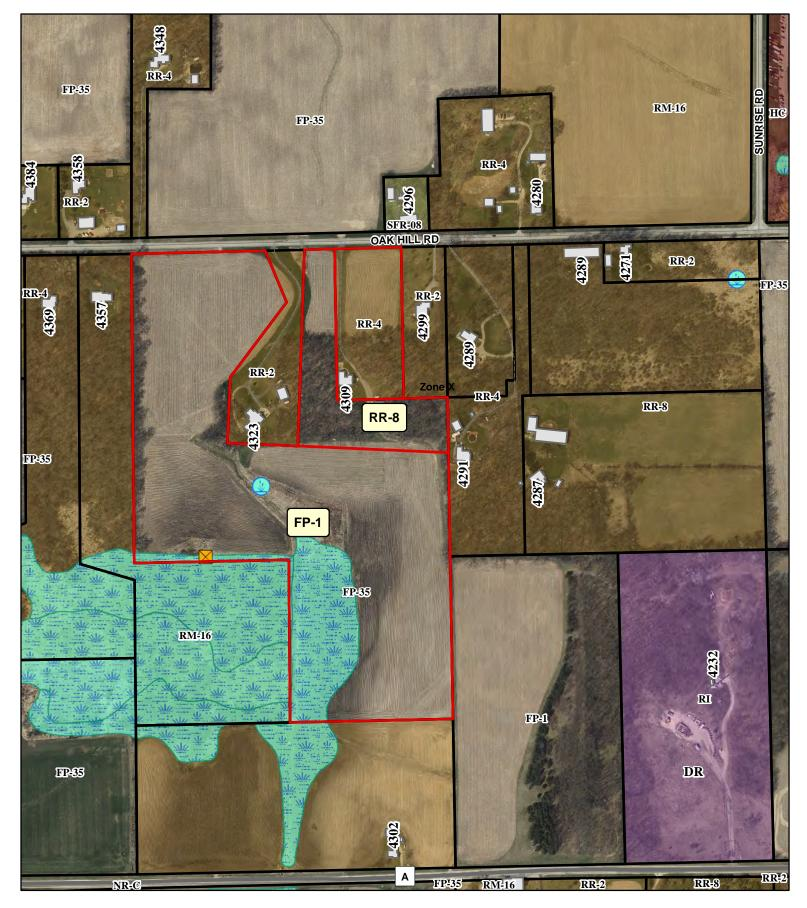
## **Dane County Rezone Petition**

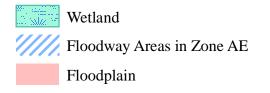
ОИ	NER INFORMATIO	N		AG	ENT INFORMATION	V
OWNER NAME RICHARDSON JT IRREV LIVING TRUST		PHONE (with Code) (608) 345	- 0400 W	WILLIAMSON SURVEYING & ASSOC. Code		PHONE (with Area Code) (608) 255-5705
BILLING ADDRESS (Numbe				ODRESS (Number & Street) 04A W. MAIN ST.	)	
(City, State, Zip) MIDDLETON, WI 53	562			ity, State, Zip) /aunakee, WI 5359	7	
E-MAIL ADDRESS bob@atomicofmadis	son.com			MAIL ADDRESS hris@williamsonsur	veying.com	
ADDRESS/L	OCATION 1	AD	DRESS/LC	OCATION 2	ADDRESS/L	OCATION 3
ADDRESS OR LOCATION OF REZONE ADD			ESS OR LOCATION OF REZONE ADDRESS OR LOC			TION OF REZONE
4309 Oak Hill Rd						
TOWNSHIP RUTLAND	SECTION T	OWNSHIP		SECTION	TOWNSHIP	SECTION
PARCEL NUMBE	RS INVOLVED	PAR	CEL NUMBER	S INVOLVED	PARCEL NUMBE	RS INVOLVED
0510-171-8530-0			0510-171-8	3601-0	0510-171-	-9001-0
		RE	EASON FOR	REZONE		
FROM DISTRICT:				TO DIS		ACRES
RR-4 Rural Residential District			RR-8 Rura	4.27		
FP-35 Farmland Preservation District			RR-8 Rura	5.08		
FP-35 Farmland Preservation District			FP-1 Farmland Preservation District			34.34
C.S.M REQUIRED?	PLAT REQUIRED?		STRICTION JIRED?	INSPECTOR'S INITIALS	SIGNATURE:(Owner	or Agent)
☑ Yes ☐ No	Yes 🗹 No	Yes	☑ No	RUH1		
Applicant Initials	Applicant Initials	Applicant Init	ials		PRINT NAME:	
COMMENTS: CSM EXTRATERRITORIA	IS SUBJECT TO VIL AL JURISDICTION.	LAGE OF	OREGON			
					DATE:	

Form Version 04.00.00



Feet

# **REZONE 11994**





# Dane County Department of Planning and Development

Zoning Division Room 116, City-County Building 210 Martin Luther King Jr. Blvd. Madison, Wisconsin 53703 (608) 266-4266

Application	Fees
General:	\$395
Farmland Preservation:	\$495
Commercial:	\$545

PERMIT FEES DOUBLE FOR VIOLATIONS.

# REZONE APPLICATION

Address (Number & Street): 8 Address (City, State, Zip): n Email Address: b Phone#: 6  Township: Rutland Section: 17  Reason for the request. In trequest. Include both currer relevant information. For m	Parcel Number(s):  Property Address or Location:  REZONE DI  the space below, please provide a brief but deta		104A W. M Waunakee chris@will 608-255-5	e, WI 53597 iamsonsurveying.com 705
Address (City, State, Zip): n Email Address: b Phone#: 6  Township: Rutland Section: 17  Reason for the request. In t request. Include both currer relevant information. For m	middleton, wi 53562 bob@atomicofmadison.com 608-345-6423  PROPERTY IN  Parcel Number(s):  Property Address or Location:  REZONE DI  the space below, please provide a brief but deta	Address (City, State, Zip): Email Address: Phone#:  NFORMATION  0510-171-8530-0, 86  4309 Oak Hill Rd	Waunakee chris@will 608-255-5	e, WI 53597 iamsonsurveying.com 705
Email Address: b Phone#: 6  Township: Rutland Section: 17  Reason for the request. In t request. Include both currer relevant information. For m	bob@atomicofmadison.com 608-345-6423  PROPERTY IN  Parcel Number(s):  Property Address or Location:  REZONE DI  the space below, please provide a brief but deta	Email Address: Phone#:  NFORMATION  0510-171-8530-0, 86  4309 Oak Hill Rd	chris@will 608-255-5	iamsonsurveying.com 705
Phone#: 6  Township: Rutland  Section: 17  Reason for the request. In trequest. Include both currer relevant information. For m	PROPERTY IN  Parcel Number(s):  Property Address or Location:  REZONE DI  the space below, please provide a brief but deta	Phone#:  NFORMATION  0510-171-8530-0, 86  4309 Oak Hill Rd	608-255-5	705
Township: Rutland  Section: 17  Reason for the request. In trequest. Include both currer relevant information. For m	PROPERTY IN  Parcel Number(s):  Property Address or Location:  REZONE DI  the space below, please provide a brief but deta	NFORMATION 0510-171-8530-0, 86 4309 Oak Hill Rd		
Section: 17  Reason for the request. In t request. Include both currer relevant information. For m	Parcel Number(s):  Property Address or Location:  REZONE DI  the space below, please provide a brief but deta	: 0510-171-8530-0, 86 : 4309 Oak Hill Rd	01-0, 9001-	0, 9560-8
Section: 17  Reason for the request. In t request. Include both currer relevant information. For m	Property Address or Location:  REZONE DI  the space below, please provide a brief but deta	4309 Oak Hill Rd	01-0, 9001-	0, 9560-8
Reason for the request. In t request. Include both currer relevant information. For m	REZONE DI			
request. Include both currer relevant information. For m	the space below, please provide a brief but deta	ESCRIPTION		
request. Include both currer relevant information. For m				
EXISTING HOUSE LOT	ent and proposed land uses, number of parcels of nore significant development proposals, attach HAVE MOVED OUT OF THIS HOUSE T ALONG WITH THE ADDITIONAL WO TOWNS AROUND THIS SITE. THIS R	or lots to be created, and a additional pages as needed AND HAVE AN INTER	ny other d.  RESTED BU	AND THAT THE
LANDS. THE REZONE  LAND TOGETHER INT  Existing Z		V CERTIFIED SURVE  RCEL AND ONE 34.3  Opposed Zoning	Y MAP TO	COMBINE THE PIECES OF
			1.27	
LAND TOGETHER INT	Zoning Proct(s) -4 35	RCEL AND ONE 34.3		G PARCEL.

and understand that submittal of false or incorrect information may be grounds for denial. Permission is hereby granted for Department staff to access the property if necessary to collect information as part of the review of this application. Any agent signing below verifies that he/she has the consent of the owner to file the application.

I certify by my signature that all information provided with this application is true and correct to the best of my knowledge

Owner/Agent Signature

Date 10-17-2023

ADDITIONAL FEES MAY APPLY. CONTACT DANE COUNTY ZONING AT 608-266-4266 FOR MORE INFORMATION.

#### WILLIAMSON SURVEYING AND ASSOCIATES, LLC NOA T. PRIEVE // CHRIS W. ADAMS // NEIL F. BORTZ, PROFESSIONAL LAND SURVEYORS 104 A WEST MAIN STREET, WAUNAKEE, WISCONSIN, 53597 PHONE: 608-255-5705 **SCALE** 1" = 300'PREPARED FOR: 900' 150' 300' 600' RICHARDSON JOINT IRREVOCABLE LIVING TR 8301 OLD SAUK RD #1 MIDDLETON, WI 53562 NORTHEAST SEC. 17. TSN, COR. RIOE COR, RIDE TOTAL SECTION LINE = N 88°35'25" E 2615.01 HI166.04 120.10 S 01.25,36, E œβ \$ 22.34.15, E 2 2 9 0 SECTION 25" E 00\*56/51" BEARINGS ARE REFERENCED TO THE 0 $|_{\text{N}}|_{\text{L}}$ $\mathbb{F}_{\Gamma}$ $\nabla$ ŭ 9 PF 35/ 7 01 M 18341 74.8 \$ 88°35′25″ W 40 FP-35 TO ŘR-8 岁z E 10 00°56′51′ 230,83 $\frac{L}{S} \frac{Q}{M}$ THE BEAR 00°32′46″ AREA = 5.08 ACRES OR 4 221,212 SQ. FT. $\sim$ 누모 629,06/ 629.06 S 87°27′15" E NORTH LINE T $O|_{\overline{M}}$ 00\*56'51" $|_{\Sigma_{|}}$ FP-35 TO FP-1/ AREA = 34.34 ACRES OR 1,496,021 SQ. FT. ∕643.50° S 88°46'43" W Ø/5/ 00\*56/54" 27 \$\bar{\pi\_{\alpha}} 00\*31'53" 9/4/ $\Rightarrow_{\mathcal{K}_{j}}$ S S 88°47′24"

 $\underline{C} \quad \underline{S} \quad \underline{\underline{L}} \quad \underline{0} \quad \underline{\underline{T}} \quad \underline{0} \quad \underline{\underline{1}} \quad \underline{0} \quad \underline{5} \quad \underline{4}$ 

23W-408

## **PRELIMINARY**

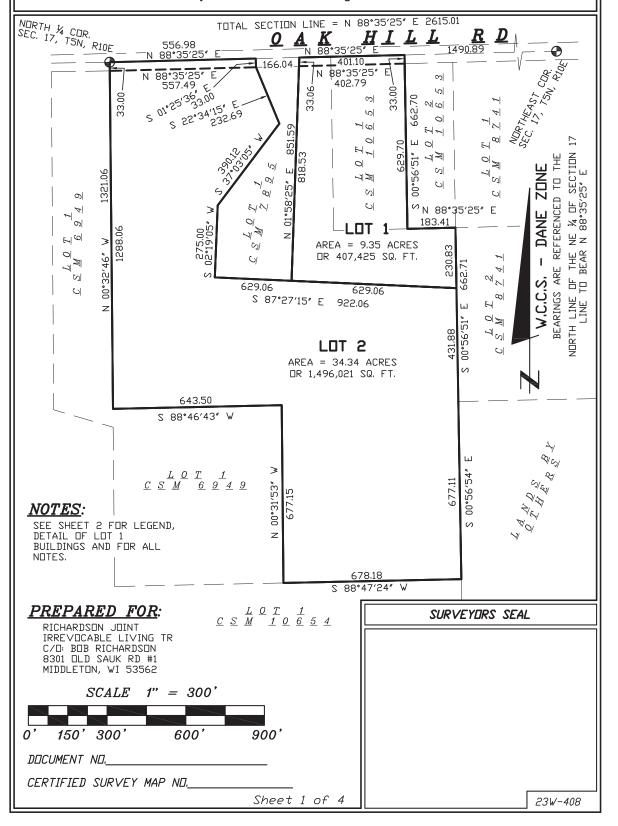


# CERTIFIED SURVEY MAP

WILLIAMSON SURVEYING AND ASSOCIATES, LLC

NDA T. PRIEVE // CHRIS W. ADAMS // NEIL F. BORTZ, PROFESSIONAL LAND SURVEYORS
104 A WEST MAIN STREET, WAUNAKEE, WISCONSIN, 53597 PHONE: 608-255-5705

Located in the NW & SW ¼'s of the NE ¼ of Section 17, T5N, R10E, Town of Rutland, Dane County, Wisconsin. Including all of Lot 1, C.S.M. No. 11291.



### **FP-35 TO FP-1**

A parcel of land located in the NW & SW ¼'s of the NE ¼ of Section 17, T5N, R10E, in the Town of Rutland, Dane County, Wisconsin being more particularly described as follows:

Beginning at the North ¼ corner of said Section 17; thence N 88°35′25″ E along the north line of said section, 556.98 feet; thence S 01°25′36″ E, 33.00 feet; thence S 22°34′15″ E, 232.69 feet; thence S 37°03′05″ W, 390.12 feet; thence S 02°19′05″ W, 275.00 feet; thence S 87°27′15″ E, 922.06 feet; thence S 00°56′51″ E, 431.88 feet; thence S 00°56′54″ E, 677.11 feet; thence S 88°47′24″ W, 678.18 feet; thence N 00°31′53″ W, 677.15 feet; thence S 88°46′43″ W, 643.50 feet; thence N 00°32′46″ W, 1321.06 feet to the point of beginning. This description contains 34.34 acres and is subject to a road right of way of 33.00 feet over the most northerly part thereof.

## **FP-35 TO RR-8**

A parcel of land located in the NW ¼ of the NE ¼ of Section 17, T5N, R10E, in the Town of Rutland, Dane County, Wisconsin being more particularly described as follows:

Commencing at the North ¼ corner of said Section 17; thence N 88°35′25″ E along the north line of said section, 723.02 feet to the point of beginning.

Thence continue N 88°35′25″ E, 120.10 feet; thence S 00°56′51″ E, 662.70 feet; thence N 88°35′25″ E, 464.41 feet; thence S 00°56′51″ E, 230.83 feet; thence N 87°27′15″ W, 629.06 feet; thence N 01°58′25″ E, 851.59 feet to the point of beginning. This description contains 5.08 acres and is subject to a road right of way of 33.00 feet over the most northerly part thereof.

#### RR-4 TO RR-8

Lot 1, Certified Survey Map No. 11291, recorded in Vol. 68, on pages 167-168 as Doc. 4009307, located in the NW ¼ of the NE ¼ of Section 17, T5N, R10E, in the Town of Rutland, Dane County, Wisconsin being more particularly described as follows:

Commencing at the North ¼ corner of said Section 17; thence N 88°35′25″ E along the north line of said section, 843.12 feet to the point of beginning.

Thence continue N 88°35′25″ E, 281.00 feet; thence S 00°56′51″ E, 662.70 feet; thence S 88°35′25″ W, 281.00 feet; thence N 00°56′51″ W, 662.70 feet to the point of beginning. This description contains 4.27 acres and is subject to a road right of way of 33.00 feet over the most northerly part thereof.