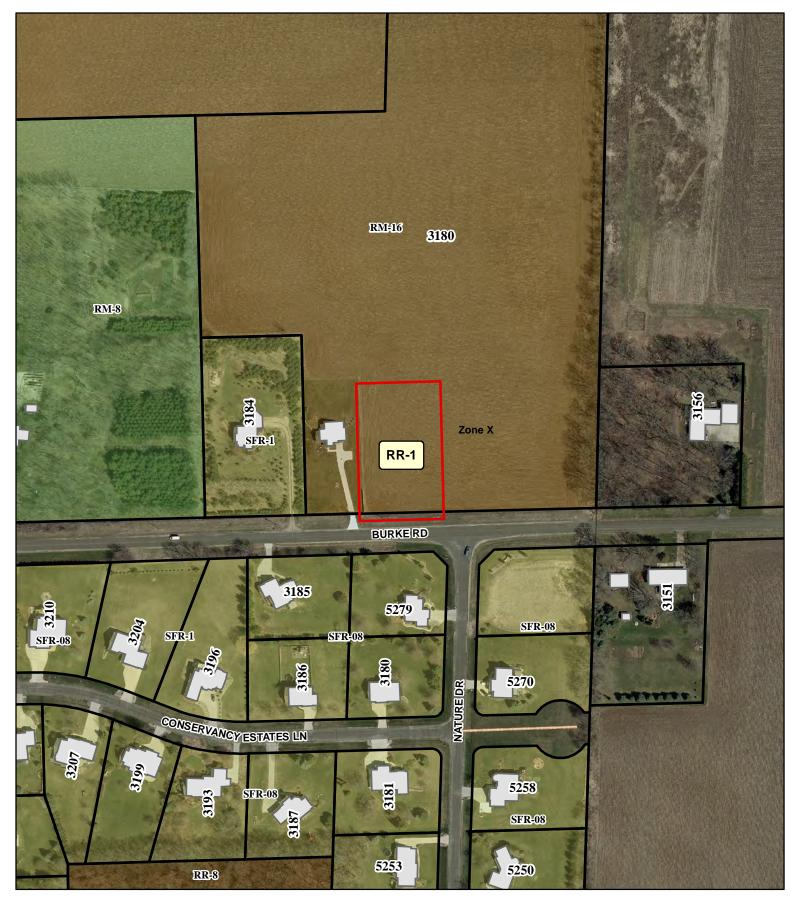
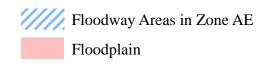

Dono Count			1					
Dane County Rezone Petition				Application Date Petition Number				
	5			10/02/2023				
				Public Hearing Date	DCPREZ-2023-11	990		
				12/19/2023				
OV	VNER INFORMATIC)N		AG	GENT INFORMATION			
OWNER NAME		PHONE (with	Area A	GENT NAME	PHONE (with Area		
SANDRA L JENSEN	N	Code)		TACEE JENSEN	Code)			
					(920) 9	88-3415		
BILLING ADDRESS (Numbe	er & Street)			ADDRESS (Number & Street)				
3180 BURKE RD				2538 LEOPOLD WAY				
(City, State, Zip)				(City, State, Zip)				
SUN PRAIRIE, WI 53590			S	Sun Prairie, WI 53590				
E-MAIL ADDRESS				MAIL ADDRESS				
			7	011new@gmail.co	m			
ADDRESS/L	OCATION 1	AD	DRESS/LC	S/LOCATION 2 ADDRESS/LOCATION 3				
ADDRESS OR LOCA	TION OF REZONE	ADDRESS OR LOCATION OF REZONE		ION OF REZONE	ADDRESS OR LOCATION OF	REZONE		
3180 Burke Rd								
TOWNSHIP	SECTION 1	OWNSHIP		SECTION	TOWNSHIP SEC	CTION		
BURKE	24							
PARCEL NUMBE	RS INVOLVED	PAR			PARCEL NUMBERS INVO	LVED		
	0915.0				A			
0810-244	-9012-0							
0810-244	-9615-0	DI	EASON EOE	PEZONE				
		R	EASON FOR	REZONE				
0810-244 CREATING ONE RE		RE	EASON FOR	REZONE				
		RE	EASON FOR	REZONE				
		RE	EASON FOF	REZONE				
		RE	EASON FOF	REZONE				
		RE	EASON FOR	REZONE				
		RE	EASON FOR	REZONE				
		RE	EASON FOR	REZONE				
CREATING ONE RE	ESIDENTIAL LOT	RE	EASON FOR		STRICT:	ACRES		
CREATING ONE RE	ESIDENTIAL LOT	RE		TO DIS	STRICT:	ACRES		
CREATING ONE RE	ESIDENTIAL LOT	R				ACRES 1.157		
CREATING ONE RE	ESIDENTIAL LOT		RR-1 Rura	דס סז al Residential Distri	ct	1.157		
CREATING ONE RE	ESIDENTIAL LOT	DEED RES	RR-1 Rura	TO DIS al Residential Distri INSPECTOR'S		1.157		
CREATING ONE RE	ESIDENTIAL LOT	DEED RES	RR-1 Rura	דס סז al Residential Distri	ct	1.157		
CREATING ONE RE	ESIDENTIAL LOT	DEED RES	RR-1 Rura	TO DIS al Residential Distri INSPECTOR'S	ct	1.157		
CREATING ONE RE FR RM-16 Rural Mixed- C.S.M REQUIRED?	ESIDENTIAL LOT	DEED RES REQU	RR-1 Rura STRICTION JIRED?	TO DIS al Residential Distri INSPECTOR'S	ct	1.157		
CREATING ONE RE FR RM-16 Rural Mixed- C.S.M REQUIRED?	ESIDENTIAL LOT	DEED RES REQU	RR-1 Rura STRICTION JIRED?	TO DIS al Residential Distri INSPECTOR'S INITIALS	ct	1.157		
CREATING ONE RE CREATING REPOILS A R	ESIDENTIAL LOT COM DISTRICT: Use District PLAT REQUIRED? Yes INO	DEED RES REQU	RR-1 Rura STRICTION JIRED?	TO DIS al Residential Distri INSPECTOR'S INITIALS RUH1	SIGNATURE:(Owner or Agent	1.157		
CREATING ONE RE COMMENTS: LAND	ESIDENTIAL LOT COM DISTRICT: Use District PLAT REQUIRED? Yes INO Applicant Initials	DEED RES REQU Yes Applicant Init	RR-1 Rura STRICTION JIRED?	TO DIS al Residential Distri INSPECTOR'S INITIALS RUH1	SIGNATURE:(Owner or Agent	1.157		
CREATING ONE RE COMMENTS: LAND	ESIDENTIAL LOT COM DISTRICT: Use District PLAT REQUIRED? Yes INO Applicant Initials D DIVISION SUBJEC	DEED RES REQU Yes Applicant Init	RR-1 Rura STRICTION JIRED?	TO DIS al Residential Distri INSPECTOR'S INITIALS RUH1	SIGNATURE:(Owner or Agent PRINT NAME: R	1.157		
CREATING ONE RE COMMENTS: LAND	ESIDENTIAL LOT COM DISTRICT: Use District PLAT REQUIRED? Yes INO Applicant Initials D DIVISION SUBJEC	DEED RES REQU Yes Applicant Init	RR-1 Rura STRICTION JIRED?	TO DIS al Residential Distri INSPECTOR'S INITIALS RUH1	SIGNATURE:(Owner or Agent	1.157		
CREATING ONE RE COMMENTS: LAND	ESIDENTIAL LOT COM DISTRICT: Use District PLAT REQUIRED? Yes INO Applicant Initials D DIVISION SUBJEC	DEED RES REQU Yes Applicant Init	RR-1 Rura STRICTION JIRED?	TO DIS al Residential Distri INSPECTOR'S INITIALS RUH1	SIGNATURE:(Owner or Agent PRINT NAME: R	1.157		
CREATING ONE RE COMMENTS: LAND	ESIDENTIAL LOT COM DISTRICT: Use District PLAT REQUIRED? Yes INO Applicant Initials D DIVISION SUBJEC	DEED RES REQU Yes Applicant Init	RR-1 Rura STRICTION JIRED?	TO DIS al Residential Distri INSPECTOR'S INITIALS RUH1	SIGNATURE:(Owner or Agent PRINT NAME: R	1.157		

Form Version 04.00.00



REZONE 11990



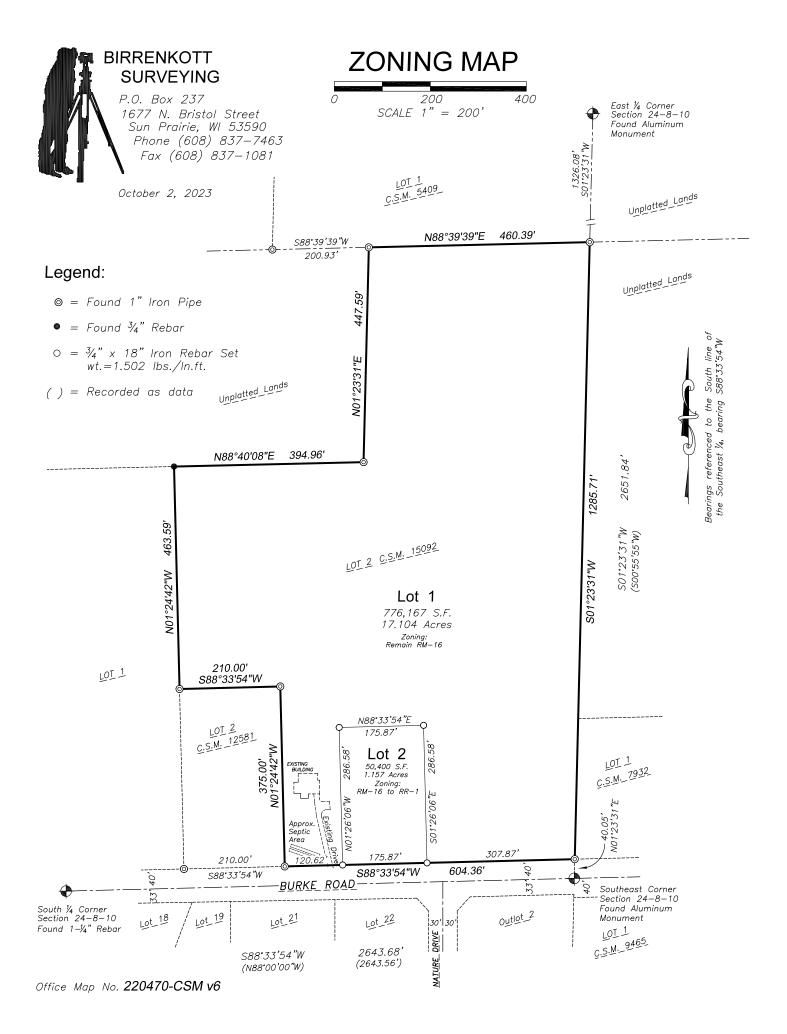


S ANSCO	NSIT	Dane County Department of Planning and Develop Zoning Division Room 116, City-County Building 210 Martin Luther King Jr. Blvd. Madison, Wisconsin 53703 (608) 266-4266	Farn • Pi • A	General: nland Preservat Commercial: ERMIT FEES DOUB DDITIONAL FEES M	Application Fees \$395 ton: \$495 \$545 LE FOR VIOLATIONS. MAY APPLY. CONTACT DANE COUNTY 54266 FOR MORE INFORMATION.	
		REZONE A	PPLICATION			
		APPLICANT I	NFORMATION			
Property Owner Name: Sandra L. Jensen		Sandra L. Jensen	Agent Name: Sta		acee Jensen	
Address (Nur	mber & Street):	3180 Burke Road	Address (Number & Street): 2538		38 Leopold Way	
Address (City	, State, Zip):	Sun Prairie, WI 53590			Sun Prairie, WI 53590	
Email Addres	s:		Email Address:		7011new@gmail.com 920-988-3415	
Phone#:			Phone#:			
		PROPERTY II	NFORMATION			
Township:	Burke	Parcel Number(s):	0810-244-9815-0			
Section:	24	Property Address or Location:	3180 Burke Road			
		DEZONE D	ESCRIPTION			
request. Inc relevant inf	lude both curre ormation. For r ntent to split	the space below, please provide a brief but det ent and proposed land uses, number of parcels nore significant development proposals, attach off a buildable parcel to provide a lot fo	or lots to be created, and additional pages as need	l any other led.	Is this application being submitted to correct a violation Yes No e on almost-80-year-old	
Existing Zoning District(s)			Proposed Zoning District(s)		Acres	
	RM-16		RR-1		1.157	
	RM					

proposed property of zoning commercial development con	application Application fee (non- refundable), payable to the Dane County Treasurer
--	--

I certify by my signature that all information provided with this application is true and correct to the best of my knowledge and understand that submittal of false or incorrect information may be grounds for denial. Permission is hereby granted for Department staff to access the property if necessary to collect information as part of the review of this application. Any agent signing below verifies that he/she has the consent of the owner to file the application.

Owner/Agent Signature Mark A. Pymanen FOR STACEE JENSEN Date 10/2/23



Zoning Description (RM-16 to RR-1):

Part of Lot 2, Certified Survey Map No. 15092, recorded in Volume 106 of Certified Survey Maps of Dane County on Pages 336-338 as Document No. 5478811, located in the Southeast ¹/₄ of the Southeast ¹/₄, Section 24, T8N, R10E, Town of Burke, Dane County, Wisconsin, described as follows:

Commencing at the Southeast Corner of said Section 24; thence N01°23'31"E, 40.05 feet to the North right-of-way line of Burke Road; thence S88°33'54"W, 307.87 feet along said right-of-way line to the point of beginning; thence continuing along said right-of-way line S88°33'54"W, 175.87 feet; thence N01°26'06"W, 286.58 feet; thence N88°33'54"E, 175.87 feet; thence S01°26'06"E, 286.58 feet to said right-of-way line and the point of beginning; Containing 50,400 square feet, or 1.157 acres.