Dane County Rezone Petition

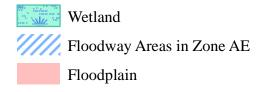
Application Date	Petition Number
09/25/2023	
Public Hearing Date	DCPREZ-2023-11989
11/28/2023	

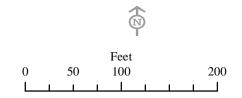
OV	VNER INFORMATIO	N		A	GENT INFORMATIO	N
OWNER NAME JOSEPH AND ELIZ SEMERLING	ABETH	PHONE (with Code) (773) 750	lv	GENT NAME VISCONSIN MAPF	PING	PHONE (with Area Code) (608) 764-5602
BILLING ADDRESS (Number 1424 W GEORGE S				DDRESS (Number & Stre 06 WEST QUARR		
(City, State, Zip) CHICAGO, IL 60657	7			City, State, Zip) DEERFIELD, WI 53	3531	
E-MAIL ADDRESS josemerling@aol.co	 m			-MAIL ADDRESS vismapping@charter	net / info@kegonsasar	nitarydistrict.com
ADDRESS/L	OCATION 1	AD	DRESS/LC	DCATION 2	ADDRESS/L	OCATION 3
ADDRESS OR LOCA	TION OF REZONE	ADDRES	S OR LOCAT	ION OF REZONE	ADDRESS OR LOCA	TION OF REZONE
2230 &2240 US Hwy	y 51					
TOWNSHIP DUNN	SECTION T	OWNSHIP		SECTION	TOWNSHIP	SECTION
PARCEL NUMBE	RS INVOLVED	PAR	CEL NUMBER	RS INVOLVED	PARCEL NUMBE	ERS INVOLVED
0610-233	-8112-0		0610-233-	8101-0		
		RE	EASON FOR	R REZONE		
FR	OM DISTRICT:			TO DI	STRICT:	ACRES
RR-2 Rural Residen	tial District		SFR-08 S	ingle Family Resid	lential District	0.21
RR-2 Rural Residen	tial District		RR-1 Rura	al Residential Disti	rict	1.83
C.S.M REQUIRED?	PLAT REQUIRED?		STRICTION JIRED?	INSPECTOR'S INITIALS	SIGNATURE:(Owner	or Agent)
☑ Yes ☐ No	Yes 🗹 No	Yes	☑ No	RWL1		
Applicant Initials	Applicant Initials	Applicant Initi	ials		PRINT NAME:	
					DATE:	

Form Version 04.00.00



REZONE 11989







Dane County Department of Planning and Development

Zoning Division Room 116, City-County Building 210 Martin Luther King Jr. Blvd. Madison, Wisconsin 53703 (608) 266-4266

Application	Fees
General:	\$395
Farmland Preservation:	\$495
Commercial:	\$545

PERMIT FEES DOUBLE FOR VIOLATIONS

 ADDITIONAL FEES MAY APPLY, CONTACT DANE COUNTY ZONING AT 608-266-4266 FOR MORE INFORMATION.

REZONE APPLICATION

			APPLICAN	IT INFORM	TATION		
Property Ow	ner Name:	Joseph and Eliz	abeth Semerling	Agent N	ame:	Applicant	
Address (Nur	mber & Street):	1424 West Geo	ge Street	Address	(Number & Street):		
Address (City	, State, Zip):	Chicago, Illinois	60657	Address	(City, State, Zip):		
Email Addres	mail Address: Josemerling@aol.com		ol.com	Email Ad	ddress:		
Phone#: 773-750-0393			Phone#:				
			PROPERT	Y INFORM	ATION		
Fownship:	Dunn		Parcel Numbe	r(s): 06-232	-7007-0		
Section:	23	Pi	operty Address or Locat	ion: 2230 U	JS 51 Stoughto	n, WI. 5358	39
			REZON	E DESCRIP	TION		
request. Inc	clude both curr	rent and proposed I	lease provide a brief but and uses, number of parc relopment proposals, att	cels or lots to	be created, and a	ny other	Is this application being submitted to correct a violation? Yes No
	nal parcels a	are being created ontemplated.		•			
lo addition	nal parcels a	are being created		Proposed Zo	oning		Acres
lo addition	nal parcels a e of use is co Existing Distr	are being created ontemplated. g Zoning ict(s)		Proposed Zo District(s)		
lo addition	nal parcels a e of use is co Existing Distr	are being created ontemplated.		Proposed Zo	s)		Acres 0.65

and understand that submittal of false or incorrect information may be grounds for denial. Permission is hereby granted for Department staff to access the property if necessary to collect information as part of the review of this application. Any agent signing below verifies that he/she has the consent of the owner to file the application.

Owner/Agent Signature

Date

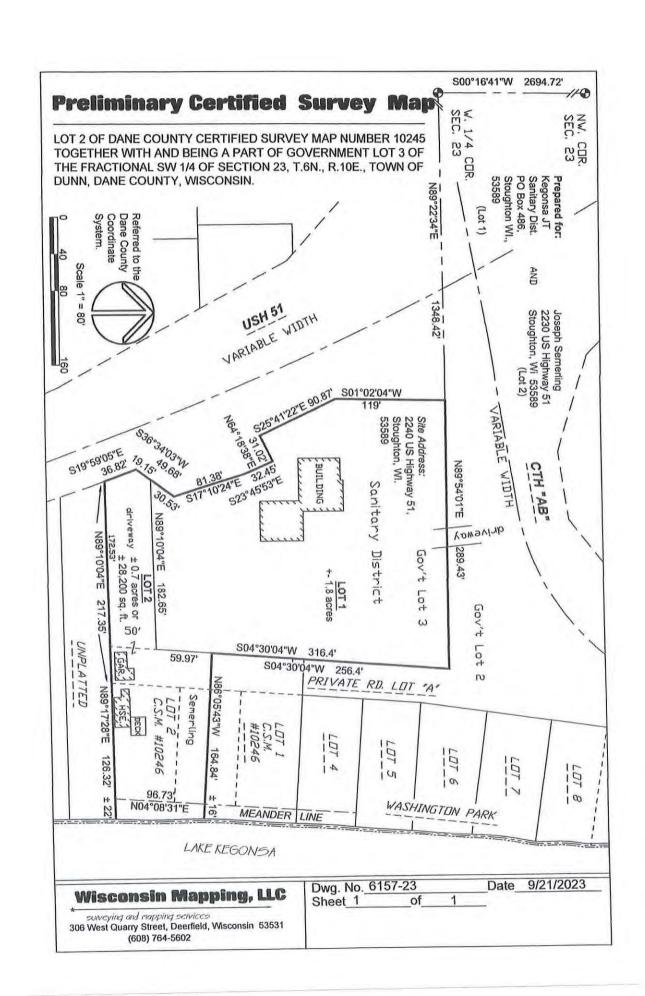
25-25





Zoning Map for Semerling / Kegonsa Sanitary District

0 50 100 200 Feet



Legal Descriptions

RR-2 to SFR-08 (Semerling)

Commencing at West quarter corner of said Section 23; thence N 89° 30' 18" East, 1642.37 feet along the North line of Government Lot 3 to the West line of road Lot "A", Washington Park; thence S 07° 04' 24" West, 29.89 feet along said West line; thence S 04° 13' 00" West, 292.81 feet along said West line to the point of beginning. Thence continuing S 04° 13' 00" West 50.00 feet to the Southeast corner of Parcel A; thence S 88° 55' 16' West, 223.09 feet to the centerline of USH 51; thence Northerly along said centerline on a curve to the left of radius 3819.72 feet, having a chord bearing N 24° 25' 10" West, 54.456 feet; thence N 88° 55' 16" East, 248.5 feet to the point of beginning.

RR-2 to RR-1 (Kegonsa Sanitary District)

Part of Government Lot 3, Section 23, Town of Dunn described as follows: Commencing at the west quarter comer of said Section 23; thence N89°00'54" East, along the North line of said Government Lot #3, 1307.12 feet to the point of beginning; thence continue N89°00'54" East, along said North line, 335.29 feet to the West line of Road A, Washington Park; thence S07°4 l '24" West, along said West line, 29. 89 feet; thence S04°10'38' West, along said West line, 292.81 feet; thence S88°52'54" West, 195.36 feet to the East right-of-way line of US Highway 51, thence N08°22'40" West, along said East right-of-way line, 72.42 feet; thence N26°04'02" West, along said East right-of-way line, 235.50 feet; thence N00°52'20" West, 36.52 feet to the point of beginning.