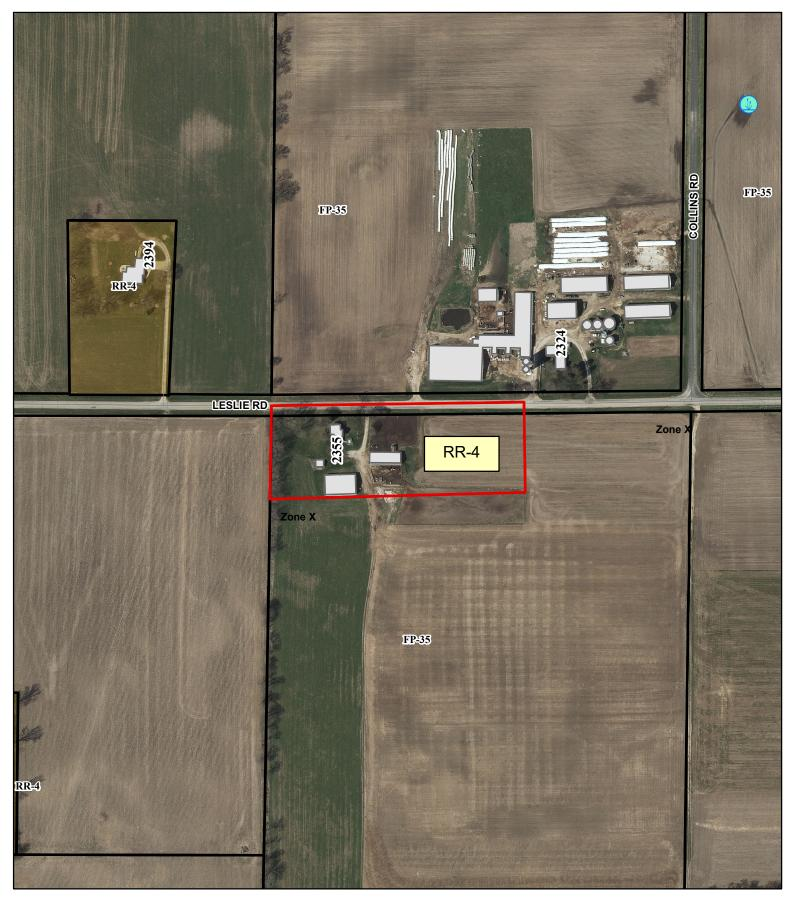
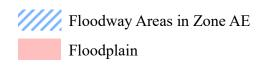

Dana Caunt		-1:1:]	Application Date	Petitio	n Number
Dane Count	y Rezone P	etition		07/21/2023		
			ľ	Public Hearing Date	DCPREZ-	2023-11975
			Ī	09/26/2023		
OV	VNER INFORMATIC	DN		AG	GENT INFORMATI	ON
OWNER NAME		PHONE (with		GENT NAME		PHONE (with Area
D&J ALME PARTNE	ERSHIP	^{Code)} (608) 334	1-2926 ^W	/ISCONSIN MAPP	PING LLC	^{Code)} (608) 764-5602
BILLING ADDRESS (Numbe 2324 LESLIE RD	er & Street)			DDRESS (Number & Stree 06 WEST QUARR		
(City, State, Zip) STOUGHTON, WI 53589			(City, State, Zip) Deerfield, WI 53531			
E-MAIL ADDRESS jlalme@litewire.net				MAIL ADDRESS	er.net	
ADDRESS/L	OCATION 1	AD	DRESS/LC	DCATION 2	ADDRESS	/LOCATION 3
ADDRESS OR LOCA	ADDRESS OR LOCATION OF REZONE ADDRESS OR LOC		S OR LOCAT	ION OF REZONE	ADDRESS OR LOCATION OF REZONE	
2355 Leslie Road						
TOWNSHIP DUNKIRK	SECTION 22	TOWNSHIP		SECTION	TOWNSHIP	SECTION
PARCEL NUMBE		PAR	CEL NUMBER	S INVOLVED	PARCEL NUN	BERS INVOLVED
0511-223	8-8500-7					
		RE	EASON FOR	REZONE		
SEPARATING EXIS	TING RESIDENCE	FROM FA	RMLAND			
	OM DISTRICT:				STRICT:	ACRES
FP-35 Farmland Pre	eservation District		RR-4 Rura	al Residential Distri	ict	
C.S.M REQUIRED?	PLAT REQUIRED?		STRICTION JIRED?	INSPECTOR'S INITIALS	SIGNATURE:(Owr	er or Agent)
🗹 Yes 🗌 No	🗌 Yes 🗹 No	Yes	🗹 No	RUH1		
Applicant Initials	Applicant Initials	Applicant Init	ials		PRINT NAME:	
COMMENTS: LAND		SUBJECT	TO CITY (OF STOUGHTON		
					DATE:	

Form Version 04.00.00



REZONE 11975

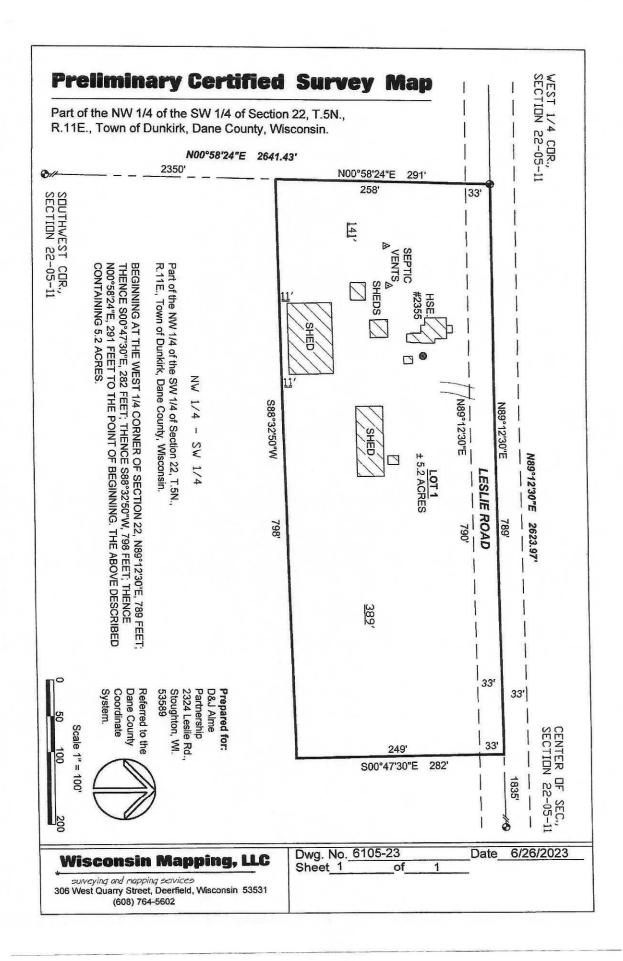


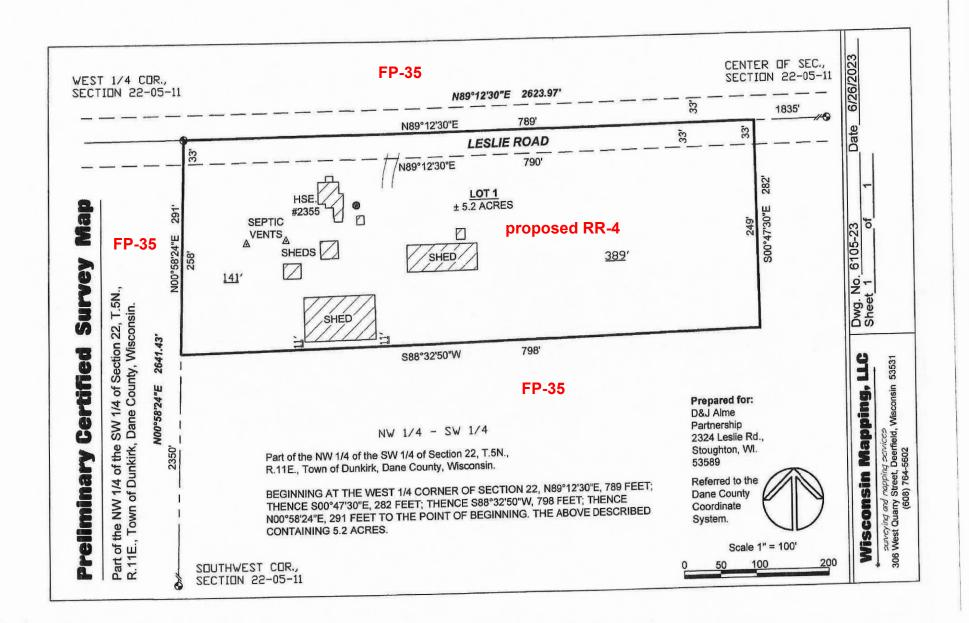




I certify by my signature that all information provided with this application is true and correct to the best of my knowledge and understand that submittal of false or incorrect information may be grounds for denial. Permission is hereby granted for Department staff to access the property if necessary to collect information as part of the review of this application. Any agent signing below verifies that he/she has the consent of the owner to file the application.

agent signing below verne	C in a consent of the owner to h	
Owner/Agent Signature_	At am	Date _ 7/18/2023
(/	





Zoning Information

For the most current and complete zoning information contact: Dane County Zoning | **%** 608-266-4266


Zoning			
FP-35			

Zoning District Fact Sheets

A Proximity Notice

Some portion of this parcel either contains or is in close proximity to sensitive environmental features (i.e. shorelands, floodplains, or wetlands), and Dane County regulations may apply. Please contact the Dane County Zoning Division at (608) 266-4266 for additional permitting information.

District Information				
Туре	State Code	Description		
REGULAR SCHOOL	5621	STOUGHTON SCHOOL DIST		
TECHNICAL COLLEGE	0400	MADISON TECH COLLEGE		

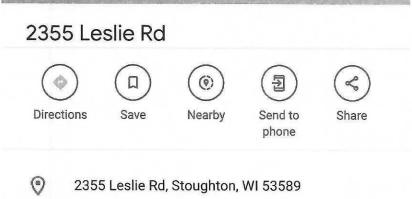


Google Maps 2355 Leslie Rd



Imagery ©2023 Maxar Technologies, Map data ©2023 100 ft





VRJ6+6H Stoughton, Wisconsin

Rezone FP-35 to RR-4

Part of the NW 1/4 of the SW 1/4 of Section 22, T.5N., R.11 E., Town of Dunkirk, Dane County, Wisconsin. Beginning at the west 1/4 corner of Section 22, N89°12'30"E, 789 feet; thence S00°47'30"E, 282 feet; thence S88°32'50"W, 798 feet; thence N00°58'24"E, 291 feet to the point of beginning.

The above described containing 5.2 acres.