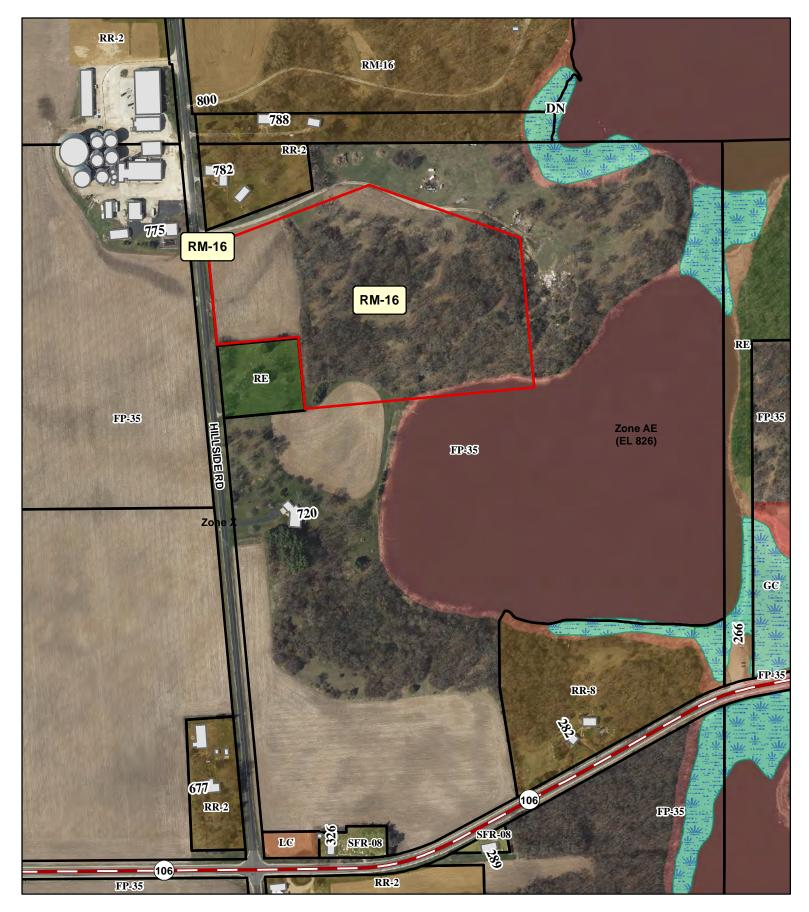
Dane County Rezone Petition

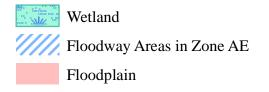
Application Date	Petition Number
09/05/2023	
Public Hearing Date	DCPREZ-2023-11984
11/28/2023	


ON	VNER INFORMATIO	N		AG	ENT INFORMATION		
OWNER NAME CRAZY ACRES INC	;	PHONE (with Code) (608) 295	lo	GENT NAME COMBS & ASSOCI	ATES	PHONE (with Code) (608) 752	
BILLING ADDRESS (Numbe 720 HILLSIDE RD	r & Street)			DDRESS (Number & Street 09 W MILWAUKEE			
(City, State, Zip) EDGERTON, WI 53	534			City, State, Zip) ANESVILLE, WI 53	3548		
E-MAIL ADDRESS TRAVIS2187@YAH	OO.COM			-MAIL ADDRESS RMCOMBS@COME	BSSURVEY.COM		
ADDRESS/L	OCATION 1	ADI	DRESS/LC	OCATION 2	ADDRESS/LC	CATION	3
ADDRESS OR LOCA	TION OF REZONE	ADDRES	S OR LOCAT	TION OF REZONE	ADDRESS OR LOCAT	ION OF RE	ZONE
SOUTH OF 782 HIL	LSIDE ROAD						
TOWNSHIP ALBION	SECTION T	OWNSHIP		SECTION	TOWNSHIP	SECTIO	ON
PARCEL NUMBE	RS INVOLVED	PARC	EL NUMBER	RS INVOLVED	PARCEL NUMBER	RS INVOLVI	ED
0512-231	-8500-5		0512-231-	8000-0			
		RE	ASON FOR	R REZONE			
	OM DISTRICT:		DM 40 D		STRICT:		ACRES
FP-35 Farmland Pre	servation district		RIVI-16 RU	ıral Mixed-Use Disti	rict		16.2
C.S.M REQUIRED?	PLAT REQUIRED?		STRICTION IIRED?	INSPECTOR'S INITIALS	SIGNATURE:(Owner o	or Agent)	
✓ Yes No Applicant Initials	☐ Yes ☑ No Applicant Initials	Yes Applicant Initia	☑ No	RWL1	PRINT NAME:		
	E SHALL BE A MINI NE AND THE RUSC						
					DATE:		

Form Version 04.00.00



REZONE 11984







Dane County Department of Planning and Development

Zoning Division Room 116, City-County Building 210 Martin Luther King Jr. Blvd. Madison, Wisconsin 53703 (608) 266-4266

Application	Fees
General:	\$395
Farmland Preservation:	\$495
Commercial:	\$545

RETONE ADDITION

			APPLICANT I	NFORMATION			
operty Ow	ner Name:	Crazy Acres Inc	and the same of th	Agent Name:	Combs &	Associates, Inc.	
ldress (Nun	nber & Street):	720 Hillside Rd		Address (Number & Street):	109 W. M	lilwaukee Street	
ldress (City	, State, Zip):	Edgerton, WI 5353	4	Address (City, State, Zip):	Janesville	e, WI 53548	
nail Addres	5:	travis2187@yahoo	.com	Email Address:	rmcombs	@combssurvey.com	
one#:		608-295-7829 Trav	vis	Phone#:	608-752-0	0575	
			PROPERTY IN	IFORMATION			
wnship:	Albion		Parcel Number(s):	002/0512-231-8500-5	5		
ction:	23	Prope	rty Address or Location:	909 Hillside Rd, Edge	erton, WI 53534		
			REZONE D	ESCRIPTION			
			e provide a brief but det	ailed explanation of the rez	-	Is this application being submitted to correct a violation	
quest. Inc levant info	clude both curr formation. For	ent and proposed land more significant develo		or lots to be created, and a ladditional pages as needed from FP-35 to RM-16.		Yes No No	
quest. Inc evant info	clude both curr formation. For	ent and proposed land more significant develop grandson to build a	house and rezone fr	additional pages as needed on FP-35 to RM-16.			
quest. Inc evant info	clude both curr ormation. For lot for their Existing Distri	ent and proposed land more significant developed grandson to build a Zoning ct(s)	house and rezone fr	oom FP-35 to RM-16. To a specific control of the c		Yes No Acres	
quest. Inc levant info	clude both curriormation. For i	ent and proposed land more significant developed grandson to build a Zoning ct(s)	house and rezone fr	additional pages as needed on FP-35 to RM-16.		Yes No	
eating a pplication deterr	Existing Distri FP- Dons will not aion from t	zoning ct(s) be accepted until all necessary informed to the checklist bell and the checkl	house and rezone from Proposals, attach house and rezone from Proposals.	posed Zoning District(s) RM-16 ontacted the town arrovided. Only complected that	nd consul	Yes No Acres	

agent signing below verifies that he/she has the consent of the owner to file the application.

Owner/Agent Signature_

Date 8-18-23

ADDITIONAL FEES MAY APPLY. CONTACT DANE COUNTY ZONING AT 608-266-4266 FOR MORE INFORMATION.

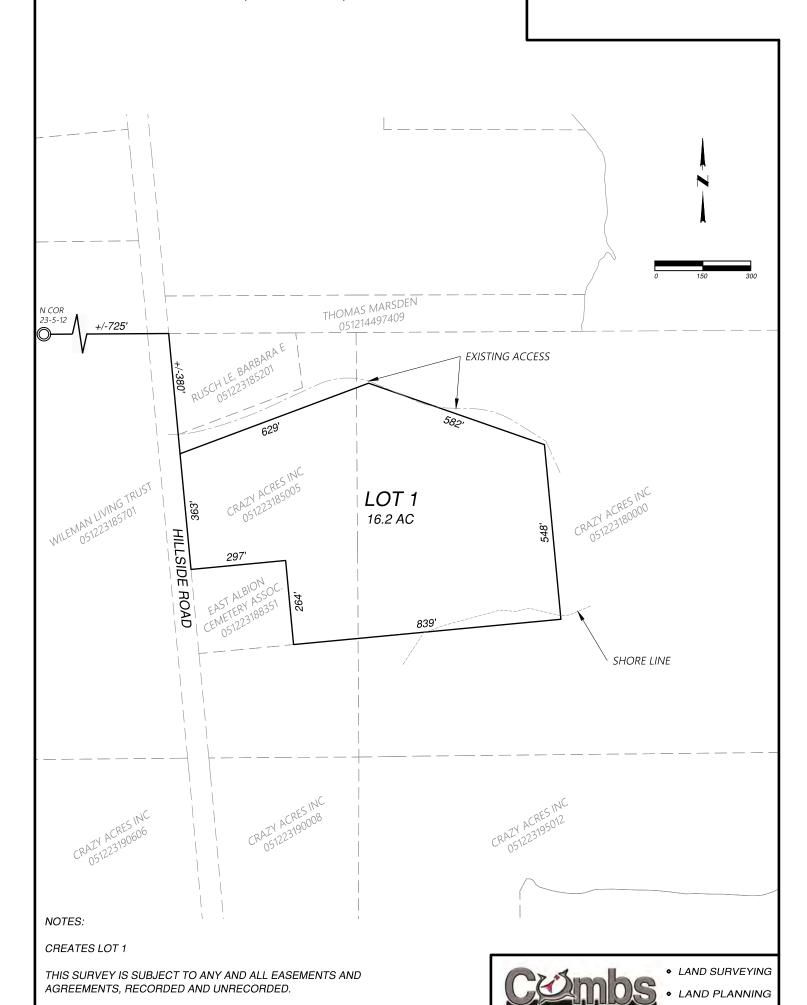
PRELIMINARY CERTIFIED SURVEY MAP

PART OF THE NORTHWEST QUARTER OF THE NORTHEAST QUARTER AND PART OF GOVERNMENT LOT 1 OF THE NORTHEAST QUARTER OF THE NORTHEAST QUARTER OF SECTION 23, T.5N., R.12E., OF THE 4TH PM, TOWN OF ALBION, DANE COUNTY, WISCONSIN.

THE BASIS OF BEARINGS IS ASSUMED

Project No. 123-202A

For: CRAZY ACRES INC



CIVIL ENGINEERING

tel: 608-752-0575 fax: 608-752-0534

109 W. MILWAUKEE ST JANESVILLE, WI 53548 www.combssurvey.com



- · Land Surveying
- · Land Planning
- · Civil Engineering

DATE: August 18, 2023

TO: Dane County Zoning

RE: Rezoning Description of

Part of the NW. ¼ of the NE. ¼ and part of Government Lot 1 in the NE. ¼ of the NE. ¼ all being in Section 23, T.5N., R.12E., of the 4th P.M., Albion Township, Rock County, Wisconsin.

Commencing at the North ¼ corner of said Section 23; thence East along the North line of the NE ¼ of said Section, 725 feet more or less to the Easterly Right-of-Way (R.O.W.) line of Hillside Road; thence South along said Easterly R.O.W. line 380 feet more or less to the point of beginning for the land to be herein described; thence N.69°17′30″E. 630 feet more or less; thence S.70°44′15″E. 582 feet more or less; thence S.5°24′20″E. 548 feet more or less; thence S84°35′40″W. 839 feet more or less to the SE. corner of the East Albion Cemetery; thence N.5°24′20″W. along the East line of said Cemetery, 264 feet; thence S.84°35′40″W along the North line of said Cemetery, 297 feet more or less to the Easterly R.O.W. line of Hillside Road; thence North along said Easterly R.O.W. line, 361 feet more or less to the place of beginning.

NOTE: The above description is subject to any and all easements and agreements, recorded or unrecorded.

Project No. 123-202A For: Crazy Acres