Dane County Rezone Petition

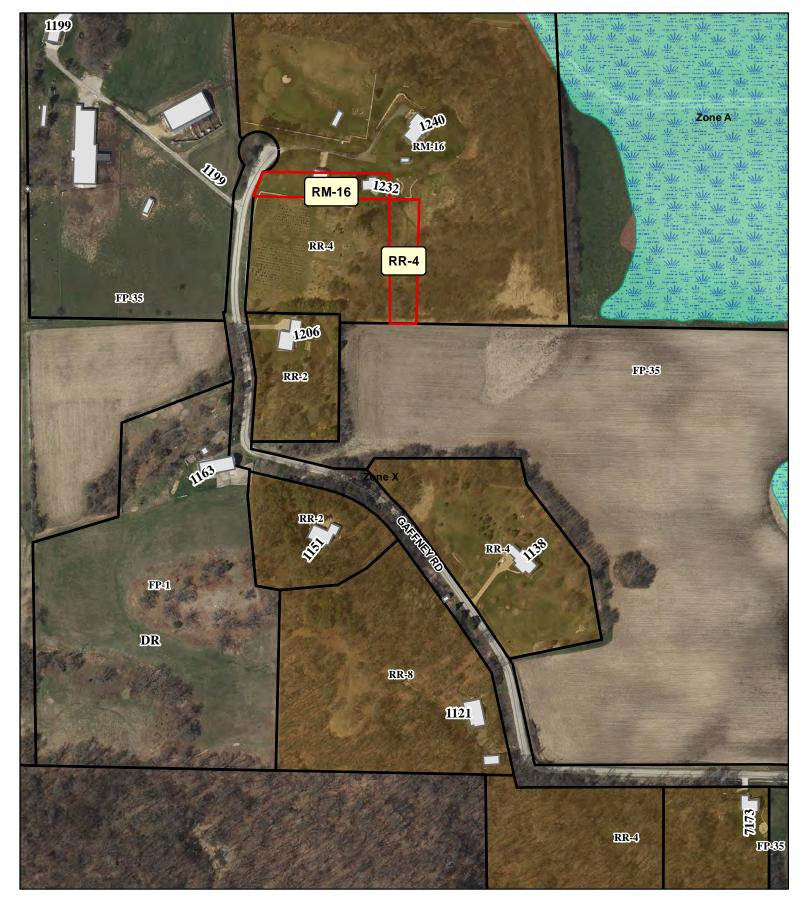
 Application Date
 Petition Number

 12/18/2023
 Public Hearing Date

 02/27/2024
 DCPREZ-2023-12011

ОИ	VNER INFORMATIO	N	AGENT INFORMATION					
OWNER NAME BAKER LIVING TR (DENNY BAKER) PHONE (wi Code) (608) 50			lт	GENT NAME ALARCZYK LANI) SURVEYS LLC	PHONE (with Area Code) (608) 527-5216		
BILLING ADDRESS (Number 1240 N GAFFNEY R		-!		ADDRESS (Number & Street) 517 2ND AVENUE				
(City, State, Zip) BELLEVILLE, WI 53	508			(City, State, Zip) New Glarus, WI 53574				
E-MAIL ADDRESS dbaker@bakerschult	tz.com			-MAIL ADDRESS ob@talarczyksurv	eys.com			
ADDRESS/L	OCATION 1	AD	DRESS/LC	OCATION 2	ADDRESS/L	LOCATION 3		
ADDRESS OR LOCATION OF REZONE			S OR LOCAT	TION OF REZONE	ADDRESS OR LOCATION OF REZONE			
1240 N. Gaffney Rd								
TOWNSHIP MONTROSE	SECTION T	TOWNSHIP		SECTION	TOWNSHIP	SECTION		
PARCEL NUMBE	RS INVOLVED	PARCEL NUMBERS INVOLVED			PARCEL NUMB	ERS INVOLVED		
0508-094	-8871-3		0508-094-	8821-3				
		RE	EASON FOR	R REZONE				
FR	OM DISTRICT:			ACRES				
RM-16 Rural Mixed-		RR-4 Rura	0.66					
RR-4 Rural Residential District			RM-16 Rural Mixed-Use District			0.63		
C.S.M REQUIRED?	PLAT REQUIRED?		STRICTION JIRED?	INSPECTOR'S INITIALS	SIGNATURE:(Owner	r or Agent)		
☑ Yes ☐ No	☐ Yes ☑ No	Yes	☑ No	RUH1				
Applicant Initials	Applicant Initials	Applicant Initi	als		PRINT NAME:			
					DATE:			
					DATE.			

Form Version 04.00.00



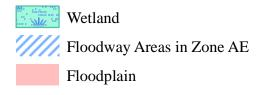
Feet

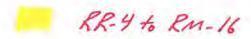
290

580

145

REZONE 12011

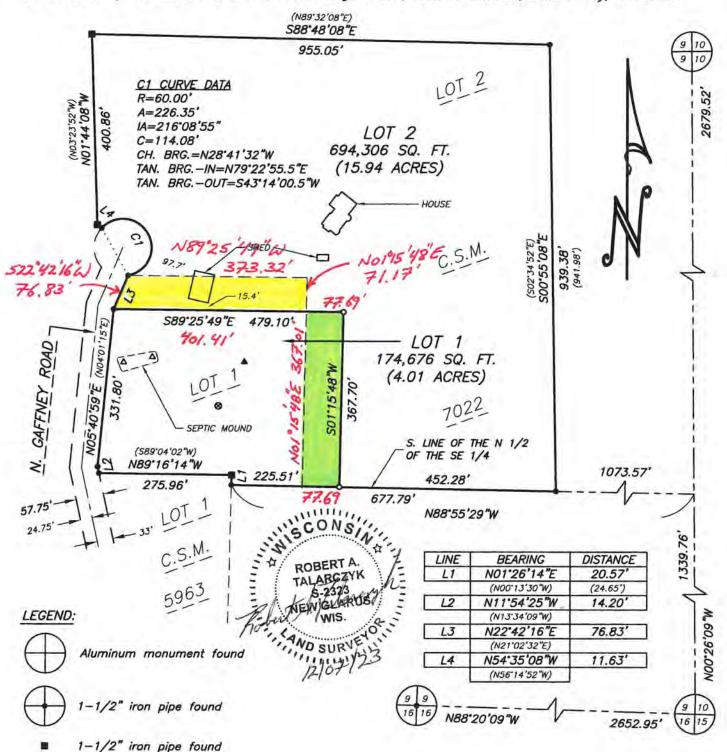






CERTIFIED SURVEY MAP NO.

Lots 1 and 2 of Certified Survey Map 7022 (Volume 35, Pages 175-177) in the Northeast and Northwest 1/4s of the Southeast 1/4 of Section 9, Town 5 North, Range 8 East, Town of Montrose, Dane County, Wisconsin.



NOTES:

1.) Bearings are referenced to the Wisconsin County

Coordinate System, Dane County Zone, NAD83 (2011), in

which the East line of the Southeast 1/4 of Section 9

3/4" solid round iron rod found

weighing 1.50 lbs per lineal foot

0

3/4" x 24" solid round iron rod set,



Dane County Department of Planning and Development

Zoning Division Room 116, City-County Building 210 Martin Luther King Jr. Blvd. Madison, Wisconsin 53703 (608) 266-4266

Application I	ees
General:	\$395
Farmland Preservation:	\$495
Commercial:	\$545

PERMIT FEES DOUBLE FOR VIOLATIONS.
ADDITIONAL FEES MAY APPLY. CONTACT DANE COUNTY
ZONING AT 608-266-4266 FOR MORE INFORMATION.

REZONE APPLICATION

APPLICANT INFORMATION

affney Rd WI 53508 akerschultz.com	Agent Name:	Poport To	A STATE OF THE STA		
WI 53508 akerschultz.com	Address (Number & Street)	Robert Talarczyk			
akerschultz.com	Address (Number & Street)	517 2nd Avenue			
	Address (City, State, Zip):	New Glarus, WI 53574			
	Email Address:	bob@talarczyksurveys.com			
837	Phone#:	608-527-5	-5216		
PROPERT	Y INFORMATION				
Parcel Numbe	er(s): 050809488213 and 050809488713				
Property Address or Location: 1240 N. Gaffney Rd					
REZON	E DESCRIPTION				
elow, please provide a brief but osed land uses, number of parc int development proposals, att	els or lots to be created, and a	ny other	Is this application being submitted to correct a violation?		
	Proposed Zoning District(s)		Acres		
	District(s)				
			Acres 0.66 0.63		
		District(s) RR-4 RM-16 d until the applicant has contacted the town a	District(s) RR-4		

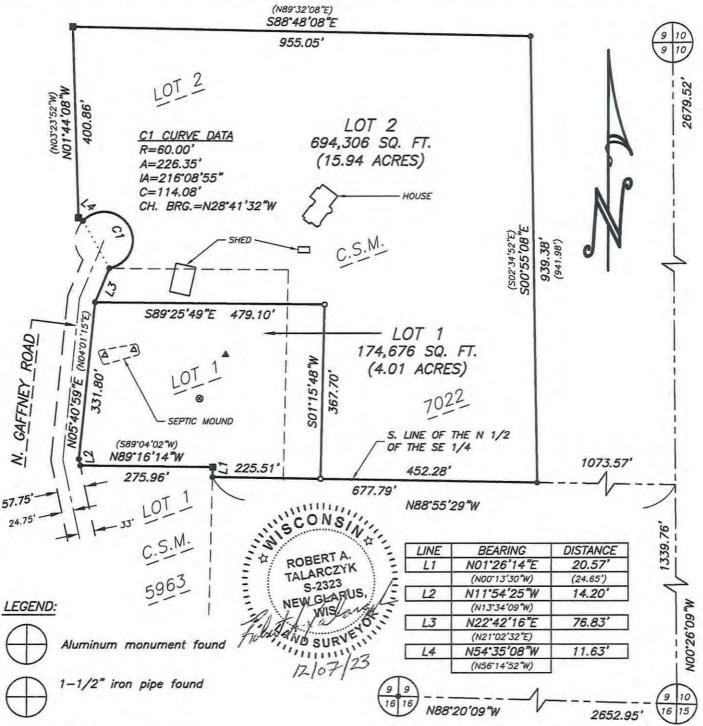
and understand that submittal of false or incorrect information may be grounds for denial. Permission is hereby granted for Department staff to access the property if necessary to collect information as part of the review of this application. Any agent signing below verifies that he/she has the consent of the owner to file the application.

Owner/Agent Signature

Date 12/11/23

CERTIFIED SURVEY MAP NO.

Lots 1 and 2 of Certified Survey Map 7022 (Volume 35, Pages 175-177) in the Northeast and Northwest 1/4s of the Southeast 1/4 of Section 9, Town 5 North, Range 8 East, Town of Montrose, Dane County, Wisconsin.



- 1-1/2" iron pipe found
- 3/4" solid round iron rod found
- 3/4" x 24" solid round iron rod set, weighing 1.50 lbs per lineal foot
- Well pump
- ⊗ Septic cover
- △ Septic vent

NOTES:

- 1.) Bearings are referenced to the Wisconsin County Coordinate System, Dane County Zone, NAD83 (2011), in which the East line of the Southeast 1/4 of Section 9 bears NOO*26'09"W.
- Recorded data, when different than measured, is shown in parenthesis.
- 3.) All PLSS witness monuments were found and verified.

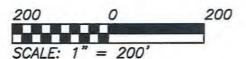
PREPARED FOR: Denny Baker 1240 N. Gaffney Road Belleville, WI 53508 (608) 501-7837

 JOB NO.
 23194

 POINTS
 23194

 DRWG.
 23194_2

 DRAWN BY
 MST





517 2nd Avenue New Glarus, WI 53574 608-527-5216 www.talarczyksurveys.com

SHEET 1 OF 2

ERTIFIED SURVEY MAP Lots 1 and 2 of Certified Survey Map 7022 (Volume 35, Pages 175-177) in the Northeast and Northwest 1/4s of the Southeast 1/4 of Section 9, Town 5 North, Range 8 East, Town of Montrose, Dane County, Wisconsin. I hereby certify that this survey is in compliance with Section 236.34 of the Wis. Statutes and the subdivision regulations of the Town of Montrose and Dane County; and that under the direction of Denny Baker, I have surveyed, monumented, and mapped the lands described hereon; and that this map is a correct representation of all exterior boundaries of the land surveyed in accordance with the information provided. December 7, 2023 SCONSIN ROBERT A. TALARCZYK S-2323 NEW GLARUS, WIS. AND SURVE OWNER'S CERTIFICATE OF DEDICATION: As owner, I hereby certify that I caused the land described on this Certified Survey Map to be surveyed, divided, mapped and dedicated as represented hereon. I also certify that this map is required by s.236.10 or s.236.12 Wisconsin Statutes and S.75.17(1)(a), Dane County Code of Ordinances to be submitted to the following for approval or objection: The Town of Montrose, Dane County Zoning and Land Regulation Committee. WITNESS the hand and seal of said owner this _____ day of _ In the presence of: Denny Baker, Trustee Baker Living Trust STATE OF WISCONSIN) COUNTY) SS Personally came before me this day of _ 20_ , the above named Denny Baker, trustee of the above named trust, to me known to be the same person who executed the foregoing instrument and acknowledged the same.

day of		20	_ by the	e Town	of Mon	trose.					
		Town Clerk									
COUNTY APPROVAL:	Approved by				County	Zoning	and Land	Regulation	Committee	action	of
					- 1	Auti	horized Rep	presentative			
REGISTER OF DEEDS	CERTIFICAT	TE: Rec	eived for	record	d this _		day of			20	al

My commission expires _

517 2nd Avenue New Glarus, WI 53574 608-527-5216 www.talarczyksurveys.com

LAND SURVEYS LLC

TALARCZYK

Kristi Chlebowski, Register of Deeds

JOB NO. 23194 POINTS 23194 DRWG. 23194_2 DRAWN BY MST

Denny Baker Rezoning Descriptions

RM-16 to RR-4

That part of Lot 2 of Certified Survey Map 7022 (Vol. 175-177) in the NW ¼ of the SE ¼ of Section 9, T5N, R8E, Town of Montrose, Dane County, Wisconsin, bounded and described as follows:

Commencing at the SE corner of said Section 9; thence N00°26′09″W, 1339.76′ to the SE corner of the N ½ of the SE ¼ of Section 9; thence N88°55′29″W, 1525.85′ to the point of beginning; thence N88°55′29″W, 77.69′; thence N01°15′48″E, 367.01′; thence S89°25′49″E, 77.69′; thence S01°15′48″W, 367.70′ to the point of beginning; containing 0.66 acres.

RR-4 to RM-16

That part of Lot 1 of Certified Survey Map 7022 (Vol. 175-177) in the NW ¼ of the SE ¼ of Section 9, T5N, R8E, Town of Montrose, Dane County, Wisconsin, bounded and described as follows:

Commencing at the SE corner of said Section 9; thence N00°26′09″W, 1339.76′ to the SE corner of the N½ of the SE¼ of Section 9; thence N88°55′29″W, 1603.54′; thence N01°15′48″E, 367.01′ to the point of beginning; thence N01°15′48″E, 71.17′ thence N89°25′49″W, 373.32′; thence S22°42′16″W, 76.83′; thence S89°25′49″E, 401.41′ to the point of beginning; containing 0.63 acres.