Cultural Resource Planning for Small Communities

A Presentation for Dane County
Planning and Development

Driftless A

Danielle M. Benden and Robert "Ernie" Boszhardt


Driftless Pathways, LLC




Exhibits

Research

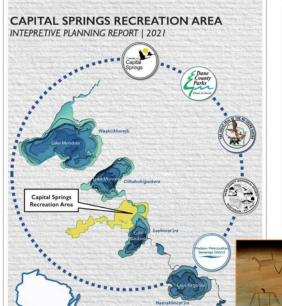




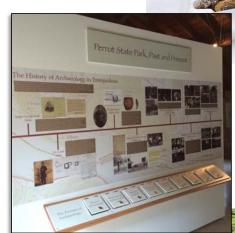


About Us

Interpretive Planning



Preservation and Public Education



Museum Consulting

Tours



Our Work is Collaborative






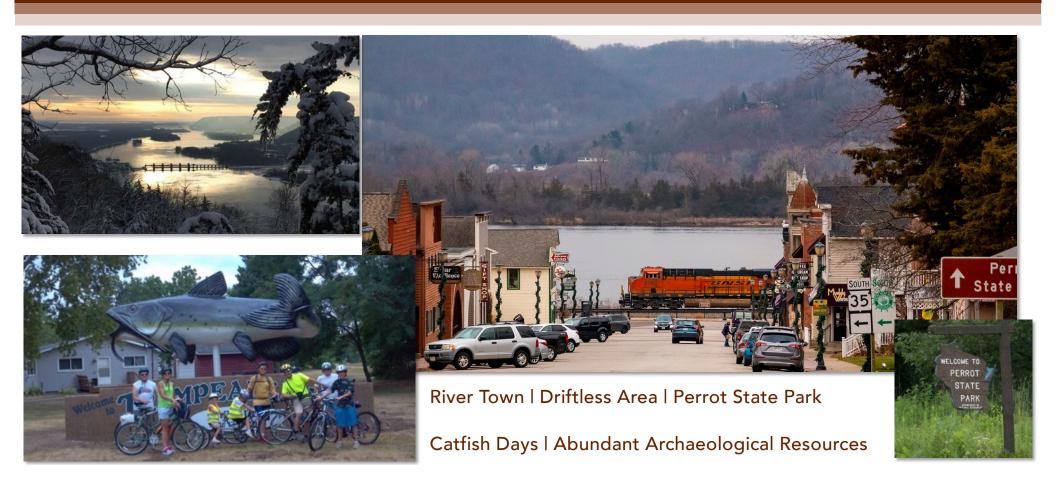








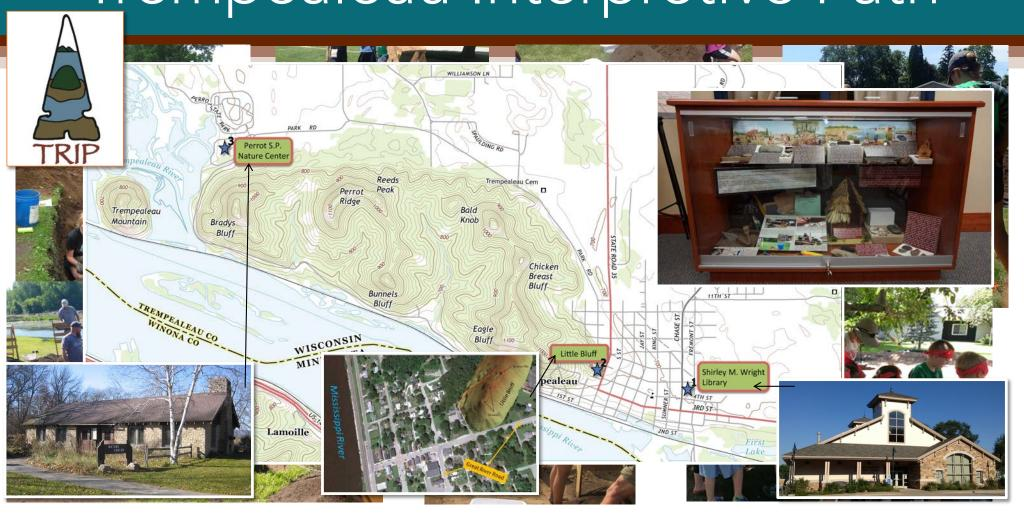
Trempealeau, Wisconsin: A Unique Cultural Identity



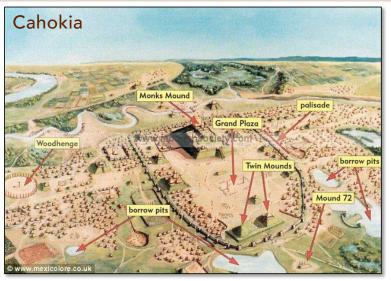
Trempealeau, Wisconsin: A History of Archaeology




Trempealeau Interpretive Path



Journey from Cahokia to Trempealeau 1,000 Years Ago









Little Bluff Mounds on Lidar

Community Connections







Shirley M. Wright Memorial Library







Little Bluff Mounds Trail





Little Bluff Mounds Trail



Welcome to Little Bluff Mounds A thousand years ago, a group of people that archaeologists call "Mississippians" packed their belongings and paddled dugout cances more than 500 miles up the Mississippi River. They settled in Trempealeau, or place of the "Mountain Whose Foot is Bathed in Water." Trempealeau is named for an outlier bluff Island, a unique landform in the entire 2,400-mile stretch of the Mississippi River. **No better the stretch of the Mississippi River.** **Mississippians came from the bustling city of Cahokia, their homeland of approximately 30,000 people, near present-day St. Louis and are well known for their masterfully engineered earthen platform mounds. All of the cycles of the sum and moon, the mounds often served as platforms for temples and residences of chiefly elites who ruled over the commoners in the village below. **REMEMBERGE COMMON STATES AND STATES

Little Bluff Mounds Trail





