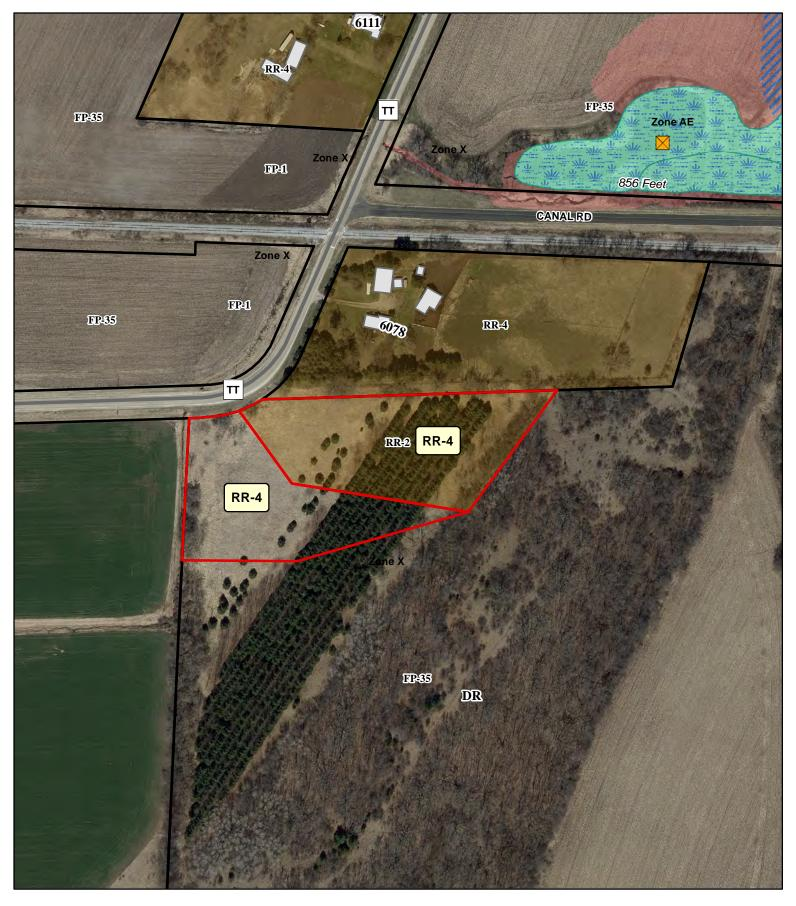
Dane County Rezone Petition

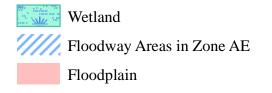
Application Date	Petition Number			
01/18/2024				
Public Hearing Date	DCPREZ-2024-12019			
03/26/2024				


OWNER INFORMATION				AGENT INFORMATION				
OWNER NAME LEXI & LUCAS DOE	PHONE (with Code) (608) 345	BIRRENKOTT SUR		VEYING	PHONE (with Area Code) (608) 837-7463			
BILLING ADDRESS (Number & Street) 982 CANAL RD			ADDRESS (Number & Street) PO BOX 237					
(City, State, Zip) MARSHALL, WI 53559			(City, State, Zip) Sun Prairie, WI 53590					
E-MAIL ADDRESS lexidobrzynski@gmail.com			E-MAIL ADDRESS bstueck@birrenkottsurveying.com					
ADDRESS/L	OCATION 1	AD	DRESS/LC	DCATION 2	ADDRESS/LOCATION 3			
ADDRESS OR LOCATION OF REZONE ADDRE			S OR LOCAT	ION OF REZONE	ADDRESS OR LOCATION OF REZONE			
South of 6078 Count	ty Hwy TT							
TOWNSHIP MEDINA	SECTION T	OWNSHIP		SECTION	TOWNSHIP	SECTION		
PARCEL NUMBE	RS INVOLVED	PARC	CEL NUMBER	RS INVOLVED	PARCEL NUMB	ERS INVOLVED		
0812-081	-8090-0		0812-081-	8001-0				
		RE	ASON FOR	R REZONE	<u></u>			
FROM DISTRICT:				ACRES				
RR-2 Rural Residential District			RR-4 Rural Residential District			2.54		
FP-35 Farmland Preservation District			RR-4 Rura	al Residential Distr	ict	2.12		
C.S.M REQUIRED?	PLAT REQUIRED?		STRICTION JIRED?	INSPECTOR'S INITIALS	SIGNATURE:(Owner	r or Agent)		
☑ Yes ☐ No	Yes 🗹 No	Yes	☑ No	RWL1				
Applicant Initials	Applicant Initials	Applicant Initials			PRINT NAME:			
					DATE:			
					J 2.			

Form Version 04.00.00



REZONE 12019







Owner/Agent Signature_____

Dane County Department of Planning and Development

Zoning Division Room 116, City-County Building 210 Martin Luther King Jr. Blvd. Madison, Wisconsin 53703 (608) 266-4266

Application Fees					
General:	\$395				
Farmland Preservation:	\$495				
Commercial:	\$545				

- PERMIT FEES DOUBLE FOR VIOLATIONS.
 ADDITIONAL FEES MAY APPLY. CONTACT DANE COUNTY ZONING AT 608-266-4266 FOR MORE INFORMATION.

REZONE APPLICATION								
APPLICANT INFORMATION								
Property Owner N	Name:				Agent Na	me:		
Address (Number	& Street):				Address (Number & Street):		
Address (City, Sta	te, Zip):				Address (City, State, Zip):		
Email Address:					Email Add	dress:		
Phone#:					Phone#:			
				PROPERTY IN	NFORMA	ATION		
Township:	ownship: Parcel Number(s):							
Section:			Property	Address or Location:				
				REZONE D	ESCRIPT	ION		
Reason for the request. In the space below, please provide a brief but detailed explanation of the rezoning request. Include both current and proposed land uses, number of parcels or lots to be created, and any other relevant information. For more significant development proposals, attach additional pages as needed. Is this application being submitted to correct a violation? Yes No								
			-	posed Zoning Acres				
District(s)			District(s)					
Applications will not be accepted until the applicant has contacted the town and consulted with department staff to determine that all necessary information has been provided. Only complete applications will be accepted. All information from the checklist below must be included. Note that additional application submittal requirements apply for commercial development proposals, or as may be required by the Zoning Administrator.								
Scaled draw proposed proboundaries		Legal descrip of zoning boundaries	otion	Information for commercial develop (if applicable)		□ Pre-applicatio consultation value and departme	vith town	□ Application fee (non- refundable), payable to the Dane County Treasurer
I certify by my signature that all information provided with this application is true and correct to the best of my knowledge and understand that submittal of false or incorrect information may be grounds for denial. Permission is hereby granted for Department staff to access the property if necessary to collect information as part of the review of this application. Any agent signing below verifies that he/she has the consent of the owner to file the application.								

BIRRENKOTT SURVEYING **ZONING MAP** Part of the Northeast $\frac{1}{4}$ of the Northeast $\frac{1}{4}$ of Section 8, T8N, R12E, Town of Medina, Dane County, Wisconsin. P.O. Box 237 1677 N. Bristol Street Sun Prairie, WI. 53590 200 0 100 Phone (608) 837-7463 SCALE 1" = 100' Fax (608) 837-1081 Description (RR-2 to RR-4): N 35 58 50 . K Lot 1, Certified Survey Map No. 11498, as recorded in Vol. 70, page 83 at Dane County Register <u>LANDS</u>_ of Deeds as Doc. No. 4100626. located in the Northeast ¼ of the Northeast ¼ of Section 8, T8N, R12E, Town of Medina, Dane County, Wisconsin. Containing 500.04 110,810 sq feet or 2.544 acres. 74 Description (FP-35 to RR-4): Part of the Northeast 1/4 of the Northeast 1/4 of Section 8, T8N, Parcel No. 0812-081-8090-0 R12E, Town of Medina, Dane Southeast County, Wisconsin more fully RR-2 to RR-4 described as follows: 100,810 sq. ft. Commencing at the North 1/4 Corner of Section 8, thence N87*57'36"E, 1313.68 feet along 2.544 acres Section <u>LANDS</u> the North line of the Northeast 1/4 of Section 8, thence \$02°26'46"W, 33.10 feet to the 372.00 point of beginning; thence N87*57'36"E, 76.06 feet; thence 74 <u>LOT_1</u>_ along a curve to the left with a CSM NO. 11498 radius of 233.00 feet and a long 74 chord bearing and distance of N73°31'36"E, 20.23 feet to the Northeast Southwest corner of Lot 1, Certified Survey Map No. 11498; thence S36*15'13"E, 180.00 feet Lot 1 LANDS_ along the Southerly line of said 87°57'36" Certified Survey Map; thence S81°06'07"E, 372.00 feet along the Southerly line of said Certified Survey Map to the Southeast corner thereof; thence S71°26'18"W, 359.18 feet; thence N87°33'17"W, 208.25 feet to the West line of the Northeast 1/4 of the Northeast 1/4 of Section 8; thence along said West line NO2°26'46"E, 311.45 feet to the point of beginning. Containing 92,490 square feet or 2.123 180.00 acres. 5 36° 15'13" E <u>LANDS</u> N 87°33'17" W Parcel No. 0812-081-8001-0 Rezone FP-35 to RR-4 92,490 sq. ft. 2.123 acres S 02'26'46" W 33.10' N02°26'46" E 311.45

Northwest 1/4

- Northeast 1/4

Janauary 17, 2024

Office Map No. 231170Rezone

Description (RR-2 to RR-4):

Lot 1, Certified Survey Map No. 11498, as recorded in Vol. 70, page 83 at Dane County Register of Deeds as Doc. No. 4100626. located in the Northeast 1/4 of the Northeast 1/4 of Section 8, T8N, R12E, Town of Medina, Dane County, Wisconsin. Containing 110,810 sq feet or 2.544 acres.

Description (FP-35 to RR-4):

Part of the Northeast 1/4 of the Northeast 1/4 of Section 8, T8N, R12E, Town of Medina, Dane County, Wisconsin more fully described as follows:

Commencing at the North 1/4 Corner of Section 8, thence N87°57'36"E, 1313.68 feet along the North line of the Northeast 1/4 of Section 8, thence S02°26'46"W, 33.10 feet to the point of beginning; thence N87°57'36"E, 76.06 feet; thence along a curve to the left with a radius of 233.00 feet and a long chord bearing and distance of N73°31'36"E, 20.23 feet to the Southwest corner of Lot 1, Certified Survey Map No. 11498; thence S36°15'13"E, 180.00 feet along the Southerly line of said Certified Survey Map; thence S81°06'07"E, 372.00 feet along the Southerly line of said Certified Survey Map to the Southeast corner thereof; thence S71°26'18"W, 359.18 feet; thence N87°33'17"W, 208.25 feet to the West line of the Northeast 1/4 of the Northeast 1/4 of Section 8; thence along said West line N02°26'46"E, 311.45 feet to the point of beginning. Containing 92,490 square feet or 2.123 acres.