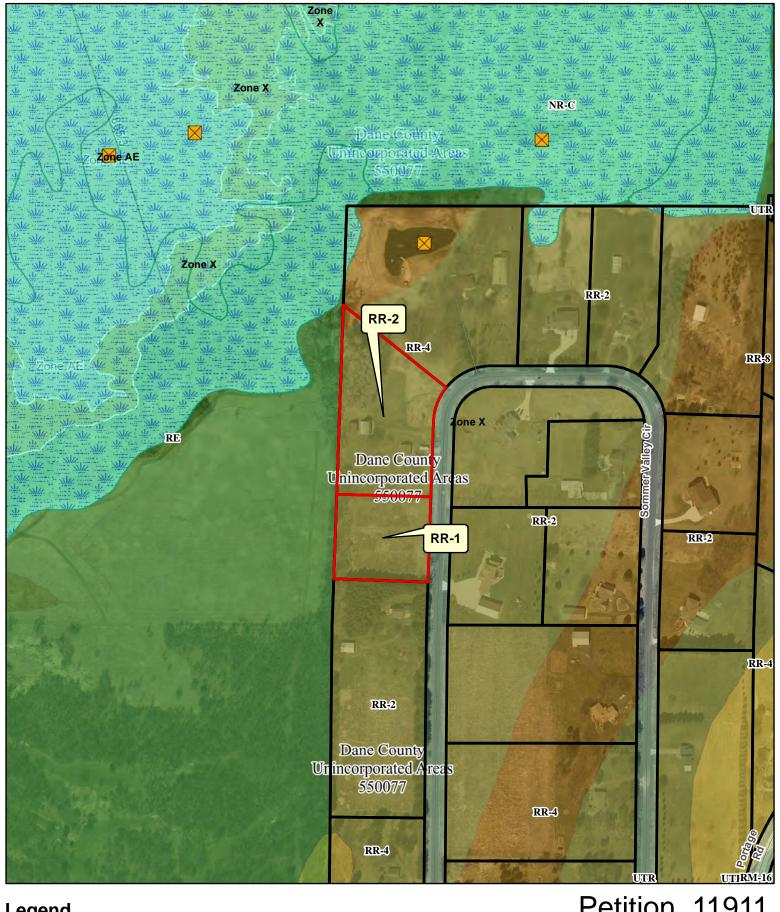

Dane County Rezone Petition

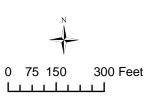
OV	VNER INFORMATIO	N		A	GENT INFORMATION	V		
OWNER NAME RONALD & BARBARA HENNINGS LIVING TR		PHONE (with Code) (608) 445	BRIAN HENNING			PHONE (with Area Code) (262) 719-4512		
BILLING ADDRESS (Number & Street) 6260 SOMMER VALLEY CIR			ADDRESS (Number & Street) 1191 CENTER STREET					
(City, State, Zip) DEFOREST, WI 535	532		(City, State, Zip) Hartford, WI 53027					
E-MAIL ADDRESS bjhennings@aol.con	E-MAIL ADDRESS brian.hennings@ya			uhoo.com				
ADDRESS/L	OCATION 1	AD	DRESS/LC	OCATION 2	ADDRESS/L	OCATION 3		
ADDRESS OR LOCA	TION OF REZONE	ADDRES	S OR LOCAT	TION OF REZONE	ADDRESS OR LOCA	ADDRESS OR LOCATION OF REZONE		
6260 SOMMER VAL	LEY CIR							
TOWNSHIP BURKE	SECTION T	FOWNSHIP		SECTION	TOWNSHIP	SECTION		
PARCEL NUMBE	RS INVOLVED	PAR	CEL NUMBER	RS INVOLVED	PARCEL NUMBE	RS INVOLVED		
0810-044	-9660-5		<u> </u>					
		RE	ASON FOR	R REZONE				
l								
FR	OM DISTRICT:		TO DISTRICT:			ACRES		
RR-4 Rural Residen	tial District		RR-1 Rural Residential District			1.8		
RR-4 Rural Residential District			RR-2 Rura	al Residential Distr	rict	3.3		
C.S.M REQUIRED?	PLAT REQUIRED?		STRICTION JIRED?	INSPECTOR'S INITIALS	SIGNATURE:(Owner	or Agent)		
☑ Yes ☐ No	☐ Yes ☑ No	Yes	☑ No	RUH1				
Applicant Initials	Applicant Initials	Applicant Initi			PRINT NAME:			
	PERTY IS SUBJECT ORT HEIGHT LIMIT		JLATIONS	FOR SHORELAN	D			
					DATE:			

Form Version 04.00.00



Legend





Petition 11911 **RONALD & BARBARA** HENNINGS LIVING TR



Dane County Department of Planning and Development

Zoning Division Room 116, City-County Building 210 Martin Luther King Jr. Blvd. Madison, Wisconsin 53703 (608) 266-4266

Application	
General:	\$395
Farmland Preservation:	\$495
Commercial:	\$545
 PERMIT FEES DOUBLE FOR VIOL 	ATIONS.

RETONE APPLICATION

			APPLICANT I	NFORMATION	A 14 M M M M M M M M M M M M M M M M M M	т (ж. б. б. б. б. б. б. б. б. ф. дост и тот подраго дост этур (г)). В да
Property Owner Name: Ronald and Barbara		a Hennings Agent Name:		Brian Henricas		
Address (Nu	dress (Number & Street): 6260 Sommer Valley		ley	Address (Number & Street):	i491	n Hennings Center St.
Address (City, State, Zip): DeForest, WI 53532		32	Address (City, State, Zip):	Hartford, Wi 53027		
Email Address: bjhennings@aol.com		om	Email Address:			
Phone#: 608-445-0566			Phone#:	brian.hennings@yahooca		
			PROPERTY II	VFORMATION		
Township:	Burke		Parcel Number(s):	0810-044-96	,60-5	
Section:	Sec 04, 1 RIDE, 3	-08N, 5E14 of SE14 Prope		6 2 60 Valley Circle, De		//
			REZONE D	ESCRIPTION		makah 10 kalan 10 km a mangangang menjagang menjagang angkan a kalan kalan kalan kelangan kalan kelangan pangan
request. In	clude both curr	ent and proposed land	uses, number of parcels of	ailed explanation of the rezor lots to be created, and an additional pages as needed	y other	Is this application being submitted to correct a violation? Yes No
Our curre	nt lot is a 5 a etain the rem	cre home site zone aining acreage (RF	d RR-4. We want to R-2), which contains o	o split off about 1.7 acre our home, for ourselves	es for a ne s.	w home site (RR-1) for our
Our currel	nt lot is a 5 a etain the rem	cre home site zone aining acreage (RF	d RR-4. We want to	o split off about 1.7 acre our home, for ourselves	es for a ne	ew home site (RR-1) for our
Our currel	etain the rem	raining acreage (RF	R-2), which contains of Pro	o split off about 1.7 acre our home, for ourselves posed Zoning District(s)	es for a ne	ew home site (RR-1) for our
Our currel	etain the rem	zaining acreage (RF	R-2), which contains of Pro	our home, for ourselves	es for a ne	•
Our currel	etain the rem Existing Distri	zaining acreage (RF	R-2), which contains of Pro	our home, for ourselves posed Zoning District(s)	es for a ne	Acres
Our curre son and re	etain the rem Existing Distri	zaining acreage (RF	R-2), which contains of Pro	our home, for ourselves posed Zoning District(s)	es for a ne	Acres
Applicati to deter	Existing Distri RR ions will not	Zoning ict(s) be accepted until all necessary infor the checklist be	Pro R-2), which contains of the applicant has comation has been policy must be in	posed Zoning District(s) R-2. RR-1 contacted the town ar rovided. Only complencied. Note that	nd consulte applica	Acres about 3.3 and 1.7 Ited with department staff ations will be accepted. All

and understand that submittal of false or incorrect information may be grounds for denial. Permission is hereby granted for Department staff to access the property if necessary to collect information as part of the review of this application. Any agent signing below verifies that he/she has the consent of the owner to file the application.

Owner/Agent Signature

Date 10/18/22

ADDITIONAL FEES MAY APPLY. CONTACT DANE COUNTY ZONING AT 608-266-4266 FOR MORE INFORMATION.

BIRRENKOTT SURVEYING P.O. Box 237 1677 N. Bristol S Sun Prairie, W. Phone (608) 837

N 88°26'50" W

SHEET 1 OF 1 Office Mop No. 220912 C5M_1312T

1677 N. Bristol Street Sun Prairie, WI. 53590 Phone (608) 837-7463 Parcel A Zoning Description: Located in the Southeast 1/4 of the Southeast 1/4 of Section 4, T8N, R10E, Town of Burke more fully described as follows: Commencing at the Southeast Carner of Section 4, thence NO1'56'29"E, 121.29 feet along the East line of the Southeast Fax (608) 837-1081 1/4, thence N88'26'50"W, 1016.55 feet to the Northeast corner of Lot 1, Certified Survey Map No. 13127, thence N88'26'50'W, 294.22 feet along the North line of Lot 1, Certified Survey Map No. 13127; thence N01'35'55"E, 266.50 feet to the point of SCALE 1" = 100' No. 13127; thence NO1'35'55"E, 590.55 feet to the point of beginning; thence NO1'35'55"E, 590.55 feet; thence S51'36'58"E, 412.36 feet to the West right-of-way of Sommer Valley Circle; thence along a curve to the left with a radius of 183.00 feet and a long chard and bearing of S19'58'06"W, 155.62 feet along the West right-of-way of Sommer Valley Circle; thence S01'33'10"W, 233.66 feet along the West right-of-way of 200 Prepared For: Ron & Barb Hennings 6260 Sommer Valley Circle Deforest, WI 53532 Sommer Valley Circle; thence N88'26'50'W, 294.01 feet to the point of beginning. Containing 142,997 sq. ft. or 3.282 acres. Parcel B Zoning Description: Located in the Southeast 1/4 of the Southeast 1/4 of Section 4, TBN, R10E, Town of Burke more fully described as follows: Commencing at the Southeast Corner of Section 4, thence NO1*56'29"E, 121.29 feet along the East line of the Southeast 1/4, thence along the East line of the Southeast 1/4, thence N88'26'50"W, 1016.55 feet to the Northeast corner of Lot 1, Certified Survey Map No. 13127 and point of beginning; thence N88'26'50"W, 294.22 feet along the North line of Lot 1, Certified Survey Map No. 13127; thence N01'35'55"E, 266.50 feet, thence S88'26'50"E, 294.01 feet; thence S01'33'10"W, 266.50 feet along the West right-of-way of Sammer Valley Circle to the point of beginning. Containing 142,997 sq. ft. or 3.282 acres. LANDS PARCEL NO.: 0810-044-9660-5 PARCEL A RR-4 to RR-2 142,997 SQ.FT. 3.282 ACRES LANDS 10, 500. CIRCLE SECTION 4 S E 1 VALLEY PARCEL A P.O.B N 88°26'50" W LANDS 294.01 SOMMER PARCEL NO.: 0810-044-9660-5 LANDS N 01°35'55" 266.50 PARCEL B RR-4 to RR-1 266.50 78,381 SQ.FT. S 01"33"10" W 1.799 ACRES

294.22

PARCEL B

01'56'29"

SOUTHEAST CORNER

SECTION 4-8-10

VS

N 88'26'50" W

1016.55

ZONING MAP

RR-4 to RR-2

Located in the Southeast 1/4 of the Southeast 1/4 of Section 4, T8N, R10E, Town of Burke more fully described as follows: Commencing at the Southeast Corner of Section 4, thence N01°56′29″E, 121.29 feet along the East line of the Southeast 1/4, thence N88°26′50″W, 1016.55 feet to the Northeast corner of Lot 1, Certified Survey Map No. 13127, thence N88°26′50″W, 294.22 feet along the North line of Lot 1, Certified Survey Map No. 13127; thence N01°35′55″E, 266.50 feet to the point of beginning; thence N01°35′55″E, 590.55 feet; thence S51°36′58″E, 412.36 feet to the West right-of-way of Sommer Valley Circle; thence along a curve to the left with a radius of 183.00 feet and a long chord and bearing of S19°58′06″W, 155.62 feet along the West right-of-way of Sommer Valley Circle; thence S01°33′10″W, 233.66 feet along the West right-of-way of Sommer Valley Circle; thence N88°26′50″W, 294.01 feet to the point of beginning. Containing 142,997 sq. ft. or 3.282 acres.

RR-4 to RR-1

Located in the Southeast 1/4 of the Southeast 1/4 of Section 4, T8N, R10E, Town of Burke more fully described as follows: Commencing at the Southeast Corner of Section 4, thence N01°56′29″E, 121.29 feet along the East line of the Southeast 1/4, thence N88°26′50″W, 1016.55 feet to the Northeast corner of Lot 1, Certified Survey Map No. 13127 and point of beginning; thence N88°26′50″W, 294.22 feet along the North line of Lot 1, Certified Survey Map No. 13127; thence N01°35′55″E, 266.50 feet, thence S88°26′50″E, 294.01 feet; thence S01°33′10″W, 266.50 feet along the West right-of-way of Sommer Valley Circle to the point of beginning. Containing 142,997 sq. ft. or 3.282 acres.