# Yahara Chain of Lakes Lake Management Quarterly Update

June 7, 2023

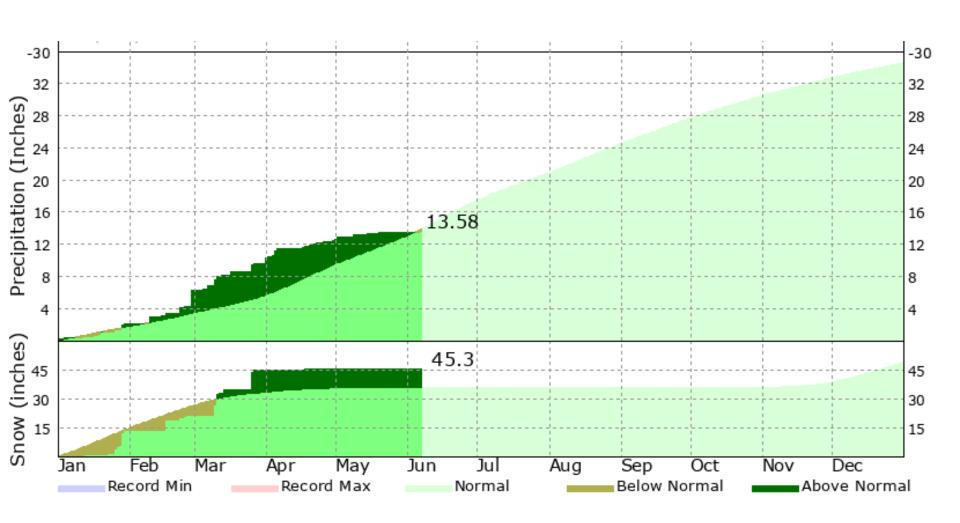
#### **Current Water Levels**

Lake	Date	Lake Level	Summer Min	Summer Max
Mendota	6/7/2023	849.65	849.60	850.10
Monona	6/7/2023	844.75	844.70	845.20
Waubesa	6/7/2023	844.71	844.50	845.00
Kegonsa	6/7/2023	843.09	843.00	843.50

#### https://lwrd.countyofdane.com/Lake-Levels



## Annual Precipitation 2023



# Number of Days within Summer Minimum and Maximum Levels Year to Date 2023

#### March 1 – June 7 (99 days)

Lake	Average Past 10 Years (2013-2022)	2022	2023
Mendota	46	65	71
Monona	44	47	66
Waubesa	50	58	34
Kegonsa	54	57	82
Stoughton Dam	-	97	99

#### **Slow No Wake Status**



#### Slow-no-wake Restriction Map

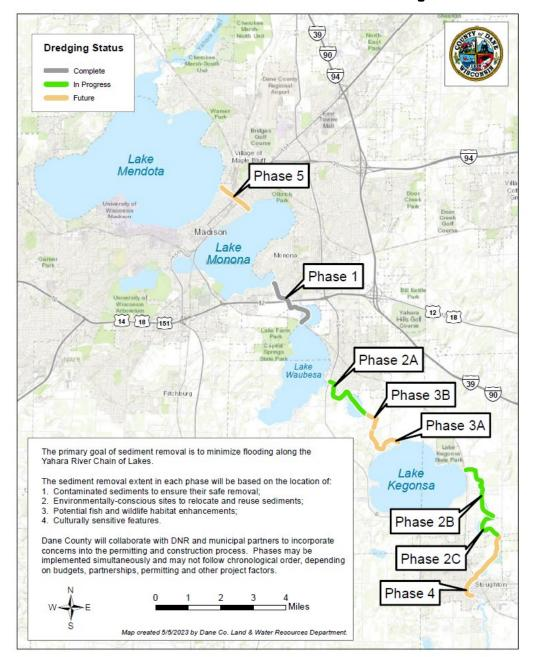
Green Lake = Normal Slow-no-wake Restrictions

Yellow Lake = Emergency Order: slow-no-wake within 500 feet of shore

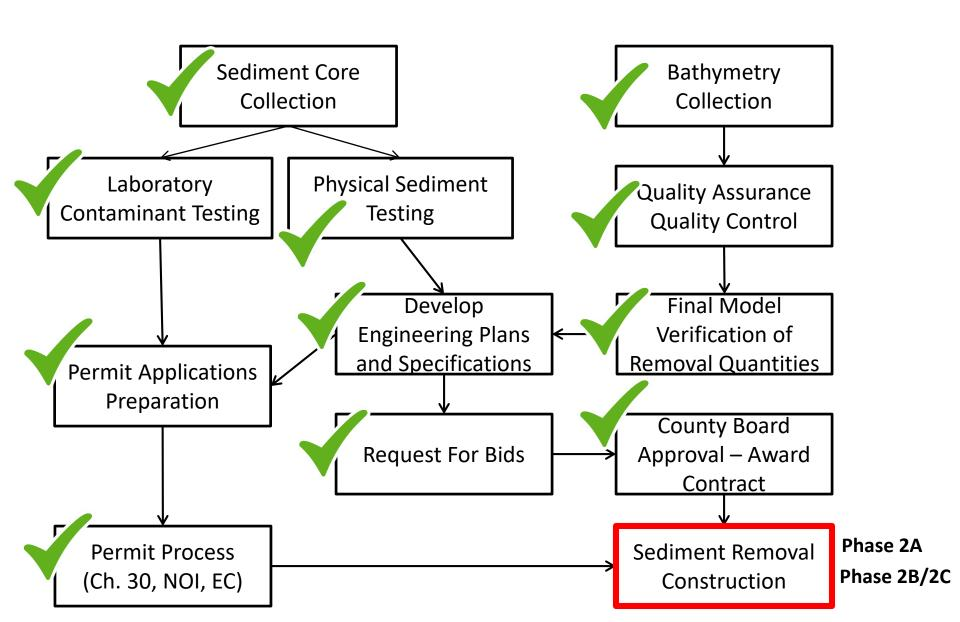
Red Lake = Emergency Order: slow-no-wake entire surface area

https://lwrd.countyofdane.com/slownowake#

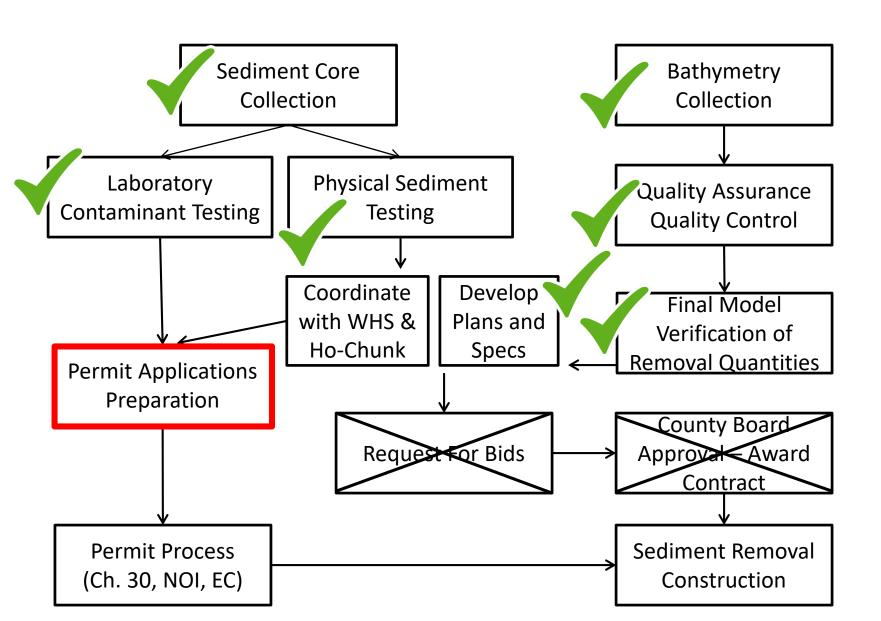
### **Sediment Removal Update**



#### **Phase 2 Status**



#### **Phase 3 Status**



## **Questions?**