Dane County Conditional Use Permit Application

Application Date	C.U.P Number
12/20/2022	DCPCUP-2022-02583
Public Hearing Date	

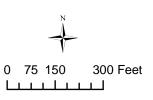
OWNER I	NFORMATION				AGENT INFORMATI	ION
OWNER NAME ARIF M KHAN & SADIA A	ARIF	Phone with Area Code (608) 444-9441	ICELL	NAME LUSITE LLC		Phone with Area Code (317) 507-4541
BILLING ADDRESS (Number, Stree 3486 COUNTY HIGHWAY N		•		SS (Number, Street VILSHIRE COU		
(City, State, Zip) MCFARLAND, WI 53558				tate, Zip) sville, IN 46062)	
E-MAIL ADDRESS				ADDRESS @cellusite.net		
ADDRESS/LOCA	TION 1	ADDRESS/LC	CATIC	ON 2	ADDRESS/LO	OCATION 3
ADDRESS OR LOCATIO	N OF CUP	ADDRESS OR LO	CATIO	N OF CUP	ADDRESS OR LO	CATION OF CUP
3486 County Road MN						
TOWNSHIP DUNN	SECTION 2	TOWNSHIP		SECTION	TOWNSHIP	SECTION
PARCEL NUMBERS IN	IVOLVED	PARCEL NUMB	ERS IN	VOLVED	PARCEL NUMBE	ERS INVOLVED
0610-021-824	5-0	-				-
		CUP DES	CRIPTI	ON		
174' Monopole Communic	cation Tower					
	DANE CO	UNTY CODE OF ORD	INANC	E SECTION		ACRES
10.103(9)						2.0
		DEED RESTRICTION REQUIRED?	N	Inspectors Initials	SIGNATURE:(Owner or A	Agent)
		Yes No		RUH1		
		Applicant Initials			PRINT NAME:	
COMMENTS: 174' MONO	OPOLE COMM	IUNICATION TOWE	R			
					DATE:	
				L		

Form Version 01.00.03



Legend





CUP 02583 ARIF M KHAN & SADIA ARIF



Dane County Department of Planning and Development

Zoning Division Room 116, City-County Building 210 Martin Luther King Jr. Blvd. Madison, Wisconsin 53703 (608) 266-4266

Application Fees							
General:	\$495						
Mineral Extraction:	\$1145						
Communication Tower:	\$1145 (+\$3000 RF eng review fee)						
DEPMIT EFEC DOUBLE FOR VIOLATIONS OF WHEN WORK HAS							

STARTED PRIOR TO ISSUANCE OF PERMIT

CONDITIONAL USE PERMIT APPLICATION

	CONDIT	IONAL OSL	I FIZIAII I Y	I I LICA	1014					
	_	APPLICAN	T INFORMATION	ON						
Property Owner Name:			Agent Name:							
Address (Number & Street	:		Address (Numbe	Address (Number & Street):						
Address (City, State, Zip):			Address (City, St	tate, Zip):						
Email Address:			Email Address:							
Phone#:			Phone#:							
		SITE IN	IFORMATION							
		3112 III								
Township:		Parcel Number	er(s):							
Section:		Property Add	ress or Location:							
Existing Zoning:	Proposed Zoning:	CUP Code Sec	ction(s):							
	DES	CRIPTION OF PR	OPOSED COND	DITIONAL U	SE					
	Type of conditional use permit (for example: limited family business, animal boarding, mineral extraction, or any other listed conditional use): Is this application being submitted to correct a violation? Yes No									
Provide a short but detaile	d description of the p	roposed conditional	use:							
		GENERAL APPLIC	CATION REQUI	REMENTS						
Applications will not b	ne accented until t	he annlicant has	met with dena	rtment sta	ff to review	w the annlicat	ion and			
determined that all no	•		-							
information from the	checklist below m	ust be included. I	Note that addi	tional appl	ication sub	mittal requir	ements			
apply for particular us	_		_			_	l/or			
potentially controvers	ial conditional use	es are strongly en	couraged to m	neet with st	taff prior to	submittal.				
☐ Complete attached [☐Site Plan drawn	☐ Detailed	☐ Written leg	ıal 🗆 🗆 Det	ailed written	☐ Application	on fee (non-			
information sheet for standards	to scale	operational plan	description boundaries		ement of	refunda	ble), payable to unty Treasurer			
I certify by my signati		•				•	•			
give permission for st	aff of the Dane Co	unty Department	of Planning an	nd Developr	nent to ent	ter my proper	ty for the			

purpose of collecting information to be used as part of the review of this application. I acknowledge that submittal of

Date:_

false or incorrect information may be grounds for denial of this application.

Owner/Agent Signature:

STANDARDS FOR CONDITIONAL USE PERMITS

Applicants must provide adequate evidence demonstrating to the Town and Dane County Zoning & Land Regulation Committee that the proposed conditional use satisfies the following 8 standards for approval, along with any additional standards specific to the applicable zoning district or particular use found in sections 10.220(1) and 10.103 of the code.

Please explain how the proposed land use will meet the following standards (attach additional pages, if necessary): 1. The establishment maintenance or operation of the conditional use will not be detrimental to or endanger the public health, safety, comfort or general welfare. 2. The uses, values, and enjoyment of other property in the neighborhood for purposes already permitted shall be in no foreseeable manner substantially impaired or diminished by establishment, maintenance or operation of the conditional use. 3. The establishment of the conditional use will not impede the normal and orderly development and improvement of the surrounding property for uses permitted in the district. 4. Adequate utilities, access roads, drainage and other necessary site improvements have been or are being made to accommodate the conditional use. 5. Adequate measures have been or will be taken to provide ingress and egress so designed as to minimize traffic congestion in the public streets. 6. That the conditional use shall conform to all applicable regulations of the district in which it is located. 7. The conditional use is consistent with the adopted town and county comprehensive plans. 8. If the conditional use is located in a Farmland Preservation (FP) Zoning district, the conditional use is subject to the following additional standards found in section 10.220(1). Attach additional pages, if necessary. Explain how the use and its location in the Farmland Preservation Zoning District are consistent with the purposes of the district: Explain how the use and its location in the Farmland Preservation Zoning district are reasonable and appropriate, considering alternative Explain how the use is reasonably designed to minimize the conversion of land from agricultural use or open space use: Explain how the use does not substantially impair or limit the current or future agricultural use of surrounding parcels zoned for agricultural use: Explain how construction damage to land remaining in agricultural use is minimized and repaired, to the extent feasible:

WRITTEN STATEMENT OF INTENT AND OPERATIONS PLAN

Applicants must provide a detailed written statement of intent describing the proposed conditional use along with an operational plan that explains how the conditional use will be operated. Please use the form below and provide responses, as applicable, to your proposed conditional use. Attach additional pages, if necessary.

Briefly describe the current uses of surrounding properties in the neighborhood.	
Briefly describe the current use(s) of the property on which the conditional use is proposed.	
Describe any existing or proposed signage, including size, location, and materials, consistent with the county's sign ordinance found in s. <u>10.800.</u>	
Describe any existing or proposed outdoor lighting along with any measures that will be taken to mitigate light-pollution impacts to neighboring proper The Zoning Administrator may require submittal of a photometric plan for outdoor lighting if deemed necessary to determine potential impacts to neighboring proper the Zoning Administrator may require submittal of a photometric plan for outdoor lighting if deemed necessary to determine potential impacts to neighboring proper the Zoning Administrator may require submittal of a photometric plan for outdoor lighting if deemed necessary to determine potential impacts to neighboring proper the Zoning Administrator may require submittal of a photometric plan for outdoor lighting if deemed necessary to determine potential impacts to neighboring proper the Zoning Administrator may require submittal of a photometric plan for outdoor lighting if deemed necessary to determine potential impacts to neighboring proper the Zoning Administrator may require submittal of a photometric plan for outdoor lighting if deemed necessary to determine potential impacts to neighboring proper the Zoning Administrator may require submittal of a photometric plan for outdoor lighting if deemed necessary to determine proper the Zoning Administrator may require submittal of a photometric plan for outdoor lighting along the Zoning Administrator may require submittal of a photometric plan for outdoor lighting along the Zoning Administrator may require submittal of a photometric plan for outdoor lighting along the Zoning Administrator may require submittal of a photometric plan for outdoor lighting along the Zoning Administrator may require submittal of a photometric plan for outdoor lighting along the Zoning Administrator may require submittal of a photometric plan for outdoor lighting along the Zoning Administrator may require submittal of a photometric plan for outdoor lighting along the Zoning Administrator may require submittal or a photometric plan for outdoor lighting along the Zoning Adminis	
Provide a listing of any hazardous, toxic or explosive materials to be stored on site, and any spill containment, safety or pollution prevention measures	
Describe anticipated daily traffic, types and weights of vehicles, and any provisions, intersection or road improvements or other measures proposed to accommodate increased traffic.	
List and describe any existing or proposed facilities for managing and removal of trash, solid waste and recyclable materials.	
List and describe existing or proposed sanitary facilities, including adequate private onsite wastewater treatment systems, associated with the proposed conditional use. For uses involving domestic pets or livestock, list and describe measures taken to address manure storage or management.	d
For proposals involving construction of new facilities and/or infrastructure, describe, as applicable, any measures being taken to ensure compliance wit county stormwater and erosion control standards under Chapter 11 of Chapter 14 , Dane County Code.	ίh
Describe any materials proposed to be stored outside and any activities, processing or other operations taking place outside an enclosed building.	
mitigate impacts to neighboring properties.	
List any anticipated noise, odors, dust, soot, runoff or pollution associated with the conditional use, along with any proposed measures that will be take	en to
List the number of employees, including both full-time equivalents and maximum number of personnel to be on the premises at any time.	
List the proposed days and hours of operation.	
Describe in detail the proposed conditional use. Provide the specific location of the use(s), type of equipment used, planned property improvements, including description / size of existing or proposed new buildings to be used, and any other relevant information. For existing or proposed commercial operations, provide the name of the business and describe the nature and type of business activity.	

APPLICATION CHECKLIST FOR A CONDITIONAL USE PERMIT

A scaled site plan and detailed operations plan must be submitted with your Conditional Use Permit application. Please use the checklist below to ensure you are submitting all required information applicable to your request. Please attach to your application form the required maps and plans listed below, along with any additional pages.

☐ SCALED SITE PLAN. Show sufficient detail on 11" x 17" paper. Include the following information, as applicable:
☐ Scale and north arrow.
☐ Date the site plan was created.
☐ Existing subject property lot lines and dimensions.
☐ Existing and proposed wastewater treatment systems and wells.
☐ All buildings and all outdoor use and/or storage areas, existing and proposed, including provisions for water and sewer.
☐ All dimension and required setbacks, side yards and rear yards.
□ Location and width of all existing and proposed driveway entrances onto public and private roadways, and of all interior roads or driveways.
☐ Location and dimensions of any existing utilities, easements or rights-of-way.
☐ Parking lot layout in compliance with s. 10.102(8).
□ Proposed loading/unloading areas.
☐ Zoning district boundaries in the immediate area. All districts on the property and on all neighboring properties must be clearly labeled.
☐ All relevant natural features, including navigable and non-navigable waters, floodplain boundaries, delineated wetland areas, natural drainage patterns, archeological features, and slopes over 12% grade.
□ Location and type of proposed screening, landscaping, berms or buffer areas if adjacent to a residential area.
☐ Any lighting, signs, refuse dumpsters, and possible future expansion areas.
□ NEIGHBORHOOD CHARACTERISTICS. Describe existing land uses on the subject and surrounding properties:
☐ Provide a brief written statement describing the current use(s) of the property on which the conditional use is proposed.
☐ Provide a brief written statement documenting the current uses of surrounding properties in the neighborhood.
ODERATIONS DIAM AND MARRATIVE Describe in detail the fall entire shows the site of the countries of the
☐ OPERATIONS PLAN AND NARRATIVE. Describe in detail the following characteristics of the operation, as applicable:
☐ Hours of operation.
□ Number of employees, including both full-time equivalents and maximum number of personnel to be on the premises at any time.
□ Number of employees, including both full-time equivalents and maximum number of personnel to be on the premises at any time. □ Anticipated noise, odors, dust, soot, runoff or pollution and measures taken to mitigate impacts to neighboring properties.
 □ Number of employees, including both full-time equivalents and maximum number of personnel to be on the premises at any time. □ Anticipated noise, odors, dust, soot, runoff or pollution and measures taken to mitigate impacts to neighboring properties. □ Descriptions of any materials stored outside and any activities, processing or other operations taking place outside an enclosed building.
 □ Number of employees, including both full-time equivalents and maximum number of personnel to be on the premises at any time. □ Anticipated noise, odors, dust, soot, runoff or pollution and measures taken to mitigate impacts to neighboring properties. □ Descriptions of any materials stored outside and any activities, processing or other operations taking place outside an enclosed building. □ Compliance with county stormwater and erosion control standards under Chapter 11, Dane County Code.
 Number of employees, including both full-time equivalents and maximum number of personnel to be on the premises at any time. □ Anticipated noise, odors, dust, soot, runoff or pollution and measures taken to mitigate impacts to neighboringproperties. □ Descriptions of any materials stored outside and any activities, processing or other operations taking place outside an enclosed building. □ Compliance with county stormwater and erosion control standards under Chapter 11 of Chapter 14, Dane County Code. □ Sanitary facilities, including adequate private onsite wastewater treatment systems and any manure storage or management plans approved by the Madison and Dane County Public Health Agency and/or the Dane County Land and Water Resources Department.
 Number of employees, including both full-time equivalents and maximum number of personnel to be on the premises at any time. □ Anticipated noise, odors, dust, soot, runoff or pollution and measures taken to mitigate impacts to neighboring properties. □ Descriptions of any materials stored outside and any activities, processing or other operations taking place outside an enclosed building. □ Compliance with county stormwater and erosion control standards under Chapter 11 of Chapter 14, Dane County Code. □ Sanitary facilities, including adequate private onsite wastewater treatment systems and any manure storage or management plans approved by the Madison and Dane County Public Health Agency and/or the Dane County Land and Water Resources Department. □ Facilities for managing and removal of trash, solid waste and recyclable materials.
 Number of employees, including both full-time equivalents and maximum number of personnel to be on the premises at any time. □ Anticipated noise, odors, dust, soot, runoff or pollution and measures taken to mitigate impacts to neighboring properties. □ Descriptions of any materials stored outside and any activities, processing or other operations taking place outside an enclosed building. □ Compliance with county stormwater and erosion control standards under Chapter 11 of Chapter 14, Dane County Code. □ Sanitary facilities, including adequate private onsite wastewater treatment systems and any manure storage or management plans approved by the Madison and Dane County Public Health Agency and/or the Dane County Land and Water Resources Department. □ Facilities for managing and removal of trash, solid waste and recyclable materials. □ Anticipated daily traffic, types and weights of vehicles, and any provisions, intersection or road improvements or other measures proposed to accommodate increased traffic.
 Number of employees, including both full-time equivalents and maximum number of personnel to be on the premises at any time. □ Anticipated noise, odors, dust, soot, runoff or pollution and measures taken to mitigate impacts to neighboringproperties. □ Descriptions of any materials stored outside and any activities, processing or other operations taking place outside an enclosed building. □ Compliance with county stormwater and erosion control standards under Chapter 11 of Chapter 14, Dane CountyCode. □ Sanitary facilities, including adequate private onsite wastewater treatment systems and any manure storage or management plans approved by the Madison and Dane County Public Health Agency and/or the Dane County Land and Water Resources Department. □ Facilities for managing and removal of trash, solid waste and recyclable materials. □ Anticipated daily traffic, types and weights of vehicles, and any provisions, intersection or road improvements or other measures proposed to accommodate increased traffic. □ A listing of hazardous, toxic or explosive materials stored on site, and any spill containment, safety or pollution prevention measures taken.
 Number of employees, including both full-time equivalents and maximum number of personnel to be on the premises at any time. □ Anticipated noise, odors, dust, soot, runoff or pollution and measures taken to mitigate impacts to neighboring properties. □ Descriptions of any materials stored outside and any activities, processing or other operations taking place outside an enclosed building. □ Compliance with county stormwater and erosion control standards under Chapter 11, Dane County Code. □ Sanitary facilities, including adequate private onsite wastewater treatment systems and any manure storage or management plans approved by the Madison and Dane County Public Health Agency and/or the Dane County Land and Water Resources Department. □ Facilities for managing and removal of trash, solid waste and recyclable materials. □ Anticipated daily traffic, types and weights of vehicles, and any provisions, intersection or road improvements or other measures proposed to accommodate increased traffic. □ A listing of hazardous, toxic or explosive materials stored on site, and any spill containment, safety or pollution prevention measures taken. □ Outdoor lighting and measures taken to mitigate light-pollution impacts to neighboring properties.
 Number of employees, including both full-time equivalents and maximum number of personnel to be on the premises at any time. □ Anticipated noise, odors, dust, soot, runoff or pollution and measures taken to mitigate impacts to neighboringproperties. □ Descriptions of any materials stored outside and any activities, processing or other operations taking place outside an enclosed building. □ Compliance with county stormwater and erosion control standards under Chapter 11 of Chapter 14, Dane CountyCode. □ Sanitary facilities, including adequate private onsite wastewater treatment systems and any manure storage or management plans approved by the Madison and Dane County Public Health Agency and/or the Dane County Land and Water Resources Department. □ Facilities for managing and removal of trash, solid waste and recyclable materials. □ Anticipated daily traffic, types and weights of vehicles, and any provisions, intersection or road improvements or other measures proposed to accommodate increased traffic. □ A listing of hazardous, toxic or explosive materials stored on site, and any spill containment, safety or pollution prevention measures taken.
 □ Number of employees, including both full-time equivalents and maximum number of personnel to be on the premises at any time. □ Anticipated noise, odors, dust, soot, runoff or pollution and measures taken to mitigate impacts to neighboring properties. □ Descriptions of any materials stored outside and any activities, processing or other operations taking place outside an enclosed building. □ Compliance with county stormwater and erosion control standards under Chapter 11 of Chapter 14, Dane County Code. □ Sanitary facilities, including adequate private onsite wastewater treatment systems and any manure storage or management plans approved by the Madison and Dane County Public Health Agency and/or the Dane County Land and Water Resources Department. □ Facilities for managing and removal of trash, solid waste and recyclable materials. □ Anticipated daily traffic, types and weights of vehicles, and any provisions, intersection or road improvements or other measures proposed to accommodate increased traffic. □ A listing of hazardous, toxic or explosive materials stored on site, and any spill containment, safety or pollution prevention measures taken. □ Outdoor lighting and measures taken to mitigate light-pollution impacts to neighboring properties. □ Signage, consistent with section 10.800.
 Number of employees, including both full-time equivalents and maximum number of personnel to be on the premises at any time. □ Anticipated noise, odors, dust, soot, runoff or pollution and measures taken to mitigate impacts to neighboring properties. □ Descriptions of any materials stored outside and any activities, processing or other operations taking place outside an enclosed building. □ Compliance with county stormwater and erosion control standards under Chapter 11 of Chapter 14, Dane CountyCode. □ Sanitary facilities, including adequate private onsite wastewater treatment systems and any manure storage or management plans approved by the Madison and Dane County Public Health Agency and/or the Dane County Land and Water Resources Department. □ Facilities for managing and removal of trash, solid waste and recyclable materials. □ Anticipated daily traffic, types and weights of vehicles, and any provisions, intersection or road improvements or other measures proposed to accommodate increased traffic. □ A listing of hazardous, toxic or explosive materials stored on site, and any spill containment, safety or pollution prevention measures taken. □ Outdoor lighting and measures taken to mitigate light-pollution impacts to neighboring properties. □ Signage, consistent with section 10.800. □ ADDITIONAL MATERIALS. Additional information is required for certain conditional uses listed in s. 10.103:
 □ Number of employees, including both full-time equivalents and maximum number of personnel to be on the premises at any time. □ Anticipated noise, odors, dust, soot, runoff or pollution and measures taken to mitigate impacts to neighboring properties. □ Descriptions of any materials stored outside and any activities, processing or other operations taking place outside an enclosed building. □ Compliance with county stormwater and erosion control standards under Chapter 11 of Chapter 14, Dane County Code. □ Sanitary facilities, including adequate private onsite wastewater treatment systems and any manure storage or management plans approved by the Madison and Dane County Public Health Agency and/or the Dane County Land and Water Resources Department. □ Facilities for managing and removal of trash, solid waste and recyclable materials. □ Anticipated daily traffic, types and weights of vehicles, and any provisions, intersection or road improvements or other measures proposed to accommodate increased traffic. □ A listing of hazardous, toxic or explosive materials stored on site, and any spill containment, safety or pollution prevention measures taken. □ Outdoor lighting and measures taken to mitigate light-pollution impacts to neighboring properties. □ Signage, consistent with section 10.800. □ ADDITIONAL MATERIALS. Additional information is required for certain conditional uses listed in s. 10.103: □ Agricultural entertainment, special events, or outdoor assembly activities anticipating over 200 attendees must file an event plan.
 Number of employees, including both full-time equivalents and maximum number of personnel to be on the premises at any time. □ Anticipated noise, odors, dust, soot, runoff or pollution and measures taken to mitigate impacts to neighboring properties. □ Descriptions of any materials stored outside and any activities, processing or other operations taking place outside an enclosed building. □ Compliance with county stormwater and erosion control standards under Chapter 11 of Chapter 14, Dane CountyCode. □ Sanitary facilities, including adequate private onsite wastewater treatment systems and any manure storage or management plans approved by the Madison and Dane County Public Health Agency and/or the Dane County Land and Water Resources Department. □ Facilities for managing and removal of trash, solid waste and recyclable materials. □ Anticipated daily traffic, types and weights of vehicles, and any provisions, intersection or road improvements or other measures proposed to accommodate increased traffic. □ A listing of hazardous, toxic or explosive materials stored on site, and any spill containment, safety or pollution prevention measures taken. □ Outdoor lighting and measures taken to mitigate light-pollution impacts to neighboring properties. □ Signage, consistent with section 10.800. □ ADDITIONAL MATERIALS. Additional information is required for certain conditional uses listed in s. 10.103:
 □ Number of employees, including both full-time equivalents and maximum number of personnel to be on the premises at any time. □ Anticipated noise, odors, dust, soot, runoff or pollution and measures taken to mitigate impacts to neighboring properties. □ Descriptions of any materials stored outside and any activities, processing or other operations taking place outside an enclosed building. □ Compliance with county stormwater and erosion control standards under Chapter 11 of Chapter 14, Dane County Code. □ Sanitary facilities, including adequate private onsite wastewater treatment systems and any manure storage or management plans approved by the Madison and Dane County Public Health Agency and/or the Dane County Land and Water Resources Department. □ Facilities for managing and removal of trash, solid waste and recyclable materials. □ Anticipated daily traffic, types and weights of vehicles, and any provisions, intersection or road improvements or other measures proposed to accommodate increased traffic. □ A listing of hazardous, toxic or explosive materials stored on site, and any spill containment, safety or pollution prevention measures taken. □ Outdoor lighting and measures taken to mitigate light-pollution impacts to neighboring properties. □ Signage, consistent with section 10.800. □ ADDITIONAL MATERIALS. Additional information is required for certain conditional uses listed in s. 10.103: □ Agricultural entertainment, special events, or outdoor assembly activities anticipating over 200 attendees must file an event plan.
□ Number of employees, including both full-time equivalents and maximum number of personnel to be on the premises at any time. □ Anticipated noise, odors, dust, soot, runoff or pollution and measures taken to mitigate impacts to neighboringproperties. □ Descriptions of any materials stored outside and any activities, processing or other operations taking place outside an enclosed building. □ Compliance with county stormwater and erosion control standards under Chapter 11 of Chapter 14, Dane County Code. □ Sanitary facilities, including adequate private onsite wastewater treatment systems and any manure storage or management plans approved by the Madison and Dane County Public Health Agency and/or the Dane County Land and Water Resources Department. □ Facilities for managing and removal of trash, solid waste and recyclable materials. □ Anticipated daily traffic, types and weights of vehicles, and any provisions, intersection or road improvements or other measures proposed to accommodate increased traffic. □ A listing of hazardous, toxic or explosive materials stored on site, and any spill containment, safety or pollution prevention measures taken. □ Outdoor lighting and measures taken to mitigate light-pollution impacts to neighboring properties. □ Signage, consistent with section 10.800. □ ADDITIONAL MATERIALS. Additional information is required for certain conditional uses listed in s. 10.103: □ Approximate the properties of large animal boarding must provide additional information in site and operations plans.

Cellusite, LLC

December 6, 2022

Mr. Majid Allan County of Dane Department of Planning and Development City-County Building, Room 116 210 Martin Luther King Jr. Blvd. Madison, WI 53703

Re: Application for Conditional Use Permit – Telecommunication Tower

Property Address: 3486 County Highway MN, McFarland, WI 53589 (Town of

Dunn)

Applicants: CelluSite, LLC, agent for Iron Mountain Towers, LLC dba TowerKing

and DISH Wireless LLC

Parcel Owner: Arif M. Kahn and Sadia Arif

Dear Mr. Allan:

Enclosed for consideration please find Iron Mountain Towers, LLC dba TowerKing ("TowerKing") and DISH Wireless LLC's ("DISH") (TowerKing and DISH, collectively, the "Applicants") Conditional Use Permit Application (the "Application") to construct a multicarrier wireless telecommunication tower and associated facilities (the "Wireless Communications Facility"). I serve as agent for Applicants.

The Wireless Communications Facility has been designed to accommodate additional providers (carriers, wireless internet providers and E911) interested in improving service within the greater area of the Village of McFarland, the Town of Dunn, and along a portion of Interstate 90/39 in Dane County. TowerKing actively markets its tower sites for collocation to all communications users and offers competitive business terms, which are attractive to its customers. We have approached this project thoughtfully, with an emphasis on blending the needs of the local citizenry with the goals of the Applicants.

The proposed facility meets the guidelines in Wis. Stat. § 66.0404 (the "Wireless Siting Law").¹ It includes a 170-foot galvanized steel monopole, with a 4-foot lightning rod, for an overall structure height of 174 feet (the "Tower").

WIRELESS SITING LAW

The Wireless Siting Law sets forth six (6) requirements which must be included in an application to construct a new tower.² Those requirements, and the Applicants' responses to those requirements, follow. It is my belief that this information and related enclosures fulfill the requirements of the Wireless Siting Law.

1. The name and business address of, and the contact individual of, the applicant.

Applicants:	Contact Individual:
Iron Mountain Towers, LLC dba TowerKing	Derek McGrew / CelluSite, LLC
c/o Grant Phillips	103 Wilshire Court
23434 Elliot Road	Noblesville, IN 46062
Defiance, OH 43512	(317) 507-4541
(419) 438-7587	derek@cellusite.net
DISH Wireless LLC	Jennifer Dokos
8040 Excelsior Drive, Suite 400	Sr. Site Acquisition Specialist – Wireless
Madison, WI 53717	Nashville Market – SDF
	Office: (678) 988-1600
	<u>jennifer.dokos@dish.com</u>

2. The location of the proposed or affected support structure.

HB: 4892-8752-6957.1

-

¹ The Wireless Siting Law provides that a political subdivision may regulate the siting and construction of a new mobile service support structure and facilities only as provided in Wis. Stat. § 66.0404 and further provides that any ordinances in effect that are inconsistent with Wis. Stat. § 66.0404 may not be applied to, or enforced against, the activity. Wis. Stat. § 66.0404(h) & (i).

² The six requirements are found at Wis. Stat. § 66.0404(2)(b).

Applicants propose to construct a mobile service facility and related mobile support service structure, as defined by the Wireless Siting Law, at 3486 County Highway MN, which bears Parcel ID # 028/0610-021-8245-0 (the "**Property**").

The Tower will be constructed by TowerKing and located within a $100' \times 100'$ leased area (the "**Leased Premises**"), of which $50' \times 50'$ will be fenced and located in the northeastern portion of the Property and as depicted in the enclosed survey and construction drawings (the "**Construction Drawings**") marked as <u>Exhibit A</u>.

3. The location of the proposed mobile service facility.

The Wireless Siting Law defines "mobile service facility" as:

the set of equipment and network components, including antennas, transmitters, receivers, base stations, power supplies, cabling, and associated equipment, that is necessary to provide mobile service to a discrete geographic area, but does not include the underlying support structure.³

The Construction Drawings depict where the mobile service facility will be located on the Property (the mobile service facility and the Tower, collectively, the "Installation"). As noted on the enclosed Construction Drawings, sheet C-1, DISH will attach its equipment on the Tower at the 160-foot centerline. DISH will route its coax/cabling through the interior of the Tower and install its equipment near the base of the Tower within a fenced compound within the Leased Premises. The Installation is designed to accommodate three (3) additional wireless providers besides DISH.

4. If the application is to substantially modify an existing support structure, a construction plan which describes the proposed modifications to the support structure and the equipment and network components, including antennas, transmitters, receivers, base stations, power supplies, cabling, and related equipment associated with the proposed modifications.

The application proposes installation of a new Tower; therefore, the requirements of this section are not applicable.

.

³ Wis. Stat. § 66.0404(1)(L).

5. If the application is to construct a new mobile service support structure, a construction plan which describes the proposed mobile services support structure and the equipment and network components, including antennas, transmitters, receivers, base stations, power supplies, cabling, and related equipment to be placed on or around the new mobile service support structure.

The Construction Drawings provide this information.

6. If an application is to construct a new mobile service support structure, an explanation as to why the applicant chose the proposed location and why the applicant did not choose collocation, including a sworn statement from an individual who has responsibility over the placement of the mobile service support structure attesting that collocation within the applicant's search ring would not result in the same mobile service functionality, coverage, and capacity; is technically infeasible; or is economically burdensome to the mobile service provider.

Enclosed is a sworn statement prepared by a DISH radio frequency engineer (the "DISH Sworn Statement") marked as <u>Exhibit B</u>. The DISH Sworn Statement includes the search ring which defines the precise geographic area where an additional cell site is needed to expand network coverage or capacity. Contributing factors for search ring placement and shape include the surrounding topography, the demographics and even whether the surrounding areas are urban, suburbs or open land.

The DISH Sworn Statement outlines why the proposed location was selected and attests there are no existing structures of sufficient height available for collocation within the search ring, making collocation technically infeasible. In fact, there are no available sites within the search ring, and the proposed site is the best candidate to meet DISH's network design needs.

SETBACKS

The Tower meets the RR-2 Rural Residential Zoning District minimum front setback for structures of 63 feet from the town road center line; the minimum side yard setback of 10 feet from the lot line; and the minimum rear yard setback of 10 feet from the rear lot line (Section 10.242). There are no existing telecommunications towers within the search ring or close enough to the search ring to meet the coverage and capacity needs of DISH.

ADDITIONAL DISCUSSION

TowerKing is a national owner and operator of wireless communications infrastructure. TowerKing proposes to operate the Installation within the Leased Premises and will own the Tower. DISH will install its equipment on the Tower and place ground equipment within the Leased Premises. It is not uncommon for wireless telecommunications service providers to partner with companies like TowerKing to site development projects.

The proposed Installation results from the needs of DISH. In 2020, DISH became a nationwide U.S. wireless carrier through the acquisition of Boost Mobile and as part of the regulatory review process of the merger between Sprint and T-Mobile. DISH is building the nation's first virtualized, standalone 5G broadband network, and has also determined a need for coverage within the immediate area.

The Installation will include a 12-foot-wide access and utility easement from the existing driveway off of County Road MN. The access and utility easement will require only minimal improvement.

The Installation will provide a great benefit in providing high quality, technologically advanced wireless communication services to the area. The Installation will conform to all applicable laws and regulations, including the national standard's seventh revision for Steel Antenna Towers and Antenna Supporting Structures published by the Telecommunications Industry Association (ANSI/TIA 222-G), Federal Communications Commission, and Federal Aviation Administration ("FAA"). The FAA Determination of No Hazard, which further negates any risk posed by the Tower, is attached and marked as Exhibit C.

The Installation will fill the void for wireless coverage within the immediate geographic area of the site. Once constructed, the Installation will negate requests for additional towers in the area.

The Property is in the RR-2 Rural Residential (2 to 4 acres) Zoning District (the "**RR-2 District**"), which is described in Section 10.242 of the County's Zoning Ordinance. The Leased Premises has been positioned upon the Property in a location to best fit with the current uses of the Property, as well as the surrounding properties. Photo simulations are included at marked as <u>Exhibit D</u>. The Installation will require no public financial contribution or result in any additional expenses public facilities and services.

The communication services offered by DISH are expected to be used by the general public, providing an economic asset to the community. The Installation will enhance E-911 services, further protecting public health, safety, and welfare within the area. Besides strengthening coverage, the Tower will facilitate deployment of next generation technology.

The Installation will be unmanned and will not be lighted. No parking or employee facilities are required. DISH's technicians will visit the site periodically, typically a couple hours once per month, for the security monitoring, testing, monitoring, and maintenance of its equipment. TowerKing will also visit the site periodically to monitor the maintenance and security of the facility. The facility will not generate recognizable traffic. Noise level is limited to periodic generator operation.

DANE COUNTY COMMUNICATION TOWER ORDINANCE

Dane County regulates wireless siting via Section 10.103(9) of its Code of Ordinances (the "Dane County Communication Tower Ordinance" or the "County Ordinance"). The Application meets the applicable provisions of the Ordinance, when read in conjunction with the Wireless Siting Law. The requirements of the County Ordinance, and the Applicants' responses to those requirements, follow. This information and related enclosures fulfill the applicable requirements of the County Ordinance.

- Section 10.103(9)(b)1.a.i.
 - Contact information for the Applicants is provided above. FCC license numbers are set forth in the FCC Radio Station Authorizations enclosed with this Application and marked as <u>Exhibit E</u>.
- Section 10.103(9)(b)1.a.ii.
 - o See the Construction Drawings, sheet T-1.
- Section 10.103(9)(b)1.a.iii.
 - o See FCC Radio Station Authorizations.
- Sections 10.103(9)(b)1.b.i. and 10.103(9)(b)1.b.ii.
 - See DISH Sworn Statement.
- Section 10.103(9)(b)1.c.

- See Search Ring, Tower Map & Existing Residences Map enclosed with this Application and marked as <u>Exhibit F</u>.
- Section 10.103(9)(b)1.d.
 - o This information has been provided directly to the County's third-party engineering consultant.
- Sections 10.103(9)(b)1.e. & 10.101(6)
 - See the Construction Drawings and Search Ring, Tower Map & Existing Residences Map.
- Section 10.103(9)(b)1.f.
 - See the Construction Drawings.
 - o The Tower will not be lighted per the FAA Determination of No Hazard.
 - See Photo Simulations.
 - Notification to other carriers has been provided via email. See <u>Exhibit H</u>, attached.
 - Notification to nearby airports will have been provided per the FAA
 Determination of No Hazard.

TOWN OF DUNN COMMUNICATION TOWERS ORDINANCE

To the extent it is not inconsistent with, or preempted by, Wis. Stat. § 66.0404, the Town of Dunn also regulates the construction and operation of communication towers via Ordinance No. 12-5 (the "Town of Dunn Communication Tower Ordinance" or the "Town Ordinance"). The Application will meet the applicable provisions of the Town Ordinance. This Application provides much of what is required by the Town Ordinance, which overlaps with Wis. Stat. § 66.0404 and the County Ordinance. Applicants will subsequently furnish to the Town any information that is not addressed by this Application.

STANDARDS FOR CONDITIONAL USE PERMITS

1. The establishment maintenance or operation of the conditional use will not be detrimental to or endanger the public health, safety, comfort or general welfare.

The proposed Tower will not be detrimental to or endanger the public health, safety, comfort or general welfare. The Tower does not generate noise, traffic, sounds, odors, or any

nuisance that would be detrimental to the residents of the County or Town. At the same time, the Tower will increase telecommunication connectivity, Wi-Fi, and access to emergency services.

2. The uses, values, and enjoyment of other property in the neighborhood for purposes already permitted shall be in no foreseeable manner substantially impaired or diminished by establishment, maintenance or operation of the conditional use.

The proposed use will not foreseeably substantially impair or diminish the uses, values and enjoyment of other property in the area. The properties immediately to the north, east, and south of the Property are all open space/agriculturally-zoned parcels, the uses of which will not be affected by the Tower. The Tower is set back as far as possible from west property line (and abutting single-family residence uses), and the parcels to the north, east, and south are all agriculturally-zoned (A-1 (Agricultural Transition) and FP-35 (General Farmland Preservation)). The proposed Tower is a monopole, rather than a lattice tower, and will not require guy wires. It is minimally invasive from a visual standpoint as provided in the Photo Simulations. Further, the enclosure will be screened by a wood fence and vegetation.

3. The establishment of the conditional use will not impede the normal and orderly development and improvement of the surrounding property for uses permitted in the district.

The proposed use will not impede the normal and orderly development and improvement of the surrounding properties. The small footprint of the proposed site will allow the Property to be used as permitted and the proposed use will not impede the normal and orderly development and improvement of the surrounding agriculturally-zoned properties to the north, east, and south.

4. Adequate utilities, access roads, drainage and other necessary site improvements have been or are being made to accommodate the conditional use.

All access and utilities are provided as indicated in the Construction Drawings. The Tower will not have an impact on water, septic, or storm water management, nor generate traffic requiring (one additional vehicle a month) infrastructure improvement. The approval of this Application will add an additional utility for the surrounding public to use.

5. Adequate measures have been or will be taken to provide ingress and egress so designed as to minimize traffic congestion in the public streets.

As provided in the Construction Drawings, the Tower will be accessible via an extension of an existing driveway. The use will only generate additional traffic of one vehicle per month.

6. That the conditional use shall conform to all applicable regulations of the district in which it is located.

The Tower conforms to all applicable regulations in the district in which it will be located as provided in this letter. The Tower is designed to fail at a location that will result in a fall radius of less than 35 feet⁴ and the Installation will be screened by an eight-foot wooden fence and vegetation.

7. The conditional use is consistent with the adopted town and county comprehensive plans.

The Tower is consistent with the Comprehensive Plans of the Town and County. Specifically, the proposed use is consistent with the County's goal to ensure that its residents continue to enjoy high quality community services and facilities. Similarly, the proposed use further the goals of the Town, as its Plan recognizes that "[a]ccess to communication facilities is very important to the modern economy" and while "[s]everal communication companies provide services to the Town of Dunn ... the quality of these services depends upon the capacity of the ... towers serving the Town."⁵

It not only will provide the services identified as an existing need by at least one carrier but provides the infrastructure to provide for the County's and Town's future needs as telecommunications service (and wireless Internet service) have become a necessary and indispensable need for residents and businesses. Indeed, the proposed use is also consistent with the County's economic development goals as it allows residents to perform daily tasks and improves businesses opportunities. At the same time, the proposed Tower will be located on a portion of the Property that is set back from the nearest properties with residential use and will not interfere with the surrounding agricultural uses.

HB: 4892-8752-6957.1

_

⁴ See attached Fall Zone Letter marked as Exhibit G.

⁵ Town of Dunn Comprehensive Plan at A-21.

8. If the conditional use is located in a Farmland Preservation (FP) Zoning district, the conditional use is subject to the following additional standards found in section 10.220(1). Attach additional pages, if necessary.

Not applicable.

CONCLUSION

We look forward to working with you to help advance wireless communications to the residents, guests, and workforce in the area. Please contact me at (317) 507-4541 or by e-mail at derek@cellusite.net if you have questions or require additional information.

Very truly yours,

CELLUSITE, LLC

By: /s/ Derek McGrew

Derek McGrew Agent for Iron Mountain Towers, LLC dba TowerKing and DISH Wireless, LLC

Enclosures (Exhibits A-G)

cc: Attorney Jake Remington, Husch Blackwell LLP (legal counsel for Applicants)

NOTE:

FOR SITES WHERE A CRANE IS NECESSARY, THE CONTRACTOR SHALL CONFIRM AN UNOBSTRUCTED ROUTE FOR THE CRANE FROM PUBLIC ROAD TO TOWER SITE PRIOR TO CONSTRUCTION. NO AERIAL OBSTRUCTIONS UNDER FIFTEEN FEET ABOVE GRADE, INCLUDING AERIAL UTILITY LINES, ARE ALLOWED ALONG SAID CRANE POLITE.



EXHIBIT A

McFARLAND

DRAWING INDEX

T-1 TITLE SHEET

S-1 SURVEY PLAN

S-2 ENLARGED SITE PLAN

C-1 TOWER ELEVATION & DETAILS

C-2 SHELTER ELEVATIONS

C-3 FOUNDATION PLAN & DETAILS

C-4 ICE BRIDGE & FENCE DETAILS

C-5 GENERAL NOTES

E-2

E-1 ELECTRICAL NOTES & DETAILS

SINGLE LINE DIAGRAM & DETAILS

E-3 GROUNDING DETAILS

E-4 GROUNDING DETAILS

E-5 GROUNDING NOTES & DETAILS

NOTES

CONCRETE AND REINFORCING STEEL NOTES
APPLICABLE BUILDING CODES AND STANDARDS
SITE WORK GENERAL NOTES
STRUCTURAL STEEL NOTES
GROUNDING NOTES
ELECTRICAL INSTALLATION NOTES
GENERAL NOTES

(SEE PAGE C-5) (SEE PAGE C-5) (SEE PAGE C-5) (SEE PAGE C-5)

(SEE PAGE C-5) (SEE PAGE E-5) (SEE PAGE E-1)

(SEE PAGE E-1) (SEE PAGE C-5) CIVIL ENGINEER

LANDTECH PROFESSIONAL SURVEYING AND ENGINEERING 1275 McGREGOR WAY GRAWN, MI 49637 P.O. BOX 193 PHONE: (231) 943-0050 SURVEYOR

LANDTECH PROFESSIONAL SURVEYING AND ENGINEERING 1275 McGREGOR WAY GRAWN, MI 49637 P.O. BOX 193 PHONE: (231) 943-0050

DIRECTIONS TO SITE:

FROM DANE COUNTY REGIONAL AIRPORT [4000 INTERNATIONAL LN, MADISON WI] ON INTERNATIONAL LN (NORTH), TURN LEFT (SOUTH-EAST) ONTO ANDERSON ST. TURN RIGHT (SOUTH) ONTO US-51 [N STOUGHTON RD]. KEEP RIGHT ONTO RAMP. TURN LEFT (EAST) ONTO SIGGELKOW RD. TURN RIGHT (SOUTH) ONTO HOLSCHER RD. TURN LEFT (EAST) ONTO CR-MN [COUNTY ROAD MM]. TURN LEFT (NORTH) ONTO ACCESS DRIVE





PROJECT INFORMATION

SCOPE OF WORK:

UNMANNED TELECOMMUNICATIONS FACILITY

TYPE OF CONSTRUCTION

PROJECT TYPE: PROPOSED 170' MONOPOLE

SITE ADDRESS:

3486 COUNTY HIGHWAY MN MCFARLAND VILLAGE, WI 53558

TOWER INFORMATION:

(LATITUDE & LONGITUDE BASED ON NAD1983)

LATITUDE: 43° 01' 01.0"N LONGITUDE: 89° 16' 15.4"W

PROPOSED RAD CENTER HEIGHT: 160' AGL.

SQUARE FOOTAGE:

PROPOSED LEASE AREA: 10,000 SQ. FT.

PROPERTY OWNERS:

KHAN M. & SADIA ARIF 3486 COUNTY HIGHWAY MN McFARLAND VILLAGE, WI 53558

PARCEL NUMBER (TAX I.D.):

061002182450

OCCUPANT LOAD:

UNOCCUPIED

PARKING REQUIREMENTS:

ADDITIONAL PARKING REQUIRED: NONE

EXISTING PARKING MODIFICATIONS: NONE REQUIRED





TOWER KING 23434 ELLIOTT ROAD, DEFIANCE, OH 43512 PH: (419) 782-8591

MCFARLAND

								SHFFT T-1
3	09/29/22	REV'D ZONING PER CLIENT			TLR	MM	MM	SHEET I-I
2	09/15/22	REV'D PER CLIENT-ARBORVITAE, FENCING			TLR	MM	MM	
1	09/07/22	REV'D TOWER-RAD CENTER HEIGHT			TLR	MM	MM	TITLE SHEET
0	08/17/22	ISSUED FOR REVIEW			TLR	MM	MM	
NO.	DATE	RE	REVISIONS		BY	CHK	APP'D	DRAWING NUMBER
SCALE: AS SHOWN DE		OWN	DESIGNED BY: MM	DRAW	VN BY: TI	_R		22359001

LATITUDE & LONGITUDE

LATITUDE AND LONGITUDE OF SITE ARE BASED ON NAD 83. LATITUDE: 43° 01' 01 0" N

LONGITUDE: 89° 16' 15.4" W

GROUND ELEVATION AT TOWER BASE: 889' AMSL

ELEVATIONS ARE BASED ON NAVD88

SITE INFORMATION

SITE ADDRESS: 3486 COUNTY HIGHWAY MN MCFARLAND VILLAGE, WI 53558

PROPERTY OWNER: KHAN M. & SADIA ARIF 3486 COUNTY HIGHWAY MN McFARLAND VILLAGE, MN 53558

ZONING INFORMATION

SUBJECT SITE ZONING: RURAL RESIDENTIAL

ADJACENT ZONING:

NORTH: A1 AGRICULTURAL TRANSITION SOUTH: FARMLAND PRESERVATION EAST: A1 AGRICULTURAL TRANSITION

WEST: RESIDENTIAL

TOWER SETBACKS:

FRONT: 100% TOWER HEIGHT (170') 100% TOWER HEIGHT (170') SIDES: 100% TOWER HEIGHT (170')

GENERAL NOTES

NO PROPOSED MUNICIPAL SEWER OR WATER UTILITIES ARE REQUIRED FOR THIS SITE. FINISH GRADE WILL MATCH EXISTING CONTOUR. THERE WILL BE NO CHANGE IN DRAINAGE PATTERN DUE TO THE PROPOSED INSTALLATION. NO SIGNIFICANT RUNOFF IS GENERATED BY THE PROPOSED INSTALLATION. NO HAZARDOUS MATERIALS WILL BE USED, PROCESSED OR STORED AT THE SITE TOWER LIGHTING SHALL CONFORM TO FAA STANDARDS AS REQUIRED ALL WORK SHALL CONFORM TO FAA & FCC REGULATIONS.

PARENT PARCEL (PER DOCUMENT #: 4466976)

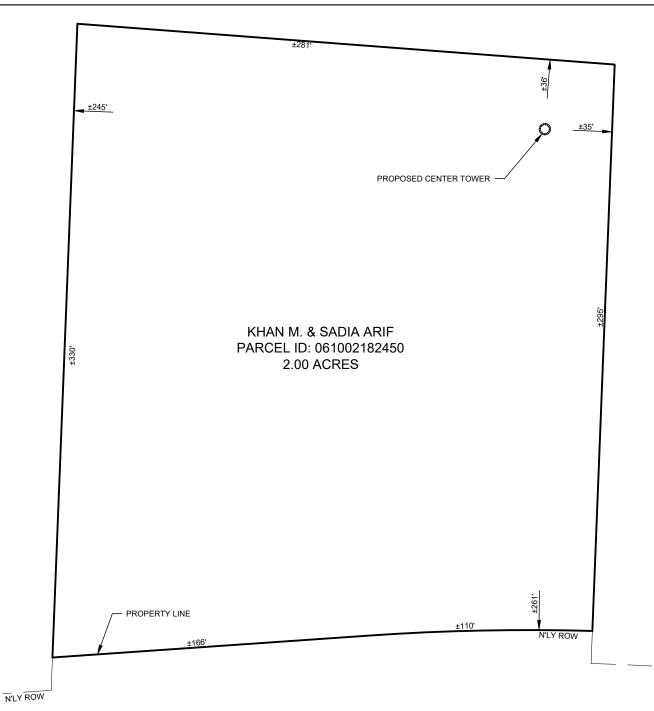
PART OF THE NE 1/4 OF THE NE 1/4 AND THE NW 1/4 OF THE NE 1/4, SECTION 2, TOWN 6 NORTH, RANGE 10 EAST, TOWN OF DUNN, DANE COUNTY, WISCONSIN, DESCRIBES AS FOLLOWS: COMMENCING AT THE NORTH QUARTER CORNER OF SAID SECTION 2; THENCE N87°31'06"E (RECORDED EAST), 1300.93 FEET ALONG THE NORTH LINE OF THE NE 1/4 OF SAID SECTION 2; THENCE S02°15'12"W (RECORDED AS S04°44'10"W), 380.63 FEET TO THE CENTERLINE OF C.T.H. "MN"; THENCE N86°02'15"E, 171.26 FEET ALONG THE CENTERLINE OF C.T.H. "MN" TO A POINT OF CURVATURE; THENCE CONTINUING ALONG SAID CENTERLINE OF SAID C.T.H. "MN" TO THE RIGHT WITH A CENTRAL ANGLE OF 05°31'18". A RADIUS OF 1195.92 FEET AND A LONG CORD OF N88°48'54"E, 110.36 FEET; THENCE N02°15'12"E, 339.88 FEET; THENCE N85°39'48"W, 280.63 FEET TO THE POINT OF BEGINNING; CONTAINING 101,230 SQUARE FEET (2.32 ACRES), 87,140 SQUARE FEET (2.00 ACRES) EXCLUDING C.T.H. "MN" RIGHT-OF-WAY. SUBJECT TO ALL EASEMENTS OF RECORD.

TOWER KING LEASE AREA DESCRIPTION

A PART OF THE NORTHEAST 1/4 OF SECTION 2, TOWNSHIP 6 NORTH, RANGE 10 EAST, DUNN TOWNSHIP, DANE COUNTY, WISCONSIN, DESCRIBED AS: COMMENCING AT THE NORTH 1/4 CORNER OF SAID SECTION; THENCE NORTH 87°31'27" EAST ALONG THE NORTH LINE OF SAID SECTION A DISTANCE OF 1.341.03 FEET: THENCE SOUTH 02°15'12" WEST A DISTANCE OF 769.15 FEET TO THE NORTHWEST CORNER OF THE PARENT PARCEL; THENCE SOUTH 85°39'48" EAST ALONG THE NORTH LINE OF SAID PARCEL A DISTANCE OF 170.56 FEET; THENCE SOUTH 02°15'12" WEST A DISTANCE OF 6.07 FEET TO THE POINT OF BEGINNING; THENCE SOUTH 87°44'48" EAST A DISTANCE OF 100.00 FEET; THENCE SOUTH 02°15'12" WEST A DISTANCE OF 100.00 FEET: THENCE NORTH 87°44'48" WEST A DISTANCE OF 100.00 FEET; THENCE NORTH 02°15'12" EAST A DISTANCE OF 100.00 FEET. CONTAINING 10,000.00 SQUARE FEET

TOWER KING ACCESS/UTILITY EASEMENT DESCRIPTION

A 20 FOOT WIDE EASEMENT OVER/UNDER AND ACROSS ALL THAT PART OF THE NORTHEAST 1/4 OF SECTION 2. TOWNSHIP 6 NORTH, RANGE 10 EAST, DUNN TOWNSHIP, DANE COUNTY, WISCONSIN, DESCRIBED AS: COMMENCING AT THE NORTH 1/4 CORNER OF SAID SECTION; THENCE NORTH 87°31'27" EAST ALONG THE NORTH LINE OF SAID SECTION A DISTANCE OF 1,341.03 FEET; THENCE SOUTH 02°15'12" WEST A DISTANCE OF 769.15 FEET TO THE NORTHWEST CORNER OF THE PARENT PARCEL; THENCE SOUTH 85°39'48" EAST ALONG THE NORTH LINE OF SAID PARCEL A DISTANCE OF 170.56 FEET; THENCE SOUTH 02°15'12" WEST A DISTANCE OF 6.07 FEET TO THE NORTHWEST CORNER OF THE TOWER KING LEASE; THENCE SOUTH 87°44'48" EAST ALONG THE NORTHERLY LINE OF SAID LEASE DISTANCE OF 100.00 FEET TO THE NORTHEAST CORNER OF SAID LEASE; THENCE SOUTH 02°15'12" WEST ALONG THE EASTERLY LINE OF SAID LEASE A DISTANCE OF 100,00 FEET TO THE SOUTHEAST CORNER OF SAID LEASE: THENCE NORTH 87°44'48" WEST ALONG THE SOUTHERLY LINE OF SAID LEASE A DISTANCE OF 36.00 FEET AND THE POINT OF BEGINNING; THENCE SOUTH 03°00'44" WEST A DISTANCE OF 194.74 FEET TO THE NORTHERLY RIGHT-OF-WAY OF C.T.H. "MN" RD (WIDTH VARIES, PUBLIC); THENCE WESTERLY ALONG SAID RIGHT-OF-WAY A DISTANCE OF 20.06 FEET, ALONG A CURVE TO THE LEFT, HAVING A RADIUS OF 1,195.92 FEET, A CENTRAL ANGLE OF 00°57'41", AND CHORD BEARING SOUTH 88°46'43" WEST 20.06 FEET; THENCE NORTH 03°00'44" EAST A DISTANCE OF 194.74 FEET TO THE SOUTH LINE OF SAID LEASE; THENCE SOUTH 87°44'48" EAST ALONG SAID LEASE LINE A DISTANCE OF 20.00 FEET TO THE POINT OF BEGINNING. CONTAINING 3,906.50 SQUARE FEET OR 0.09 ACRES.



C.T.H. "MN" (WIDTH VARIES, PUBLIC)

PARENT PARCEL DETAIL SCALE: 1"=50"

S'LY ROW





o IRON SET ■ P.K. NAIL FOUND P.K. NAIL SET MONUMENT BOX FOUND

MONUMENT FOUND MONUMENT SET (R) RECORD (M) MEASURED OSTS STORM MANHOLE

IRON FOUND

⊕ CATCH BASIN ⊞ SQUARE CATCH BASIN OSNS SANITARY MANHOLE

© SANITARY CLEAN-OUT MONITOR WELL TELCO. MANHOLE

POWER POLE CUY GUY

☼ LIGHT POLE ELECTRIC TRANSFORMER □EM ELECTRIC METER FHH ELECTRIC HANDHOLE

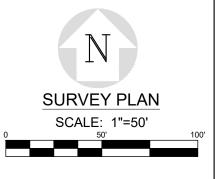
→ WV WATER VALVE HYDRANT φ^{GM} GAS METER S GAS MARKER

⊓^T TELEPHONE PEDESTAL SIGN POST - FENCE LINE

BENCHMARK POST

LEGEND

ALL UTILITIES AS SHOWN ARE APPROXIMATE LOCATIONS DERIVED FROM ACTUAL MEASUREMENTS AND AVAILABLE RECORDS. THEY SHOULD NOT BE INTERPRETED TO BE EXACT LOCATION NOR SHOULD IT BE ASSUMEI THAT THEY ARE THE ONLY UTILITIES IN THE AREA.



I MATTHEW T. MOKANYK CERTIFY THAT I HAVE SURVEYED AND MARKED THE PROPOSED TOWER INSTALLATION AND EXISTING FEATURES AND THAT THIS MAP IS A TRUE REPRESENTATION OF SAID SURVEY.

That shop Matthew T. Mokanyk, P.S., P.E.

08/17/22 Date

Wisconsin P.L.S. No. 3078-8 BEARING BASIS: WISCONSIN SOUTH ZONE STATE PLANE COORDINATES, NAD83

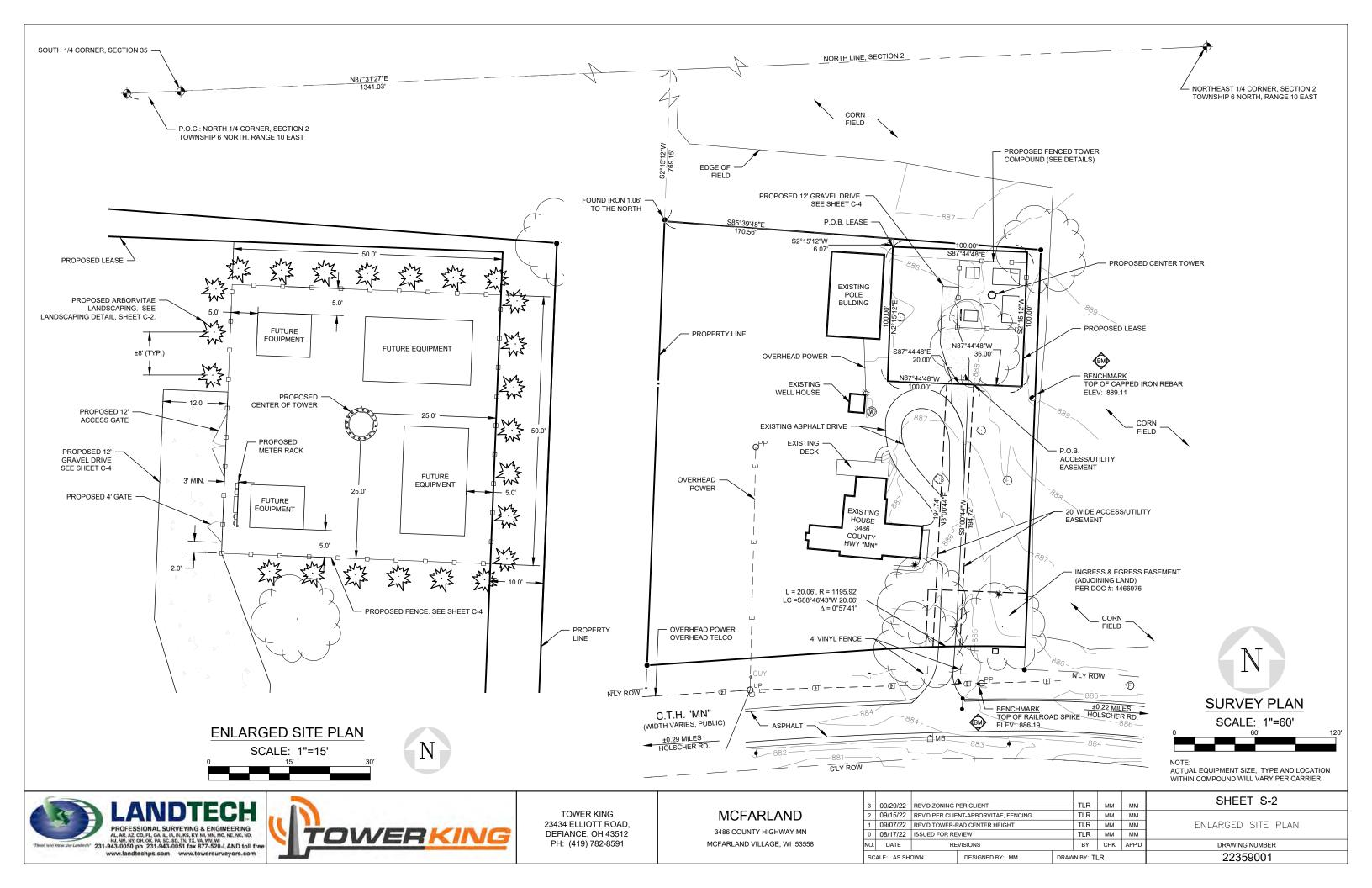


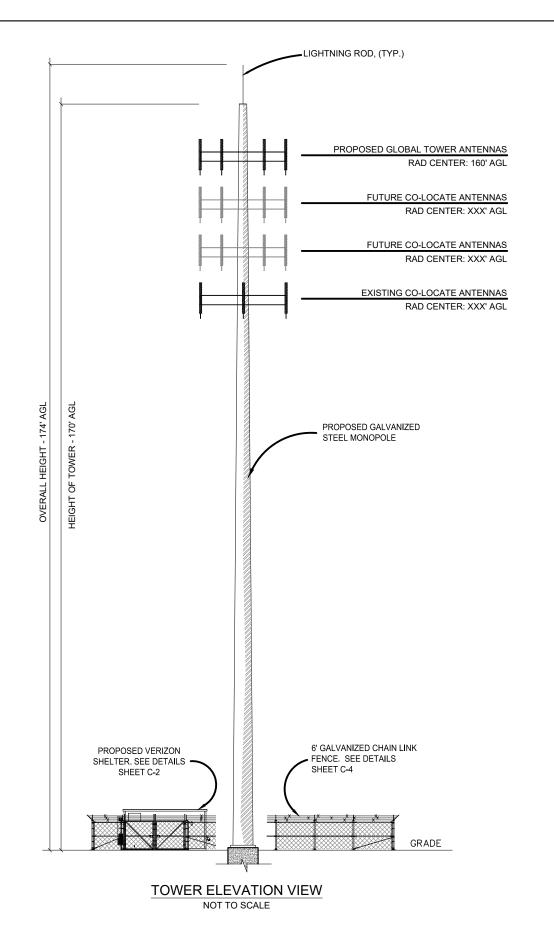


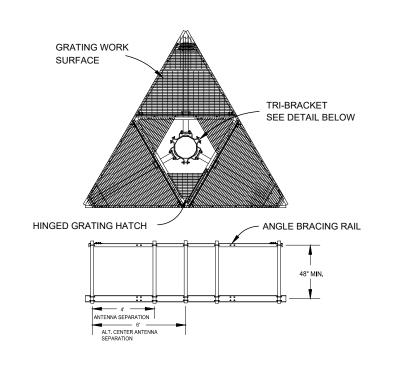
TOWER KING 23434 ELLIOTT ROAD. DEFIANCE, OH 43512 PH: (419) 782-8591

MCFARLAND

								SHEET S-1
3	09/29/22	REV'D ZONING PER CLIENT		TLR	MM	MM	SHEET 3-1	
2	09/15/22	REV'D PER CLIENT-ARBORVITAE, FENCING			TLR	MM	MM	
1	09/07/22	REV'D TOWER-RAD CENTER HEIGHT			TLR	MM	MM	SURVEY PLAN
0	08/17/22	ISSUED FOR RE	ISSUED FOR REVIEW			MM	MM	
NO.	DATE	REVISIONS		BY	CHK	APP'D	DRAWING NUMBER	
SC.	SCALE: AS SHOWN DESIGNED BY: MM DRAWN			VN BY: TI	_R		22359001	

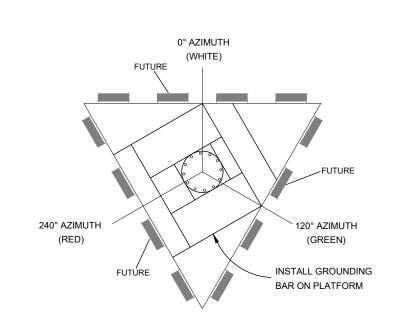




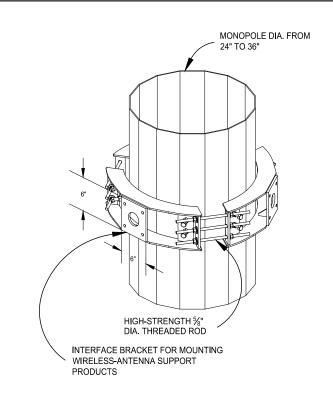


B1833 WIRELESS PLATFORM

NOT TO SCALE

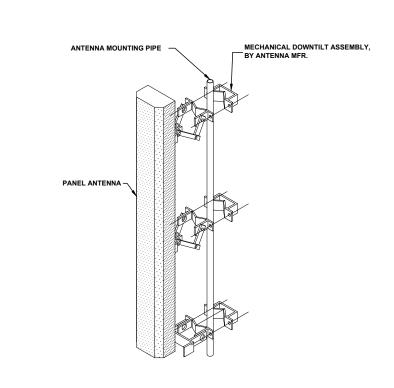


TYPICAL SECTORIZED ANTENNA CONFIGURATION NOT TO SCALE



B2593 TRI-BRACKET DETAIL

NOT TO SCALE



ANTENNA MOUNTING DETAIL NOT TO SCALE

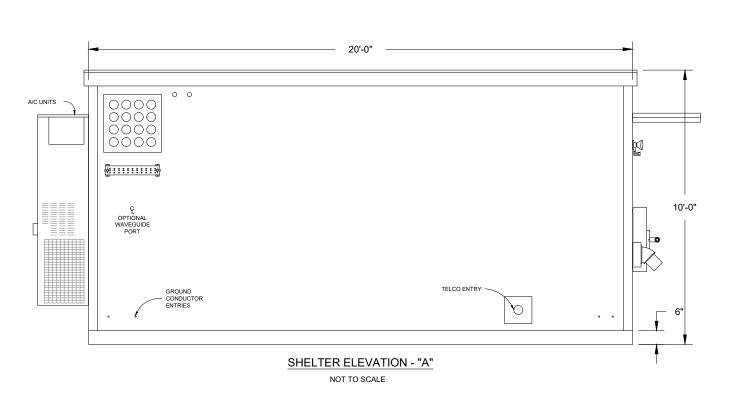




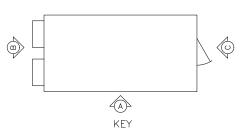
TOWER KING 23434 ELLIOTT ROAD, DEFIANCE, OH 43512 PH: (419) 782-8591

MCFARLAND

				•				SHEET C-1
3	09/29/22	REV'D ZONING PER CLIENT			TLR	MM	MM	311221 0-1
2	09/15/22	REV'D PER CLIENT-ARBORVITAE, FENCING			TLR	MM	MM	
1	09/07/22	REV'D TOWER-RAD CENTER HEIGHT			TLR	MM	MM	TOWER ELEVATION & DETAILS
0	08/17/22	ISSUED FOR REVIEW			TLR	MM	MM	
NO	. DATE	REVISIONS			BY	CHK	APP'D	DRAWING NUMBER
S	SCALE: AS SHOWN DESIGNED BY: MM DRAWN			VN BY: TI	_R		22359001	



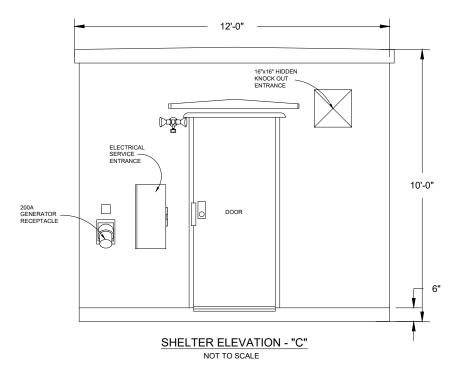
NOTE: SHELTER AND PLATFORM SHOWN ARE TYPICAL OF COMMUNICATION EQUIPMENT INSTALLATIONS AND ARE SHOWN FOR ILLUSTRATIVE PURPOSES ONLY. INDIVIDUAL EQUIPMENT PROVIDED BY CARRIERS MAY VARY FROM THESE DRAWINGS. DESIGN OF SUCH EQUIPMENT INSTALLATIONS AND THEIR FOUNDATIONS ARE BY OTHERS.

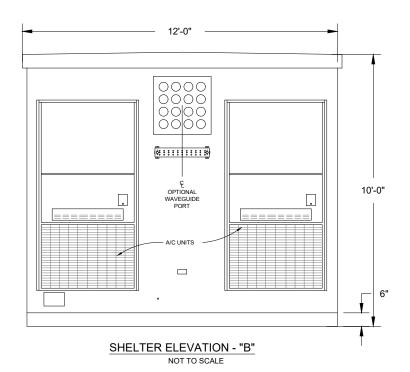


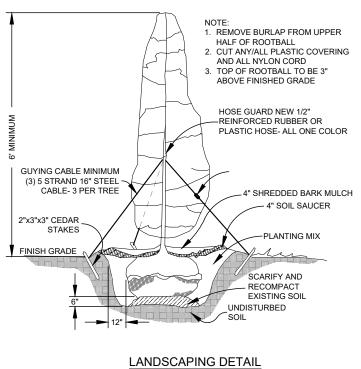
TYPICAL EQUIPMENT PLATFORM

CABINE

NOT TO SCALE







NOT TO SCALE

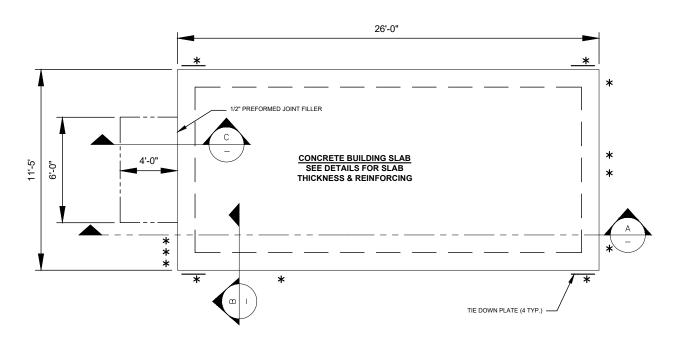




TOWER KING 23434 ELLIOTT ROAD, DEFIANCE, OH 43512 PH: (419) 782-8591

MCFARLAND

_										
								SHEET C-2		
3	09/29/22	REV'D ZONING I	PER CLIENT		TLR	MM	MM	J SHEET C-2		
2	09/15/22	REV'D PER CLIENT-ARBORVITAE, FENCING			TLR	MM	MM			
1	09/07/22	REV'D TOWER-RAD CENTER HEIGHT			TLR	MM	MM	SHELTER ELEVATIONS		
0	08/17/22	ISSUED FOR REVIEW			TLR	MM	MM			
NO.	DATE	REVISIONS			BY	СНК	APP'D	DRAWING NUMBER		
SC	SCALE: AS SHOWN DESIGNED BY: MM DRAWN			VN BY: TI	LR	•	22359001			



SHELTER FOUNDATION PLAN

NOT TO SCALE

NOTE:

* #2 GROUND PIG TAIL LOCATIONS SEE GROUNDING PLAN

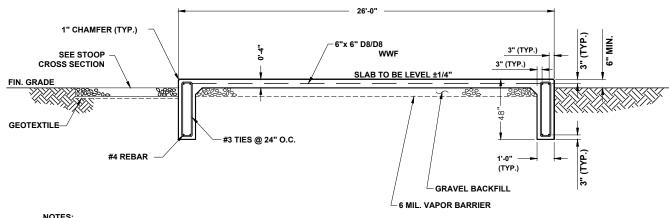
BLDG WALL - 2" FLAT WASHER - 3/4"x2-1/4" BOLT TIE DOWN BRACKET SUPPLIED BY SHELTER MANUFACTURER -3/4"x2-1/2" CONCRETE ANCHOR - 2" FLAT WASHER

BLDG/FND ATTACHMENT DETAIL B-B

NOT TO SCALE

FOUNDATION GENERAL NOTES:

- THE SITE SHALL BE STRIPPED OF ALL VEGETATION PRIOR TO FILL OR CONSTRUCTION OF THE FOUNDATION PAD.
- ALL FILL SAND SHALL BE 0-15 P.I. WITH A COMPACTION TEST RUN ON EACH 6" LIFT - COMPACTED TO 90% MODIFIED
- ANY SOFT AREAS (TREE STUMP HOLES, ETC.) SHALL BE CUT OUT AND RECOMPACTED TO SAID PROCTOR.
- THE SUBCONTRACTOR SHALL KEEP THE SITE SO IT WILL HAVE POSITIVE DRAINAGE AT ALL TIMES.
- ALL EXCAVATIONS SHALL BE FREE OF WATER BEFORE POURING CONCRETE.
- MINIMUM SOIL BEARING CAPACITY OF 2,000 PSF IN ALL FOUNDATION AND SLAB AREAS.

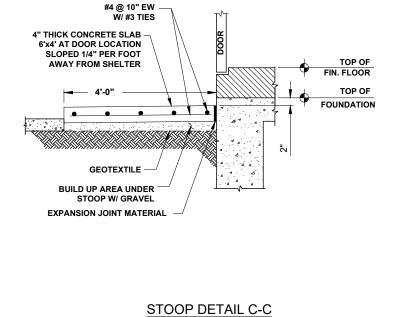


NOTES:

- 1. CONCRETE FINISH TO BE CLASS A TOLERANCE.
- 2. TEST FOR 3000 PSI AT 7, 14, & 28 DAYS PER POUR BY INDEPENDENT LAB.
- 3. ALL CONCRETE TO BE SIX SACK MIX.
- 4. PERFORM CONCRETE SLUMP TEST (4" MAX). NO WATER TO BE ADDED TO CONCRETE MIX AFTER 4" SLUMP HAS BEEN ESTABLISHED.

BLDG/FND ATTACHMENT SECTION A-A

NOT TO SCALE



NOT TO SCALE

MCFARLAND

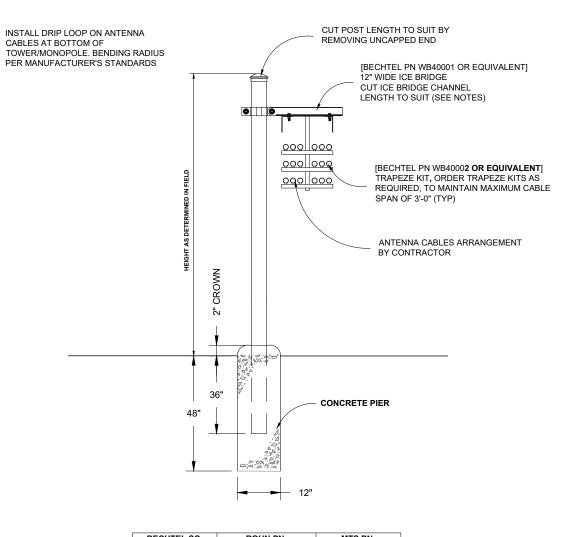
3486 COUNTY HIGHWAY MN MCFARLAND VILLAGE, WI 53558

								SHEET C-3
3	09/29/22	REV'D ZONING F	PER CLIENT		TLR	MM	MM	SHEET C-3
2	09/15/22	REV'D PER CLIE	NT-ARBORVITAE, FENCING		TLR	MM	MM	
1	09/07/22	REV'D TOWER-RAD CENTER HEIGHT			TLR	MM	MM	FOUNDATION PLAN & DETAILS
0	08/17/22	ISSUED FOR REVIEW			TLR	MM	MM	
NO.	DATE	REVISIONS			BY	CHK	APP'D	DRAWING NUMBER
SCALE: AS SHOWN DESIGNED BY: MM D		DRAV	VN BY: TI	-R		22359001		

www.landtechps.com www.towersurveyors.com



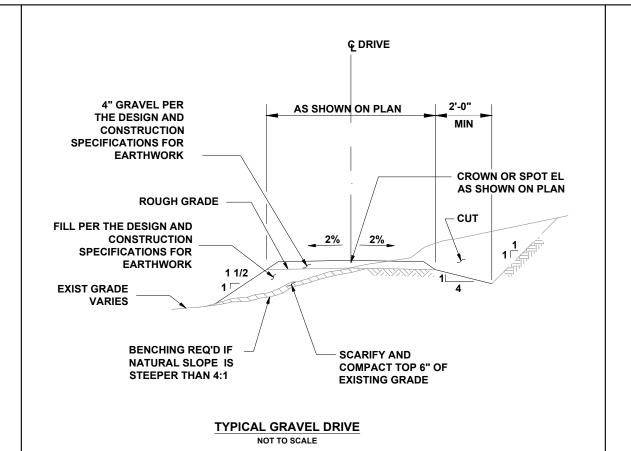
TOWER KING 23434 ELLIOTT ROAD, DEFIANCE, OH 43512 PH: (419) 782-8591

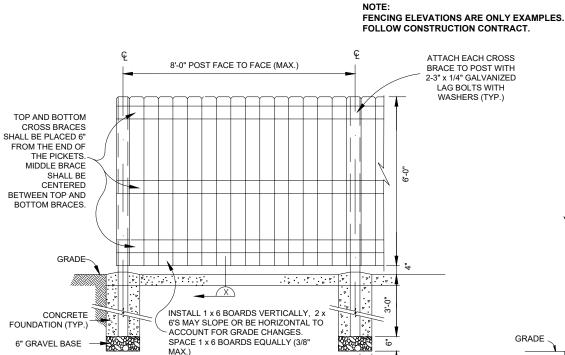


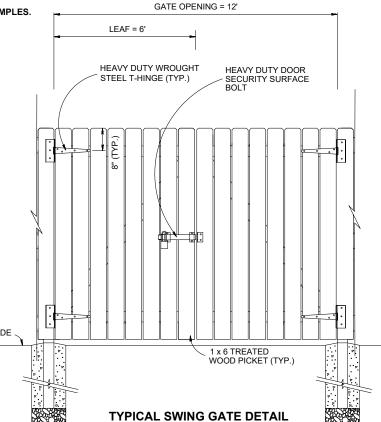
BECHIEL SC:	ROHN PN:	MISPN:
WB40001		WB-K110-B
WB40002		WB-T12-3

- 1. WHEN USING COMPONENTS AS SHOWN IN STANDARD DETAILS, MAXIMUM ALLOWABLE SPAN BETWEEN SUPPORTS ON A CONTINUOUS SINGLE SECTION OF BRIDGE CHANNEL SHALL BE 9 FEET FOR 10 FEET BRIDGE CHANNEL.
- 2. WHEN USING COMPONENTS FOR SPLICING BRIDGE CHANNEL SECTIONS, THE SPLICE SHOULD BE PROVIDED AT THE SUPPORT, IF POSSIBLE, OR AT A MAXIMUM OF 2 FEET FROM THE SUPPORT.
- 3. WHEN USING COMPONENTS, SUPPORT SHOULD BE PROVIDED AS CLOSE AS POSSIBLE TO THE ENDS OF ICE BRIDGES, WITH A MAXIMUM CANTILIVER DISTANCE OF 2 FEET FROM THE SUPPORT TO THE FREE END OF THE ICE BRIDGE.
- 4. CUT BRIDGE CHANNEL SECTIONS SHALL HAVE RAW EDGES TREATED WITH A MATERIAL TO RESTORE THESE EDGES TO THE ORIGINAL CHANNEL, OR EQUIVALENT, FINISH.
- 5. ICE BRIDGES MAY BE CONSTRUCTED WITH COMPONENTS FROM OTHER MANUFACTURERS, PROVIDED THE MANUFACTURER'S INSTALLATION GUIDELINES ARE FOLLOWED.
- 6. DEVIATIONS FROM STANDARDS FOR COMPONENT INSTALLATIONS ARE PERMITTED WITH THE RESPECTIVE MANUFACTURER'S
- 7. DEVIATIONS FROM ICE BRIDGE FOUNDATIONS REQUIRE ENGINEERING APPROVAL.

TYPICAL ICE BRIDGE DETAIL







NOT TO SCALE

NOT TO SCALE





TOWER KING 23434 ELLIOTT ROAD, DEFIANCE, OH 43512 PH: (419) 782-8591

MCFARLAND

TYPICAL FENCE ELEVATION DETAIL

NOT TO SCALE

									SHEET C-4		
	3	09/29/22	REV'D ZONING PER CLIENT			TLR	MM	MM	JILET C-4		
	2	09/15/22	REV'D PER CLIENT-ARBORVITAE, FENCING				MM	MM			
l	1	09/07/22	REV'D TOWER-RAD CENTER HEIGHT				MM	MM	ICE BRIDGE & FENCE DETAILS		
l	0	08/17/22	ISSUED FOR REVIEW			TLR	MM	MM			
	NO.	DATE	DATE REVISIONS			BY	CHK	APP'D	DRAWING NUMBER		
	SCALE: AS SHOWN DESIGNED BY: MM DRAWN				/N BY: TI	-R		22359001			

SITE WORK GENERAL NOTES:

- 1. THE SUBCONTRACTOR SHALL CONTACT UTILITY LOCATING SERVICES PRIOR TO THE START OF CONSTRUCTION.
- 2. ALL EXISTING ACTIVE SEWER, WATER, GAS, ELECTRIC, AND OTHER UTILITIES WHERE ENCOUNTERED IN THE WORK, SHALL BE PROTECTED AT ALL TIMES, AND WHERE REQUIRED FOR THE PROPER EXECUTION OF THE WORK, SHALL BE RELOCATED AS DIRECTED BY CONTRACTOR. EXTREME CAUTION SHOULD BE USED BY THE SUBCONTRACTOR WHEN EXCAVATING OR DRILLING PIERS AROUND OR NEAR UTILITIES. SUBCONTRACTOR SHALL PROVIDE SAFETY TRAINING FOR THE WORKING CREW. THIS WILL INCLUDE BUT NOT BE LIMITED TO A) FALL PROTECTION B) CONFINED SPACE C) ELECTRICAL SAFETY D) TRENCHING & EXCAVATION.
- 3. ALL SITE WORK SHALL BE AS INDICATED ON THE DRAWINGS AND PROJECT SPECIFICATIONS.
- 4. IF NECESSARY, RUBBISH, STUMPS, DEBRIS, STICKS, STONES AND OTHER REFUSE SHALL BE REMOVED FROM THE SITE AND DISPOSED OF LEGALLY.
- 5. ALL EXISTING INACTIVE SEWER, WATER, GAS, ELECTRIC AND OTHER UTILITIES, WHICH INTERFERE WITH THE EXECUTION OF THE WORK, SHALL BE REMOVED AND/OR CAPPED, PLUGGED OR OTHERWISE DISCONTINUED AT POINTS WHICH WILL NOT INTERFERE WITH THE EXECUTION OF THE WORK, SUBJECT TO THE APPROVAL OF CONTRACTOR, OWNER AND/OR LOCAL UTILITIES.
- 6. SUBCONTRACTOR SHALL MINIMIZE DISTURBANCE TO EXISTING SITE DURING CONSTRUCTION.
- 7. THE SUBCONTRACTOR SHALL PROVIDE SITE SIGNAGE IN ACCORDANCE WITH THE TECHNICAL SPECIFICATION FOR SITE SIGNAGE.
- 8. THE SITE SHALL BE GRADED TO CAUSE SURFACE WATER TO FLOW AWAY FROM THE BTS EQUIPMENT AND TOWER AREAS.
- 9. NO FILL OR EMBANKMENT MATERIAL SHALL BE PLACED ON FROZEN GROUND. FROZEN MATERIALS, SNOW OR ICE SHALL NOT BE PLACED IN ANY FILL OR EMBANKMENT.
- 10. THE SUB GRADE SHALL BE COMPACTED AND BROUGHT TO A SMOOTH UNIFORM GRADE PRIOR TO FINISHED SURFACE APPLICATION.
- 11. THE AREAS OF THE OWNERS PROPERTY DISTURBED BY THE WORK AND NOT COVERED BY THE TOWER, EQUIPMENT OR DRIVEWAY, SHALL BE GRADED TO A UNIFORM SLOPE, AND STABALIZED TO PREVENT EROSION AS SPECIFIED IN THE PROJECT SPECIFICATIONS.
- 12. SUBCONTRACTOR SHALL MINIMIZE DISTURBANCE TO EXISTING SITE DURING CONSTRUCTION. EROSION CONTROL MEASURES, IF REQUIRED DURING CONSTRUCTION, SHALL BE IN CONFORMANCE WITH THE LOCAL GUIDELINES FOR EROSION AND SEDIMENT CONTROL.

STRUCTURAL STEEL NOTES:

- 1. ALL STEEL WORK SHALL BE PAINTED IN ACCORDANCE WITH THE PROJECT SPECIFICATIONS AND IN ACCORDANCE WITH ASTM A36 UNLESS OTHERWISE NOTED.
- 2. ALL WELDING SHALL BE PERFORMED USING E70XX ELECTRODES AND WELDING SHALL CONFORM TO AISC. WHERE FILLET WELD SIZES ARE NOT SHOWN, PROVIDE THE MINIMUM SIZE PER TABLE J2.4 IN THE AISC "MANUAL OF STEEL CONSTRUCTION". PAINTED SURFACES SHALL BE TOUCHED UP.
- 3. BOLTED CONNECTIONS SHALL BE ASTM A325 BEARING TYPE (3/4"Ø) CONNECTIONS AND SHALL HAVE MINIMUM OF TWO BOLTS UNLESS NOTED OTHERWISE.
- 4. NON-STRUCTURAL CONNECTIONS FOR STEEL GRATING MAY USE 5/8" DIA. ASTM A 307 BOLTS UNLESS NOTED OTHERWISE.
- 5. INSTALLATION OF CONCRETE EXPANSION/WEDGE ANCHOR, SHALL BE PER MANUFACTURER'S WRITTEN RECOMMENDED PROCEDURE. THE ANCHOR BOLT, DOWEL OR ROD SHALL CONFORM TO MANUFACTURER'S RECOMMENDATION FOR EMBEDMENT DEPTH OR AS SHOWN ON THE DRAWINGS. NO REBAR SHALL BE CUT WITHOUT PRIOR CONTRACTOR APPROVAL WHEN DRILLING HOLES IN CONCRETE. SPECIAL INSPECTIONS, REQUIRED BY GOVERNING CODES, SHALL BE PERFORMED IN ORDER TO MAINTAIN MANUFACTURER'S MAXIMUM ALLOWABLE LOADS.

CONCRETE AND REINFORCING STEEL NOTES:

- 1. ALL CONCRETE WORK SHALL BE IN ACCORDANCE WITH THE ACI 301, ACI 318, ACI 336, ASTM A184, ASTM A185 AND THE DESIGN AND CONSTRUCTION SPECIFICATION FOR CAST-IN-PLACE CONCRETE.
- 2. ALL CONCRETE SHALL HAVE A MINIMUM COMPRESSIVE STRENGTH OF 4000 PSI AT 28 DAYS, UNLESS NOTED OTHERWISE
- 3. REINFORCING STEEL SHALL CONFORM TO ASTM A 615, GRADE 60, DEFORMED UNLESS NOTED OTHERWISE. WELDED WIRE FABRIC SHALL CONFORM TO ASTM A 185 WELDED STEEL WIRE FABRIC UNLESS NOTED OTHERWISE. SPLICES SHALL BE CLASS "B" AND ALL HOOKS SHALL BE STANDARD. UNO.
- 4. THE FOLLOWING MINIMUM CONCRETE COVER SHALL BE PROVIDED FOR REINFORCING STEEL UNLESS SHOWN OTHERWISE ON DRAWINGS:

CONCRETE CAST AGAINST EARTH......3 IN. CONCRETE EXPOSED TO EARTH OR WEATHER:

#6 AND LARGER2 IN. #5 AND SMALLER & WWF1 1/2 IN.

CONCRETE NOT EXPOSED TO EARTH OR WEATHER OR NOT CAST AGAINST THE GROUND:

- 5. A CHAMFER 3/4" SHALL BE PROVIDED AT ALL EXPOSED EDGES OF CONCRETE, UNO, IN ACCORDANCE WITH ACI 301 SECTION 4.2.4
- 6. INSTALLATION OF CONCRETE EXPANSION/WEDGE ANCHOR, SHALL BE PER MANUFACTURER'S WRITTEN RECOMMENDED PROCEDURE. THE ANCHOR BOLT, DOWEL OR ROD SHALL CONFORM TO MANUFACTURER'S RECOMMENDATION FOR EMBEDMENT DEPTH OR AS SHOWN ON THE DRAWINGS. NO REBAR SHALL BE CUT WITHOUT PRIOR ENGINEERING APPROVAL WHEN DRILLING HOLES IN CONCRETE. EXPANSION BOLTS SHALL BE PROVIDED BY RAMSET/REDHEAD OR APPROVED EQUAL.

GENERAL NOTES:

 FOR THE PURPOSE OF CONSTRUCTION DRAWING, THE FOLLOWING DEFINITIONS SHALL APPLY: CONTRACTOR -

CONTRACTOR - SUBCONTRACTOR - GENERAL CONTRACTOR (CONSTRUCTION)

OWNER OEM - ORIGINAL EQUIPMENT MANUFACTURE

- 2. PRIOR TO THE SUBMISSION OF BIDS, THE BIDDING SUBCONTRACTOR SHALL VISIT THE CELL SITE TO FAMILIARIZE WITH THE EXISTING CONDITIONS AND TO CONFIRM THAT THE WORK CAN BE ACCOMPLISHED AS SHOWN ON THE CONSTRUCTION DRAWINGS. ANY DISCREPANCY FOUND SHALL BE BROUGHT TO THE ATTENTION OF CONTRACTOR.
- 3. ALL MATERIALS FURNISHED AND INSTALLED SHALL BE IN STRICT ACCORDANCE WITH ALL APPLICABLE CODES, REGULATIONS, AND ORDINANCES. SUBCONTRACTOR SHALL ISSUE ALL APPROPRIATE NOTICES AND COMPLY WITH ALL LAWS, ORDINANCES, RULES, REGULATIONS, AND LAWFUL ORDERS OF ANY PUBLIC AUTHORITY REGARDING THE RFORMANCE OF THE WORK. ALL WORK CARRIED OUT SHALL COMPLY WITH ALL APLICABLE MUNICIPAL AND UTILITY COMPANY SPECIFICATIONS AND LOCAL JURISDICTIONAL CODES, ORDINANCES AND APPLICABLE REGULATIONS.
- 4. DRAWINGS PROVIDED HERE ARE NOT TO SCALE AND ARE INTENDED TO SHOW OUTLINE ONLY.
- 5. UNLESS NOTED OTHERWISE, THE WORK SHALL INCLUDE FURNISHING MATERIALS, EQUIPMENT, APPURTENANCES, AND LABOR NECESSARY TO COMPLETE ALL INSTALLATIONS AS INDICATED ON THE DRAWINGS.
- 6. THE SUBCONTRACTOR SHALL INSTALL ALL EQUIPMENT AND MATERIALS IN ACCORDANCE WITH MANUFACTURER'S RECOMMENDATIONS UNLESS SPECIFICALLY STATED OTHERWISE.
- 7. IF THE SPECIFIED EQUIPMENT CANNOT BE INSTALLED AS SHOWN ON THESE DRAWINGS, THE SUBCONTRACTOR SHALL PROPOSE AN ALTERNATIVE INSTALLATION FOR APPROVAL BY THE CONTRACTOR.
- 8. SUBCONTRACTOR SHALL DETERMINE ACTUAL ROUTING OF CONDUIT, POWER AND T1 CABLES, GROUNDING CABLES AS SHOWN ON THE POWER, GROUNDING AND TELCO PLAN DRAWING.
- 9. THE SUBCONTRACTOR SHALL PROTECT EXISTING IMPROVEMENTS, PAVEMENTS, CURBS, LANDSCAPING AND STRUCTURES. ANY DAMAGED PART SHALL BE REPAIRED AT UBCONTRACTOR'S EXPENSE TO THE SATISFACTION OF OWNER.
- 10. SUBCONTRACTOR SHALL LEGALLY AND PROPERLY DISPOSE OF ALL SCRAP MATERIALS SUCH AS COAXIAL CABLES AND OTHER ITEMS REMOVED FROM THE EXISTING FACILITY. ANTENNAS REMOVED SHALL BE RETURNED TO THE OWNER'S DESIGNATED LOCATION.
- 11. SUBCONTRACTOR SHALL LEAVE PREMISES IN CLEAN CONDITION.

APPLICABLE BUILDING CODES AND STANDARDS:

SUBCONTRACTOR'S WORK SHALL COMPLY WITH ALL APPLICABLE NATIONAL, STATE, AND LOCAL CODES AS ADOPTED BY THE LOCAL AUTHORITY HAVING JURISDICTION (AHJ) FOR THE LOCATION. THE EDITION OF THE AHJ ADOPTED CODES AND STANDARDS IN EFFECT ON THE DATE OF CONTRACT AWARD SHALL GOVERN THE DESIGN.

ALL WORK AND MATERIALS SHALL BE PERFORMED AND INSTALLED IN ACCORDANCE WITH THE CURRENT EDITIONS OF THE FOLLOWING CODES AS ADOPTED BY THE LOCAL GOVERNING AUTHORITIES. NOTHING IN THESE PLANS IS TO BE CONSTRUED TO PERMIT WORK NOT CONFORMING TO THE LATEST EDITIONS OF THE FOLLOWING CODES:

1. INTERNATIONAL BUILDING CODE 5. NATIONAL ELECTRICAL CODE

2. INTERNATIONAL MECHANICAL CODE 6. LOCAL BUILDING CODE

3. INTERNATIONAL RESIDENTIAL CODE
4.UNIFORM PLUMBING CODE
7. STATE BUILDING CODE
8. CITY/COUNTY ORDINANCES

UnderWriter Laboratories Approved Electrical Products

Life Safety Code NFPA - 101

SUBCONTRACTOR'S WORK SHALL COMPLY WITH THE LATEST EDITION OF THE FOLLOWING

AMERICAN CONCRETE INSTITUTE (ACI) 318, BUILDING CODE REQUIREMENTS FOR STRUCTURAL

AMERICAN INSTITUTE OF STEEL CONSTRUCTION (AISC), MANUAL OF STEEL CONSTRUCTION, ASD,

TELECOMMUNICATIONS INDUSTRY ASSOCIATION (TIA) EIA-222-F, STRUCTURAL STANDARD FOR STRUCTURAL ANTENNA TOWER AND ANTENNA SUPPORTING STRUCTURES

INSTITUTE FOR ELECTRICAL AND ELECTRONICS ENGINEERS (IEEE) 81, GUIDE FOR MEASURING EARTH RESISTIVITY, GROUND IMPEDANCE, AND EARTH SURFACE POTENTIALS OF A GROUND SYSTEM

IEEE 1100 (2005) RECOMMENDED PRACTICE FOR POWERING AND GROUNDING OF ELECTRONIC

IEEE C62.41, RECOMMENDED PRACTICES ON SURGE VOLTAGES IN LOW VOLTAGE AC POWER CIRCUITS (FOR LOCATION CATEGORY "C3" AND "HIGH SYSTEM EXPOSURE")

TIA 607 COMMERCIAL BUILDING GROUNDING AND BONDING REQUIREMENTS FOR

TELCORDIA GR-1503 COAXIAL CABLE CONNECTIONS

FOR ANY CONFLICTS BETWEEN SECTIONS OF LISTED CODES AND STANDARDS REGARDING MATERIAL, METHODS OF CONSTRUCTION, OR OTHER REQUIREMENTS, THE MOST RESTRICTIVE REQUIREMENT SHALL GOVERN. WHERE THERE IS CONFLICT BETWEEN A GENERAL REQUIREMENT AND A SPECIFIC REQUIREMENT, THE SPECIFIC REQUIREMENT SHALL GOVERN.

ABBREVIATIONS AND SYMBOLS

ABBREVIATIONS

AGL ABOVE GRADE LEVEL

BTS BASE TRANSCEIVER STATION

(E) EXISTING

MIN MINIMUM

N.T.S. NOT TO SCALE

11.1.0. 110

REF REFERENCE

RE RADIO FREQUENCY

T.B.D. TO BE DETERMINED

T.B.R. TO BE RESOLVED

TYP TYPICAL

REQ REQUIRED

EGR EQUIPMENT GROUND RING

AWG AMERICAN WIRE GAUGE

MGB MASTER GROUND BUS

EG EQUIPMENT GROUND

BCW BARE COPPER WIRE

SIAD SMART INTEGRATED ACCESS DEVICE

SEN GENERATOR

GR INTERIOR GROUND RING (HALO)

RBS RADIO BASE STATION

SYMBOLS

S/G SOLID GROUND BUS BAR

S/N SOLID NEUTRAL BUS BAR

OOLIS NEOTIVIE BOO BAIL

θ θ SUPPLEMENTAL GROUND CONDUCTOR

2-POLE THERMAL-MAGNETIC CIRCUIT BREAKER

SINGLE-POLE THERMAL-MAGNETIC CIRCUIT BREAKER

CHEMICAL GROUND ROD

Ø GROUND ROD

DISCONNECT SWITCH

CADWELD TYPE CONNECTION

COMPRESSION TYPE CONNECTION

GROUNDING WIRE





TOWER KING 23434 ELLIOTT ROAD, DEFIANCE, OH 43512 PH: (419) 782-8591

MCFARLAND

L								SHEET C-5	
1	09/29/22	REV'D ZONING PER CLIENT			TLR	MM	MM	SHEET C-3	
	09/15/22	REV'D PER CLIE		TLR	MM	MM			
	09/07/22	REV'D TOWER-RAD CENTER HEIGHT				MM	MM	GENERAL NOTES	
(08/17/22	ISSUED FOR REVIEW			TLR	MM	MM		
Ν	D. DATE	RE	REVISIONS			CHK	APP'D	DRAWING NUMBER	
SCALE: AS SHOWN DESIGNED BY: MM DRAWN					N BY: TI	LR		22359001	

ELECTRICAL INSTALLATION NOTES

- 1. ALL ELECTRICAL WORK SHALL BE PERFORMED IN ACCORDANCE WITH THE PROJECT SPECIFICATIONS, NEC AND ALL APPLICABLE LOCAL CODES.
- 2. CONDUIT ROUTINGS ARE SCHEMATIC. SUBCONTRACTOR SHALL INSTALL CONDUITS SO THAT ACCESS TO EQUIPMENT IS NOT BLOCKED.
- 3. WIRING, RACEWAY AND SUPPORT METHODS AND MATERIALS SHALL COMPLY WITH THE REQUIREMENTS OF THE NEC AND TELCORDIA.
- 4. ALL CIRCUITS SHALL BE SEGREGATED AND MAINTAIN MINIMUM CABLE SEPARATION AS REQUIRED BY THE NEC AND TEL CORDIA
- 5. CABLES SHALL NOT BE ROUTED THROUGH LADDER-STYLE CABLE TRAY RUNGS.
- 6. EACH END OF EVERY POWER, POWER PHASE CONDUCTOR (I.E., HOTS), GROUNDING, AND T1 CONDUCTOR AND CABLE SHALL BE LABELED WITH COLOR-CODED INSULATION OR ELECTRICAL TAPE (3M BRAND, 1/2 INCH PLASTIC ELECTRICAL TAPE WITH UV PROTECTION, OR EQUAL). THE IDENTIFICATION METHOD SHALL CONFORM WITH NEC & OSHA.
- 7. ALL ELECTRICAL COMPONENTS SHALL BE CLEARLY LABELED WITH ENGRAVED LAMACOID PLASTIC LABELS. ALL EQUIPMENT SHALL BE LABELED WITH THEIR VOLTAGE RATING, PHASE CONFIGURATION, WIRE CONFIGURATION, POWER OR AMPACITY RATING, AND BRANCH CIRCUIT ID NUMBERS (I.E., PANELBOARD AND CIRCUIT ID'S).
- 8. PANELBOARDS (ID NUMBERS) AND INTERNAL CIRCUIT BREAKERS (CIRCUIT ID NUMBERS) SHALL BE CLEARLY LABELED WITH ENGRAVED LAMACOID PLASTIC LABELS.
- 9. ALL TIE WRAPS SHALL BE CUT FLUSH WITH APPROVED CUTTING TOOL TO REMOVE SHARP EDGES.
- 10. POWER, CONTROL, AND EQUIPMENT GROUND WIRING IN TUBING OR CONDUIT SHALL BE SINGLE CONDUCTOR (#14 AWG OR LARGER), 600 V, OIL RESISTANT THHN OR THWN-2, CLASS B STRANDED COPPER CABLE RATED FOR 90 °C (WET AND DRY) OPERATION; LISTED OR LABELED FOR THE LOCATION AND RACEWAY SYSTEM USED, UNLESS OTHERWISE SPECIFIED.
- 11. SUPPLEMENTAL EQUIPMENT GROUND WIRING LOCATED INDOORS SHALL BE SINGLE CONDUCTOR (#6 AWG OR LARGER), 600 V, OIL RESISTANT THHN OR THWN-2 GREEN INSULATION, CLASS B STRANDED COPPER CABLE RATED FOR 90 °C (WET AND DRY) OPERATION; LISTED OR LABELED FOR THE LOCATION AND RACEWAY SYSTEM USED, UNLESS OTHERWISE SPECIFIED.
- 12. POWER AND CONTROL WIRING, NOT IN TUBING OR CONDUIT, SHALL BE MULTI-CONDUCTOR, TYPE TC CABLE (#14 AWG OR LARGER), 600 V, OIL RESISTANT THHN OR THWN-2, CLASS B STRANDED COPPER CABLE RATED FOR 90 °C (WET AND DRY) OPERATION; WITH OUTER JACKET; LISTED OR LABELED FOR THE LOCATION USED, UNLESS OTHERWISE SPECIFIED.
- 13. ALL POWER AND GROUNDING CONNECTIONS SHALL BE CRIMP-STYLE, COMPRESSION WIRE LUGS AND WIRENUTS BY THOMAS AND BETTS (OR EQUAL). LUGS AND WIRENUTS SHALL BE RATED FOR OPERATION AT NO LESS THAN 75°C (90°C IF AVAILABLE).
- 14. RACEWAY AND CABLE TRAY SHALL BE LISTED OR LABELED FOR ELECTRICAL USE IN ACCORDANCE WITH NEMA, UL, ANSI/IEEE, AND NEC.
- 15. ELECTRICAL METALLIC TUBING (EMT) OR RIGID NONMETALLIC CONDUIT (I.E., RIGID PVC SCHEDULE 40, OR RIGID PVC SCHEDULE 80 FOR LOCATIONS SUBJECT TO PHYSICAL DAMAGE) SHALL BE USED FOR EXPOSED INDOOR LOCATIONS.
- 16. ELECTRICAL METALLIC TUBING (EMT), ELECTRICAL NONMETALLIC TUBING (ENT), OR RIGID NONMETALLIC CONDUIT (RIGID PVC, SCHEDULE 40) SHALL BE USED FOR CONCEALED INDOOR LOCATIONS.
- 17. GALVANIZED STEEL INTERMEDIATE METALLIC CONDUIT (IMC) SHALL BE USED FOR OUTDOOR LOCATIONS ABOVE GRADE.
- 18. RIGID NONMETALLIC CONDUIT (I.E., RIGID PVC SCHEDULE 40 OR RIGID PVC SCHEDULE 80) SHALL BE USED UNDERGROUND; DIRECT BURIED, IN AREAS OF OCCASIONAL LIGHT VEHICLE TRAFFIC OR ENCASED IN REINFORCED CONCRETE IN AREAS OF HEAVY VEHICLE TRAFFIC.
- 19. LIQUID-TIGHT FLEXIBLE METALLIC CONDUIT (LIQUID-TITE FLEX) SHALL BE USED INDOORS AND OUTDOORS, WHERE VIBRATION OCCURS OR FLEXIBILITY IS NEEDED.
- 20. CONDUIT AND TUBING FITTINGS SHALL BE THREADED OR COMPRESSION-TYPE AND APPROVED FOR THE LOCATION USED. SETSCREW FITTINGS ARE NOT ACCEPTABLE.
- 21. CABINETS, BOXES, AND WIREWAYS SHALL BE LISTED OR LABELED FOR ELECTRICAL USE IN ACCORDANCE WITH NEMA, UL, ANSI/IEEE, AND NEC.
- 22. WIREWAYS SHALL BE EPOXY-COATED (GRAY) AND INCLUDE A HINGED COVER, DESIGNED TO SWING OPEN DOWNWARD; SHALL BE PANDUIT TYPE E (OR EQUAL); AND RATED NEMA 1 (OR BETTER) INDOORS, OR NEMA 3R (OR BETTER) OUTDOORS.

ELECTRICAL INSTALLATION NOTES (cont.)

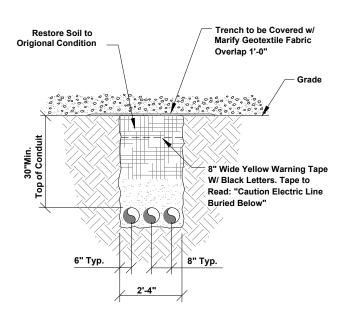
23. EQUIPMENT CABINETS, TERMINAL BOXES, JUNCTION BOXES, AND PULL BOXES SHALL BE GALVANIZED OR EPOXY-COATED SHEET STEEL, SHALL MEET OR EXCEED UL 50, AND RATED NEMA 1 (OR BETTER) INDOORS, OR NEMA 3R (OR BETTER) OUTDOORS

24. METAL RECEPTACLE, SWITCH, AND DEVICE BOXES SHALL BE GALVANIZED, EPOXY-COATED, OR NON-CORRODING; SHALL MEET OR EXCEED UL 514A AND NEMA OS 1; AND RATED NEMA 1 (OR BETTER) INDOORS, OR WEATHER PROTECTED (WP OR BETTER) OUTDOORS

25. NONMETALLIC RECEPTACLE, SWITCH, AND DEVICE BOXES SHALL MEET OR EXCEED NEMA OS 2; AND RATED NEMA 1 (OR BETTER) INDOORS, OR WEATHER PROTECTED (WP OR BETTER) UITDOORS

26. THE SUBCONTRACTOR SHALL NOTIFY AND OBTAIN NECESSARY AUTHORIZATION FROM THE CONTRACTOR BEFORE COMMENCING WORK ON THE AC POWER DISTRIBUTION PARIELS.

27. THE SUBCONTRACTOR SHALL PROVIDE NECESSARY TAGGING ON THE BREAKERS, CABLES AND DISTRIBUTION PANELS IN ACCORDANCE WITH THE APPLICABLE CODES AND STANDARDS TO SAFEGUARD AGAINST LIFE AND PROPERTY.



TYPICAL TRENCH DETAIL

NOT TO SCALE





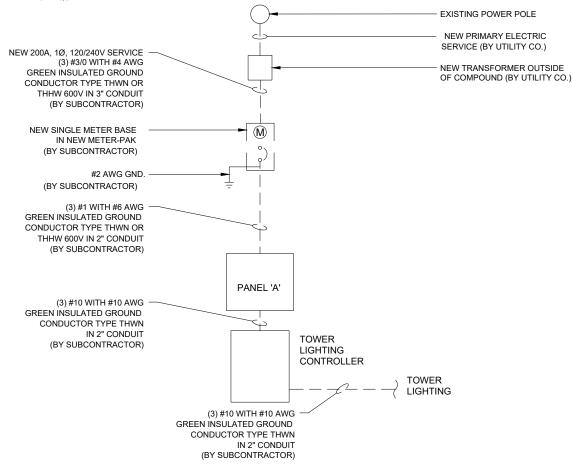
TOWER KING 23434 ELLIOTT ROAD, DEFIANCE, OH 43512 PH: (419) 782-8591

MCFARLAND

								SHEET E-1		
3	09/29/22	REV'D ZONING PER CLIENT			TLR	MM	MM) SHEET E-T		
2	09/15/22	REV'D PER CLIENT-ARBORVITAE, FENCING			TLR	MM	MM			
1	09/07/22	REV'D TOWER-RAD CENTER HEIGHT			TLR	MM	MM	ELECTRICAL NOTES & DETAILS		
0	08/17/22	ISSUED FOR REVIEW			TLR	MM	MM			
NO.	DATE	REVISIONS			BY	CHK	APP'D	DRAWING NUMBER		
SC	SCALE: AS SHOWN DESIGNED BY: MM DRAWN				/N BY: TI	_R		22359001		

ELECTRICAL NOTES:

- 1. SUBCONTRACTOR SHALL PROVIDE 200AMP, SINGLE PHASE, 120/240 VAC, 60HZ SERVICE FOR SITE.
- 2. SUBCONTRACTOR SHALL COORDINATE WITH UTILITY COMPANY BEFORE THE START OF CONSTRUCTION. POWER AND TELEPHONE CONDUIT SHALL BE PROVIDED AND INSTALLED PER UTILITY REQUIREMENTS.
- 3. FOR COMPLETE INTERNAL WIRING AND ARRANGEMENT REFER TO DRAWINGS PROVIDED BY PANEL MANUFACTURER.
- 4. SUBCONTRACTOR SHALL INSTALL SUFFICIENT LENGTHS OF LFMC INCLUDING ALL CONDUIT FITTINGS (NUTS, REDUCING BUSHINGS, ELBOWS, COUPLINGS, ETC) NECESSARY FOR CONNECTION FROM IMC CONDUIT TO THE INTERIOR OF THE BTS CABINET.
- 5. SUBCONTRACTOR SHALL PROVIDE ELECTRICAL SERVICE EQUIPMENT WITH FAULT CURRENT RATINGS GREATER THAN THE AVAILABLE FAULT CURRENT FROM THE POWER UTILITY.
- 6. CUT, COIL AND TAPE A 3 FOOT PIGTAIL FROM END OF LFMC FOR TERMINATING BY BTS EQUIPMENT MANUFACTURER.
- 7. SUBCONTRACTOR SHALL VERIFY THAT THE MAIN BONDING JUMPER AND GROUNDING ELECTRODE CONDUCTOR IS INSTALLED PROPERLY WHEN PANEL IS SERVICE ENTRANCE EQUIPMENT.



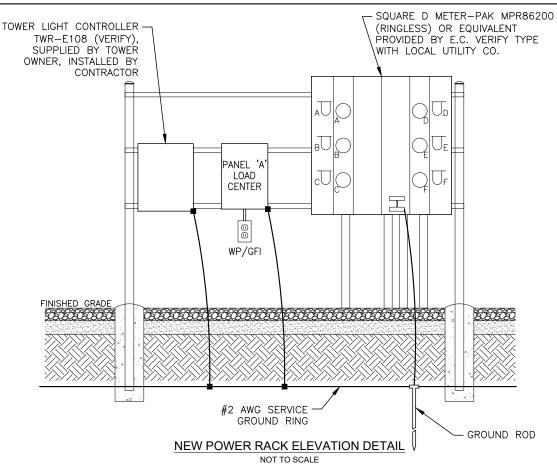
100 AMP SINGLE LINE DIAGRAM


NOT TO SCALE

	PANEL 'A' SCHEDULE												
POS.	SERVING	BREAKER	WIRE SIZE	LOAD		POS.	SERVING	BREAKER	WIRE SIZE	LOAD			
FU3.		BREAKEK	AND TYPE	Α	В	1 00.	SERVING	BREAKER	AND TYPE	Α	В		
1	TOWER LIGHTING	30A/2P	2-#10 / #10 GND, 2" C.		2400	2	EQUIP. RACK RECEPT.	15A/1P	2-#10 / #10 GND, 3/4" C.	180			
3	CONTROLLER	00,121	2 #10 # #10 GNB, 2 G.			4							
5	TELCO BOX RECEPT.	15A/1P	2-#10 / #10 GND, 3/4" C.	180		6							
7						8							
9						10							
11	BLANK					12							
			TOTAL	360	2400								
			TOTAL AMPS		11.5								

1. FROM TAP BOX: THE TWO (2) FOUR-INCH (4") CONDUIT WILL RETURN TO THE LOCATION DETERMINED BY "DETROIT EDISON" AND EXTEND OUT OF THE FINISHED GRADE 12" AND 36" RESPECTIVELY (SEE DETAIL). BOTH CONDUITS SHALL BE INSTALLED WITH PULL-STRINGS AND WATERPROOF CAPS.

- 2. CABINET AND CONDUCTORS FURNISHED & INSTALLED BY CUSTOMER, 350 KCMIL SERVICE CONDUCTORS FURNISHED & INSTALLED BY UTILITY.
- 3. EQUIPMENT ASSEMBLY DRAWINGS AND RISER DIAGRAMS MUST BE SUBMITTED TO A UTILITY PLANNER FOR ACCEPTANCE PRIOR TO INSTALLATION.
- 4. CABINETS AND CONDUITS SHOWN SHALL CONTAIN ONLY UNMETERED LINE CONDUCTORS. CABINET SHALL BE SEALABLE WITH ACCEPTABLE SEALING HASP.
- 5. TRANSMISSION TOWER SERVICES WILL UTILIZE A STANDARD 200 AMP SERVICE W/ CONTINUOUS CONDUIT TO THE SOURCE.
- 6. SUBSTATION CELLULAR SERVICES WILL BE A SINGLE 200-AMP SERVICE OR BUILT TO THIS SPECIFICATION. NO SERVICE SHALL BE TAKEN OUT OF THE SUBSTATION HOUSE SERVICE.
- 7. ALL CONDUIT AND NIPPLE ENTRIES TO CABINET AND METER BOXES WILL BE MADE WITH WEATHERPROOF HUBS, CONNECTORS OR LOCKNUTS LISTED FOR THE APPLICATIONS. NON-METALLIC BUSHINGS.
- 8. FOR INACCESSIBLE LOCATIONS CONSULT WITH METER ENGINEERING FOR POSSIBLE ERT METER INSTALLATION.
- 9. ONLY ONE SERVICE ALLOWED PER LUG. ALL GROUNDING AND BONDING MUST COMPLY WITH NEC 250 REQUIRED.





PLYWOOD BACKBOARD
AND GROUND BAR

1–5/8 UNISTRUT

PLYWOOD BACKBOARD
AND GROUND BAR

GFI RECEPT.
INSIDE TELCO
BOX

FINISHED GRADE

18" DIA., 3,000 PSI
CONC. FOOTING (TYP.)

GROUND RING

TELCO BOX W/ 3/4"



TOWER KING 23434 ELLIOTT ROAD, DEFIANCE, OH 43512 PH: (419) 782-8591

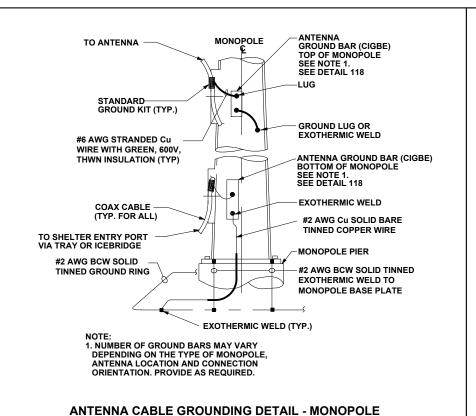
MCFARLAND

3486 COUNTY HIGHWAY MN MCFARLAND VILLAGE, WI 53558

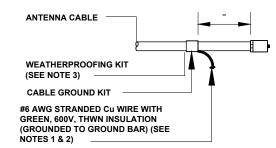
								SHEET E-2	
3	09/29/22	REV'D ZONING PER CLIENT			TLR	MM	MM	SHEET E-Z	
2	09/15/22	REV'D PER CLIENT-ARBORVITAE, FENCING			TLR	MM	MM		
1	09/07/22	REV'D TOWER-RAD CENTER HEIGHT			TLR	MM	MM	SINGLE LINE DIAGRAM & DETAILS	
0	08/17/22	ISSUED FOR REVIEW			TLR	MM	MM		
١٥.	DATE	REVISIONS			BY	CHK	APP'D	DRAWING NUMBER	
SCALE: AS SHOWN DESIGNED BY: MM DRAWN				/N BY: TL	.R		22359001		

TELCO ELEVATION AT BACK OF RACK/H-FRAME DETAILS

NOT TO SCALE



NOT TO SCALE

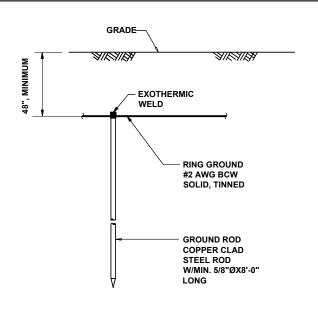


NOTES:

- 1. DO NOT INSTALL CABLE GROUND KIT AT A BEND AND ALWAYS DIRECT GROUND WIRE DOWN TO GROUND BAR.
- 2. GROUNDING KIT SHALL BE TYPE AND PART NUMBER AS SUPPLIED OR RECOMMENDED BY CABLE MANUFACTURER.
- 3. WEATHER PROOFING SHALL BE (TYPE AND PART NUMBER AS SUPPLIED OR RECOMMENDED BY CABLE MANUFACTURER.)



NOT TO SCALE



 GROUND ROD SHALL BE DRIVEN VERTICALLY, NOT TO EXCEED 45 DEGREES FROM THE VERTICAL.

GROUND ROD DETAIL

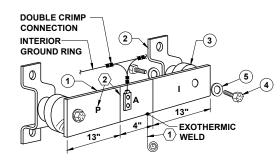
NOT TO SCALE

#6 AWG STRANDED CU WIRE WITH GREEN, 600V, THWN INSULATION GROUND BAR ON WALL, FLOOR OR ON ANTENNA TOWER ANGLE SHOWN TO ILLUSTRATE WELD AT THE LOWEST POINT ON THE BAR WELDING PROHIBITED ON ROOFTOPS) #2 AWG SOLID BARE TINNED COPPER GROUND CONDUCTOR. EXOTHERMIC WELD TO BURIED GROUND RING AND GROUND BAR

INSTALLATION OF GROUND WIRE TO COAX CABLE GROUND BAR DETAIL

NOT TO SCALE

NEWTON INSTRUMENT COMPANY, INC. BUTNER, N.C. NO. REQ. PART NO. DESCRIPTION (1) 1 1/4"x4"x30" SOLID GND. BAR 2 2 A-6056 WALL MTG. BRKT. (3) 2 3061-4 INSULATORS **4**) 4 3012-1 5/8"-11x1" H.H.C.S **(5)** 4 3015-8 5/8 LOCKWASHER



EACH GROUND CONDUCTOR TERMINATING ON ANY GROUND BAR SHALL HAVE AN IDENTIFICATION TAG ATTACHED AT EACH END THAT WILL IDENTIFY ITS ORIGIN AND DESTINATION.

SECTION "P" - SURGE PROTECTORS

CABLE ENTRY PORTS (HATCH PLATES) (#2)
GENERATOR FRAMEWORK (IF AVAILABLE) (#2)
TELCO GROUND BAR (#2)
COMMERCIAL POWER COMMON NEUTRAL/GROUND BOND (#2)
+24V POWER SUPPLY RETURN BAR (#2)
-48V POWER SUPPLY RETURN BAR (#2)
RECTIFIER FRAMES.
COAX SUPPRESSION

SECTION "A" - SURGE ABSORBERS

INTERIOR GROUND RING (#2)
EXTERNAL EARTH GROUND FIELD (BURIED GROUND RING) (#2)
METALLIC COLD WATER PIPE (IF AVAILABLE) (#2)
BUILDING STEEL (IF AVAILABLE) (#2)

SECTION "I" - ISOLATED GROUND ZONE

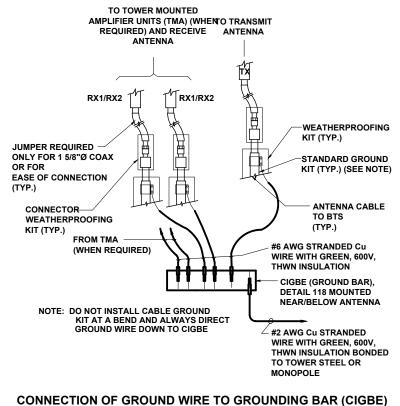
ALL COMMUNICATIONS EQUIPMENT FRAMES. ISOLATED GROUND BAR - IGB (#2)

DETAIL NOTES:

- 1. EXOTHERMICALLY WELD #2 AWG BARE TINNED SOLID COPPER CONDUCTOR TO GROUND BAR. ROUTE CONDUCTOR TO BURIED GROUND RING AND PROVIDE PARALLEL EXOTHERMIC WELD.
- 2. USE PERMANENT MARKER TO DRAW THE LINES BETWEEN EACH SECTION AND LABEL EACH SECTION ("P", "A", "I") WITH 1" HIGH LETTERS.

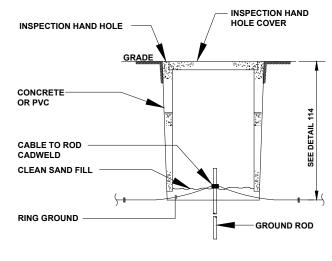
(RGB) REFERENCE GROUND BAR DETAIL

NOT TO SCALE



CONNECTION OF GROUND WIRE TO GROUNDING BAR (CIGBE TOWER / MONOPOLE / ROOFTOP

NOT TO SCALE



NOTE: INSPECTION HAND HOLE MAY BE CONCRETE OR PVC AND SHALL BE A MINIMUM OF 6" IN WIDTH/DIAMETER

GROUND ROD WITH ACCESS AREA DETAIL

NOT TO SCALE

PROFESSIONAL SURVEYING & ENGINEERING
AL. AR. AZ. CO, FL. GA, IL. IA, IN, KS, KY, MI. MN. MO, NE, NC, ND,
AL. MN., MN. MY, OH, OK, PA. SC, SD, TN. TX, VA, WV, WI

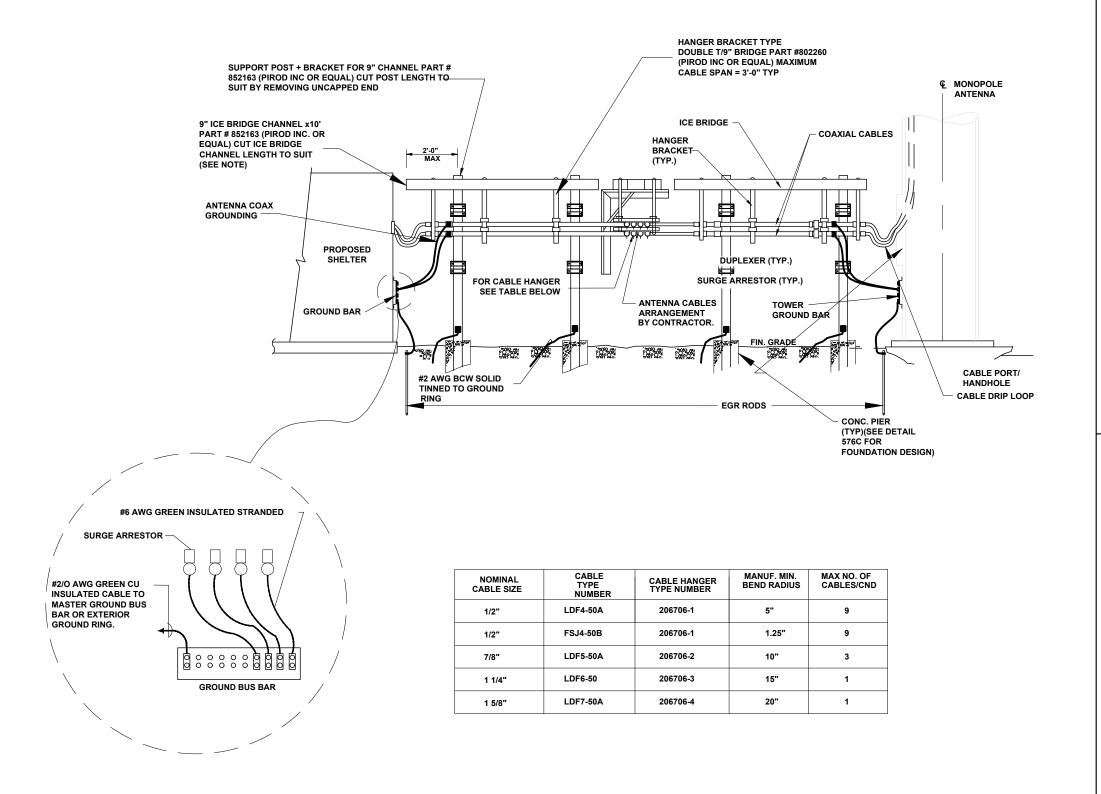
*These who know use Landtech**
231-943-0050 ph. 231-943-0051 fax 877-520-LAND toll free www.landtechps.com www.lowersurveyors.com

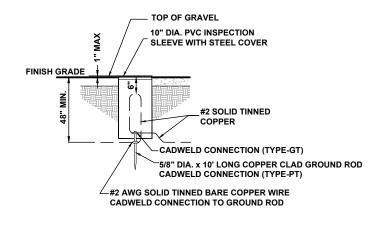


TOWER KING 23434 ELLIOTT ROAD, DEFIANCE, OH 43512 PH: (419) 782-8591

MCFARLAND

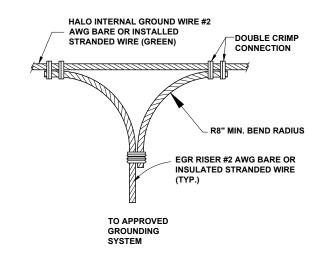
									SHEET E-3		
	3	09/29/22	REV'D ZONING PER CLIENT			TLR	MM	MM	SHEET E-S		
	2	09/15/22	REV'D PER CLIENT-ARBORVITAE, FENCING			TLR	MM	MM			
[1	09/07/22	9/07/22 REV'D TOWER-RAD CENTER HEIGHT			TLR	MM	MM	GROUNDING DETAILS		
Ī	0	08/17/22	ISSUED FOR REVIEW			TLR	MM	MM			
Ī	NO. DATE REVISIONS		BY	CHK	APP'D	DRAWING NUMBER					
	SCALE: AS SHOWN DESIGNED BY			DESIGNED BY: MM	DRAV	DRAWN BY: TLR			22359001		





INSPECTION SLEVE DETAIL

NOT TO SCALE



HALO NON-DIRECTIONAL GROUND RING SPLICE DETAIL

NOT TO SCALE

ICE BRIDGE W/ SHELTER DETAIL

NOT TO SCALE

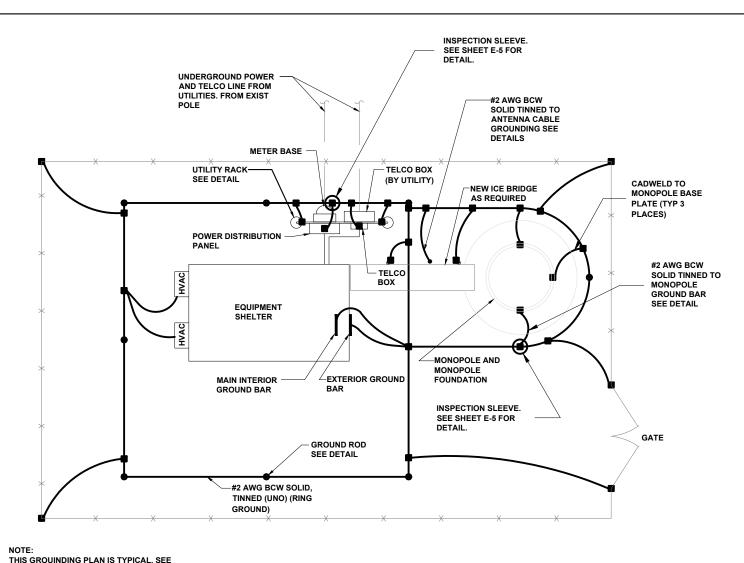




TOWER KING 23434 ELLIOTT ROAD, DEFIANCE, OH 43512 PH: (419) 782-8591

MCFARLAND

									SHFFT F-4		
	3	09/29/22	REV'D ZONING F	PER CLIENT		TLR	MM	MM	SHEET E-4		
	2	09/15/22	REV'D PER CLIENT-ARBORVITAE, FENCING			TLR	MM	MM			
ı	1	09/07/22	REV'D TOWER-RAD CENTER HEIGHT			TLR	MM	MM	GROUNDING DETAILS		
ı	0	08/17/22	ISSUED FOR REVIEW			TLR	MM	MM			
Ī	NO.	DATE	REVISIONS		BY	CHK	APP'D	DRAWING NUMBER			
ı	SCALE: AS SHOWN DESIGNED BY: MM DRAWN				/N BY: TI	-R		22359001			



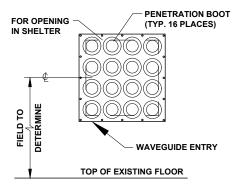
TYPICAL MONOPOLE SITE GROUNDING PLAN

NOT TO SCALE

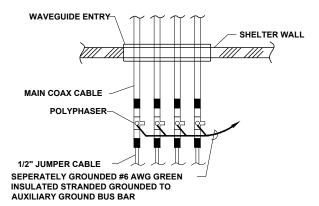
GROUNDING NOTES

- 1. ALL GROUND ELECTRODE SYSTEMS (INCLUDING TELECOMMUNICATION, RADIO, LIGHTNING PROTECTION, AND AC POWER GES'S) SHALL BE BONDED TOGETHER, AT OR BELOW GRADE. BY TWO OR MORE COPPER BONDING CONDUCTORS IN ACCORDANCE WITH THE NEC.
- 2. THE SUBCONTRACTOR SHALL PERFORM IEEE FALL-OF-POTENTIAL RESISTANCE TO EARTH TESTING (PER IEEE 1100 AND 81) FOR GROUND ELECTRODE SYSTEMS. THE SUBCONTRACTOR SHALL FURNISH AND INSTALL SUPPLEMENTAL GROUND ELECTRODES AS NEEDED TO ACHIEVE A TEST RESULT OF 5 OHMS OR LESS.
- 3. THE SUBCONTRACTOR IS RESPONSIBLE FOR PROPERLY SEQUENCING GROUNDING AND UNDERGROUND CONDUIT INSTALLATION AS TO PREVENT ANY LOSS OF CONTINUITY IN THE GROUNDING SYSTEM OR DAMAGE TO THE CONDUIT.
- 4. METAL CONDUIT AND TRAY SHALL BE GROUNDED AND MADE ELECTRICALLY CONTINUOUS WITH LISTED BONDING FITTINGS OR BY BONDING ACROSS THE DISCONTINUITY WITH #6 AWG COPPER WIRE UL APPROVED GROUNDING TYPE CONDUIT CLAMPS.
- 5. METAL RACEWAY SHALL NOT BE USED AS THE NEC REQUIRED EQUIPMENT GROUND CONDUCTOR. STRANDED COPPER CONDUCTORS WITH GREEN INSULATION, SIZED IN ACCORDANCE WITH THE NEC, SHALL BE FURNISHED AND INSTALLED WITH THE POWER CIRCUITS TO BTS EQUIPMENT.
- 6. EACH BTS CABINET FRAME SHALL BE DIRECTLY CONNECTED TO THE MASTER GROUND BAR WITH GREEN INSULATED SUPPLEMENTAL EQUIPMENT GROUND WIRES, 6 AWG STRANDED COPPER OR LARGER FOR INDOOR BTS; 2 AWG STRANDED COPPER FOR OUTDOOR BTS.
- 7. CONNECTIONS TO THE GROUND BUS SHALL NOT BE DOUBLED UP OR STACKED. BACK TO BACK CONNECTIONS ON OPPOSITE SIDES OF THE GROUND BUS ARE PERMITTED.
- 8. ALL EXTERIOR GROUND CONDUCTORS BETWEEN EQUIPMENT/GROUND BARS AND THE GROUND RING. SHALL BE #2 AWG SOLID TINNED COPPER UNLESS OTHERWISE INDICATED.
- 9. ALUMINUM CONDUCTOR OR COPPER CLAD STEEL CONDUCTOR SHALL NOT BE USED FOR GROUNDING CONNECTIONS.
- 10. USE OF 90° BENDS IN THE PROTECTION GROUNDING CONDUCTORS SHALL BE AVOIDED WHEN 45° BENDS CAN BE ADEQUATELY SUPPORTED.
- 11. EXOTHERMIC WELDS SHALL BE USED FOR ALL GROUNDING CONNECTIONS BELOW GRADE.
- 12. ALL GROUND CONNECTIONS ABOVE GRADE (INTERIOR & EXTERIOR) SHALL BE FORMED USING HIGH PRESS CRIMPS.
- 13. COMPRESSION GROUND CONNECTIONS MAY BE REPLACED BY EXOTHERMIC WELD CONNECTIONS.
- 14. ICE BRIDGE BONDING CONDUCTORS SHALL BE EXOTHERMICALLY BONDED OR BOLTED TO THE BRIDGE AND THE TOWER GROUND BAR.
- 15. APPROVED ANTIOXIDANT COATINGS (I.E., CONDUCTIVE GEL OR PASTE) SHALL BE USED ON ALL COMPRESSION AND BOLTED GROUND CONNECTIONS
- 16. ALL EXTERIOR GROUND CONNECTIONS SHALL BE COATED WITH A CORROSION RESISTANT MATERIAL.
- 17. MISCELLANEOUS ELECTRICAL AND NON-ELECTRICAL METAL BOXES, FRAMES AND SUPPORTS SHALL BE BONDED TO THE GROUND RING, IN ACCORDANCE WITH THE NEC.
- 18. BOND ALL METALLIC OBJECTS WITHIN 6 FT OF MAIN GROUND WIRES WITH 1-#2 AWG TIN-PLATED COPPER GROUND CONDUCTOR.
- 19. GROUND CONDUCTORS USED IN THE FACILITY GROUND AND LIGHTNING PROTECTION SYSTEMS SHALL NOT BE ROUTED THROUGH METALLIC OBJECTS THAT FORM A RING AROUND THE CONDUCTOR, SUCH AS METALLIC CONDUITS, METAL SUPPORT CLIPS OR SLEEVES THROUGH WALLS OR FLOORS. WHEN IT IS REQUIRED TO BE HOUSED IN CONDUIT TO MEET CODE REQUIREMENTS OR LOCAL CONDITIONS, NON-METALLIC MATERIAL SUCH AS PVC PLASTIC CONDUIT SHALL BE USED. WHERE USE OF METAL CONDUIT IS UNAVOIDABLE (E.G., NON-METALLIC CONDUIT PROHIBITED BY LOCAL CODE) THE GROUND CONDUCTOR SHALL BE BONDED TO EACH END OF THE METAL CONDUIT.

20. INSTALL GROUND RODS FOR THE NEW GROUND RING. SEPARATION BETWEEN GROUND RODS SHOULD NOT BE LESS THAN THE LENGTH OF THE RODS NOR BE MORE THAN ONE AND ONE-HALF TIMES THE LENGTH OF THE RODS. CONNECT THE NEW RING TO EXISTING GROUND RING IN AT LEAST TWO SEPARATE PLACES.



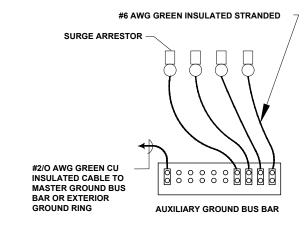
ELEVATION



PLAN

POLYPHASER GROUNDING INSIDE SHELTER

NOT TO SCALE



PROFESSIONAL SURVEYING & ENGINEERING
AL. AR. AZ. CO, FL. GA, IL. IA, IN, KS, KY, MI, MM, MO, NE, NC, ND,
NJ, NM, NY, OH, OK, PA, SC, SD, TN, TX, VA, WY, WI

"Those who know like Landboch" 231-943-0050 ph 231-943-0051 fax 877-520-LAND toll free
www.landbochps.com www.towersurveyors.com

SHEET S-2 FOR ACTUAL EQUIPMENT

LAYOUT.



TOWER KING 23434 ELLIOTT ROAD, DEFIANCE, OH 43512 PH: (419) 782-8591

MCFARLAND

								SHEET E-5
3 09/29/22 REV'D ZONING PER CLIENT				TLR	MM	MM	SHEET E-3	
2 09/15/22 REV'D PER CLIENT-ARBORVITAE, FENCING					TLR	MM	MM	
1 09/07/22 REV'D TOWER-RAD CENTER HEIGHT					TLR	MM	MM	GROUNDING NOTES & DETAILS
0 08/17/22 ISSUED FOR REVIEW			TLR	MM	MM			
NO. DATE RE		RE	VISIONS		BY	СНК	APP'D	DRAWING NUMBER
SC	ALE: AS SH	NWC	DESIGNED BY: MM	DRAW	/N BY: TI	LR		22359001

Sworn Statement of INGA BRAUNEIS in Support of New Tower Construction Pursuant to Wis. Stat. §66.0404

State of Wisconsin)
County of Dane) ss.

INGA BRAUNEIS, being first duly sworn on oath, deposes and says that:

- I am an adult resident of the State of Wisconsin and serve as a Radio Frequency Engineer at DISH Wireless, LLC ("DISH").
- 2. My job duties at DISH include design and optimization of new and existing wireless facilities to meet DISH's network needs. I have ongoing oversight duties related to DISH's mobile service support structures in the State of Wisconsin, including the proposed mobile service support structure being proposed by DISH and Iron Mountain Towers, LLC dba TowerKing at 3486 County Highway MN, McFarland, WI which bears Parcel ID # 028/0610-021-8245-0 (the "Proposed Communications Facility").
 - 3. This sworn statement is made pursuant to Wis. Stat. §66.0404(2)(b)6.
- 4. DISH identified a genuine need for the Proposed Communications Facility, and thereafter, DISH's engineering department issued a "search ring" defining the precise geographic area where the Proposed Communications Facility was needed to address the identified need (the "Search Ring").
- The Proposed Communications Facility is being proposed because collocation within the Search Ring is infeasible, as no existing structures of any kind are available for collocation.
- Because no structures exist to support collocation within the Search Ring, we are requesting permission to construct the Proposed Communications Facility.
- The minimum height needed for this site is One Hundred Sixty Feet (160') antenna centerline.

- 8. DISH evaluated two existing tall structures within 1.5 miles from the Proposed Communications Facility and the findings are as follows:
 - a. The US Cellular Tower located at coordinates 43.02054, -89.24793 is not viable because using that tower would also create a gap in coverage in McFarland which would require an additional tower to provide adequate service. This tower is also too short, 140' with only 110' available on the tower.
 - b. The water tower located at coordinates 43.02542, -89.27587 is not viable because it is too short. The top of the water tower is already encumbered with many antennas which would require the antennas to be installed on the neck of the water tower, resulting in an installation at approximately 60', propagating very little coverage at all.

State of Wisconsin

County of Dane

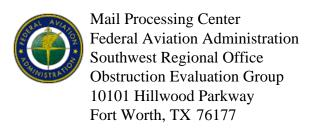
SS.

This instrument was acknowledged, subscribed and sworn to before me on

17 01 7077, by INGA BRAUNEIS

STEVEN ABRAHAM **Notary Public** State of Wisconsin

NOTARY PUBLIC FOR WF My Commission Expires: 0 4 01 2026



Aeronautical Study No. 2022-AGL-19183-OE



Issued Date: 11/15/2022

Andrew Smith RESCOM Environmental Corp PO Box 361 Petoskey, MI 49770

** DETERMINATION OF NO HAZARD TO AIR NAVIGATION **

The Federal Aviation Administration has conducted an aeronautical study under the provisions of 49 U.S.C., Section 44718 and if applicable Title 14 of the Code of Federal Regulations, part 77, concerning:

Structure: Tower McFarland TK

Location: McFarland, WI

Latitude: 43-01-01.00N NAD 83

Longitude: 89-16-15.40W

Heights: 889 feet site elevation (SE)

199 feet above ground level (AGL) 1088 feet above mean sea level (AMSL)

This aeronautical study revealed that the structure does not exceed obstruction standards and would not be a hazard to air navigation provided the following condition(s), if any, is(are) met:

Based on this evaluation, marking and lighting are not necessary for aviation safety. However, if marking/lighting are accomplished on a voluntary basis, we recommend it be installed in accordance with FAA Advisory circular 70/7460-1 M.

This determination of No Hazard is granted provided the following conditional statement is included in the proponent's construction permit or license to radiate:

Upon receipt of notification from the Federal Communications Commission that harmful interference is being caused by the licencee's (permittee's) transmitter, the licensee (permittee) shall either immediately reduce the power to the point of no interference, cease operation, or take such immediate corrective action as is necessary to eliminate the harmful interference. This condition expires after 1 year of interference-free operation.

This determination is based, in part, on the foregoing description which includes specific coordinates, heights, frequency(ies) and power. Any changes in coordinates, heights, and frequencies or use of greater power, except those frequencies specified in the Colo Void Clause Coalition; Antenna System Co-Location; Voluntary Best Practices, effective 21 Nov 2007, will void this determination. Any future construction or alteration, including increase to heights, power, or the addition of other transmitters, requires separate notice to the FAA. This determination includes all previously filed frequencies and power for this structure.

If construction or alteration is dismantled or destroyed, you must submit notice to the FAA within 5 days after the construction or alteration is dismantled or destroyed.

This determination does include temporary construction equipment such as cranes, derricks, etc., which may be used during actual construction of the structure. However, this equipment shall not exceed the overall heights as indicated above. Equipment which has a height greater than the studied structure requires separate notice to the FAA.

This determination concerns the effect of this structure on the safe and efficient use of navigable airspace by aircraft and does not relieve the sponsor of compliance responsibilities relating to any law, ordinance, or regulation of any Federal, State, or local government body.

A copy of this determination will be forwarded to the Federal Communications Commission (FCC) because the structure is subject to their licensing authority.

If we can be of further assistance, please contact our office at (816) 329-2525, or natalie.schmalbeck@faa.gov. On any future correspondence concerning this matter, please refer to Aeronautical Study Number 2022-AGL-19183-OE.

Signature Control No: 551792028-561447439

(DNE)

Natalie Schmalbeck Technician

Attachment(s) Frequency Data Map(s)

cc: FCC

Frequency Data for ASN 2022-AGL-19183-OE

LOW FREQUENCY	HIGH FREQUENCY	FREQUENCY UNIT	ERP	ERP UNIT
6	7	GHz	55	dBW
6	7	GHz	42	dBW
10	11.7	GHz	55	dBW
10	11.7	GHz	42	dBW
17.7	19.7	GHz	55	dBW
17.7	19.7	GHz	42	dBW
21.2	23.6	GHz	55	dBW
21.2	23.6	GHz	42	dBW
614	698	MHz	1000	W
614	698	MHz	2000	W
698	806	MHz	1000	W
806	901	MHz	500	W
806	824	MHz	500	W
824	849	MHz	500	W
851	866	MHz	500	W
869	894	MHz	500	W
896	901	MHz	500	W
901	902	MHz	7	W
929	932	MHz	3500	W
930	931	MHz	3500	W
931	932	MHz	3500	W
932	932.5	MHz	17	dBW
935	940	MHz	1000	W
940	941	MHz	3500	W
1670	1675	MHz	500	W
1710	1755	MHz	500	W
1850	1910	MHz	1640	W
1850	1990	MHz	1640	W
1930	1990	MHz	1640	W
1990	2025	MHz	500	W
2110	2200	MHz	500	W
2305	2360	MHz	2000	W
2305	2310	MHz	2000	W
2345	2360	MHz	2000	W
2496	2690	MHz	500	W

$\begin{tabular}{ll} Werified Map for ASN 2022-AGL-19183-OE \\ \end{tabular}$

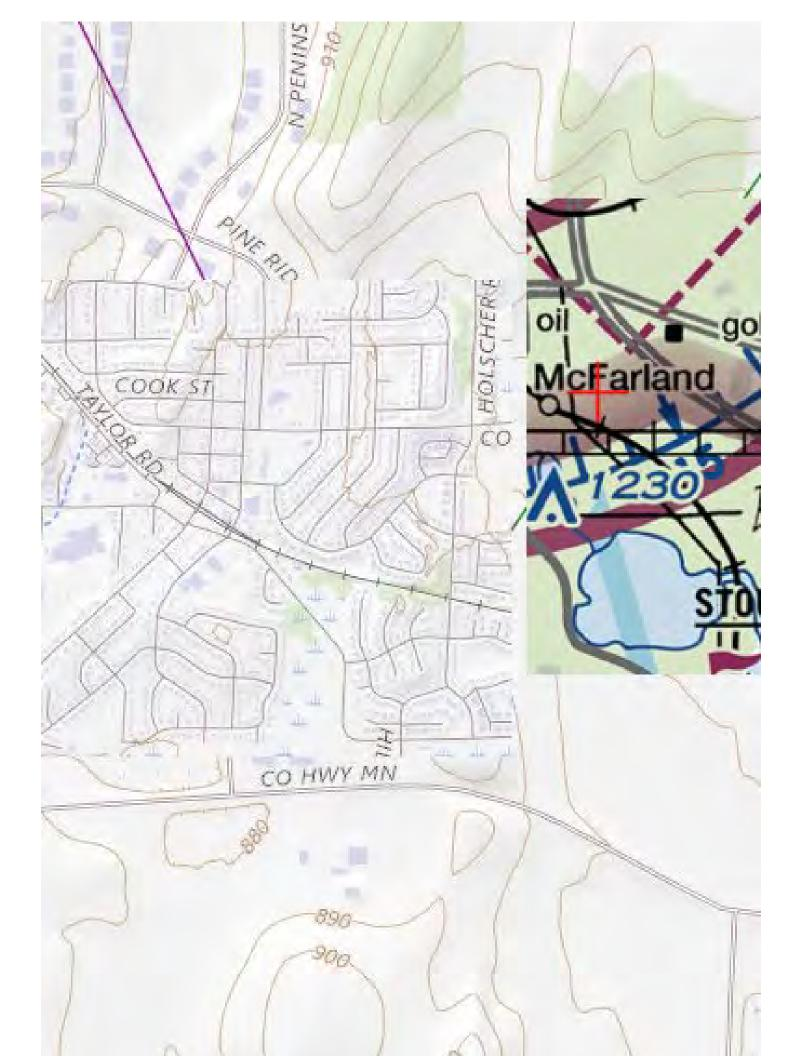


EXHIBIT D

McFarland



Photo Location East - {Before}



Photo Location East - {After}



Photo Location North {Before}



Photo Location North {After}



Photo Location Directly West - {Before}



Photo Location Directly West - {After}



Photo Location South – {Before}



Photo Location South - {After}



REFERENCE COPY



This is not an official FCC license. It is a record of public information contained in the FCC's licensing database on the date that this reference copy was generated. In cases where FCC rules require the presentation, posting, or display of an FCC license, this document may not be used in place of an official FCC license.



Federal Communications Commission

Wireless Telecommunications Bureau

RADIO STATION AUTHORIZATION

LICENSEE: GAMMA ACQUISITION L.L.C.

ATTN: ALISON MINEA GAMMA ACQUISITION L.L.C. 1110 VERMONT AVENUE NW SUITE 750 WASHINGTON, DC 20005

Call Sign T060430104	File Number
7	Service
	00-2020 MHz and
2180-22	00 MHz)

FCC Registration Number (FRN): 0021004817

Grant Date 03-07-2013	Effective Date 09-11-2020	Expiration Date 06-14-2023	Print Date
Market Number BEA104		Channel Block A	
		t Name WI-IA-IL	
1st Build-out Date 03-07-2017	2nd Build-out Date 06-14-2023	3rd Build-out Date	4th Build-out Date

Waivers/Conditions:

Conditions:

Pursuant to §309(h) of the Communications Act of 1934, as amended, 47 U.S.C. §309(h), this license is subject to the following conditions: This license shall not vest in the licensee any right to operate the station nor any right in the use of the frequencies designated in the license beyond the term thereof nor in any other manner than authorized herein. Neither the license nor the right granted thereunder shall be assigned or otherwise transferred in violation of the Communications Act of 1934, as amended. See 47 U.S.C. § 310(d). This license is subject in terms to the right of use or control conferred by §706 of the Communications Act of 1934, as amended. See 47 U.S.C. §606.

This license may not authorize operation throughout the entire geographic area or spectrum identified on the hardcopy version. To view the specific geographic area and spectrum authorized by this license, refer to the Spectrum and Market Area information under the Market Tab of the license record in the Universal Licensing System (ULS). To view the license record, go to the ULS homepage at http://wireless.fcc.gov/uls/index htm?job=home and select "License Search". Follow the instructions on how to search for license information.

Call Sign: T060430104 File Number: Print Date:

Special Condition 1: This license document as first issued on March 7, 2013, reflects the Order of Modification and Authorization (DA 13-231) to existing Mobile Satellite Service ("MSS") call sign E060430 to add Part 27 rights and obligations for Advanced Wireless Service-4 ("AWS-4") terrestrial operating authority with all of the attendant rights, limitations, and obligations associated with the AWS-4 service rules adopted in WT Docket No. 12-70 (FCC 12-151), and any subsequent orders. The license document issued on March 7, 2013, is not a separate authorization in and of itself. The parameters reflected in the International Bureau Filing System for the MSS authorization of the license (call sign E060430) together with the parameters reflected in the Universal Licensing System for the standalone terrestrial authorization of the license (call sign T060430001 - T060430176 derivatives) as of March 7, 2013 constitute the whole of the modified license. Except as otherwise ordered, a licensee of AWS-4 operating authority is permitted to partition, disaggregate, and lease AWS-4 spectrum as provided under the FCC's rules. See, e.g., FCC 19-103; 47 CFR Parts 1, 27. The partition, disaggregation, or lease of AWS-4 spectrum does not encompass the MSS authorization.

Special Condition 2: A licensee of AWS-4 operating authority shall comply with the specific Global Positioning System ("GPS") protection limits set forth in the September 27, 2012 letter agreement between DISH Network Corporation (parent corp. of the AWS-4 licensee under this license as issued on March 7, 2013) and the U.S. GPS Industry Council, as detailed in FCC Order 12-151. See Service Rules for Advanced Wireless Services in the 2000-2020 MHz and 2180-2200 MHz Bands, WT Docket Nos. 12-70, 04-356, ET Docket No. 10-142, Report and Order and Order of Proposed Modification, 27 FCC Rcd 16102, 16151-53, at Paras. 118-122 (2012) (AWS-4 Report and Order), citing Letter from Jeffrey H. Blum, Deputy General Counsel, DISH Network Corporation, and F. Michael Swiek, Executive Director, The U.S. GPS Industry Council, to Marlene H. Dortch, Sec'y, Federal Communications Commission, WT Docket Nos. 12-70, 04-356, ET Docket No. 10-142 (filed Sept. 27, 2012) (a copy of this letter is attached). Further, as detailed in the AWS-4 Report and Order, an AWS-4 license shall remain subject to this Special Condition 2 in the event that the licensee assigns or otherwise transfers the license to a successor-in-interest or assignee. Id. at 16152-53, Para. 121.

Special Condition 3A: A licensee of AWS-4 operating authority shall protect Federal operations in the 2200-2290 MHz band as specified in Section 27.1134(e) of the Commission's rules and in FCC Order 12-151. 47 C.F.R. § 27.1134(e); Service Rules for Advanced Wireless Services in the 2000-2020 MHz and 2180-2200 MHz Bands, WT Docket Nos. 12-70, 04-356, ET Docket No. 10-142, Report and Order and Order of Proposed Modification, 27 FCC Rcd 16102, 16148-51, at Paras. 107-117 (2012) (AWS-4 Report and Order).

Call Sign: T060430104 File Number: Print Date:

Special Condition 3B: In December 2012, DISH Network Corporation (parent corp. of the AWS-4 licensee under this license as issued on March 7, 2013) and federal users of the 2200-2290 MHz band entered into an operator-to-operator agreement. Letter from Karl B. Nebbia, Associate Administrator, Office of Spectrum Management, National Telecommunications and Information Administration, to Julius Knapp, Chief, Office of Engineering and Technology, Federal Communications Commission, WT Docket Nos. 12-70, 04-356, ET Docket No. 10-142, at Attachment ("Operator-to-Operator Agreement between New DBSD Satellite Services G.P. and Gamma Acquisition L.L.C. and United States Federal Government Agencies Operating Earth Stations and/or Aeronautical Mobile Telemetry (AMT) Stations in the 2200-2290 MHz Band") (Dec. 11, 2012) (a copy of this letter is attached). As detailed in FCC Order 12-151, a licensee of AWS-4 operating authority shall comply with this agreement with regard to the permissible AWS-4 emissions into the 2200-2290 MHz band and/or the maximum actual AWS-4 emissions to be received at the specified sites of Federal operations in the 2200-2290 MHz band. AWS-4 Report and Order, 27 FCC Rcd at 16148-51, Paras. 107-117.

Special Condition 3C: As detailed in Section 27.1134(e)(2) of the Commission's rules and in FCC Order 12-151, a licensee of AWS-4 operating authority who is a party to a private contractual agreement between it and a Federal government entity(ies) operating in the 2200-2290 MHz band must maintain a copy of the agreement in its station files and disclose it, upon request, to prospective AWS-4 assignees, transferees, or spectrum lessees, to Federal operators, and to the Commission. 47 C.F.R. § 27.1134(e)(2); AWS-4 Report and Order, 27 FCC Red at 16149-50, at Para. 112.

Special Condition 4A: This license is subject to the terms of the Memorandum Opinion and Order, DA 13-2409, in WT Docket No. 13-225.

Special Condition for AU/name change (6/4/2016): Grant of the request to update licensee name is conditioned on it not reflecting an assignment or transfer of control (see Rule 1.948); if an assignment or transfer occurred without proper notification or FCC approval, the grant is void and the station is licensed under the prior name.

Special Condition 4B: On June 1, 2016, DISH Network Corporation, parent corp. of the AWS-4 licensee under this license (as issued on March 7, 2013, and to date), stated unequivocally its election applicable to all AWS-4 licenses of terrestrial downlink-not terrestrial uplink-operations at 2000-2020 MHz. See WT Docket No. 13-225, Letter from Jeffrey H. Blum, Senior Vice President & Deputy General Counsel, DISH Network Corporation, to Marlene H. Dortch, Secretary, FCC (filed Jun. 1, 2016). See also modification applications granted 6/7/2016 (Lead Call Sign T060430001/File No# 0007289841). This one-time election is binding on all AWS-4 licensees and licenses including any AWS-4 licenses issued subsequently. Use of the Lower AWS-4 Band for terrestrial downlink operations is subject to any rules that are generally applicable to AWS downlink operations except to the extent expressly waived by Memorandum Opinion and Order, DA 13-2409, in WT Docket No. 13-225. By way of reference and not limitation, see Memorandum Opinion and Order, DA 13-2409, at para. 25 for list of rules waived for downlink operations, and id. at para. 47 for list of requirements for downlink operations.

Call Sign: T060430104 File Number: Print Date:

Special Condition 5 (9/11/2020): Licensee is an indirect, wholly owned subsidiary of DISH Network Corporation (DISH). This license is subject to licensee's compliance with the conditions and restrictions imposed by the Commission in MO&O, Declaratory Ruling and Order of Proposed Modification, FCC 19-103 and the commitments made by DISH in its July 26, 2019 Commitments Letter including Attachment A thereto (see, e.g., FCC 19-103 at App. H), as modified by the Commission, both of which are incorporated by reference into and made operative by Order of Modification and Extension of Time to Construct, DA 20-1072 (WTB Sept. 11, 2020). These conditions, restrictions and commitments include, but are not limited to, the following (see FCC 19-103 and DA 20-1072 for further information):

Special Condition 5a (9/11/2020): DISH is obligated to provide 5G Broadband Service over this license. DISH has waived its rights to use this license under the Commission's flexible-use policies and this license is expressly conditioned on DISH building, deploying, and offering 5G Broadband Service, which means at least 3GPP Release 15 capable of providing Enhanced Mobile Broadband (eMBB) functionality. 5G is defined as the 5G New Radio interface standard as described in 3GPP Release 15, available at https://www.3gpp.org/release-15, or 3GPP Release 16 within 3 years of 3GPP final approval. This condition does not preclude DISH from providing IoT as a service in addition to the 5G Broadband Service, but DISH is precluded from relying on IoT (or any other non-5G Broadband Service) operations to satisfy its buildout requirements and commitments.

Special Condition 5b (9/11/2020): Final Buildout Requirement. Licensee shall provide terrestrial 5G Broadband Service coverage and offer terrestrial 5G Broadband Service by 6/14/2023 to at least seventy (70) percent of the population in the license area in the 2000-2020 MHz and 2180-2200 MHz bands. If licensee fails to establish that it meets this Final Buildout Requirement in the license area in the 2000-2020 MHz and 2180-2200 MHz bands, its authorization for this license area shall terminate automatically without Commission action. Failure to meet this Final Buildout Requirement in an EA shall also result in the MSS protection rule in 47 CFR § 27.1136 no longer applying in this license area. See generally 47 CFR § 27.14(q)(2),(4)-(6).

Special Condition 5c (9/11/2020): Contingent extension: The Final Buildout Requirement in special condition 5b shall be extended to 6/14/2025 if licensee establishes that it is offering 5G Broadband Service with respect to its AWS-4 licenses in the 2000-2020 MHz and 2180-2200 MHz bands to 50% or more of the U.S. population by 6/14/2023.

Special condition 5d (9/11/2020): DISH has committed to make significant payments to the U.S. Treasury if it does not meet its deployment commitments and that commitment is a condition of the waiver/extension grant and modification of this license in DA 20-1072. These commitments include, but are not limited to, mandatory monetary payments for failure to meet deployment commitments (that are separate from the final buildout requirements), status reports, and verification metrics. If DISH fails to meet the conditions of these grants, it must make the payments required. In addition to mandatory monetary payments (and license cancellations), DISH continues to be subject to all of the Commission's other enforcement and regulatory powers for failing to meet an y condition of the grants and modifications made on 9/11/2020.

Call Sign: T060430104 File Number: Print Date:

Special Condition 5e (9/11/2020): Until September 11, 2026, licensee shall not (1) sell this license without the advance approval of both the FCC and the U.S. Department of Justice or (2) in any 12-month period provide in the Economic Area of this license more than 35% of the capacity of its 5G network to any of the three largest wireless facilities-based providers (alone or in combination) without prior FCC approval. Sell means (i) to transfer, assign, or dispose of this license in any manner either directly or indirectly; or (ii) to transfer control of an entity holding this license; or (iii) to enter into a lease arrangement or any other arrangement that results in the transfer of de jure or de facto control of this license.

Call Sign: T060430104 File Number: Print Date:

700 MHz Relicensed Area Information:

Market Name Buildout Deadline Buildout Notification Status

REFERENCE COPY

This is not an official FCC license. It is a record of public information contained in the FCC's licensing database on the date that this reference copy was generated. In cases where FCC rules require the presentation, posting, or display of an FCC license, this document may not be used in place of an official FCC license.



Federal Communications Commission

Wireless Telecommunications Bureau

RADIO STATION AUTHORIZATION

LICENSEE: MANIFEST WIRELESS L.L.C.

ATTN: ALISON MINEA MANIFEST WIRELESS L.L.C. 1110 VERMONT AVENUE, NW, SUITE 750 WASHINGTON, DC 20005

Call Sign WQJZ246	File Number
WY - 700 MHz Lov	Service wer Band (Blocks A, & E)

FCC Registration Number (FRN): 0017173121

Grant Date 02-20-2009	Effective Date 09-11-2020	Expiration Date 06-14-2023	Print Date
Market Number BEA104		Channel Block Sub-Market D E 0	
		t Name WI-IA-IL	
st Build-out Date 03-07-2017	2nd Build-out Date 06-14-2023	3rd Build-out Date	4th Build-out Date

Waivers/Conditions:

If the facilities authorized herein are used to provide broadcast operations, whether exclusively or in combination with other services, the licensee must seek renewal of the license either within eight years from the commencement of the broadcast service or within the term of the license had the broadcast service not been provided, whichever period is shorter in length. See 47 CFR §27,13(b).

Special Condition for AU/name change (6/4/2016): Grant of the request to update licensee name is conditioned on it not reflecting an assignment or transfer of control (see Rule 1.948); if an assignment or transfer occurred without proper notification or FCC approval, the grant is void and the station is licensed under the prior name.

Conditions:

Pursuant to §309(h) of the Communications Act of 1934, as amended, 47 U.S.C. §309(h), this license is subject to the following conditions: This license shall not vest in the licensee any right to operate the station nor any right in the use of the frequencies designated in the license beyond the term thereof nor in any other manner than authorized herein. Neither the license nor the right granted thereunder shall be assigned or otherwise transferred in violation of the Communications Act of 1934, as amended. See 47 U.S.C. § 310(d). This license is subject in terms to the right of use or control conferred by §706 of the Communications Act of 1934, as amended. See 47 U.S.C. §606.

This license may not authorize operation throughout the entire geographic area or spectrum identified on the hardcopy version. To view the specific geographic area and spectrum authorized by this license, refer to the Spectrum and Market Area information under the Market Tab of the license record in the Universal Licensing System (ULS). To view the license record, go to the ULS homepage at http://wireless.fcc.gov/uls/index htm?job=home and select "License Search". Follow the instructions on how to search for license information.

Licensee Name: MANIFEST WIRELESS L.L.C.

Call Sign: WQJZ246 File Number: Print Date:

Special Condition 1 (9/11/2020): Licensee is an indirect, wholly owned subsidiary of DISH Network Corporation (DISH). This license is subject to licensee's compliance with the conditions and restrictions imposed by the Commission in MO&O, Declaratory Ruling and Order of Proposed Modification, FCC 19-103 and the commitments made by DISH in its July 26, 2019 Commitments Letter including Attachment A thereto (see, e.g., FCC 19-103 at App. H), as modified by the Commission, both of which are incorporated by reference into and made operative by Order of Modification and Extension of Time to Construct, DA 20-1072 (WTB Sept. 11, 2020). These conditions, restrictions and commitments include, but are not limited to, the following (see FCC 19-103 and DA 20-1072 forfurther information):

Special Condition 1a (9/11/2020): DISH is obligated to provide 5G Broadband Service over this license. DISH has waived its rights to use this license under the Commission's flexible-use policies and this license is expressly conditioned on DISH building, deploying, and offering 5G Broadband Service, which means at least 3GPP Release 15 capable of providing Enhanced Mobile Broadband (eMBB) functionality. 5G is defined as the 5G New Radio interface standard as described in 3GPP Release 15, available at https://www.3gpp.org/release-15, or 3GPP Release 16 within 3 years of 3GPP final approval. This condition does not preclude DISH from providing IoT as a service in addition to the 5G Broadband Service, but DISH is precluded from relying on IoT (or any other non-5G Broadband Service) operations to satisfy its buildout requirements and commitments.

Special Condition 1b (9/11/2020): Final Buildout Requirement. Licensee shall provide 5G Broadband Service coverage and offer 5G Broadband Service by 6/14/2023 to at least seventy (70) percent of the population in the license area of this license. If licensee fails to establish that it meets this Final Buildout Requirement in the license area of this license, its authorization for unserved areas shall terminate automatically without Commission action. See Public Notice, DA 19-77 (licensee keeps the areas of the license that it serves and the remaining unserved areas are returned to FCC's inventory for relicensing).

Special Condition 1c (9/11/2020): Contingent extension: The Final Buildout Requirement in Special Condition 1b shall be extended to 6/14/2025 if licensee establishes that it is offering 5G Broadband Service with respect to its Lower 700 MHz E Block licenses to 50% or more of the U.S. population covered by DISH's Lower 700 MHz E Block licenses by 6/14/2023.

Special Condition 1d (9/11/2020): DISH has committed to make significant payments to the U.S. Treasury if it does not meet its deployment commitments and that commitment is a condition of the waiver/extension grant and modification of this license in DA 20-1072. These commitments include, but are not limited to, mandatory monetary payments for failure to meet deployment commitments (that are separate from the final buildout requirements), status reports, and verification metrics. If DISH fails to meet the conditions of these grants, it must make the payments required. In addition to mandatory monetary payments (and automatic license terminations), DISH continues to be subject to all of the Commission's other enforcement and regulatory powers for failing to meet any condition of the grants and modifications made on 9/11/2020.

Licensee Name: MANIFEST WIRELESS L.L.C.

Call Sign: WQJZ246 File Number: Print Date:

700 MHz Relicensed Area Information:

Market Name Buildout Deadline Buildout Notification Status

REFERENCE COPY

This is not an official FCC license. It is a record of public information contained in the FCC's licensing database on the date that this reference copy was generated. In cases where FCC rules require the presentation, posting, or display of an FCC license, this document may not be used in place of an official FCC license.



Federal Communications Commission

Wireless Telecommunications Bureau

RADIO STATION AUTHORIZATION

LICENSEE: AMERICAN H BLOCK WIRELESS L.L.C.

ATTN: OFFICE GEN. COUNSEL, LEGAL DEPT. AMERICAN H BLOCK WIRELESS L.L.C. PO BOX 6663 ENGLEWOOD, CO 80155-6663

Call Sign WQTX303	File Number
Radio	Service
AH - AWS-H Block	k (at 1915-1920 MHz
and 1995-	2000 MHz)

FCC Registration Number (FRN): 0023125057

Grant Date 04-29-2014	Effective Date 09-11-2020	Expiration Date 06-14-2023	Print Date
Market Number BEA104		hannel Block Sub-Market I	
		ot Name WI-IA-IL	
st Build-out Date 04-29-2018	2nd Build-out Date 06-14-2023	3rd Build-out Date	4th Build-out Date

Waivers/Conditions:

Special Condition 1 (9/11/2020): Licensee is an indirect, wholly owned subsidiary of DISH Network Corporation (DISH). This license is subject to licensee's compliance with the conditions and restrictions imposed by the Commission in MO&O, Declaratory Ruling and Order of Proposed Modification, FCC 19-103 and the commitments made by DISH in its July 26, 2019 Commitments Letter including Attachment A thereto (see, e.g., FCC 19-103 at App. H), as modified by the Commission, both of which are incorporated by reference into and made operative by Order of Modification and Extension of Time to Construct, DA 20-1072 (WTB Sept. 11, 2020). These conditions, restrictions and commitments include, but are not limited to, the following (see FCC 19-103 and DA 20-1072 for further information):

Conditions:

Pursuant to §309(h) of the Communications Act of 1934, as amended, 47 U.S.C. §309(h), this license is subject to the following conditions: This license shall not vest in the licensee any right to operate the station nor any right in the use of the frequencies designated in the license beyond the term thereof nor in any other manner than authorized herein. Neither the license nor the right granted thereunder shall be assigned or otherwise transferred in violation of the Communications Act of 1934, as amended. See 47 U.S.C. § 310(d). This license is subject in terms to the right of use or control conferred by §706 of the Communications Act of 1934, as amended. See 47 U.S.C. §606.

This license may not authorize operation throughout the entire geographic area or spectrum identified on the hardcopy version. To view the specific geographic area and spectrum authorized by this license, refer to the Spectrum and Market Area information under the Market Tab of the license record in the Universal Licensing System (ULS). To view the license record, go to the ULS homepage at http://wireless.fcc.gov/uls/index htm?job=home and select "License Search". Follow the instructions on how to search for license information.

Licensee Name: AMERICAN H BLOCK WIRELESS L.L.C.

Call Sign: WQTX303 File Number: Print Date:

Special Condition 1a (9/11/2020): DISH is obligated to provide 5G Broadband Service over this license. DISH has waived its rights to use this license under the Commission's flexible-use policies and this license is expressly conditioned on DISH building, deploying, and offering 5G Broadband Service, which means at least 3GPP Release 15 capable of providing Enhanced Mobile Broadband (eMBB) functionality. 5G is defined as the 5G New Radio interface standard as described in 3GPP Release 15, available at https://www.3gpp.org/release-15, or 3GPP Release 16 within 3 years of 3GPP final approval. This condition does not preclude DISH from providing IoT as a service in addition to the 5G Broadband Service, but DISH is precluded from relying on IoT (or any other non-5G Broadband Service) operations to satisfy its buildout requirements and commitments.

Special Condition 1b (9/11/2020): Final Buildout Requirement. With respect to this H Block license, licensee shall provide 5G Broadband Service coverage and offer 5G Broadband Service by 6/14/2023 to at least seventy (75) percent of the population in thelicense area. If licensee fails to establish that it meets this Final Buildout Requirement with respect to this H Block license, this authorization shall terminate automatically without Commission action. See § 27.14(r)(3).

Special Condition 1c (9/11/2020): Contingent extension: The Final Buildout Requirement in special condition 1b shall be extended to 6/14/2025 if licensee establishes that it is offering 5G Broadband Service with respect to its AWS H Block licenses to 50% or more of the U.S. population by 6/14/2023.

Special Condition 1d (9/11/2020): DISH has committed to make significant payments to the U.S. Treasury if it does not meet its deployment commitments and that commitment is a condition of the waiver/extension grant and modification of this license in DA 20-1072. These commitments include, but are not limited to, mandatory monetary payments for failure to meet deployment commitments (that are separate from the final buildout requirements), status reports, and verification metrics. If DISH fails to meet the conditions of these grants, it must make the payments required. In addition to mandatory monetary payments (and license cancellations), DISH continues to be subject to all of the Commission's other enforcement and regulatory powers for failing to meet any condition of the grants and modifications made on 9/11/2020.

Licensee Name: AMERICAN H BLOCK WIRELESS L.L.C.

Call Sign: WQTX303 File Number: Print Date:

700 MHz Relicensed Area Information:

Market Name Buildout Deadline Buildout Notification Status

REFERENCE COPY

This is not an official FCC license. It is a record of public information contained in the FCC's licensing database on the date that this reference copy was generated. In cases where FCC rules require the presentation, posting, or display of an FCC license, this document may not be used in place of an official FCC license.



Federal Communications Commission

Wireless Telecommunications Bureau

RADIO STATION AUTHORIZATION

LICENSEE: PARKERB.COM WIRELESS L.L.C.

ATTN: JEFFREY BLUM PARKERB.COM WIRELESS L.L.C. PO BOX 6663 ENGELWOOD, CO 80155

Call Sign WQZM344	File Number
Radio	Service
WT - 600	MHz Band
W1 -000	WITE Dand

FCC Registration Number (FRN): 0025268459

Grant Date 06-14-2017	Effective Date 09-11-2020	Expiration Date 06-14-2029	Print Date
Market Number PEA122		Channel Block A	
		t Name on, WI	
st Build-out Date	2nd Build-out Date 06-14-2025	3rd Build-out Date	4th Build-out Date

Waivers/Conditions:

Special Condition 1 (9/11/2020): Licensee is an indirect, wholly owned subsidiary of DISH Network Corporation (DISH). This license is subject to licensee's compliance with the conditions and restrictions imposed by the Commission in MO&O, Declaratory Ruling and Order of Proposed Modification, FCC 19-103 and the commitments made by DISH in its July 26, 2019 Commitments Letter including Attachment A thereto (see, e.g., FCC 19-103 at App. H), as modified by the Commission, both of which are incorporated by reference into and made operative by Order of Modification and Extension of Time to Construct, DA 20-1072 (WTB Sept. 11, 2020). These conditions, restrictions and commitments include, but are not limited to, the following (see FCC 19-103 and DA 20-1072 for further information):

Conditions:

Pursuant to §309(h) of the Communications Act of 1934, as amended, 47 U.S.C. §309(h), this license is subject to the following conditions: This license shall not vest in the licensee any right to operate the station nor any right in the use of the frequencies designated in the license beyond the term thereof nor in any other manner than authorized herein. Neither the license nor the right granted thereunder shall be assigned or otherwise transferred in violation of the Communications Act of 1934, as amended. See 47 U.S.C. § 310(d). This license is subject in terms to the right of use or control conferred by §706 of the Communications Act of 1934, as amended. See 47 U.S.C. §606.

This license may not authorize operation throughout the entire geographic area or spectrum identified on the hardcopy version. To view the specific geographic area and spectrum authorized by this license, refer to the Spectrum and Market Area information under the Market Tab of the license record in the Universal Licensing System (ULS). To view the license record, go to the ULS homepage at http://wireless.fcc.gov/uls/index htm?job=home and select "License Search". Follow the instructions on how to search for license information.

Licensee Name: PARKERB.COM WIRELESS L.L.C.

Call Sign: WQZM344 File Number: Print Date:

Special Condition 1a (9/11/2020): DISH is obligated to provide 5G Broadband Service over this license. DISH has waived its rights to use this license under the Commission's flexible-use policies and this license is expressly conditioned on DISH building, deploying, and offering 5G Broadband Service, which means at least 3GPP Release 15 capable of providing Enhanced Mobile Broadband (eMBB) functionality. 5G is defined as the 5G New Radio interface standard as described in 3GPP Release 15, available at https://www.3gpp.org/release-15, or 3GPP Release 16 within 3 years of 3GPP final approval. This condition does not preclude DISH from providing IoT as a service in addition to the 5G Broadband Service, but DISH is precluded from relying on IoT (or any other non-5G Broadband Service) operations to satisfy its buildout requirements and commitments.

Special Condition 1b (9/11/2020): Final Buildout Requirement. With respect to this 600 MHz Band license, licensee shall provide 5G Broadband Service coverage and offer 5G Broadband Service by 6/14/2025 to at least seventy (75) percent of the population in the license area. If licensee fails to establish that it meets this Final Buildout Requirement with respect to this 600 MHz Band license, this authorization shall terminate automatically without Commission action. See § 27.14(t)(4).

Special Condition 1c (9/11/2020): DISH has committed to make significant payments to the U.S. Treasury if it does not meet its deployment commitments and that commitment is a condition of the waiver/extension grant and modification of this license in DA 20-1072. These commitments include, but are not limited to, mandatory monetary payments for failure to meet deployment commitments (that are separate from the final buildout requirements), status reports, and verification metrics. If DISH fails to meet the conditions of these grants, it must make the payments required. In addition to mandatory monetary payments (and license cancellations), DISH continues to be subject to all of the Commission's other enforcement and regulatory powers for failing to meet any condition of the grants and modifications made on 9/11/2020.

Special Condition 1d (9/11/2020): Until September 11, 2026, licensee shall not (1) sell this license without the advance approval of both the FCC and the U.S. Department of Justice or (2) in any 12-month period provide in the Partial Economic Area of thislicense more than 35% of the capacity of its 5G network to any of the three largest wireless facilities-based providers (alone or in combination) without prior FCC approval. Sell means (i) to transfer, assign, or dispose of this license in any manner either directly or indirectly; or (ii) to transfer control of an entity holding this license; or (iii) to enter into a lease arrangement or any other arrangement that results in the transfer of de jure or de facto control of this license.

Licensee Name: PARKERB.COM WIRELESS L.L.C.

Call Sign: WQZM344 File Number: Print Date:

700 MHz Relicensed Area Information:

Market Name Buildout Deadline Buildout Notification Status



September 6, 2022

To whom it may concern:

The proposed DISH Wireless LLC wireless equipment (see attached specification sheets) with a centerline radiation point of 160' to be located at on the parcel 028/0610-021-8245-0 in the town of Dunn (more specifically at latitude: 43 01 01N and longitude: 89 16 15.4W) will operate below the maximum permissible exposures for both Occupational/Controlled and General Population/Uncontrolled thresholds mandated by the FCC.

If any additional information is required, please contact myself or our primary site acquisition vendor, Derek McGrew of CelluSite, LLC (derek@cellusite.net).

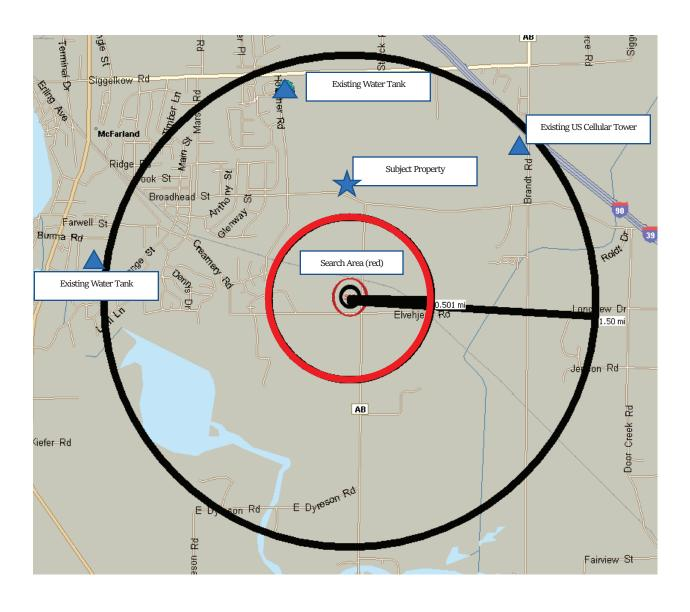
Sincerely,

DISH Wireless LLC

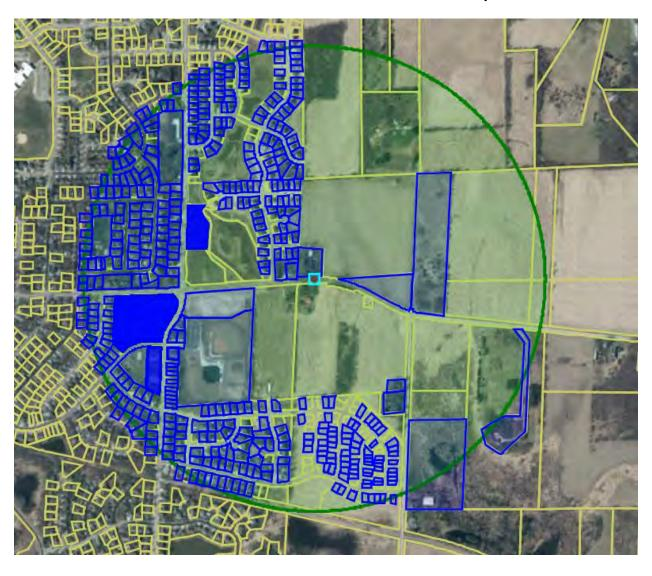
By: Maghan Lanigan
Name: Meghan Lanigan

Title: Site Development Manager

EXHIBIT F



1/2 Mile Radius – Residence Map



[<u> </u>	
SKAAR SCATTERED ACRES IN		2453 W STAR RD	COTTAGE GROVE, WI 53527
THOMAS M ANDERSON	JOHN H CORRELL	3393 COUNTY HIGHWAY N	,
THOMAS M ANDERSON	JOHN H CORRELL	3393 COUNTY HIGHWAY N	MN MCFARLAND, WI 53558
WESLEY J LICHT	JANE C LICHT	2964 COUNTY HIGHWAY A	AB MCFARLAND, WI 53558
BRANDY J ALDERMAN		6109 MEADOWSWEET TRI	MCFARLAND, WI 53558
STEVEN L RIECKS	PRISCILLA M RIECKS	6138 MEADOWSWEET TRI	MCFARLAND, WI 53558
JENNIFER ANN MITCHELL	DANIEL WAYNE BROWN	6128 MEADOWSWEET TRL	MCFARLAND, WI 53558
CRAIG A VANHOUTEN	NICHOLE D VANHOUTEN	6118 MEADOWSWEET TRI	MCFARLAND, WI 53558
STEVEN JAMES CONNER	CHRISTINA LYNN PANAG	GIS 6108 MEADOWSWEET TRI	MCFARLAND, WI 53558
GERALD E MULLEN	CAROL M MULLEN	6115 WHITE DAISY CT	MCFARLAND, WI 53588
SCOTT SCHULZ	CHRISTY SCHULZ	6125 WHITE DAISY CT	MCFARLAND, WI 53558
WBC VALENZA REV LIVING T	R	6143 WHITE DAISY CT	MCFARLAND, WI 53558
ERIC J NIEBUHR	LYNDSEY M NIEBUHR	6138 PACIFIC CRST	MCFARLAND, WI 53558
DANIEL HUGHES SCHENKAT	MARGARET ELIZABETH S	SCHENKAT 6150 SHOOTING STAR TRL	MCFARLAND, WI 53558
JOSHUA D OLSON	REBEKAH A OLSON	6312 MORNING DOVE DR	MCFARLAND, WI 53558
TRAVIS RODERICK ELLIS	NICOLE TAYLOR HEILIGE	R 6120 SHOOTING STAR TRL	
JOHN VALENZUELA	KIMBERLY VALENZUELA	6110 SHOOTING STAR TRL	· · · · · · · · · · · · · · · · · · ·
KEVIN SINGER	ERIN SINGER	6100 SHOOTING STAR CT	MCFARLAND, WI 53558
JEFFREY EILBES	ANGELA EILBES	APT 2 4711 SIGGELKOW RI	
LYLE MORRIS	LAURIE MORRIS	6070 SHOOTING STAR CT	MCFARLAND, WI 53558
ANTHONY PLOURDE	JAMIE MILLER PLOURDE		MCFARLAND, WI 53558
JOSEPH GANSKE	LAURA ANN GANSKE	6031 SHOOTING STAR CT	MCFARLAND, WI 53558
HEIDI M KLOSTER	LAURA ANN GANSKE	6041 SHOOTING STAR CT	MCFARLAND, WI 53558
	+ + +		,
LACEY KUMAR	7.00.57.1	6051 SHOOTING STAR CT	MCFARLAND, WI 53558
SADOFF REV TR, STACEY ELIZ	•	5600 N PENINSULA WAY	MCFARLAND, WI 53558
Current Owner	Current Owner	5624 N PENINSULA WAY	MCFARLAND, WI 53558
JOSHUA C KAMPMEIER	MELISSA M KAMPMEIER		MCFARLAND, WI 53558
MCFARLAND, VILLAGE OF		PO BOX 110	MCFARLAND, WI 53558
MCFARLAND, VILLAGE OF		PO BOX 110	MCFARLAND, WI 53558
HEIDI K HEFFRON-CLARK		5501 PRAIRIE PLACE DR	MCFARLAND, WI 53558
EMILY ELIZABETH WIESMAN		5505 PRAIRIE PLACE DR	MCFARLAND, WI 53558
MICHAEL C BENNETT		5516 PRAIRIE PLACE DR	MCFARLAND, WI 53558
EMER FAMILY TR		5517 PRAIRIE PLACE DR	MCFARLAND, WI 53558
KEANNA L NEAL		5518 PRAIRIE PLACE DR	MCFARLAND, WI 53558
JILL A HALVERSON		5523 PRAIRIE PLACE DR	MCFARLAND, WI 53558
SUSAN K SKUTLEY		5524 PRAIRIE PLACE DR	MCFARLAND, WI 53558
JENNY REBECCA WELLS		5526 PRAIRIE PLACE DR	MCFARLAND, WI 53558
KEVIN J CASSIDY	CHELSEA T CASSIDY	5527 PRAIRIE PLACE DR	MCFARLAND, WI 53558
KYLE KOCH		5529 PRAIRIE PLACE DR	MCFARLAND, WI 53558
DANIEL W BURKE	RENEE A BURKE	5533 PRAIRIE PLACE DR	MCFARLAND, WI 53558
CHRISTIAN E GROBE	GRACE A HENNEN	5534 PRAIRIE PLACE DR	MCFARLAND, WI 53558
SAMUEL CLAYTON FAUST	CHEYENNE LOUISE FAUS	ST 5536 PRAIRIE PLACE DR	MCFARLAND, WI 53558
JACK PROPSON		5538 PRAIRIE PLACE DR	MCFARLAND, WI 53558
VENNEVOLL INC		400 N MORRIS ST	STOUGHTON, WI 53589
ARIF M KHAN	SADIA ARIF	3486 COUNTY HIGHWAY N	
DEREK J MARKS	KRISTINE MARKS	3502 COUNTY HIGHWAY N	
CLAIR UTTER	JACQUELINE UTTER	3495 COUNTY HIGHWAY N	· · · · · · · · · · · · · · · · · · ·
MCFARLAND SCHOOL DISTR		5101 FARWELL ST	MCFARLAND, WI 53558
Current Owner	101	5915 MILWAUKEE ST	MCFARLAND, WI 53558
ANR PIPELINE COMPANY	- - 	UNIT S1743B 1001 LOUISIA	· · · · · · · · · · · · · · · · · · ·
CLAIR UTTER	JACQUELINE UTTER	3495 COUNTY HIGHWAY N	· · · · · · · · · · · · · · · · · · ·
	JACQUELINE UTTER		, ,
PHYLLIS K GRANT	Current Current	3037 COUNTY HIGHWAY A	· ·
Current Owner	Current Owner	5504 HOLSCHER RD	MCFARLAND, WI 53558
DENISE TERRIAN	WARLES	420 CONCORD DR	OREGON, WI 53575
ANNE F JANELSINS	KARLIS S JANELSINS	5510 HOLSCHER RD	MCFARLAND, WI 53558
CHRIS ST CLAIR	MEGHAN ST CLAIR	5602 HOLSCHER RD	MCFARLAND, WI 53558

DIETZEL LIVING TR, GERA	VI D 8' CI I	: A N	T		5605 CHESTNUT LN		MCFARLAND, WI 53558
Current Owner	ALD & 303	Current Ow	nor		5608 HOLSCHER RD		MCFARLAND, WI 53597
RUTH ANN WHITEHORS	E DI IDNIC	Current Ow	ilei		5607 CHESTNUT LN		MCFARLAND, WI 53557
DIETZEL LIVING TR, GERA		: A NI			5605 CHESTNUT LN		MCFARLAND, WI 53558
T	ALD & 303	Current Ow	nor.		5603 CHESTNUT LN		MCFARLAND, WI 53558
Current Owner		LINDA J CRO					,
MARTIN F CROAK	DI EC D	LINDA J CK	JAK		5601 CHESTNUT LN		MCFARLAND, WI 53558
KOEHLER IRREV TR, CHA	IRLES P	5.4.61.151.611	****		5511 CHESTNUT LN		MCFARLAND, WI 53558
PATRICK CHAMBERS		RACHEL CH			5503 CHESTNUT LN		MCFARLAND, WI 53558
RACHEL CHAMBERS		PATRICK CH			5503 CHESTNUT LN		MCFARLAND, WI 53558
MARSHALL CHARLESWO	DRTH		IARLESWOR	TH	5606 CHESTNUT LN		MC FARLAND, WI 53558
MICHAEL J FLAHERTY		DIANE E NO	DRMAN		5604 CHESTNUT LN		MCFARLAND, WI 53558
PARPART REV TR, MICH	AEL J				5510 CHESTNUT LN		MCFARLAND, WI 53558
ALAN PERSINGER		JACLYN PER	RSINGER		5508 CHESTNUT LN		MCFARLAND, WI 53558
Current Owner		Current Ow	ner		5506 CHESTNUT LN		MCFARLAND, WI 53558
LEWIS REV LIVING TR, PA	AULETTE F	}			5714 CURTIS ST		MCFARLAND, WI 53558
MARY ANN SMITH					5802 CURTIS ST		MCFARLAND, WI 53558
JULIE A HOEGE					5804 CURTIS ST		MCFARLAND, WI 53558
Current Owner		Current Ow	ner		5806 CURTIS ST		MCFARLAND, WI 53558
Current Owner					5505 CARDINAL DR		MCFARLAND, WI 53558
SHARON A EGGLESTON					5509 CARDINAL DR		MCFARLAND, WI 53558
Current Owner					5511 CARDINAL DR		MCFARLAND, WI 53558
BRENNA PATTERSON					5603 CARDINAL DR		MCFARLAND, WI 53558
Current Owner		Current Ow	ner		5811 SAUK LN		MCFARLAND, WI 53558
ANGELA L BAZAN					5713 SAUK LN		MCFARLAND, WI 53558
Current Owner		Current Ow	ner		UNIT #1 5709 SAUK LN	<u> </u>	MCFARLAND, WI 53558
Current Owner		Current Ow			5604 CARDINAL DR		MCFARLAND, WI 53558
	SINN & LEUNG REV TR, RICHARD & SUI LAN			376 SUMMERFIELD DE	<u> </u>	MILPITAS, CA 95035	
MICHAEL WIENKE	(ICHAID	TAMARA J I	ΒΔΙΙΗς		5510 CARDINAL DR	Ì	MCFARLAND, WI 53558
Current Owner		Current Ow	+		5508 CARDINAL DR		MCFARLAND, WI 53558
WILLIAM R BLEY		LANE B BEC			5805 CURTIS ST		MCFARLAND, WI 53558
DEMETRIUS A SALINAS		ANGELA L S			5803 CURTIS ST		MCFARLAND, WI 53558
TIMOTHY J BAUER		LAURA J BA			5715 CURTIS ST		,
							MCFARLAND, WI 53558
Current Owner		Current Ow			5713 CURTIS ST		MCFARLAND, WI 53558
RACHEL JONES	,	MICHAEL H	JOINES		5509 GLENWAY ST		MCFARLAND, WI 53558
DEBRA DORIS BUNBURY		CINIDY D DD	ANDT		5603 GLENWAY ST		MCFARLAND, WI 53558
JACK G BRANDT		CINDY R BR			5605 GLENWAY ST		MCFARLAND, WI 53558
JOHN R OBST		BARBARA L	OBST		5810 BROADHEAD ST		MCFARLAND, WI 53558
MCFARLAND LUTHERAN	I CEMETER				NOT PROVIDED		NOT PROVIDED, WI 99999
GLENN HECKARD		MARY HECH	KARD		5854 HOLSCHER RD		MCFARLAND, WI 53558
MELANIE A BOEHNEN					5866 HOLSCHER RD		MCFARLAND, WI 53558
BENJAMIN M ARPKE		ALISSA J AR	PKE		5878 HOLSCHER RD		MCFARLAND, WI 53558
SUSAN M DONDLINGER					5884 HOLSCHER RD		MCFARLAND, WI 53558
THOMAS H SALO		MARY J SAL	.0		5806 HOLSCHER RD		MCFARLAND, WI 53558
MARY ANN PICONE					5812 HOLSCHER RD		MCFARLAND, WI 53558
WILLIAMS LIVING TR, EN	лма L				5818 HOLSCHER RD		MCFARLAND, WI 53558
Current Owner					5836 HOLSCHER RD		MCFARLAND, WI 53558
STEVEN E ROGERS					5842 HOLSCHER RD		MCFARLAND, WI 53558
NATHAN R GAST		JOAN E GAS	ST		5706 RUNNING DEER	ΓRL	MCFALAND, WI 53558
LARRY J WICKERSHAM		HEATHER K	WICKERSHA	AM	5702 RUNNING DEER	ΓRL	MCFARLAND, WI 53558
JEFFREY M REINHOLTZ			REINHOLTZ		5701 RUNNING DEER		MCFARLAND, WI 53558
YUSHAN ZHAO			Ī		5705 RUNNING DEER		MCFARLAND, WI 53558
Current Owner		Current Ow	ner		5707 RUNNING DEER		MCFARLAND, WI 53558
STEVEN A RIESE		KAREN A RI			5711 RUNNING DEER		MCFARLAND, WI 53558
ROBERT T POPE		PEGGY J PO			5715 RUNNING DEER		MCFARLAND, WI 53558
HOLZMANN LIVING TR		1			5803 RUNNING DEER		MCFARLAND, WI 53558
Current Owner					5920 OSBORN DR		MCFARLAND, WI 53558
Current Owner					2220 C3BORN DR	J.	IVICI AILLAIVU, VVI 33330

WILLIAM CANTY	JENNIFER CANTY	1	5916 PRAIRIE WOOD I	NP	MCFARLAND, WI 53558
KEVIN D MILLER	KATHERINE C MIL	LED	5964 PRAIRIE WOOD I		MCFARLAND, WI 53558
LARRY D RAESE	MARYANNE M RA		5976 PRAIRIE WOOD I		MCFARLAND, WI 53558
VINCIL VARGHESE	IVIANTAININE IVI NA	ALSE	5891 HOLSCHER RD	I	MCFARLAND, WI 53558
BABCOCK IRREV TR					, and the second
			5879 HOLSCHER RD		MCFARLAND, WI 53558
JEFFREY R NELSON			402 VIEW RD		MONTFORT, WI 53569
ROBERT CARDARELLA	DALWA EDIGUES		3419 NW 17TH LN		CAPE CORAL, FL 33993
DAVID J ERICKSON	PAULA J ERICKSO		5843 HOLSCHER RD		MCFARLAND, WI 53558
STEVEN K PERTZBORN	ANASTASIA M OL		5825 HOLSCHER RD		MCFARLAND, WI 53558
PAUL T SPELLMAN	ARDITH J SPELLM	AN	5831 HOLSCHER RD		MCFARLAND, WI 53558
MCFARLAND, VILLAGE OF			PO BOX 110		MCFARLAND, WI 53558
CLYDE J CARPENTER	BEBA B CARPENT		6001 OSBORN DR		MCFARLAND, WI 53558
KENNETH W STEBBINS	KAREN A STEBBIN	NS .	6007 OSBORN DR		MCFARLAND, WI 53558
TIMOTHY J MROWIEC			6013 OSBORN DR		MCFARLAND, WI 53558
MASON LIVING TR			6019 OSBORN DR		MCFARLAND, WI 53588
THOMAS B GANNON			2860 COUNTY HIGHW	/AY AB	MCFARLAND, WI 53558
KATHLEEN A RUBY			6002 OSBORN DR		MCFARLAND, WI 53558
DONALD E WETZEL	JEANNE O WETZE	L	5771 HOLSCHER RD		MCFARLAND, WI 53558
CAROL BECK			5700 PRAIRIE STONE	OR	MCFARLAND, WI 53558
GORDON S MOORE	YVONNE MOORE		5704 PRAIRIE STONE	OR .	MCFARLAND, WI 53558
COX LIVING TR			5708 PRAIRIE STONE	OR .	MCFARLAND, WI 53558
LARRY ALLEN	BEVERLY ALLEN		5913 GRANITE WAY		MCFARLAND, WI 53558
NELSON LIVING TR, RONALD A	& GAIL B		5929 GRANITE WAY		MCFARLAND, WI 53558
GULMIRE REV SURVIVOR'S TR,	TERRANCE L		5945 GRANITE WAY		MCFARLAND, WI 53558
ROBERT W LOVELACE			400 TOMPKINS DR		MADISON, WI 53716
FRANKLIN REV LIVING TR, SAN	DRA S		5721 PRAIRIE STONE	DR .	MCFARLAND, WI 53558
SCHALLER LIVING TR, RON & N			5716 PRAIRIE STONE	DR .	MCFARLAND, WI 53558
CARSON REV TR, JOAN M			5720 PRAIRIE STONE D		MCFARLAND, WI 53558
MCNAMEE REV TR, JOSEPH & :	SANDRA		UNIT #17 5724 PRAIRI	E STONE DR	MCFARLAND, WI 53558
JOSEPH C VAN FOSSEN	KIMBERLY A VAN	FOSSEN	5728 PRAIRIE STONE D		MCFARLAND, WI 53558
CAROLLO LIVING TR, ENRICO 8			5748 PRAIRIE STONE D		MCFARLAND, WI 53558
KRISTIN HIBBS	DALE HIBBS		5756 PRAIRIE STONE D		MCFARLAND, WI 53558
Current Owner	Current Owner		5753 PRAIRIE STONE D		MCFARLAND, WI 53558
RICHARD R BECKER	JUDITH A BECKER		5757 PRAIRIE STONE		MCFARLAND, WI 53558
GEORGE D MANNING	DIANE J MANNIN		5771 PRAIRIE STONE		MCFARLAND, WI 53558
LAMPS JT REV LIVING TR, GAR		<u> </u>	5775 PRAIRIE STONE		MCFARLAND, WI 53558
DONNA AMACHER	TIMETANTE		5764 PRAIRIE STONE		MCFARLAND, WI 53558
Current Owner	Current Owner		5768 PRAIRIE STONE D		MCFARLAND, WI 53558
MARLENE F RICHARD	Current Owner		5772 PRAIRIE STONE D		MCFARLAND, WI 53558
CASEY C DUFFEY	CHERYL M DUFFE	v	5993 GRANITE WAY	I	MCFARLAND, WI 53558
JOHN R GREDE	CAROLYN J GRED				,
	CAROLINIGRED	<u> </u>	5985 GRANITE WAY		MCFARLAND, WI 53558
JANE M GRINVALSKY	NAADTIIA LIIIGII	TC .	5969 GRANITE WAY		MCFARLAND, WI 53558
LARRY CLAYTON HUGHES	MARTHA J HUGH		5943 HOLSCHER RD		MCFARLAND, WI 53558
THOMAS SORNSON	KRISTIN SORNSOI	N .	5911 HOLSCHER RD	<u> </u>	MCFARLAND, WI 53558
VH ROSEWOOD FIELDS LLC			6801 SOUTH TOWNE		MADISON, WI 53713
VH ROSEWOOD FIELDS LLC			6801 SOUTH TOWNE I		MADISON, WI 53713
VH ROSEWOOD FIELDS LLC			6801 SOUTH TOWNE		MADISON, WI 53713
VH ROSEWOOD FIELDS LLC			6801 SOUTH TOWNE		MADISON, WI 53713
VH ROSEWOOD FIELDS LLC			6801 SOUTH TOWNE I		MADISON, WI 53713
	- 	1	6801 SOUTH TOWNE I	OR	MADISON, WI 53713
VH ROSEWOOD FIELDS LLC			000130011110111121		
VH ROSEWOOD FIELDS LLC VH ROSEWOOD FIELDS LLC			6801 SOUTH TOWNE	OR	MADISON, WI 53713
					MADISON, WI 53713 MADISON, WI 53713
VH ROSEWOOD FIELDS LLC			6801 SOUTH TOWNE	OR	,
VH ROSEWOOD FIELDS LLC VH ROSEWOOD FIELDS LLC			6801 SOUTH TOWNE I	OR OR	MADISON, WI 53713
VH ROSEWOOD FIELDS LLC VH ROSEWOOD FIELDS LLC VH ROSEWOOD FIELDS LLC			6801 SOUTH TOWNE I 6801 SOUTH TOWNE I 6801 SOUTH TOWNE I	OR OR OR	MADISON, WI 53713 MADISON, WI 53713

INIVECTATENT ACCULA		DA2 FOV BUIL CT	ODECON WILESEZE
INVESTMENT 468 LLC		842 FOX RUN CT	OREGON, WI 53575
INVESTMENT 468 LLC		842 FOX RUN CT	OREGON, WI 53575
INVESTMENT 468 LLC	 	842 FOX RUN CT	OREGON, WI 53575
INVESTMENT 468 LLC		842 FOX RUN CT	OREGON, WI 53575
INVESTMENT 468 LLC		842 FOX RUN CT	OREGON, WI 53575
INVESTMENT 468 LLC		842 FOX RUN CT	OREGON, WI 53575
INVESTMENT 468 LLC		842 FOX RUN CT	OREGON, WI 53575
INVESTMENT 468 LLC		842 FOX RUN CT	OREGON, WI 53575
INVESTMENT 468 LLC		842 FOX RUN CT	OREGON, WI 53575
MEGHAN SLUGA	BENJAMIN HAUCH	5942 VINTAGE BIRCH WAY	MCFARLAND, WI 53558
KAY E HETLAND		5948 VINTAGE BIRCH WAY	MCFARLAND, WI 53558
VH ROSEWOOD FIELDS LLC		6801 SOUTH TOWNE DR	MADISON, WI 53713
VH ROSEWOOD FIELDS LLC		6801 SOUTH TOWNE DR	MADISON, WI 53713
INVESTMENT 468 LLC		842 FOX RUN CT	OREGON, WI 53575
INVESTMENT 468 LLC		842 FOX RUN CT	OREGON, WI 53575
INVESTMENT 468 LLC		842 FOX RUN CT	OREGON, WI 53575
INVESTMENT 468 LLC		842 FOX RUN CT	OREGON, WI 53575
INVESTMENT 468 LLC		842 FOX RUN CT	OREGON, WI 53575
INVESTMENT 468 LLC		842 FOX RUN CT	OREGON, WI 53575
INVESTMENT 468 LLC		842 FOX RUN CT	OREGON, WI 53575
INVESTMENT 468 LLC		842 FOX RUN CT	OREGON, WI 53575
VH ROSEWOOD FIELDS LLC		6801 SOUTH TOWNE DR	MADISON, WI 53713
VH ROSEWOOD FIELDS LLC		6801 SOUTH TOWNE DR	MADISON, WI 53713
VH ROSEWOOD FIELDS LLC		6801 SOUTH TOWNE DR	MADISON, WI 53713
Current Owner	Current Owner	5943 VINTAGE BIRCH WAY	MCFARLAND, WI 53558
VH ROSEWOOD FIELDS LLC	Current Owner	6801 SOUTH TOWNE DR	MADISON, WI 53713
VH ROSEWOOD FIELDS LLC		6801 SOUTH TOWNE DR	MADISON, WI 53713
INVESTMENT 468 LLC		842 FOX RUN CT	OREGON, WI 53575
INVESTMENT 468 LLC	 	842 FOX RUN CT	OREGON, WI 53575
	DARGIA NOFGINGER		
DOUGLAS J NOFSINGER	DARCIA NOFSINGER	6554 PRAIRIE WOOD DR	MCFARLAND, WI 53558
JUSTIN CURRIER ROTHSCHILD	 	6548 PRAIRIE WOOD DR	MCFARLAND, WI 53558
INVESTMENT 468 LLC	 	842 FOX RUN CT	OREGON, WI 53575
INVESTMENT 468 LLC	 	842 FOX RUN CT	OREGON, WI 53575
INVESTMENT 468 LLC		842 FOX RUN CT	OREGON, WI 53575
INVESTMENT 468 LLC		842 FOX RUN CT	OREGON, WI 53575
INVESTMENT 468 LLC		842 FOX RUN CT	OREGON, WI 53575
INVESTMENT 468 LLC		842 FOX RUN CT	OREGON, WI 53575
INVESTMENT 468 LLC		842 FOX RUN CT	OREGON, WI 53575
INVESTMENT 468 LLC		842 FOX RUN CT	OREGON, WI 53575
INVESTMENT 468 LLC		842 FOX RUN CT	OREGON, WI 53575
VH ROSEWOOD FIELDS LLC		6801 SOUTH TOWNE DR	MADISON, WI 53713
VH ROSEWOOD FIELDS LLC		6801 SOUTH TOWNE DR	MADISON, WI 53713
VH ROSEWOOD FIELDS LLC		6801 SOUTH TOWNE DR	MADISON, WI 53713
SCOTT G WESTPHAL	MELINDA M WESTPHAL	5932 WIOUWASH WAY	MCFARLAND, WI 53558
RYAN F SMITH	AMBER K SMITH	5948 WIOUWASH WAY	MCFARLAND, WI 53558
JAMES STURM	NICOLE STURM	5917 PENINSULA WAY	MCFARLAND, WI 53558
MATTHEW R HAWLEY	LEAH N HERRO	4813 DREAM LN	MCFARLAND, WI 53718
CHRISTOPHER D LEADHOLM	MEGAN M LEADHOLM	6172 PRAIRIE WOOD DR	MCFARLAND, WI 53558
DETERMAN TR, DANIEL & KRIS	<u>_</u>	6148 PRAIRIE WOOD DR	MCFARLAND, WI 53558
W DAVID HARRIS	MIRIAM HARRIS	6124 PRAIRIE WOOD DR	MCFARLAND, WI 53558
Current Owner	Current Owner	6084 PRAIRIE WOOD DR	MCFARLAND, WI 53558
JACOB A SCHKIRKIE		6076 PRAIRIE WOOD DR	MCFARLAND, WI 53558
Current Owner	Current Owner	6052 PRAIRIE WOOD DR	MCFARLAND, WI 53558
Current Owner	Carrent Owner	5915 MILWAUKEE ST	MCFARLAND, WI 53558
Current Owner	+ + +	5915 MILWAUKEE ST	,
	+ + +		MCFARLAND, WI 53558
Current Owner		STE 2 4720 FARWELL ST	MCFARLAND, WI 53558

Comment Occurs	I C	TOOLO CHO AD DIVED IN	AACEARI AND MUESEES
Current Owner	Current Owner	6050 SUGAR RIVER LN	MCFARLAND, WI 53558
MATTHEW L BARNEY	KATHRYN M BARNEY	6033 SUGAR RIVER LN	MCFARLAND, WI 53558
Current Owner		6043 SUGAR RIVER LN	MCFARLAND, WI 53558
Current Owner	Current Owner	6063 SUGAR RIVER LN	MCFARLAND, WI 53558
MICHAEL KENNETH BRANDT	HILARY K BRANDT	6057 PRAIRIE WOOD DR	MCFARLAND, WI 53558
JAMI M NOYES	LAURA A NOYES	6165 PRAIRIE WOOD DR	MCFARLAND, WI 53558
O'LEARY LIVING TR		5922 PENINSULA WAY	MCFARLAND, WI 53558
Current Owner	Current Owner	6102 COPPER FALLS CT	MCFARLAND, WI 53558
MARK W HERRMAN	SARA J HERRMAN	5970 PENINSULA WAY	MCFARLAND, WI 53558
JEFF KLUGE	KRISTIN KLUGE	6190 TUSCOBIA TRL	MCFARLAND, WI 53558
KEVIN D BURKE	ALIXANDRA J BURKE	6142 TUSCOBIA TRL	MCFARLAND, WI 53558
TIMOTHY P KING	SARA M KING	6098 TUSCOBIA TRL	MCFARLAND, WI 53558
DONALD J SOPPE	SUSANNE M SOPPE	6060 TUSCOBIA TRL	MCFARLAND, WI 53558
Current Owner	Current Owner	6220 PRAIRIE WOOD DR	MCFARLAND, WI 53558
Current Owner		PO BOX 110	MCFARLAND, WI 53558
Current Owner		2923 CAMP LEONARD RD	MCFARLAND, WI 53558
NANCY J UTTERBACK		3029 COUNTY HIGHWAY AB	MCFARLAND, WI 53558
NANCY J UTTERBACK		3029 COUNTY HIGHWAY AB	MCFARLAND, WI 53558
MITCHELL LIVING TR, WILLIAM 8	& JOAN	5412 CHESTNUT LN	MCFARLAND, WI 53558
YOUNG LIVING TR, THOMAS & J		5408 CHESTNUT LN	MCFARLAND, WI 53558
RONALD J SWEENEY	MELINDA A SCHOEPP-SWEENEY	5809 BLACK WALNUT DR	MCFARLAND, WI 53558
JOSEPH J MARKING	MARIA A MOLEPSKE	5803 BLACK WALNUT DR	MCFARLAND, WI 53558
BRYAN BAXTER		5801 BLACK WALNUT DR	MCFARLAND, WI 53558
MARK R BENGRY	GEORGIANA R LOWE	5713 BLACK WALNUT DR	MCFARLAND, WI 53558
ALEX J OLSON	ERICA K TIMMERS	5802 BLACK WALNUT DR	MCFARLAND, WI 53558
Current Owner	Current Owner	5317 BLACK WALNUT DR	MCFARLAND, WI 53558
MARK SCHWARTZ	LINDA SCHWARTZ	5808 BLACK WALNUT DR	MCFARLAND, WI 53558
Current Owner	EINDA SCHWARTZ	5314 BLACK WALNUT DR	MCFARLAND, WI 53558
RIES LIVING TR, THOMAS G & PA	ATTV E	5904 SMITH RIDGE RD	MCFARLAND, WI 53558
BERG LIVING TR		5910 SMITH RIDGE RD	MCFARLAND, WI 53558
MARIA JAVEED	MUHAMMAD ASIF	5909 SMITH RIDGE RD	MCFARLAND, WI 53558
DANIEL L BRODOWSKY	KRISTIN A BRODOWSKY	5907 SMITH RIDGE RD	MCFARLAND, WI 53558
ERIC B HEMP	MICHELLE M HEMP	5905 SMITH RIDGE RD	· · · · · · · · · · · · · · · · · · ·
			MCFARLAND, WI 53558
LOUISE ANN PALMER-LUESSMA	IN .	5901 SMITH RIDGE RD	MCFARLAND, WI 53558
Current Owner	KATUDVALC KLEAGENT	5807 SMITH RIDGE RD	MCFARLAND, WI 53558
THOMAS J KLEMENT	KATHRYN S KLEMENT	5315 BLACK WALNUT DR	MCFARLAND, WI 53558
LANCE P HUDGENS	ERIN E HUDGENS	5319 BLACK WALNUT DR	MCFARLAND, WI 53558
WEN QI LIU	RU ZHENG	5321 BLACK WALNUT DR	MCFARLAND, WI 53558
JOSEPH V D'AMATO	DIANE L D'AMATO	5805 ASPEN CT	MCFARLAND, WI 53558
DUGAN LIVING TR, PATRICK & C		5803 ASPEN CT	MCFARLAND, WI 53558
CRAIG S SMITH	PATRICIA A VANDEWALL	2734 TOWER RD	MCFARLAND, WI 53558
ALYSSA J WILSON	BRETT M WILSON	5265 N PENINSULA WAY	MCFARLAND, WI 53558
JULIEN EDMOND ADRIEN LAVAN		5245 N PENINSULA WAY	MCFARLAND, WI 53558
ANTHONY JAMES HENNES	EMILY RAE HENNES	5314 N PENINSULA WAY	MCFARLAND, WI 53558
BLAKE GINDLING	EMILY GINDLING	5326 PENINSULA WAY	MCFARLAND, WI 53558
NICHOLAS SCHIAVO	REBECCA SCHIAVO	6038 E LINDEN PKWY	MCFARLAND, WI 53558
ALISON MURWIN	AUSTIN SABERS	6032 E LINDEN PKWY	MCFARLAND, WI 53558
Current Owner		5531 HOLSCHER RD	MCFARLAND, WI 53558
Current Owner		5521 HOLSCHER RD	MCFARLAND, WI 53558
JOEY J PRIEVE	JESSICA LYN PRIEVE	5511 HOLSCHER RD	MCFARLAND, WI 53590
Current Owner	Current Owner	6003 LITTLE BLUESTEM DR	MCFARLAND, WI 53558
STEPHEN J BRISTOW	SANDRA L BRISTOW	6027 LITTLE BLUESTEM DR	MCFARLAND, WI 53558
		6020 LITTLE DILIESTEM DD	MACEARIAND MUESEER
JAMES J QUAST	DEBRA SALEY	6039 LITTLE BLUESTEM DR	MCFARLAND, WI 53558
JAMES J QUAST GEORGE BEDNAR	DEBRA SALEY LINDA BEDNAR	6051 LITTLE BLUESTEM DR	MCFARLAND, WI 53558
			,

GALEN W HEYNE MESOR REY IR, ATHRYN A DERECCA WACHOWIAK SEAN M HART BRIDGET WAY MCFARLAND, WI 53558 MECHANALON, WI 53558 BRIVE D BRCKER BRIZE PINE RIDGE WAY MCFARLAND, WI 53558 BRIDGE WAY MCFARLAND, WI 53558	ROBERT BLUST	LINDA BLUST	5510 N PENINSULA WAY	MCFARLAND, WI 53558
JAMESON REVTE, RATHEWN A				, , , , , , , , , , , , , , , , , , ,
IDNATHAN E CRANE		REBECCA WACHOWIAK		·
SAAN HART	· · · · · · · · · · · · · · · · · · ·	LISA E CDANE		·
DOUG FISCHER CHRISTINA C				, , , , , , , , , , , , , , , , , , ,
DOUG FISCHER				
BRYCE D BECKER				, ,
GUTERT DOWNER G132 PINE RIDGE WAY MCFARLAND, WI 53558				·
JAMES R THOMPSON		TARA N BECKER		·
DAVID E NOYCE KIMBERLY A NOYCE 6122 PINE RIDGE WAY MCFARLAND, STATE BANK, W GORRIEN LIVING TR 5477 N PENINSULA WAY MCFARLAND, WI 53558 KEVIN PAMPUCH JENNIFER PAMPUCH JENNIFER PAMPUCH S383 N PENINSULA WAY MCFARLAND, WI 53558 KEVIN PAMPUCH JENNIFER PAMPUCH S383 N PENINSULA WAY MCFARLAND, WI 53558 NDERIM ISUFI NEIDET ISUFI S343 N PENINSULA WAY MCFARLAND, WI 53558 SCOTT TAUFERNER JAMIE L TAUFERNER GARRIEL TAUFERNER GARRIEL TAUFERNER GARRIEL TAUFERNER GARRIEL TAUFERNER GARRIEL TAUFERNER GARRIEL TAUFERNER S362 N PENINSULA WAY MCFARLAND, WI 53558 SCOTT TAUFERNER GARRIEL TAUFERNER GARRIEL TAUFERNER S362 N PENINSULA WAY MCFARLAND, WI 53558 AMANDRIT DHANOA SATINDER DHANOA MCFARLAND, WI 53558 WILCKE STACKOVICH AMY B JAMBESON YACKOVICH SOSSE LINDEN PKWY MCFARLAND, WI 53558 MICHAEL D GARNETT SATIL DILDEN PKWY MCFARLAND, WI 53558 MICHAEL D GARNETT SATIL DELUSTER DR MCFARLAND, WI 53558 MICHAEL D GARNETT SATIL DELUSTER DR MCFARLAND, WI 53558 MICHAEL D GARNETT SATIL DELUSTER DR MCFARLAND, WI 53558 MICHAEL D GARNETT SATIL DELUSTER DR MCFARLAND, WI 53558 MICHAEL D GARNETT SATIL DELUSTER DR MCFARLAND, WI 53558 MICHAEL D GARNETT SATIL DELUSTER DR MCFARLAND, WI 53558 MICHAEL D GARNETT SATIL DELUSTER DR MCFARLAND, WI 53				·
DBRIEN LIVINGTR S477 N PENINSULA WAY MCFARLAND, WI 53558				·
CHRISTOPHER MCKEE		KIMBERLY A NOYCE		·
IEVIN PAMPUCH STEPHANIE REED STEPHANIE STATE WEEKER STATE WEEKER STEPHANIE STATE WEEKER WILCKE TR, DAVID WE JULIE L MICKE TR, DAVID WE JULIE WEEKER MICKE TR, DAVID WEEKER MICKE TR, DAVID WE JULIE WEEKER MICKE TR, DAVID WEEKER MICKE TR, DAVID WEEKER MICK				
STEPHAMIERED S333 N PENINSULA WAY MCFARLAND, WI 53558				
NDERIM ISUFI NEIDET ISUFI S343 N PENINSULA WAY MCFARLAND, WI 53558 SCOTT TAUFERNER JAMME L TAUFERNER JASS N PENINSULA WAY MCFARLAND, WI 53558 BRIAN J RAPP CHERY L WEISS S498 N PENINSULA WAY MCFARLAND, WI 53558 BRIAN J RAPP CHERY L WEISS S498 N PENINSULA WAY MCFARLAND, WI 53558 WILCKE TR, DAVID W & JUUIE L GOOG E LINDEN PKWY MCFARLAND, WI 53558 WILCKE TR, DAVID W & JUUIE L GOOG E LINDEN PKWY MCFARLAND, WI 53558 NICK S YACKOVICH AMY B JAMESON YACKOVICH GOOG E LINDEN PKWY MCFARLAND, WI 53558 NICK S YACKOVICH AMY B JAMESON YACKOVICH GOOG E LINDEN PKWY MCFARLAND, WI 53558 NICH SA JACKOVICH AMY B JAMESON YACKOVICH JOHN RAMPER JAMI DUTTLE BLUESTEM DR MCFARLAND, WI 53558 ROBERT W KENDALL LINDA M KENDALL JOHN KRAMPER JAJIO LITTLE BLUESTEM DR MCFARLAND, WI 53558 RIK ANDREW MASSEY KELLI MARIE MASSEY GO38 LITTLE BLUESTEM DR MCFARLAND, WI 53558 ERIK ANDREW MASSEY KELLI MARIE MASSEY GO38 LITTLE BLUESTEM DR MCFARLAND, WI 53558 MICHAEL J EMRICK JULIE M EMRICK GO02 LITTLE BLUESTEM DR MCFARLAND, WI 53558 MICHAEL J EMRICK JULIE M EMRICK GO02 LITTLE BLUESTEM DR MCFARLAND, WI 53558 MICHAEL J EMRICK JULIE M EMRICK GO02 LITTLE BLUESTEM DR MCFARLAND, WI 53558		JENNIFER PAMPUCH		
SCOTT TAUFERNER JAMIE L TAUFERNER JAMIE L TAUFERNER S333 N PENINSULA WAY MCFARLAND, WI 53558 Current Owner Current Owner SATINDER PHANOA MCFARLAND, WI 53558 BRIAN J RAPP CHERYL L WEISS 5498 N PENINSULA WAY MCFARLAND, WI 53558 SCOTT T MUELLER ELIZABETH A IMPELLER 6080 E LINDEN PKWY MCFARLAND, WI 53558 NICK S YACKOVICH AMY B JAMESON YACKOVICH 6056 E LINDEN PKWY MCFARLAND, WI 53558 NICK S YACKOVICH AMY B JAMESON YACKOVICH 6056 E LINDEN PKWY MCFARLAND, WI 53558 NICK S YACKOVICH AMY B JAMESON YACKOVICH 6056 E LINDEN PKWY MCFARLAND, WI 53558 MICHAEL D GARNETT KELLY M GARNETT SATO LITTLE BLUESTEM DR MCFARLAND, WI 53558 DOHN KRAMPER ALLISON KRAMPER ALLISON KRAMPER 5430 LITTLE BLUESTEM DR MCFARLAND, WI 53558 ELIZABETH R JANOWSKI GO14 LITTLE BLUESTEM DR MCFARLAND, WI 53558 ELIZABETH R JANOWSKI JULIE M EMRICK GO02 LITTLE BLUESTEM DR MCFARLAND, WI 53558 MICHAEL J EMRICK JULIE M EMRICK GO02 LITTLE BLUESTEM DR MCFARLAND, WI 53558 MEGAN N GROVER TAYLOR E GROVER SAG3 HOLSCHER RD MCFARLAND, WI 53558 MCFARLAND,	STEPHANIE REED			MCFARLAND, WI 53558
CUTTENT OWNER AMANPRIT DHANDA SATINDER DHANDA MCFARLAND, WI 53558 SA98 N PENINSULA WAY MCFARLAND, WI 53558 SOOTT T MUELLER ELIZABETH A MUELLER 6080 E LINDEN PKWY MCFARLAND, WI 53558 MICKES YACKOVICH AMY B JAMESON YACKOVICH 6068 E LINDEN PKWY MCFARLAND, WI 53558 MICHELL D GARNETT KELLY M GARNETT SA70 LITTLE BLUESTEM DR MCFARLAND, WI 53558 ROBERT W KENDALL LINDA M KERALAND, WI 53558 LINDER BLUESTEM DR MCFARLAND, WI 53558 MICHAEL J EMRICK MIC	NDERIM ISUFI	NEJDET ISUFI	5343 N PENINSULA WAY	MCFARLAND, WI 53558
AMANPRIT DHANOA SATINDER DHANOA CHERYL L WEISS S498 N PENINSULA WAY MCFARLAND, WI 53558 WICKE TR, DAVID W & JULIE L G080 E LINDEN PKWY MCFARLAND, WI 53558 WILCKE TR, DAVID W & JULIE L G080 E LINDEN PKWY MCFARLAND, WI 53558 WILCKE TR, DAVID W & JULIE L G080 E LINDEN PKWY MCFARLAND, WI 53558 WILCKE TR, DAVID W & JULIE L G080 E LINDEN PKWY MCFARLAND, WI 53558 WILCKE TR, DAVID W & JULIE L G080 E LINDEN PKWY MCFARLAND, WI 53558 WILCKE TR, DAVID W & JULIE L G080 E LINDEN PKWY MCFARLAND, WI 53558 WILCKE TR, DAVID W & JULIE L G080 E LINDEN PKWY MCFARLAND, WI 53558 WILCKE TR, DAVID W & JULIE M GARNETT SATO LITTE BLUESTEM DR MCFARLAND, WI 53558 ROBERT W KENDALL LINDA M KENDALL S384 LITTLE BLUESTEM DR MCFARLAND, WI 53558 WILLESTEM DR MCFARLAND, WI 53558 CUITEN OWNER CUITEN OWNER CUITEN LOWESTEM DR MCFARLAND, WI 53558 CUITEN OWNER MCFARLAND, WI 53558 MCCHARLAND, WI 53558 MATTHEW R MARTINI CHRISTINA OWNERS OWNER MCFARLAND, WI 53558 TYLER J MAROTZ CURTIS CALININ REBECCA CALININ S357 HOLSCHER RD MCFARLAND, WI 53558 WILLIE L BENJAMIN CUITEN OWNER MCFARLAND, WI 53558 WILLIE L BENJAMIN CUITEN OWNER G080 E LINDEN PKWY MCFARLAND, WI 53558 WILLIE L BENJAMIN CUITEN OWNER G080 E LINDEN PKWY MCFARLAND, WI 53558 WILLIE L BENJAMIN CUITEN OWNER G080 E LINDEN PKWY MCFARLAND, WI 53558 WILLIE L BENJAMIN CUITEN OWNER G080 E LINDEN PKWY MCFARLAND, WI 53558 WILLIE L BENJAMIN CUITEN OWNER G080 E LINDEN PKWY MCFARLAND, WI 53558 WILLIE L BENJAMIN MCFARLAND, WI 53558 WILLIE L BENJAMIN MCFARLAND, WI 53558	SCOTT TAUFERNER	JAMIE L TAUFERNER	5333 N PENINSULA WAY	MCFARLAND, WI 53558
BRIAN J RAPP CHERYL L WEISS 5498 N PENINSULA WAY MCFARLAND, WI 53558 SCOTT T MUELLER GOBO E LINDEN PKWY MCFARLAND, WI 53558 MICKE TR, DAVID W & JULIE L GOBO E LINDEN PKWY MCFARLAND, WI 53558 NICK S YACKOVICH AMY B JAMESON YACKOVICH GOSÓ E LINDEN PKWY MCFARLAND, WI 53558 MICHELL D GARNETT ELLY M GARNETT S370 LITTLE BLUESTEM DR MCFARLAND, WI 53558 JOHN KRAMPER ALLSON KRAMPER GOBEL LINDEN PKWY MCFARLAND, WI 53558 MCFARLAND, WI 53558 MCFARLAND, WI 53558 ERIK ANDREW MASSEY KELLI MARIE MASSEY GOB LITTLE BLUESTEM DR MCFARLAND, WI 53558 CUTTEN Owner GO26 LITTLE BLUESTEM DR MCFARLAND, WI 53558 MICHAEL J EMRICK JULIE M EMRICK JULIE M EMRICK JULIE M EMRICK GO02 LITTLE BLUESTEM DR MCFARLAND, WI 53558 MICHAEL J EMRICK JULIE M EMRICK GO02 LITTLE BLUESTEM DR MCFARLAND, WI 53558 MICHAEL J EMRICK JULIE M EMRICK GO02 LITTLE BLUESTEM DR MCFARLAND, WI 53558 MEGAN N GROVER TAYLOR E GROVER TAYLOR E GROVER S403 HOLSCHER RD MCFARLAND, WI 53558 MEGAN N GROVER TAYLOR E GROVER S403 HOLSCHER RD MCFARLAND, WI 53558 MCCHARLAND, WI	Current Owner	Current Owner	5362 N PENINSULA WAY	MCFARLAND, WI 53558
SCOTT T MUELLER ELIZABETH A MUELLER 6080 E LINDEN PKWY MCFARLAND, WI 53558 WILCKE YR, DAVID W & JULIE L AMY B JAMESON YACKOVICH 6068 E LINDEN PKWY MCFARLAND, WI 53558 MITCHELL D GARNETT KELLY M GARNETT KELLY M GARNETT S370 LITTLE BLUESTEM DR MCFARLAND, WI 53558 MITCHELL D GARNETT KELLY M GARNETT S370 LITTLE BLUESTEM DR MCFARLAND, WI 53558 MICHAEL JEMBICK GOOS B LINDEN PKWY MCFARLAND, WI 53558 ERIK ANDREW MASSEY KELLI MARIE MASSEY KELLI MARI	AMANPRIT DHANOA	SATINDER DHANOA	5374 N PENINSULA WAY	MCFARLAND, WI 53558
WILCKETR, DAVID W & JULIE L 6068 E LINDEN PKWY	BRIAN J RAPP	CHERYL L WEISS	5498 N PENINSULA WAY	MCFARLAND, WI 53558
NICK S YACKOVICH AMY B JAMESON YACKOVICH 6056 E LINDEN PKWY MCFARLAND, WI 53558 MITCHELL D GARNETT KELLY M GARNETT KELLY M GARNETT S370 LITTLE BLUESTEM DR MCFARLAND, WI 53558 JOHN KRAMPER ALLISON KRAMPER ALLISON KRAMPER ALLISON KRAMPER FIRK ANDREW MASSEY KELLI MARIE MASSEY KELLI MARIE MASSEY G038 LITTLE BLUESTEM DR MCFARLAND, WI 53558 MCFARLAND, WI 53558 CUrrent Owner Current Owner Current owner G026 LITTLE BLUESTEM DR MCFARLAND, WI 53558 MICHAEL J EMRICK JULIE M EMRICK JULIE M EMRICK MICHAEL J EMRICK JULIE M EMRICK MCFARLAND, WI 53558 MATTHEW R MARTINI CHRISTINA M MARTINI CHRISTINA M MARTINI S459 HOLSCHER RD MCFARLAND, WI 53558 TYLER J MAROTZ CURTIS CALININ REBECCA CALININ S357 HOLSCHER RD MCFARLAND, WI 53558 WILLIE L BENJAMIN CURTIS CALININ REBECCA CALININ S329 HOLSCHER RD MCFARLAND, WI 53558 WILLIE L BENJAMIN CURTIS CALININ REBECCA CALININ S329 HOLSCHER RD MCFARLAND, WI 53558 WILLIE L BENJAMIN CURTIS CALININ REBECCA CALININ S329 HOLSCHER RD MCFARLAND, WI 53558 WILLIE L BENJAMIN CURTIS CALININ REBECCA CALININ S329 HOLSCHER RD MCFARLAND, WI 53558 WILLIE L BENJAMIN CURTIS CALININ REBECCA CALININ S329 HOLSCHER RD MCFARLAND, WI 53558 WILLIE L BENJAMIN CURTIS CALININ REBECCA CALININ S329 HOLSCHER RD MCFARLAND, WI 53558 WILLIE L BENJAMIN CURTIS CALININ REBECCA CALININ S329 HOLSCHER RD MCFARLAND, WI 53558 WILLIE L BENJAMIN CURTIS CALININ REBECCA CALININ S329 HOLSCHER RD MCFARLAND, WI 53558 WILLIE L BENJAMIN CURTIS CALININ REBECCA CALININ S329 HOLSCHER RD MCFARLAND, WI 53558 WILLIE L BENJAMIN CURTIS CALININ REBECCA CALININ S329 HOLSCHER RD MCFARLAND, WI 53558 WILLIE L BENJAMIN CURTIS CALININ REBECCA CALININ S329 HOLSCHER RD MCFARLAND, WI 53558 WILLIE L BENJAMIN CURTIS CALININ REBECCA CALININ S329 HOLSCHER RD MCFARLAND, WI 53558 WILLIE L BENJAMIN CURTIS CALININ REBECCA CALININ S329 HOLSCHER RD MCFARLAND, WI 53558 WILLIE L BENJAMIN CURTIS CALININ REBECCA CALININ S329 HOLSCHER RD MCFARLAND, WI 53558 WILLIE L BEN	SCOTT T MUELLER	ELIZABETH A MUELLER	6080 E LINDEN PKWY	MCFARLAND, WI 53558
MITCHELL D GARNETT KELLY M GARNETT S370 LITTLE BLUESTEM DR MCFARLAND, WI 53558 ROBERT W KENDALL LINDA M KENDALL LINDA M KENDALL LINDA M KENDALL S384 LITTLE BLUESTEM DR MCFARLAND, WI 53558 ERIK ANDREW MASSEY KELLI MARIE MASSEY G038 LITTLE BLUESTEM DR MCFARLAND, WI 53558 ERIK ANDREW MASSEY KELLI MARIE MASSEY G038 LITTLE BLUESTEM DR MCFARLAND, WI 53558 ERIK ANDREW MASSEY CUrrent Owner Current Owner G026 LITTLE BLUESTEM DR MCFARLAND, WI 53558 MICHAEL J EMRICK JULIE M EMRICK G002 LITTLE BLUESTEM DR MCFARLAND, WI 53558 MICHAEL J EMRICK JULIE M EMRICK G002 LITTLE BLUESTEM DR MCFARLAND, WI 53558 MICHAEL J EMRICK JULIE M EMRICK G002 LITTLE BLUESTEM DR MCFARLAND, WI 53558 MICHAEL J EMRICK JULIE M EMRICK G002 LITTLE BLUESTEM DR MCFARLAND, WI 53558 MICHAEL J EMRICK JULIE M EMRICK G002 LITTLE BLUESTEM DR MCFARLAND, WI 53558 MICHAEL J EMRICK JULIE M EMRICK G002 LITTLE BLUESTEM DR MCFARLAND, WI 53558 TYLER J MAROTZ JS371 HOLSCHER RD MCFARLAND, WI 53558 TYLER J MAROTZ JS371 HOLSCHER RD MCFARLAND, WI 53558 CURRENT OWNER CURRENT OWNER G069 E LINDEN PKWY MCFARLAND, WI 53558 CURRENT OWNER G069 E LINDEN PKWY MCFARLAND, WI 53558 DANIEL R SCHMIDT G074 PINE RIDGE WAY MCFARLAND, WI 53558 MCF	WILCKE TR, DAVID W & JULIE L		6068 E LINDEN PKWY	MCFARLAND, WI 53538
ROBERT W KENDALL LINDA M KENDALL S384 LITTLE BLUESTEM DR MCFARLAND, WI 53558 BEIK ANDREW MASSEY KELLI MARIE MASSEY KELLI MARIE MASSEY G038 LITTLE BLUESTEM DR MCFARLAND, WI 53558 CUITEN OWNER COULT LITTLE BLUESTEM DR MCFARLAND, WI 53558 MICHAEL J EMRICK JULIE M EMRICK JULIE M EMRICK G002 LITTLE BLUESTEM DR MCFARLAND, WI 53558 MICHAEL J EMRICK JULIE M EMRICK G002 LITTLE BLUESTEM DR MCFARLAND, WI 53558 MEGAN N GROVER TAYLOR E GROVER S371 HOLSCHER RD MCFARLAND, WI 53558 RACHEL DOMASK S371 HOLSCHER RD MCFARLAND, WI 53558 RACHEL DOMASK S373 HOLSCHER RD MCFARLAND, WI 53558 RACHEL DOMASK S374 HOLSCHER RD MCFARLAND, WI 53558 RACHEL DOMASK S375 HOLSCHER RD MCFARLAND, WI 53558 RACHEL DOMASK S374 HOLSCHER RD MCFARLAND, WI 53558 NICHOLAS A BROWN MEGAN SONNTAG BROWN MCFARLAND, WI 53558 NICHOLAS A BROWN MEGAN SONNTAG BROWN MEGAN SONNTAG BROWN MEGAN SONNTAG BROWN MEGAN SONNTAG BROWN MCFARLAND, WI 53558 MCFARLA	NICK S YACKOVICH	AMY B JAMESON YACKOVICH	6056 E LINDEN PKWY	MCFARLAND, WI 53558
ROBERT W KENDALL LINDA M KENDALL S384 LITTLE BLUESTEM DR MCFARLAND, WI 53558 JOHN KRAMPER ALLISON KRAMPER ALLISON KRAMPER ALLISON KRAMPER ALLISON KRAMPER S430 LITTLE BLUESTEM DR MCFARLAND, WI 53558 CUITEN OWNER CUITEN OWNER CUITEN OWNER G026 LITTLE BLUESTEM DR MCFARLAND, WI 53558 ELIZABETH R JANOWSKI G014 LITTLE BLUESTEM DR MCFARLAND, WI 53558 MICHAEL J EMRICK JULIE M EMRICK JULIE M EMRICK G002 LITTLE BLUESTEM DR MCFARLAND, WI 53558 MAITHEW R MARTINI CHRISTINA M MARTINI S459 HOLSCHER RD MCFARLAND, WI 53558 MEGAN N GROVER TAYLOR E GROVER TAYLOR E GROVER S403 HOLSCHER RD MCFARLAND, WI 53558 RACHEL DOMASK MILLIE BEBLIAMIN REBECCA CALNIN S357 HOLSCHER RD MCFARLAND, WI 53558 RACHEL DOMASK MILLIE BEBLIAMIN S3539 HOLSCHER RD MCFARLAND, WI 53558 RACHEL DOMASK MCFARLAND, WI 53558 NICHOLAS A BROWN MEGAN SONNTAG BROWN MEGARLAND, WI 53558 MCFARLAND, WI 53558 MCFARLAND, WI 53558 MCFARLAND, WI 53558 NICHOLAS A BROWN MEGAN SONNTAG BROWN MEGAN SO	MITCHELL D GARNETT	KELLY M GARNETT	5370 LITTLE BLUESTEM DR	MCFARLAND, WI 53558
JOHN KRAMPER ALLISON KRAMPER 5430 LITTLE BLUESTEM DR MCFARLAND, WI 53558 ERIK ANDREW MASSEY KELLI MARIE MASSEY 6038 LITTLE BLUESTEM DR MCFARLAND, WI 53558 CUrrent Owner 6026 LITTLE BLUESTEM DR MCFARLAND, WI 53558 MICHAEL J EMRICK JULIE M EMRICK 6002 LITTLE BLUESTEM DR MCFARLAND, WI 53558 MICHAEL J EMRICK JULIE M EMRICK 6002 LITTLE BLUESTEM DR MCFARLAND, WI 53558 MICHAEL J EMRICK JULIE M EMRICK 6002 LITTLE BLUESTEM DR MCFARLAND, WI 53558 MICHAEL J EMRICK JULIE M EMRICK 6002 LITTLE BLUESTEM DR MCFARLAND, WI 53558 MATTHEW R MARTINI CHRISTINA M MARTINI 5459 HOLSCHER RD MCFARLAND, WI 53558 MCFARLAND, WI 53558 MCFARLAND, WI 53558 MCFARLAND, WI 53558 TYLER J MAROTZ 5371 HOLSCHER RD MCFARLAND, WI 53558 TYLER J MAROTZ 5371 HOLSCHER RD MCFARLAND, WI 53558 TYLER J MAROTZ 5371 HOLSCHER RD MCFARLAND, WI 53558 MCLER L BENJAMIN REBECCA CALNIN 5357 HOLSCHER RD MCFARLAND, WI 53558 MCLER L BENJAMIN 5329 HOLSCHER RD MCFARLAND, WI 53558 CUITENT Owner CUITTEN Owner 6069 E LINDEN PKWY MCFARLAND, WI 53558 MICHOLAS A BROWN MEGAN SONNTAG BROWN MCFARLAND, WI 53558 BOJAN DABETIC KATHRYN J DABETIC 5385 LITTLE BLUESTEM DR MCFARLAND, WI 53558 MCFARLAND, WI	ROBERT W KENDALL	LINDA M KENDALL	5384 LITTLE BLUESTEM DR	,
ERIK ANDREW MASSEY CUrrent Owner C	JOHN KRAMPER	ALLISON KRAMPER	5430 LITTLE BLUESTEM DR	, ,
CUrrent Owner Current Owner 6026 LITTLE BLUESTEM DR MCFARLAND, WI 53558 ELIZABETH R JANOWSKI 6014 LITTLE BLUESTEM DR MCFARLAND, WI 53558 MICHAEL J EMRICK JULIE M EMRICK 6002 LITTLE BLUESTEM DR MCFARLAND, WI 53558 MICHAEL J EMRICK JULIE M EMRICK 6002 LITTLE BLUESTEM DR MCFARLAND, WI 53558 MATTHEW R MARTINI CHRISTINA M MARTINI 5459 HOLSCHER RD MCFARLAND, WI 53558 MEGAN N GROVER TAYLOR E GROVER 5403 HOLSCHER RD MCFARLAND, WI 53558 MEGAN N GROVER TAYLOR E GROVER 5403 HOLSCHER RD MCFARLAND, WI 53558 MCFARLAND, WI 53558 MCFARLAND, WI 53558 MCFARLAND, WI 53558 MCHALD DOMASK 5371 HOLSCHER RD MCFARLAND, WI 53558 MCHALD DOMASK 5343 HOLSCHER RD MCFARLAND, WI 53558 MCHALD DOMASK 5343 HOLSCHER RD MCFARLAND, WI 53558 MCHILLE L BENJAMIN 5329 HOLSCHER RD MCFARLAND, WI 53558 MCHALD AND MCFARLAND, WI 53558 MCFARLAND, WI 53558 MCHOLAS A BROWN MEGAN SONNTAG BROWN 6069 E LINDEN PKWY MCFARLAND, WI 53558 MCHOLAS A BROWN MEGAN SONNTAG BROWN 6098 PINE RIDGE WAY MCFARLAND, WI 53558 MARR R GILLETTE NICOLE L MOSCINSKI 5315 LITTLE BLUESTEM DR MCFARLAND, WI 53558 MARR R GILLETTE NICOLE L MOSCINSKI 5315 LITTLE BLUESTEM DR MCFARLAND, WI 53558 JOSEPH W MCFARLAND MCFARLAND MCFARLAND WI 53558 JOSEPH W MCFARLAND MCFARLAND WI 53558 JOSEPH W MCFARLAND MCFARLAND WI 53558 JOSEPH W MCFARLAND MCFARLAND WI 5	ERIK ANDREW MASSEY	KELLI MARIE MASSEY	6038 LITTLE BLUESTEM DR	·
ELIZABETH R JANOWSKI 6014 LITTLE BLUESTEM DR MCFARLAND, WI 53558 MICHAEL J EMRICK JULIE M EMRICK 6002 LITTLE BLUESTEM DR MCFARLAND, WI 53558 MICHAEL J EMRICK JULIE M EMRICK 6002 LITTLE BLUESTEM DR MCFARLAND, WI 53558 MATTHEW R MARTINI CHRISTINA M MARTINI 5459 HOLSCHER RD MCFARLAND, WI 53558 MATTHEW R MARTINI CHRISTINA M MARTINI 5459 HOLSCHER RD MCFARLAND, WI 53558 MEGAN N GROVER TAYLOR E GROVER 5403 HOLSCHER RD MCFARLAND, WI 53558 TYLER J MAROTZ 5371 HOLSCHER RD MCFARLAND, WI 53558 TYLER J MAROTZ 5371 HOLSCHER RD MCFARLAND, WI 53558 MCHARLAND MCFARLAND, WI 53558 MCHARLAND MCFARLAND, WI 53558 MCHARLAND MCFARLAND, WI 53558 MULLIE L BENJAMIN 5329 HOLSCHER RD MCFARLAND, WI 53558 WILLIE L BENJAMIN MCFARLAND MCFARLAND, WI 53558 Current Owner G069 E LINDEN PKWY MCFARLAND, WI 53558 MCHARLAND MCFARLAND MCFARLAND, WI 53558 MICHOLAS A BROWN MEGAN SONNTAG BROWN 6098 PINE RIDGE WAY MCFARLAND, WI 53558 MOJAN DABETIC KATHRYN J DABETIC S385 LITTLE BLUESTEM DR MCFARLAND, WI 53558 BOJAN DABETIC KATHRYN J DABETIC S385 LITTLE BLUESTEM DR MCFARLAND, WI 53558 MCFARLAND, VILLAGE OF PO BOX 110 MCFARLAND, WI 53558 MCFARLAND MCFARLAND TR S1789 LARK RD MCFARLAND, WI 53558 KENNETH M BOYD RENEE L BOYD 3457 SIGGELKOW RD MCFARLAND, WI 53558 KENNETH M BOYD RENEE L BOYD 3457 SIGGELKOW RD MCFARLAND, WI 53558 SKAAR SCATTERED ACRES INC 2453 W STAR RD COTTAGE GROVE, WI 53527 CLAIR UTTER JACQUELINE UTTER 3495 COUNTY HIGHWAY MN MCFARLAND, WI 53558 SKAAR SCATTERED ACRES INC 2453 W STAR RD COTTAGE GROVE, WI 53527 CLAIR UTTER JACQUELINE UTTER 3495 COUNTY HIGHWAY MN MCFARLAND, WI 53558 SKAAR SCATTERED ACRES INC 2453 W STAR RD COTTAGE GROVE, WI 53527 CLAIR UTTER JACQUELINE UTTER 3495 COUNTY HIGHWAY MN MCFARLAND, WI 53558 SKAAR SCATTERED ACRES INC SANON MORRISON SHANNON MORRISON UNIT #302 4606 SIGGELKOW RD				·
MICHAEL J EMRICK MICHAEL J EM				·
MICHAEL J EMRICK MATTHEW R MARTINI CHRISTINA M MARTINI CHRISTINA M MARTINI S459 HOLSCHER RD MCFARLAND, WI 53558 MEGAN N GROVER TAYLOR E GROVER TAYLOR E GROVER S403 HOLSCHER RD MCFARLAND, WI 53558 MEGAN N GROVER TAYLOR E GROVER S403 HOLSCHER RD MCFARLAND, WI 53558 TYLER J MAROTZ CURTIS CALNIN REBECCA CALNIN S357 HOLSCHER RD MCFARLAND, WI 53558 RACHEL DOMASK S343 HOLSCHER RD MCFARLAND, WI 53558 WILLIE L BENJAMIN CURTENT OWNER CURTENT OWNER CURTENT OWNER G069 E LINDEN PKWY MCFARLAND, WI 53558 WILLIE L BENJAMIN MEGAN SONNTAG BROWN MCFARLAND, WI 53558 MOLICHOLAS A BROWN MCFARLAND, WI 53558 BOJAN DABETIC KATHRYN J DABETIC KATHRYN J DABETIC S385 LITTLE BLUESTEM DR MCFARLAND, WI 53558 MCFARLAND MCFARLAND MCFARLAND TR S1789 LARK RD WISCONSIN DELLS, WI 533558 SKAAR SCATTERED ACRES INC 400 N MORRIS ST STOUGHTON, WI 53558 SKAAR SCATTERED ACRES INC 4400 N MORRIS ST STOUGHTON, WI 53558 SKAAR SCATTERED ACRES INC 2453 W STAR RD COTTAGE GROVE, WI 53527 SKAALEN RETIREMENT SERVICES INC 4400 N MORRIS ST STOUGHTON, WI 53558 SKAAR SCATTERED ACRES INC 2453 W STAR RD COTTAGE GROVE, WI 53527 CLAIR UTTER JACQUELINE UTTER 3495 COUNTY HIGHWAY MN MCFARLAND, WI 53558 SKAAR SCATTERED ACRES INC COTTAGE GROVE, WI 53527 CLAIR UTTER JACQUELINE UTTER 3495 COUNTY HIGHWAY MN MCFARLAND, WI 53558 DATRICK MORRISON SHANNON MORRISON UNIT #302 4606 SIGGELKOW RD MCFARLAND, WI 53558 EDWARD JR WREH KYANNA KILEY		ILILIE M EMRICK		·
MATTHEW R MARTINI CHRISTINA M MARTINI S459 HOLSCHER RD MCFARLAND, WI 53558 MEGAN N GROVER TAYLOR E GROVER 5403 HOLSCHER RD MCFARLAND, WI 53558 MCFARLAND, WI 53558 TYLER J MAROTZ S371 HOLSCHER RD MCFARLAND, WI 53558 CURTIS CALNIN REBECCA CALNIN S357 HOLSCHER RD MCFARLAND, WI 53558 MCFARLAND, WI 53558 WILLIE L BENJAMIN S329 HOLSCHER RD MCFARLAND, WI 53558 WILLIE L BENJAMIN S329 HOLSCHER RD MCFARLAND, WI 53558 CUrrent Owner Current Owner G069 E LINDEN PKWY MCFARLAND, WI 53558 NICHOLAS A BROWN MEGAN SONNTAG BROWN MEGAN SONNTAG BROWN MEGAN SONNTAG BROWN MOFARLAND, WI 53558 MARK R GILLETTE NICOLE L MOSCINSKI MCFARLAND, VILLAGE OF PO BOX 110 MCFARLAND, WI 53558 MCFARLAND, WI 53558 MCFARLAND, VILLAGE OF PO BOX 110 MCFARLAND, WI 53558 MCFARLAND, WI 53558 MCFARLAND MCFARLAND TR S1789 LARK RD MCFARLAND, WI 53558 SKAAR SCATTERED ACRES INC LASS WISCANSINC LASS WI STAR RD COTTAGE GROVE, WI 53527 CLAIR UTTER JACQUELINE UTTER JACQUELIN				,
MEGAN N GROVER TAYLOR E GROVER 5403 HOLSCHER RD MCFARLAND, WI 53558 TYLER J MAROTZ S371 HOLSCHER RD MCFARLAND, WI 53558 CURTIS CALNIN REBECCA CALNIN S357 HOLSCHER RD MCFARLAND, WI 53558 RACHEL DOMASK S334 HOLSCHER RD MCFARLAND, WI 53558 MCHARLAND, WI 53558 WILLIE L BENJAMIN S329 HOLSCHER RD MCFARLAND, WI 53558 WILLIE L BENJAMIN MCFARLAND, WI 53558 WILLIE L BENJAMIN MCFARLAND, WI 53558 WILLIE L BENJAMIN MCFARLAND, WI 53558 WICHOLAS A BROWN MCFARLAND, WI 53558 NICHOLAS A BROWN MEGAN SONNTAG BROWN MCGARLAND, WI 53558 NICHOLAS A BROWN MCFARLAND, WI 53558 NICHOLAS A BROWN MCFARLAND, WI 53558 MARK R GILLETTE NICOLE L MOSCINSKI MCFARLAND, WI 53558 MARK R GILLETTE NICOLE L MOSCINSKI MCFARLAND, VILLAGE OF PO BOX 110 MCFARLAND, WI 53558 MCFARLAND, WI 53558 JOSEPH W MCFARLAND				, ,
TYLER J MAROTZ S371 HOLSCHER RD MCFARLAND, WI 53558 CURTIS CALNIN REBECCA CALNIN S357 HOLSCHER RD MCFARLAND, WI 53558 RACHEL DOMASK S343 HOLSCHER RD MCFARLAND, WI 53558 WILLIE L BENJAMIN S329 HOLSCHER RD MCFARLAND, WI 53558 CUrrent Owner Current Owner Current Owner MCFARLAND, WI 53558 CURTIS CALNIN MCFARLAND, WI 53558 MCFARLAND, WI 53558 MCFARLAND, WI 53558 MCFARLAND, VILLAGE OF PO BOX 110 MCFARLAND, WI 53558 MCFARLAND, WI 53558 MCFARLAND, VILLAGE OF PO BOX 110 MCFARLAND, WI 53558 MCFARLAND, WI 53558 MCFARLAND MCFARLAND MCFARLAND MCFARLAND, WI 53558 MCFARLAND MCFARLAND MCFARLAND MCFARLAND, WI 53558 MCFARLAND				·
CURTIS CALNIIN REBECCA CALNIIN S357 HOLSCHER RD MCFARLAND, WI 53558 RACHEL DOMASK WILLIE L BENJAMIN S329 HOLSCHER RD MCFARLAND, WI 53558 WILLIE L BENJAMIN CUrrent Owner Current Owner Current Owner G069 £ LINDEN PKWY MCFARLAND, WI 53558 CURRENT MCFARLAND, WI 53558 MCFARLAND, WI 53558 NICHOLAS A BROWN MEGAN SONNTAG BROWN MEGAN SONNTAG BROWN MCFARLAND, WI 53558 MCFARLAND, WI 53558 MCFARLAND, WI 53558 MCFARLAND, VILLAGE OF MCFARLAND, WI 53558 MCFARLAND, WI 53558 MCFARLAND MCFARLAND MCFARLAND MCFARLAND MCFARLAND, WI 53558 MCFARLAND MCFARLAND MCFARLAND MCFARLAND, WI 53558 MCFARLAND		TATEOR E GROVER		
RACHEL DOMASK 5343 HOLSCHER RD MCFARLAND, WI 53558		DEDECCA CALNINI		,
WILLIE L BENJAMIN 5329 HOLSCHER RD MCFARLAND, WI 53558		REBECCA CALIVIIV		
Current Owner Current Owner 6069 E LINDEN PKWY MCFARLAND, WI 53558 Current Owner 6081 E LINDEN PKWY MCFARLAND, WI 53558 NICHOLAS A BROWN MEGAN SONNTAG BROWN 6098 PINE RIDGE WAY MCFARLAND, WI 53558 DANIEL R SCHMIDT 6074 PINE RIDGE WAY MCFARLAND, WI 53558 BOJAN DABETIC KATHRYN J DABETIC 5385 LITTLE BLUESTEM DR MCFARLAND, WI 53558 MARK R GILLETTE NICOLE L MOSCINSKI 5315 LITTLE BLUESTEM DR MCFARLAND, WI 53538 MCFARLAND, VILLAGE OF PO BOX 110 MCFARLAND, WI 53558 KENNETH M BOYD RENEE L BOYD 3457 SIGGELKOW RD MCFARLAND, WI 53558 JOSEPH W MCFARLAND MCFARLAND TR S1789 LARK RD WISCONSIN DELLS, WI 53965 SKAAR SCATTERED ACRES INC 2453 W STAR RD COTTAGE GROVE, WI 53527 SKAALEN RETIREMENT SERVICES INC 400 N MORRIS ST STOUGHTON, WI 53558 SKAAR SCATTERED ACRES INC 2453 W STAR RD COTTAGE GROVE, WI 53527 CLAIR UTTER JACQUELINE UTTER 3495 COUNTY HIGHWAY MN MCFARLAND, WI 53558 ERIC G MCMILLAN DAWNA L MCMILLAN 6119 MEADOWSWEET TRL MCFARLAND, WI 53558 ERIC G MCMILLAN DAWNA L MCMILLAN 6119 MEADOWSWEET TRL MCFARLAND, WI 53558 EDWARD JR WREH KYANNA KILEY 5653 MERINO CT FITCHBURG, WI 53711		 		
CUITENT OWNER G081 E LINDEN PKWY MCFARLAND, WI 53558		Current Ourses		
NICHOLAS A BROWN MEGAN SONNTAG BROWN 6098 PINE RIDGE WAY MCFARLAND, WI 53558 DANIEL R SCHMIDT 6074 PINE RIDGE WAY MCFARLAND, WI 53558 BOJAN DABETIC KATHRYN J DABETIC 5385 LITTLE BLUESTEM DR MCFARLAND, WI 53558 MARK R GILLETTE NICOLE L MOSCINSKI 5315 LITTLE BLUESTEM DR MCFARLAND, WI 53558 MCFARLAND, VILLAGE OF PO BOX 110 MCFARLAND, WI 53558 KENNETH M BOYD RENEE L BOYD 3457 SIGGELKOW RD MCFARLAND, WI 53558 JOSEPH W MCFARLAND MCFARLAND TR S1789 LARK RD WISCONSIN DELLS, WI 53965 SKAAR SCATTERED ACRES INC 2453 W STAR RD COTTAGE GROVE, WI 53527 SKAALEN RETIREMENT SERVICES INC 400 N MORRIS ST STOUGHTON, WI 53589 SKAAR SCATTERED ACRES INC 2453 W STAR RD COTTAGE GROVE, WI 53527 CLAIR UTTER JACQUELINE UTTER 3495 COUNTY HIGHWAY MN MCFARLAND, WI 53558 EKAAR SCATTERED ACRES INC 2453 W STAR RD COTTAGE GROVE, WI 53527 CLAIR UTTER JACQUELINE UTTER 3495 COUNTY HIGHWAY MN MCFARLAND, WI 53558 ERIC G MCMILLAN DAWNA L MCMILLAN 6119 MEADOWSWEET TRL MCFARLAND, WI 53558 ERIC G MCMILLAN DAWNA L MCMILLAN 6119 MEADOWSWEET TRL MCFARLAND, WI 53558 EDWARD JR WREH KYANNA KILEY 5653 MERINO CT FITCHBURG, WI 53711		Current Owner		·
DANIEL R SCHMIDT 6074 PINE RIDGE WAY MCFARLAND, WI 53558 BOJAN DABETIC KATHRYN J DABETIC 5385 LITTLE BLUESTEM DR MCFARLAND, WI 53558 MARK R GILLETTE NICOLE L MOSCINSKI 5315 LITTLE BLUESTEM DR MCFARLAND, WI 53538 MCFARLAND, VILLAGE OF PO BOX 110 MCFARLAND, WI 53558 KENNETH M BOYD RENEE L BOYD 3457 SIGGELKOW RD MCFARLAND, WI 53558 JOSEPH W MCFARLAND MCFARLAND TR S1789 LARK RD WISCONSIN DELLS, WI 53965 SKAAR SCATTERED ACRES INC 2453 W STAR RD COTTAGE GROVE, WI 53527 SKAALEN RETIREMENT SERVICES INC 400 N MORRIS ST STOUGHTON, WI 53558 SKAAR SCATTERED ACRES INC 2453 W STAR RD COTTAGE GROVE, WI 53527 CLAIR UTTER JACQUELINE UTTER 3495 COUNTY HIGHWAY MN MCFARLAND, WI 53558 SKAAR SCATTERED ACRES INC 2453 W STAR RD COTTAGE GROVE, WI 53527 CLAIR UTTER JACQUELINE UTTER 3495 COUNTY HIGHWAY MN MCFARLAND, WI 53558 ERIC G MCMILLAN DAWNA L MCMILLAN 6119 MEADOWSWEET TRL MCFARLAND, WI 53558 ERIC G MCMILLAN SHANNON MORRISON UNIT #302 4606 SIGGELKOW RD MCFARLAND, WI 53558 EDWARD JR WREH KYANNA KILEY 5653 MERINO CT FITCHBURG, WI 53711		MATCAN CONNITA C DROVA(A)		
BOJAN DABETIC KATHRYN J DABETIC 5385 LITTLE BLUESTEM DR MCFARLAND, WI 53558 MARK R GILLETTE NICOLE L MOSCINSKI 5315 LITTLE BLUESTEM DR MCFARLAND, WI 53538 MCFARLAND, VILLAGE OF PO BOX 110 MCFARLAND, WI 53558 KENNETH M BOYD RENEE L BOYD 3457 SIGGELKOW RD MCFARLAND, WI 53558 JOSEPH W MCFARLAND MCFARLAND TR S1789 LARK RD WISCONSIN DELLS, WI 53965 SKAAR SCATTERED ACRES INC 2453 W STAR RD COTTAGE GROVE, WI 53527 SKAALEN RETIREMENT SERVICES INC 400 N MORRIS ST STOUGHTON, WI 53589 SKAAR SCATTERED ACRES INC 2453 W STAR RD COTTAGE GROVE, WI 53527 CLAIR UTTER JACQUELINE UTTER 3495 COUNTY HIGHWAY MN MCFARLAND, WI 53558 SKAAR SCATTERED ACRES INC 2453 W STAR RD COTTAGE GROVE, WI 53527 CLAIR UTTER JACQUELINE UTTER 3495 COUNTY HIGHWAY MN MCFARLAND, WI 53558 SKAAR SCATTERED ACRES INC DAWNA L MCMILLAN 6119 MEADOWSWEET TRL MCFARLAND, WI 53558 EDWARD JR WREH KYANNA KILEY 5653 MERINO CT FITCHBURG, WI 53711		MEGAN SONNTAG BROWN		,
MARK R GILLETTE NICOLE L MOSCINSKI 5315 LITTLE BLUESTEM DR MCFARLAND, WI 53538 MCFARLAND, VILLAGE OF PO BOX 110 MCFARLAND, WI 53558 KENNETH M BOYD RENEE L BOYD 3457 SIGGELKOW RD MCFARLAND, WI 53558 JOSEPH W MCFARLAND MCFARLAND TR S1789 LARK RD WISCONSIN DELLS, WI 53965 SKAAR SCATTERED ACRES INC 2453 W STAR RD COTTAGE GROVE, WI 53527 SKAALEN RETIREMENT SERVICES INC 400 N MORRIS ST STOUGHTON, WI 53589 SKAAR SCATTERED ACRES INC 2453 W STAR RD COTTAGE GROVE, WI 53527 CLAIR UTTER JACQUELINE UTTER 3495 COUNTY HIGHWAY MN MCFARLAND, WI 53558 SKAAR SCATTERED ACRES INC 2453 W STAR RD COTTAGE GROVE, WI 53527 CLAIR UTTER JACQUELINE UTTER 3495 COUNTY HIGHWAY MN MCFARLAND, WI 53558 SKAAR SCATTERED ACRES INC 2453 W STAR RD COTTAGE GROVE, WI 53527 CLAIR UTTER JACQUELINE UTTER 3495 COUNTY HIGHWAY MN MCFARLAND, WI 53558 ERIC G MCMILLAN DAWNA L MCMILLAN 6119 MEADOWSWEET TRL MCFARLAND, WI 53558 ERIC G MCMILLAN SHANNON MORRISON UNIT #302 4606 SIGGELKOW RD MCFARLAND, WI 53558 EDWARD JR WREH KYANNA KILEY 5653 MERINO CT FITCHBURG, WI 53711		VATURAL DARFTIS		, and the second
MCFARLAND, VILLAGE OF RENEE L BOYD 3457 SIGGELKOW RD MCFARLAND, WI 53558 KENNETH M BOYD RENEE L BOYD 3457 SIGGELKOW RD MCFARLAND, WI 53558 JOSEPH W MCFARLAND MCFARLAND TR S1789 LARK RD WISCONSIN DELLS, WI 53965 SKAAR SCATTERED ACRES INC 2453 W STAR RD COTTAGE GROVE, WI 53527 SKAALEN RETIREMENT SERVICES INC 400 N MORRIS ST STOUGHTON, WI 53589 SKAAR SCATTERED ACRES INC 2453 W STAR RD COTTAGE GROVE, WI 53527 CLAIR UTTER JACQUELINE UTTER 3495 COUNTY HIGHWAY MN MCFARLAND, WI 53558 SKAAR SCATTERED ACRES INC 2453 W STAR RD COTTAGE GROVE, WI 53527 CLAIR UTTER JACQUELINE UTTER 3495 COUNTY HIGHWAY MN MCFARLAND, WI 53558 ERIC G MCMILLAN DAWNA L MCMILLAN 6119 MEADOWSWEET TRL MCFARLAND, WI 53558 ERIC G MCMILLAN SHANNON MORRISON UNIT #302 4606 SIGGELKOW RD MCFARLAND, WI 53558 EDWARD JR WREH KYANNA KILEY 5653 MERINO CT FITCHBURG, WI 53711				,
KENNETH M BOYD RENEE L BOYD 3457 SIGGELKOW RD MCFARLAND, WI 53558 JOSEPH W MCFARLAND MCFARLAND TR S1789 LARK RD WISCONSIN DELLS, WI 53965 SKAAR SCATTERED ACRES INC 2453 W STAR RD COTTAGE GROVE, WI 53527 SKAALEN RETIREMENT SERVICES INC 400 N MORRIS ST STOUGHTON, WI 53589 SKAAR SCATTERED ACRES INC 2453 W STAR RD COTTAGE GROVE, WI 53527 CLAIR UTTER JACQUELINE UTTER 3495 COUNTY HIGHWAY MN MCFARLAND, WI 53558 SKAAR SCATTERED ACRES INC 2453 W STAR RD COTTAGE GROVE, WI 53527 CLAIR UTTER JACQUELINE UTTER 3495 COUNTY HIGHWAY MN MCFARLAND, WI 53558 ERIC G MCMILLAN DAWNA L MCMILLAN 6119 MEADOWSWEET TRL MCFARLAND, WI 53558 EDWARD JR WREH KYANNA KILEY 5653 MERINO CT FITCHBURG, WI 53711		NICOLE L MOSCINSKI		,
JOSEPH W MCFARLAND MCFARLAND TR S1789 LARK RD WISCONSIN DELLS, WI 53965 SKAAR SCATTERED ACRES INC 2453 W STAR RD COTTAGE GROVE, WI 53527 SKAALEN RETIREMENT SERVICES INC 400 N MORRIS ST STOUGHTON, WI 53589 SKAAR SCATTERED ACRES INC 2453 W STAR RD COTTAGE GROVE, WI 53527 CLAIR UTTER JACQUELINE UTTER 3495 COUNTY HIGHWAY MN MCFARLAND, WI 53558 SKAAR SCATTERED ACRES INC 2453 W STAR RD COTTAGE GROVE, WI 53527 CLAIR UTTER JACQUELINE UTTER 3495 COUNTY HIGHWAY MN MCFARLAND, WI 53558 ERIC G MCMILLAN DAWNA L MCMILLAN 6119 MEADOWSWEET TRL MCFARLAND, WI 53558 PATRICK MORRISON SHANNON MORRISON UNIT #302 4606 SIGGELKOW RD MCFARLAND, WI 53558 EDWARD JR WREH KYANNA KILEY 5653 MERINO CT FITCHBURG, WI 53711	· ,			, , , , , , , , , , , , , , , , , , ,
SKAAR SCATTERED ACRES INC SKAALEN RETIREMENT SERVICES INC SKAAR SCATTERED ACRES INC SKAAR SCATTERED ACRES INC SKAAR SCATTERED ACRES INC SKAAR SCATTERED ACRES INC CLAIR UTTER JACQUELINE	KENNETH M BOYD	RENEE L BOYD		, and the second
SKAALEN RETIREMENT SERVICES INC 400 N MORRIS ST STOUGHTON, WI 53589 SKAAR SCATTERED ACRES INC CLAIR UTTER JACQUELINE UTTER 3495 COUNTY HIGHWAY MN MCFARLAND, WI 53558 SKAAR SCATTERED ACRES INC CLAIR UTTER JACQUELINE UTTER 3495 COUNTY HIGHWAY MN MCFARLAND, WI 53527 CLAIR UTTER JACQUELINE UTTER 3495 COUNTY HIGHWAY MN MCFARLAND, WI 53558 ERIC G MCMILLAN DAWNA L MCMILLAN 6119 MEADOWSWEET TRL MCFARLAND, WI 53558 EDWARD JR WREH KYANNA KILEY 5653 MERINO CT FITCHBURG, WI 53711	JOSEPH W MCFARLAND	MCFARLAND TR		,
SKAAR SCATTERED ACRES INC CLAIR UTTER JACQUELINE UTTER 3495 COUNTY HIGHWAY MN MCFARLAND, WI 53558 SKAAR SCATTERED ACRES INC CLAIR UTTER JACQUELINE UTTER JACQUELINE UTTER JACQUELINE UTTER 3495 COUNTY HIGHWAY MN MCFARLAND, WI 53527 CLAIR UTTER JACQUELINE UTTER 3495 COUNTY HIGHWAY MN MCFARLAND, WI 53558 ERIC G MCMILLAN DAWNA L MCMILLAN 6119 MEADOWSWEET TRL MCFARLAND, WI 53558 PATRICK MORRISON SHANNON MORRISON UNIT #302 4606 SIGGELKOW RD MCFARLAND, WI 53558 EDWARD JR WREH KYANNA KILEY 5653 MERINO CT FITCHBURG, WI 53711			2453 W STAR RD	COTTAGE GROVE, WI 53527
CLAIR UTTER JACQUELINE UTTER 3495 COUNTY HIGHWAY MN MCFARLAND, WI 53558 SKAAR SCATTERED ACRES INC 2453 W STAR RD COTTAGE GROVE, WI 53527 CLAIR UTTER JACQUELINE UTTER 3495 COUNTY HIGHWAY MN MCFARLAND, WI 53558 ERIC G MCMILLAN DAWNA L MCMILLAN 6119 MEADOWSWEET TRL MCFARLAND, WI 53558 PATRICK MORRISON SHANNON MORRISON UNIT #302 4606 SIGGELKOW RD MCFARLAND, WI 53558 EDWARD JR WREH KYANNA KILEY 5653 MERINO CT FITCHBURG, WI 53711	SKAALEN RETIREMENT SERVICES I	NC		·
SKAAR SCATTERED ACRES INC CLAIR UTTER JACQUELINE UTTER JACQUELINE UTTER 3495 COUNTY HIGHWAY MN MCFARLAND, WI 53558 ERIC G MCMILLAN DAWNA L MCMILLAN 6119 MEADOWSWEET TRL MCFARLAND, WI 53558 PATRICK MORRISON SHANNON MORRISON UNIT #302 4606 SIGGELKOW RD MCFARLAND, WI 53558 EDWARD JR WREH KYANNA KILEY 5653 MERINO CT FITCHBURG, WI 53711			2453 W STAR RD	COTTAGE GROVE, WI 53527
CLAIR UTTER JACQUELINE UTTER 3495 COUNTY HIGHWAY MN MCFARLAND, WI 53558 ERIC G MCMILLAN DAWNA L MCMILLAN 6119 MEADOWSWEET TRL MCFARLAND, WI 53558 PATRICK MORRISON SHANNON MORRISON UNIT #302 4606 SIGGELKOW RD MCFARLAND, WI 53558 EDWARD JR WREH KYANNA KILEY 5653 MERINO CT FITCHBURG, WI 53711	CLAIR UTTER	JACQUELINE UTTER	3495 COUNTY HIGHWAY MN	MCFARLAND, WI 53558
ERIC G MCMILLAN DAWNA L MCMILLAN 6119 MEADOWSWEET TRL MCFARLAND, WI 53558 PATRICK MORRISON SHANNON MORRISON UNIT #302 4606 SIGGELKOW RD MCFARLAND, WI 53558 EDWARD JR WREH KYANNA KILEY 5653 MERINO CT FITCHBURG, WI 53711	SKAAR SCATTERED ACRES INC		2453 W STAR RD	COTTAGE GROVE, WI 53527
PATRICK MORRISON SHANNON MORRISON UNIT #302 4606 SIGGELKOW RD MCFARLAND, WI 53558 EDWARD JR WREH KYANNA KILEY 5653 MERINO CT FITCHBURG, WI 53711	CLAIR UTTER	JACQUELINE UTTER	3495 COUNTY HIGHWAY MN	MCFARLAND, WI 53558
EDWARD JR WREH KYANNA KILEY 5653 MERINO CT FITCHBURG, WI 53711	ERIC G MCMILLAN	DAWNA L MCMILLAN	6119 MEADOWSWEET TRL	MCFARLAND, WI 53558
	PATRICK MORRISON	SHANNON MORRISON	UNIT #302 4606 SIGGELKOW RD	MCFARLAND, WI 53558
ALAN LNORTHOLISE HALLEY A NORTHOLISE 6105 WHITE DAISY CT MCCEAD AND WESSES	EDWARD JR WREH	KYANNA KILEY	5653 MERINO CT	FITCHBURG, WI 53711
TUTTO A MONTHOUSE INTERPRETATION OF THE PROPERTY OF THE PROPER	ALAN J NORTHOUSE	HAILEY A NORTHOUSE	6105 WHITE DAISY CT	MCFARLAND, WI 53558

CLARK BRETTHAUER		6124 WHITE DAISY CT	MCFARLAND, WI 53558
JEFFERY R KRAMER	AMY KRAMER	6114 WHITE DAISY CT	MCFARLAND, WI 53558
NICHOLAS MICHAEL MOON	ERIN NICOLE MOON	5625 N PENINSULA WAY	MCFARLAND, WI 53558
			,
Current Owner	Current Owner	5615 N PENINSULA WAY	MCFARLAND, WI 53558
ZACHARY WILLIAM KOCH	KALLIE JO KOCH	6101 SHOOTING STAR TRL	MCFARLAND, WI 53558
JACOB NOYES	ALISON NOYES	6111 SHOOTING STAR TRL	MCFARLAND, WI 53558
Current Owner	Current Owner	6121 SHOOTING STAR TRL	MCFARLAND, WI 53558
ANDREW FELT	NICOLE BICE	6131 SHOOTING STAR TRL	MCFARLAND, WI 53558
BRADLEY P ROSE	JILL M ROSE	6141 SHOOTING STAR TRL	MCFARLAND, WI 53558
NATHAN MARTIN DANIELSON	CAMILLE G DANIELSON	6140 SHOOTING STAR CT	MCFARLAND, WI 53558
MICHAEL L SHUMWAY	CASSONDRA A SHUMWAY	6090 SHOOTING STAR CT	MCFARLAND, WI 53558
STEEL REV LIVING TR, BRADY J &		6060 SHOOTING STAR CT	MCFARLAND, WI 53558
TRENT O MEICHER	KATHRYN L MEICHER	6050 SHOOTING STAR CT	MCFARLAND, WI 53558
ERIK KNOWLES	LINDSAY KNOWLES	6040 SHOOTING STAR CT	MCFARLAND, WI 53558
BRIAN L HALE	DARLA M HALE	6030 SHOOTING STAR CT	MCFARLAND, WI 53558
TRENT J HOPPMAN	ALEXYS HOPPMAN	6020 SHOOTING STAR CT	MCFARLAND, WI 53558
MICHAEL DOMBROWSKI	EMILY DOMBROWSKI	4545 CATALINA PKWY	MCFARLAND, WI 53558
Current Owner	Current Owner	6061 SHOOTING STAR CT	MCFARLAND, WI 53558
ZACHARY J BARTON	ALLISON A BARTON	6071 SHOOTING STAR CT	MCFARLAND, WI 53558
Current Owner	Current Owner	5608 N PENINSULA WAY	MCFARLAND, WI 53558
JEFFREY M MCMANAMY	ERIN L SUNDELL	5616 N PENINSULA WAY	MCFARLAND, WI 53558
ARCAND LIVING TR		5632 N PENINSULA WAY	MCFARLAND, WI 53558
LYLE WEBER	DAWN WEBER	5640 N PENINSULA WAY	MCFARLAND, WI 53558
JAMES A WOLLACK	JODI E WOLLACK	5648 N PENINSULA WAY	MCFARLAND, WI 53558
ANNE M MILLEN		5664 N PENINSULA WAY	MCFARLAND, WI 53558
MATTHEW J MARVER	AMY L MARVER	5672 N PENINSULA WAY	MCFARLAND, WI 53558
MATTHEW J BOTTORFF	REBECCA G BOTTORFF	5680 N PENINSULA WAY	MCFARLAND, WI 53558
SAMANTHA CHERNEY		5688 N PENINSULA WAY	MCFARLAND, WI 53558
WATERFORD APARTMENTS LLC		STE 200 230 OHIO ST	OSHKOSH, WI 54902
MCFARLAND, VILLAGE OF	 	PO BOX 110	MCFARLAND, WI 53558
MCFARLAND, VILLAGE OF	 	PO BOX 110	MCFARLAND, WI 53558
MCFARLAND, VILLAGE OF	+ + + + + + + + + + + + + + + + + + + +	PO BOX 110	MCFARLAND, WI 53558
MCFARLAND, VILLAGE OF	+ + + + + + + + + + + + + + + + + + + +	PO BOX 110	MCFARLAND, WI 53558
JOSEPH J NELSON	+ + + + + + + + + + + + + + + + + + + +	5503 PRAIRIE PLACE DR	MCFARLAND, WI 53558
ZACHARY LAMBE	LAURA LAMBE	5507 PRAIRIE PLACE DR	MCFARLAND, WI 53558
CATALINA HESHUSIUS	LAGINA LAMBE	5509 PRAIRIE PLACE DR	MCFARLAND, WI 53558
NICHOLAS P MCCORMICK	+ + + + + + + + + + + + + + + + + + + +	5511 PRAIRIE PLACE DR	MCFARLAND, WI 53558
ANDREA M SCHMIDT	+ + + - +		
	+ + +	5513 PRAIRIE PLACE DR	MCFARLAND, WI 53558
JARED J REUTER	+ + +	5515 PRAIRIE PLACE DR	MCFARLAND, WI 53558
APRIL SUMINSKI	+ + + -	5519 PRAIRIE PLACE DR	MCFARLAND, WI 53558
KEENEN DEER	+	5520 PRAIRIE PLACE DR	MCFARLAND, WI 53558
NICHOLAS GRASSO	+ + + + + + + + + + + + + + + + + + + +	5521 PRAIRIE PLACE DR	MCFARLAND, WI 53558
Current Owner	+ + + - +	5522 PRAIRIE PLACE DR	MCFARLAND, WI 53558
ALEXANDER KARIUS	+	5525 PRAIRIE PLACE DR	MCFARLAND, WI 53558
ERIC BAGLEY		5528 PRAIRIE PLACE DR	MCFARLAND, WI 53558
HEATHER A BLACKMORE	1	5530 PRAIRIE PLACE DR	MCFARLAND, WI 53558
MICHAEL ANTHONY REMEC	DENISE ERIN REMEC	5531 PRAIRIE PLACE DR	MCFARLAND, WI 53558
BERKLEY K SPENCER	1	5532 PRAIRIE PLACE DR	MCFARLAND, WI 53558
ANDREA ANN PRILL ISENBARGER		5535 PRAIRIE PLACE DR	MCFARLAND, WI 53558
THOMAS W BAILEY	LORETTA T BAILEY	3510 COUNTY HIGHWAY MN	MCFARLAND, WI 53558
VENNEVOLL INC		400 N MORRIS ST	STOUGHTON, WI 53589
AMERICAN TRANSMISSION COM	IPANY LLC	PO BOX 47	WAUKESHA, WI 53187
RAYMOND B GRANEY	ANA M GRANEY	5502 HOLSCHER RD	MCFARLAND, WI 53558
DENISE TERRIAN		420 CONCORD DR	OREGON, WI 53575
JANELSINS REV LIVING TR, KARLI	S & AMY	5509 CHESTNUT LN	MCFARLAND, WI 53558
CHRISTOPHER M ST CLAIR	ISABELL ST CLAIR	5602 HOLSCHER RD	MCFARLAND, WI 53558

TERRENCE E MEYER	LINDA M MEYER	17 LACRESCENTA CIR	MADISON, WI 53716
JOHN STEPHEN MILLER	LUCY J WALL	5610 HOLSCHER RD	, and the second
			MCFARLAND, WI 53558
CHARLES A HAEFFNER	SUSAN J HAEFFNER	5613 CHESTNUT LN	MCFARLAND, WI 53558
BRIAN D RODECK	RENEE L RODECK	5611 CHESTNUT LN	MCFARLAND, WI 53558
PAUL FANKHAUSER	SHARON FANKHAUSER	5609 CHESTNUT LN	MCFARLAND, WI 53558
JANELSINS REV LIVING TR, KARLIS		5509 CHESTNUT LN	MCFARLAND, WI 53558
MICHAEL ANTHONY BUHALOG	DIANE J BUHALOG	5507 CHESTNUT LN	MCFARLAND, WI 53558
KENNEDY TR, PATRICK A		5505 CHESTNUT LN	MCFARLAND, WI 53558
JOHN C STOCKS	CONSTANCE L HUTCHISON	5608 CHESTNUT LN	MCFARLAND, WI 53558
JUDITH R CRICHTON		5602 CHESTNUT LN	MCFARLAND, WI 53558
DOUGLAS B FENDRY	MARY M FENDRY	5504 CHESTNUT LN	MCFARLAND, WI 53558
CHRISTOPHER YANNA	JOANNA YANNA	5902 CURTIS ST	MCFARLAND, WI 53558
Current Owner		5904 CURTIS ST	MCFARLAND, WI 53558
MCFARLAND, VILLAGE OF		5915 MILWAUKEE ST	MCFARLAND, WI 53558
MCFARLAND, VILLAGE OF		5915 MILWAUKEE ST	MCFARLAND, WI 53558
RICKY L EDGERTON	DANIELLE L EDGERTON	5712 CURTIS ST	MCFARLAND, WI 53558
NANCY J WEHINGER		5808 CURTIS ST	MCFARLAND, WI 53558
JOHN D KOEPSEL	TERESA A KOEPSEL	5507 CARDINAL DR	MCFARLAND, WI 53558
HARLAN LLC		5002 IRONWOOD DR	MADISON, WI 53716
CHARLEY THOMAS MATHES SHIL	LAMANDA E SHILLING	5605 CARDINAL DR	MCFARLAND, WI 53558
Current Owner	Current Owner	5607 CARDINAL LN	MCFARLAND, WI 53558
Current Owner		PO BOX 74	OREGON, WI 53575
TARA LEIGH PENA		UNIT 2 5711 SAUK LN	MCFARLAND, WI 53558
MARIE A SIEBERT		5710 SAUK LN	MCFARLAND, WI 53558
DAVID W SIEBERT	JULIE M SIEBERT	5712 SAUK LN	MCFARLAND, WI 53558
Current Owner	Current Owner	2432 COUNTY HIGHWAY AB	MCFARLAND, WI 53558
Current Owner	Current Owner	2432 COUNTY HIGHWAY AB	MCFARLAND, WI 53558
BARBARA J WIDEN		5606 CARDINAL DR	MCFARLAND, WI 53558
MARSHALL SCHLICHTING		5602 CARDINAL DR	MCFARLAND, WI 53558
DEAN CARLSON		2592 CEDAR LN	OXFORD, NC 27565
CYPHER LIVING TR		5512 CARDINAL DR	MCFARLAND, WI 53558
Current Owner	 	5511 GLENWAY ST	MCFARLAND, WI 53558
NATHAN N WEYENBERG	CAITLIN WEYENBERG	5513 GLENWAY ST	MCFARLAND, WI 53558
MCFARLAND, VILLAGE OF	CATTEIN WETENBERG	MILWAUKEE ST	MCFARLAND, WI 53558
JOHN M GRADEL	COURTNEY M GRADEL	5848 HOLSCHER RD	MCFARLAND, WI 53558
JTG LEGACY LLC	COOKTIVET WI GRADEE	PO BOX 2	MCFARLAND, WI 53558
SCHULER LIVING TR, CAROL D	+ + +	5872 HOLSCHER RD	MCFARLAND, WI 53558
	BROOKE LUEDTKE		
JACK LUEDTKE	BROOKE LUEDIKE	5890 HOLSCHER RD	MCFARLAND, WI 53558
ROBERT L ANDERSON	FEND	5800 HOLSCHER RD	MCFARLAND, WI 53558
GARGANO REV LIVING TR, KATHL		4606 VERONA RD	MADISON, WI 53711
KATHLEEN A EVERT	JILL C JAMBURA	5830 HOLSCHER RD	MCFARLAND, WI 53558
RONALD L ALLEN	COLLEEN J ALLEN	5704 RUNNING DEER TRL	MCFARLAND, WI 53558
Current Owner	Current Owner	5703 RUNNING DEER TRL	MCFARLAND, WI 53558
JOHN F UJKE	KIM M UJKE	5709 RUNNING DEER TRL	MCFARLAND, WI 53558
LIVE THE GOLDEN RULE REV LIVII	NG TR	5801 RUNNING DEER TRL	MCFARLAND, WI 53558
GOLDEN SNITCH TR		5930 OSBORN DR	MCFARLAND, WI 53558
DAVID L SCHULTZ	ELIZABETH A SCHULTZ	5904 PRAIRIE WOOD DR	MCFARLAND, WI 53558
SKYLER R RUSCH	JENNIFER A RUSCH	5928 PRAIRIE WOOD DR	MCFARLAND, WI 53558
Current Owner	Current Owner	5940 PRAIRIE WOOD DR	MCFARLAND, WI 53558
HANSON LIVING TR		5952 PRAIRIE WOOD DR	MCFARLAND, WI 53558
MCFARLAND, VILLAGE OF		PO BOX 110	MCFARLAND, WI 53558
CHRISTIAN THOMAS PLATA	AUDRA CLAIRE COHEN-PLATA	5885 HOLSCHER RD	MCFARLAND, WI 53558
LUANNE M LAUFENBERG		5873 HOLSCHER RD	MCFARLAND, WI 53558
KIMBERLY RABAS		5849 HOLSCHER RD	MCFARLAND, WI 53558
HARIED LIVING TR		5855 HOLSCHER RD	MCFARLAND, WI 53558
TONI K HUTTER		5867 HOLSCHER RD	MCFARLAND, WI 53558

MICHAEL ACRISTIAN MARTHA A CHRISTIAN S000 OSBORN DR MCFARLAND, WI 53558 REWEY IRREV TR, DICK L & ELIZABETH A S761 HOLSCHER RD MCFARLAND, WI 53558 REWEY IRREV TR, DICK L & ELIZABETH A S712 PRAIRIE STONE DR MCFARLAND, WI 53558 DEDERICH REV LIVING TR, CRAIG & VALERIE S005 GRANITE WAY MCFARLAND, WI 53558 DEDERICH REV LIVING TR, CRAIG & VALERIE S005 GRANITE WAY MCFARLAND, WI 53558 CUPPER OWNER S702 PRAIRIE STONE DR MCFARLAND, WI 53558 MCFARLAND, WI 53558 SATERLE CLAIR STEPHEN SHARKEY S001 GRANITE WAY MCFARLAND, WI 53558 SLATTERY TR, RICHARD & LORI MCFARLAND, WI 53558 SLATTERY TR, RICHARD & LORI MCCARTHY FAMILY TR S722 PRAIRIE STONE DR MCFARLAND, WI 53558 MCCARTHY FAMILY TR S732 PRAIRIE STONE DR MCFARLAND, WI 53558 SATTERLEE LIVING TR, LARRY J & LA DON P S736 PRAIRIE STONE DR MCFARLAND, WI 53558 SATTERLEE LIVING TR, LARRY J & LA DON P S736 PRAIRIE STONE DR MCFARLAND, WI 53558 SATTERLEE LIVING TR, LARRY J & LA DON P S736 PRAIRIE STONE DR MCFARLAND, WI 53558 AMES ALT CRAIG TR, LARRY J & LA DON P S736 PRAIRIE STONE DR MCFARLAND, WI 53558 THEODOBE E CRABB BARBARA B CRABB S749 PRAIRIE STONE DR MCFARLAND, WI 53558 MCFARLAND,	THOMAS B GANNON		2860 COUNTY HIGHWAY AB	MCFARLAND, WI 53558
KEVINI JWEIS \$761 HOISCHER RD		MARTHA A CHRISTIAN		
REWEY IRREY TR, DICK LE, ELIZABETH A 5712 PRAIRIE STONE DR MCFARLAND, WI 53558 DEDERICH REV LIVING TR, CRAIG & VALERIE 5905 GRANITE WAY MCFARLAND, WI 53558 WILLIAM L COGGER DAWN R COGGER 5921 GRANITE WAY MCFARLAND, WI 53558 MCFARLAND, WI 53558 SARTERY TR, RICHARD & LORI MCFARLAND, WI 53558 SARTERY TR, RICHARD & LORI MCFARLAND, WI 53558 SLATTERY TR, RICHARD & LORI MCCARTHY FARMILY TR 5722 PRAIRIE STONE DR MCFARLAND, WI 53558 MCCARTHY GRANITY R 5732 PRAIRIE STONE DR MCFARLAND, WI 53558 MCFARLAND, WI 53558 SATTERLEE LIVING TR, LARRY J. & LA DONF STEVEN L LANDPHIER LAURAN J LANDPHIER ALAURAN J LANDPHIER FOR PRAIRIE STONE DR MCFARLAND, WI 53558 MCFARLAND, WI 53558 TREVEN L LANDPHIER ALAURAN J LANDPHIER FOR PRAIRIE STONE DR MCFARLAND, WI 53558 ARE STEVEN L LANDPHIER ALAURAN J LANDPHIER FOR PRAIRIE STONE DR MCFARLAND, WI 53558 MCFARLAND, WI 53558 THEODORE E CRABB BARBARA B CRABB BARBARA B CRABB BARBARA B CRABB BARBARA B LABBARA B LA		W/WWW.		,
DEDERICH REV LIVING TR, CRAIG & VALERIE		ABETH A		
WILLIAM L COGGER				
S937 GRANITE WAY				,
SABELL ST CLAIR		DATE OF THE PROPERTY OF THE PR		· · · · · · · · · · · · · · · · · · ·
SLATTERY TR, RICHARD & LORI		STEPHEN SHARKEY		
S732 PRAIRIE STONE OR		STEITHEIT STITUTE		<u>'</u>
PETER D FOY	·			· · · · · · · · · · · · · · · · · · ·
SATTERLEE LIVING TR, LARRY J & LA DON F S752 PRAIRIE STONE DR MCFARLAND, WI 53558 STEVEN LIANDPHIER LAURNA J LANDPHIER S760 PRAIRIE STONE DR MCFARLAND, WI 53558 AMES C MCKAY S767 PRAIRIE STONE DR MCFARLAND, WI 53558 JAMES C MCKAY S767 PRAIRIE STONE DR MCFARLAND, WI 53558 JAMES C MCKAY S767 PRAIRIE STONE DR MCFARLAND, WI 53558 HTHEODORE E CRABB BARBARA B CRABB 449 WILD INDIGO LN MADISON, WI 53517 MCFARLAND, WI 53558 MCFARLAND, WI 53558 BEVERLY I KUCKER S784 PRAIRIE STONE DR MCFARLAND, WI 53558 BEVERLY I KUCKER S788 PRAIRIE STONE DR MCFARLAND, WI 53558 BEVERLY I KUCKER S788 PRAIRIE STONE DR MCFARLAND, WI 53558 BEVERLY I KUCKER S788 PRAIRIE STONE DR MCFARLAND, WI 53558 GEORGIA D REGNER S797 CRANITE WAY MCFARLAND, WI 53558 GEORGIA D REGNER S977 GRANITE WAY MCFARLAND, WI 53558 DAVID WENDT TANA WENDT S975 PRAIRIE WOOD DR MCFARLAND, WI 53558 DAVID WENDT TANA WENDT S975 PRAIRIE WOOD DR MCFARLAND, WI 53558 WALKER IRREV TR S927 HOLSCHER RD MADISON, WI 53713 VH ROSEWOOD FIELDS LLC G801 SOUTH TOWNE DR MADISON, WI 53713 VH ROSEWOOD FIELDS LLC G801 SOUTH TOWNE DR MADISON, WI 53713 VH ROSEWOOD FIELDS LLC G801 SOUTH TOWNE DR MADISON, WI 53713 VH ROSEWOOD FIELDS LLC G801 SOUTH TOWNE DR MADISON, WI 53713 VH ROSEWOOD FIELDS LLC G801 SOUTH TOWNE DR MADISON, WI 53713 VH ROSEWOOD FIELDS LLC G801 SOUTH TOWNE DR MADISON, WI 53713 VH ROSEWOOD FIELDS LLC G801 SOUTH TOWNE DR MADISON, WI 53713 VH ROSEWOOD FIELDS LLC G801 SOUTH TOWNE DR MADISON, WI 53713 VH ROSEWOOD FIELDS LLC G801 SOUTH TOWNE DR MADISON, WI 53713 VH ROSEWOOD FIELDS LLC G801 SOUTH TOWNE DR MADISON, WI 53713 VH ROSEWOOD FIELDS LLC G801 SOUTH TOWNE DR MADISON, WI 53713 VH ROSEWOOD FIELDS LLC G801 SOUTH TOWNE DR MADISON, WI 53713 VH ROSEWOOD FIELDS LLC G801 SOUTH TOWNE DR MADISON, WI 53713 VH ROSEWOOD FIELDS LLC G801 SOUTH TOWNE DR MADISON, WI 53713 VH ROSEWOOD FIELDS LLC G801 SOUTH TOWNE		KAREN J FOY		
STEVEN LANDPHIER				
CARDI NIELSEN ROBERT NIELSEN \$761 PRAIRIE STONE DR MCFARLAND, WI \$3558 JAMES C MCKAY \$767 PRARIE STONE DR MCFARLAND, WI \$3558 HEDDORE E CRABB BARBARA B CRABB 449 WILD INDIGO IN MADISON, WI \$33717 ENTWISTLE SURWVORS TR, SUSAN D PO BOX 187 MCFARLAND, WI \$3558 BEVERLY J KUCKER \$784 PRAIRIE STONE DR MCFARLAND, WI \$3558 JAMES S ALT BARBARA E ALT \$788 PRAIRIE STONE DR MCFARLAND, WI \$3558 JAMES S ALT BARBARA E ALT \$789 PRAIRIE STONE DR MCFARLAND, WI \$3558 CRUMBAUGH LIVING TR, CAROL JEAN \$7972 PRAIRIE STONE DR MCFARLAND, WI \$3558 CRUMBAUGH LIVING TR, CAROL JEAN \$7972 PRAIRIE STONE DR MCFARLAND, WI \$3558 CURRENT OWNER \$977 GRANITE WAY MCFARLAND, WI \$3558 CURRENT OWNER \$9877 PRAIRIE WOOD DR MCFARLAND, WI \$3558 DAVID WENDT TANA WENDT \$975 PRAIRIE WOOD DR MCFARLAND, WI \$3558 VH ROSEWOOD FIELDS LLC 6801 SOUTH TOWNE DR MADISON, WI \$3713 VH ROSEWOOD FIELDS LLC 6801 SOUTH TOWNE DR MADISON, WI \$3713 VH ROSEWOOD FIELDS LLC 6801 SOUTH TOWNE DR <td>· · · · · · · · · · · · · · · · · · ·</td> <td></td> <td></td> <td></td>	· · · · · · · · · · · · · · · · · · ·			
JAMES C MCKAY				
THEODORE E CRABB				
ENTWISTLE SURVIVORS TR, SUSAN D		BARBARA B CRABB		
S784 PRAIRIE STONE DR		AN D		
JAMES S ALT BARBARA E ALT 5788 PRAIRIE STONE DR MCFARLAND, WI 53558	BEVERLY J KUCKER	1 1	5784 PRAIRIE STONE DR	
S792 PRAIRIE STONE DR		BARBARA E ALT		,
SP77 GRANITE WAY				
CUrrent Owner Current Owner 5987 PRAIRIE WOOD DR MCFARLAND, WI 53558 DAVID WENDT TANA WENDT 5975 PRAIRIE WOOD DR MCFARLAND, WI 53558 WALKER IRREV TR 5927 HOLSCHER RD MCFARLAND, WI 53558 VH ROSEWOOD FIELDS LLC 6801 SOUTH TOWNE DR MADISON, WI 53713 VH ROSEWOOD FIELDS LLC 6801 SOUTH TOWNE DR MADISON, WI 53713 VH ROSEWOOD FIELDS LLC 6801 SOUTH TOWNE DR MADISON, WI 53713 VH ROSEWOOD FIELDS LLC 6801 SOUTH TOWNE DR MADISON, WI 53713 VH ROSEWOOD FIELDS LLC 6801 SOUTH TOWNE DR MADISON, WI 53713 VH ROSEWOOD FIELDS LLC 6801 SOUTH TOWNE DR MADISON, WI 53713 VH ROSEWOOD FIELDS LLC 6801 SOUTH TOWNE DR MADISON, WI 53713 VH ROSEWOOD FIELDS LLC 6801 SOUTH TOWNE DR MADISON, WI 53713 VH ROSEWOOD FIELDS LLC MEGAN STOFFEL 6306 TUSCOBIA TRL MCFARLAND, WI 53558 VH ROSEWOOD FIELDS LLC 6801 SOUTH TOWNE DR MADISON, WI 53713 VH ROSEWOOD FIELDS LLC 6801 SOUTH TOWNE DR MADISON, WI 53713 VH ROSEWOOD FIELDS LLC 6801 SOUTH TOWNE DR MADISON, WI 53713				
DAVID WENDT TANA WENDT 5975 PRAIRIE WOOD DR MCFARLAND, WI 53558 WALKER IRREV TR 5927 HOLSCHER RD MCFARLAND, WI 53558 VH ROSEWOOD FIELDS LLC 6801 SOUTH TOWNE DR MADISON, WI 53713 VH ROSEWOOD FIELDS LLC 6801 SOUTH TOWNE DR MADISON, WI 53713 VH ROSEWOOD FIELDS LLC 6801 SOUTH TOWNE DR MADISON, WI 53713 VH ROSEWOOD FIELDS LLC 6801 SOUTH TOWNE DR MADISON, WI 53713 VH ROSEWOOD FIELDS LLC 6801 SOUTH TOWNE DR MADISON, WI 53713 VH ROSEWOOD FIELDS LLC 6801 SOUTH TOWNE DR MADISON, WI 53713 VH ROSEWOOD FIELDS LLC 6801 SOUTH TOWNE DR MADISON, WI 53713 VH ROSEWOOD FIELDS LLC 6801 SOUTH TOWNE DR MADISON, WI 53713 VH ROSEWOOD FIELDS LLC MEGAN STOFFEL 6306 TUSCOBIA TRL MCFARLAND, WI 53558 MILES STOFFEL MEGAN STOFFEL 6306 TUSCOBIA TRL MCFARLAND, WI 53558 VH ROSEWOOD FIELDS LLC 6801 SOUTH TOWNE DR MADISON, WI 53713 VH ROSEWOOD FIELDS LLC 6801 SOUTH TOWNE DR MADISON, WI 53713 VH ROSEWOOD FIELDS LLC 6801 SOUTH TOWNE DR MADISON, WI 53713		Current Owner		,
WALKER IRREY TR 5927 HOLSCHER RD MCFARLAND, WI 53558 VH ROSEWOOD FIELDS LLC 6801 SOUTH TOWNE DR MADISON, WI 53713 VH ROSEWOOD FIELDS LLC 6801 SOUTH TOWNE DR MADISON, WI 53713 VH ROSEWOOD FIELDS LLC 6801 SOUTH TOWNE DR MADISON, WI 53713 VH ROSEWOOD FIELDS LLC 6801 SOUTH TOWNE DR MADISON, WI 53713 VH ROSEWOOD FIELDS LLC 6801 SOUTH TOWNE DR MADISON, WI 53713 VH ROSEWOOD FIELDS LLC 6801 SOUTH TOWNE DR MADISON, WI 53713 VH ROSEWOOD FIELDS LLC 6801 SOUTH TOWNE DR MADISON, WI 53713 VH ROSEWOOD FIELDS LLC 6801 SOUTH TOWNE DR MADISON, WI 53713 WH ROSEWOOD FIELDS LLC 6306 TUSCOBIA TRL MCFARLAND, WI 53558 GREGORY B BAUGH DANA L BAUGH 6300 TUSCOBIA TRL MCFARLAND, WI 53713 VH ROSEWOOD FIELDS LLC 6801 SOUTH TOWNE DR MADISON, WI 53713 VH ROSEWOOD FIELDS LLC 6801 SOUTH TOWNE DR MADISON, WI 53713 VH ROSEWOOD FIELDS LLC 6801 SOUTH TOWNE DR MADISON, WI 53713 VH ROSEWOOD FIELDS LLC 6801 SOUTH TOWNE DR MADISON, WI 53713 VH ROSEWOOD FIELDS LLC 842	DAVID WENDT			· · · · · · · · · · · · · · · · · · ·
VH ROSEWOOD FIELDS LLC 6801 SOUTH TOWNE DR MADISON, WI 53713 VH ROSEWOOD FIELDS LLC 6801 SOUTH TOWNE DR MADISON, WI 53713 VH ROSEWOOD FIELDS LLC 6801 SOUTH TOWNE DR MADISON, WI 53713 VH ROSEWOOD FIELDS LLC 6801 SOUTH TOWNE DR MADISON, WI 53713 VH ROSEWOOD FIELDS LLC 6801 SOUTH TOWNE DR MADISON, WI 53713 VH ROSEWOOD FIELDS LLC 6801 SOUTH TOWNE DR MADISON, WI 53713 VH ROSEWOOD FIELDS LLC 6801 SOUTH TOWNE DR MADISON, WI 53713 MILES STOFFEL MEGAN STOFFEL 6306 TUSCOBIA TRL MCFARLAND, WI 53558 GREGORY B BAUGH DANA L BAUGH 6306 TUSCOBIA TRL MCFARLAND, WI 53558 VH ROSEWOOD FIELDS LLC 6801 SOUTH TOWNE DR MADISON, WI 53713 VH ROSEWOOD FIELDS LLC 6801 SOUTH TOWNE DR MADISON, WI 53713 VH ROSEWOOD FIELDS LLC 6801 SOUTH TOWNE DR MADISON, WI 53713 VH ROSEWOOD FIELDS LLC 6801 SOUTH TOWNE DR MADISON, WI 53713 VH ROSEWOOD FIELDS LLC 6801 SOUTH TOWNE DR MADISON, WI 53713 VH ROSEWOOD FIELDS LLC 842 FOX RUN CT OREGON, WI 53575 INVESTMENT 468 LLC<	-			
VH ROSEWOOD FIELDS LLC 6801 SOUTH TOWNE DR MADISON, WI 53713 VH ROSEWOOD FIELDS LLC 6801 SOUTH TOWNE DR MADISON, WI 53713 VH ROSEWOOD FIELDS LLC 6801 SOUTH TOWNE DR MADISON, WI 53713 VH ROSEWOOD FIELDS LLC 6801 SOUTH TOWNE DR MADISON, WI 53713 VH ROSEWOOD FIELDS LLC 6801 SOUTH TOWNE DR MADISON, WI 53713 DALE J NELSON AMY S NELSON 6312 TUSCOBIA TRL MCFARLAND, WI 53558 MILES STOFFEL MEGAN STOFFEL 6306 TUSCOBIA TRL MCFARLAND, WI 53558 GREGORY B BAUGH DANA L BAUGH 6300 TUSCOBIA TRL MCFARLAND, WI 53558 VH ROSEWOOD FIELDS LLC 6801 SOUTH TOWNE DR MADISON, WI 53713 VH ROSEWOOD FIELDS LLC 6801 SOUTH TOWNE DR MADISON, WI 53713 VH ROSEWOOD FIELDS LLC 6801 SOUTH TOWNE DR MADISON, WI 53713 VH ROSEWOOD FIELDS LLC 6801 SOUTH TOWNE DR MADISON, WI 53713 VH ROSEWOOD FIELDS LLC 6801 SOUTH TOWNE DR MADISON, WI 53713 VH ROSEWOOD FIELDS LLC 6801 SOUTH TOWNE DR MADISON, WI 53713 INVESTMENT 468 LLC 842 FOX RUN CT OREGON, WI 53575 IN		1 1		,
VH ROSEWOOD FIELDS LLC	VH ROSEWOOD FIELDS LLC	1 1		· · · · · · · · · · · · · · · · · · ·
VH ROSEWOOD FIELDS LLC 6801 SOUTH TOWNE DR MADISON, WI 53713 VH ROSEWOOD FIELDS LLC 6801 SOUTH TOWNE DR MADISON, WI 53713 VH ROSEWOOD FIELDS LLC 6801 SOUTH TOWNE DR MADISON, WI 53713 DALE J NELSON AMY S NELSON 6312 TUSCOBIA TRL MCFARLAND, WI 53558 MILES STOFFEL MEGAN STOFFEL 6306 TUSCOBIA TRL MCFARLAND, WI 53558 GREGORY B BAUGH DANA L BAUGH 6300 TUSCOBIA TRL MCFARLAND, WI 53558 VH ROSEWOOD FIELDS LLC 6801 SOUTH TOWNE DR MADISON, WI 53713 VH ROSEWOOD FIELDS LLC 6801 SOUTH TOWNE DR MADISON, WI 53713 VH ROSEWOOD FIELDS LLC 6801 SOUTH TOWNE DR MADISON, WI 53713 VH ROSEWOOD FIELDS LLC 6801 SOUTH TOWNE DR MADISON, WI 53713 INVESTMENT 468 LLC 842 FOX RUN CT OREGON, WI 53575 INVESTMENT 468 LLC 842 FOX RUN CT OREGON, WI 53575 VH ROSEWOOD FIELDS LLC 842 FOX RUN CT OREGON, WI 53575 VH ROSEWOOD FIELDS LLC 6801 SOUTH TOWNE DR MADISON, WI 533713 VHYESTMENT 468 LLC 842 FOX RUN CT OREGON, WI 53575 VH ROSEWOOD FIELDS LLC	VH ROSEWOOD FIELDS LLC		6801 SOUTH TOWNE DR	· · · · · · · · · · · · · · · · · · ·
VH ROSEWOOD FIELDS LLC 6801 SOUTH TOWNE DR MADISON, WI 53713 VH ROSEWOOD FIELDS LLC 6801 SOUTH TOWNE DR MADISON, WI 53713 DALE J NELSON AMY S NELSON 6312 TUSCOBIA TRL MCFARLAND, WI 53558 MILES STOFFEL MEGAN STOFFEL 6306 TUSCOBIA TRL MCFARLAND, WI 53558 GREGORY B BAUGH DANA L BAUGH 6300 TUSCOBIA TRL MCFARLAND, WI 53558 VH ROSEWOOD FIELDS LLC 6801 SOUTH TOWNE DR MADISON, WI 53713 VH ROSEWOOD FIELDS LLC 6801 SOUTH TOWNE DR MADISON, WI 53713 VH ROSEWOOD FIELDS LLC 6801 SOUTH TOWNE DR MADISON, WI 53713 VH ROSEWOOD FIELDS LLC 6801 SOUTH TOWNE DR MADISON, WI 53713 VH ROSEWOOD FIELDS LLC 6801 SOUTH TOWNE DR MADISON, WI 53713 INVESTMENT 468 LLC 842 FOX RUN CT OREGON, WI 53575 INVESTMENT 468 LLC 842 FOX RUN CT OREGON, WI 53575 VH ROSEWOOD FIELDS LLC 6801 SOUTH TOWNE DR MADISON, WI 53713 VH ROSEWOOD FIELDS LLC 6801 SOUTH TOWNE DR MADISON, WI 53713 VH ROSEWOOD FIELDS LLC 6801 SOUTH TOWNE DR MADISON, WI 53713 VH ROSEWOOD	VH ROSEWOOD FIELDS LLC		6801 SOUTH TOWNE DR	· · · · · · · · · · · · · · · · · · ·
DALE J NELSON AMY S NELSON G312 TUSCOBIA TRL MCFARLAND, WI 53558 MILES STOFFEL MEGAN STOFFEL MEGAN STOFFEL MEGAN STOFFEL G306 TUSCOBIA TRL MCFARLAND, WI 53558	VH ROSEWOOD FIELDS LLC		6801 SOUTH TOWNE DR	·
MILES STOFFEL MEGAN STOFFEL 6306 TUSCOBIA TRL MCFARLAND, WI 53558 GREGORY B BAUGH DANA L BAUGH 6300 TUSCOBIA TRL MCFARLAND, WI 53558 VH ROSEWOOD FIELDS LLC 6801 SOUTH TOWNE DR MADISON, WI 53713 VH ROSEWOOD FIELDS LLC 6801 SOUTH TOWNE DR MADISON, WI 53713 VH ROSEWOOD FIELDS LLC 6801 SOUTH TOWNE DR MADISON, WI 53713 VH ROSEWOOD FIELDS LLC 6801 SOUTH TOWNE DR MADISON, WI 53713 VH ROSEWOOD FIELDS LLC 6801 SOUTH TOWNE DR MADISON, WI 53713 INVESTMENT 468 LLC 7842 FOX RUN CT 7842 FOX RUN CT 7842 FOX RUN CT 8842	VH ROSEWOOD FIELDS LLC		6801 SOUTH TOWNE DR	MADISON, WI 53713
GREGORY B BAUGH DANA L BAUGH G300 TUSCOBIA TRL MCFARLAND, WI 53558 WH ROSEWOOD FIELDS LLC G801 SOUTH TOWNE DR MADISON, WI 53713 WH ROSEWOOD FIELDS LLC G801 SOUTH TOWNE DR MADISON, WI 53713 WH ROSEWOOD FIELDS LLC G801 SOUTH TOWNE DR MADISON, WI 53713 WH ROSEWOOD FIELDS LLC G801 SOUTH TOWNE DR MADISON, WI 53713 WH ROSEWOOD FIELDS LLC G801 SOUTH TOWNE DR MADISON, WI 53713 WH ROSEWOOD FIELDS LLC G801 SOUTH TOWNE DR MADISON, WI 53713 WH ROSEWOOD FIELDS LLC G801 SOUTH TOWNE DR MADISON, WI 53575 INVESTMENT 468 LLC G801 SOUTH TOWNE DR MADISON, WI 53575 WH ROSEWOOD FIELDS LLC G801 SOUTH TOWNE DR MADISON, WI 53713 WH ROSEWOOD FIELDS LLC G801 SOUTH TOWNE DR MADISON, WI 53713 WH ROSEWOOD FIELDS LLC G801 SOUTH TOWNE DR MADISON, WI 53713 WH ROSEWOOD FIELDS LLC G801 SOUTH TOWNE DR MADISON, WI 53713 WH ROSEWOOD FIELDS LLC G801 SOUTH TOWNE DR MADISON, WI 53713 WH ROSEWOOD FIELDS LLC G801 SOUTH TOWNE DR MADISON, WI 53713 WH ROSEWOOD FIELDS LLC G801 SOUTH TOWNE DR MADISON, WI 53713 WH ROSEWOOD FIELDS LLC G801 SOUTH TOWNE DR MADISON, WI 53713 WH ROSEWOOD FIELDS LLC G801 SOUTH TOWNE DR MADISON, WI 53713 WH ROSEWOOD FIELDS LLC G801 SOUTH TOWNE DR MADISON, WI 53713 WH ROSEWOOD FIELDS LLC G801 SOUTH TOWNE DR MADISON, WI 53713 WH ROSEWOOD FIELDS LLC G801 SOUTH TOWNE DR MADISON, WI 53713 WH ROSEWOOD FIELDS LLC G801 SOUTH TOWNE DR MADISON, WI 53713 WH ROSEWOOD FIELDS LLC G801 SOUTH TOWNE DR MADISON, WI 53713 WH ROSEWOOD FIELDS LLC G801 SOUTH TOWNE DR MADISON, WI 53713 WH ROSEWOOD FIELDS LLC G801 SOUTH TOWNE DR MADISON, WI 53755 WH ROSEWOOD FIELDS LLC G801 SOUTH TOWNE DR MADISON, WI 53755 WH ROSEWOOD FIELDS LLC G801 SOUTH TOWNE DR MADISON, WI 53755 WH ROSEWOOD FIELDS LLC G801 SOUTH TOWNE DR MADISON, WI 53755 WH ROSEWOOD FIELDS LLC G801 SOUTH TOWNE DR MADISON, WI 53755 WH ROSEWOOD FIELDS LLC G801 SOUTH TOWNE DR MADISON, WI 53755 WH ROSEWOOD FIELDS LLC G801 SOUTH TOWNE DR MADISON, WI 53755 WH ROSEWOOD FIELDS LLC G801 SOUTH TOWNE DR MADISON, WI 53	DALE J NELSON	AMY S NELSON	6312 TUSCOBIA TRL	MCFARLAND, WI 53558
VH ROSEWOOD FIELDS LLC 6801 SOUTH TOWNE DR MADISON, WI 53713 VH ROSEWOOD FIELDS LLC 6801 SOUTH TOWNE DR MADISON, WI 53713 VH ROSEWOOD FIELDS LLC 6801 SOUTH TOWNE DR MADISON, WI 53713 VH ROSEWOOD FIELDS LLC 6801 SOUTH TOWNE DR MADISON, WI 53713 INVESTMENT 468 LLC 842 FOX RUN CT OREGON, WI 53575 INVESTMENT 468 LLC 842 FOX RUN CT OREGON, WI 53575 INVESTMENT 468 LLC 842 FOX RUN CT OREGON, WI 53575 VH ROSEWOOD FIELDS LLC 842 FOX RUN CT OREGON, WI 53575 VH ROSEWOOD FIELDS LLC 6801 SOUTH TOWNE DR MADISON, WI 53713 VH ROSEWOOD FIELDS LLC 6801 SOUTH TOWNE DR MADISON, WI 53713 VH ROSEWOOD FIELDS LLC 6801 SOUTH TOWNE DR MADISON, WI 53713 VH ROSEWOOD FIELDS LLC 6801 SOUTH TOWNE DR MADISON, WI 53713 VH ROSEWOOD FIELDS LLC 6801 SOUTH TOWNE DR MADISON, WI 53713 VH ROSEWOOD FIELDS LLC 6801 SOUTH TOWNE DR MADISON, WI 53713 VH ROSEWOOD FIELDS LLC 6801 SOUTH TOWNE DR MADISON, WI 53713 VH ROSEWOOD FIELDS LLC 6801 SOUTH TOWNE DR MADISON, WI 53755	MILES STOFFEL	MEGAN STOFFEL	6306 TUSCOBIA TRL	MCFARLAND, WI 53558
VH ROSEWOOD FIELDS LLC 6801 SOUTH TOWNE DR MADISON, WI 53713 VH ROSEWOOD FIELDS LLC 6801 SOUTH TOWNE DR MADISON, WI 53713 VH ROSEWOOD FIELDS LLC 6801 SOUTH TOWNE DR MADISON, WI 53713 INVESTMENT 468 LLC 842 FOX RUN CT OREGON, WI 53575 INVESTMENT 468 LLC 842 FOX RUN CT OREGON, WI 53575 INVESTMENT 468 LLC 842 FOX RUN CT OREGON, WI 53575 VH ROSEWOOD FIELDS LLC 6801 SOUTH TOWNE DR MADISON, WI 53713 VH ROSEWOOD FIELDS LLC 6801 SOUTH TOWNE DR MADISON, WI 53713 VH ROSEWOOD FIELDS LLC 6801 SOUTH TOWNE DR MADISON, WI 53713 VH ROSEWOOD FIELDS LLC 6801 SOUTH TOWNE DR MADISON, WI 53713 INVESTMENT 468 LLC 842 FOX RUN CT OREGON, WI 53575 INVESTMENT 468 LLC 842 FOX RUN CT OREGON, WI 53575 INVESTMENT 468 LLC 842 FOX RUN CT OREGON, WI 53575 INVESTMENT 468 LLC 842 FOX RUN CT OREGON, WI 53575 INVESTMENT 468 LLC 842 FOX RUN CT OREGON, WI 53575 INVESTMENT 468 LLC 842 FOX RUN CT OREGON, WI 53575 INVESTMENT 468 LL	GREGORY B BAUGH	DANA L BAUGH	6300 TUSCOBIA TRL	MCFARLAND, WI 53558
VH ROSEWOOD FIELDS LLC 6801 SOUTH TOWNE DR MADISON, WI 53713 VH ROSEWOOD FIELDS LLC 842 FOX RUN CT OREGON, WI 53575 INVESTMENT 468 LLC 842 FOX RUN CT OREGON, WI 53575 INVESTMENT 468 LLC 842 FOX RUN CT OREGON, WI 53575 INVESTMENT 468 LLC 842 FOX RUN CT OREGON, WI 53575 VH ROSEWOOD FIELDS LLC 6801 SOUTH TOWNE DR MADISON, WI 53713 VH ROSEWOOD FIELDS LLC 6801 SOUTH TOWNE DR MADISON, WI 53713 VH ROSEWOOD FIELDS LLC 6801 SOUTH TOWNE DR MADISON, WI 53713 VH ROSEWOOD FIELDS LLC 6801 SOUTH TOWNE DR MADISON, WI 53713 VH ROSEWOOD FIELDS LLC 6801 SOUTH TOWNE DR MADISON, WI 53713 VH ROSEWOOD FIELDS LLC 6801 SOUTH TOWNE DR MADISON, WI 53713 VH ROSEWOOD FIELDS LLC 6801 SOUTH TOWNE DR MADISON, WI 53713 VH ROSEWOOD FIELDS LLC 6801 SOUTH TOWNE DR MADISON, WI 53713 VH ROSEWOOD FIELDS LLC 6801 SOUTH TOWNE DR MADISON, WI 53713 VH ROSEWOOD FIELDS LLC 6801 SOUTH TOWNE DR MADISON, WI 53713 VH ROSEWOOD FIELDS LLC 6801 SOUTH TOWNE DR MADISON, WI 53713	VH ROSEWOOD FIELDS LLC		6801 SOUTH TOWNE DR	MADISON, WI 53713
VH ROSEWOOD FIELDS LLC 6801 SOUTH TOWNE DR MADISON, WI 53713 INVESTMENT 468 LLC 842 FOX RUN CT OREGON, WI 53575 INVESTMENT 468 LLC 842 FOX RUN CT OREGON, WI 53575 INVESTMENT 468 LLC 842 FOX RUN CT OREGON, WI 53575 VH ROSEWOOD FIELDS LLC 6801 SOUTH TOWNE DR MADISON, WI 53713 VH ROSEWOOD FIELDS LLC 6801 SOUTH TOWNE DR MADISON, WI 53713 VH ROSEWOOD FIELDS LLC 6801 SOUTH TOWNE DR MADISON, WI 53713 VH ROSEWOOD FIELDS LLC 6801 SOUTH TOWNE DR MADISON, WI 53713 INVESTMENT 468 LLC 842 FOX RUN CT OREGON, WI 53575 INVESTMENT 468 LLC 842 FOX RUN CT OREGON, WI 53575 INVESTMENT 468 LLC 842 FOX RUN CT OREGON, WI 53575 INVESTMENT 468 LLC 842 FOX RUN CT OREGON, WI 53575 INVESTMENT 468 LLC 842 FOX RUN CT OREGON, WI 53575 INVESTMENT 468 LLC 842 FOX RUN CT OREGON, WI 53575 INVESTMENT 468 LLC 842 FOX RUN CT OREGON, WI 53575 INVESTMENT 468 LLC 842 FOX RUN CT OREGON, WI 53575 INVESTMENT 468 LLC 8	VH ROSEWOOD FIELDS LLC		6801 SOUTH TOWNE DR	MADISON, WI 53713
NVESTMENT 468 LLC	VH ROSEWOOD FIELDS LLC		6801 SOUTH TOWNE DR	MADISON, WI 53713
INVESTMENT 468 LLC	VH ROSEWOOD FIELDS LLC		6801 SOUTH TOWNE DR	MADISON, WI 53713
NVESTMENT 468 LLC	INVESTMENT 468 LLC		842 FOX RUN CT	OREGON, WI 53575
NVESTMENT 468 LLC	INVESTMENT 468 LLC		842 FOX RUN CT	OREGON, WI 53575
VH ROSEWOOD FIELDS LLC 6801 SOUTH TOWNE DR MADISON, WI 53713 VH ROSEWOOD FIELDS LLC 6801 SOUTH TOWNE DR MADISON, WI 53713 VH ROSEWOOD FIELDS LLC 6801 SOUTH TOWNE DR MADISON, WI 53713 INVESTMENT 468 LLC 842 FOX RUN CT OREGON, WI 53575 INVESTMENT 468 LLC 842 FOX RUN CT OREGON, WI 53575 INVESTMENT 468 LLC 842 FOX RUN CT OREGON, WI 53575 INVESTMENT 468 LLC 842 FOX RUN CT OREGON, WI 53575 INVESTMENT 468 LLC 842 FOX RUN CT OREGON, WI 53575 INVESTMENT 468 LLC 842 FOX RUN CT OREGON, WI 53575 INVESTMENT 468 LLC 842 FOX RUN CT OREGON, WI 53575 OCHARLES CHUNG 5930 VINTAGE BIRCH WAY MCFARLAND, WI 53558	INVESTMENT 468 LLC		842 FOX RUN CT	OREGON, WI 53575
VH ROSEWOOD FIELDS LLC 6801 SOUTH TOWNE DR MADISON, WI 53713 VH ROSEWOOD FIELDS LLC 6801 SOUTH TOWNE DR MADISON, WI 53713 INVESTMENT 468 LLC 842 FOX RUN CT OREGON, WI 53575 INVESTMENT 468 LLC 842 FOX RUN CT OREGON, WI 53575 INVESTMENT 468 LLC 842 FOX RUN CT OREGON, WI 53575 INVESTMENT 468 LLC 842 FOX RUN CT OREGON, WI 53575 INVESTMENT 468 LLC 842 FOX RUN CT OREGON, WI 53575 INVESTMENT 468 LLC 842 FOX RUN CT OREGON, WI 53575 CHARLES CHUNG 5930 VINTAGE BIRCH WAY MCFARLAND, WI 53558	INVESTMENT 468 LLC		842 FOX RUN CT	OREGON, WI 53575
VH ROSEWOOD FIELDS LLC 6801 SOUTH TOWNE DR MADISON, WI 53713 INVESTMENT 468 LLC 842 FOX RUN CT OREGON, WI 53575 INVESTMENT 468 LLC 842 FOX RUN CT OREGON, WI 53575 INVESTMENT 468 LLC 842 FOX RUN CT OREGON, WI 53575 INVESTMENT 468 LLC 842 FOX RUN CT OREGON, WI 53575 INVESTMENT 468 LLC 842 FOX RUN CT OREGON, WI 53575 INVESTMENT 468 LLC 842 FOX RUN CT OREGON, WI 53575 CHARLES CHUNG 5930 VINTAGE BIRCH WAY MCFARLAND, WI 53558	VH ROSEWOOD FIELDS LLC		6801 SOUTH TOWNE DR	MADISON, WI 53713
NVESTMENT 468 LLC	VH ROSEWOOD FIELDS LLC		6801 SOUTH TOWNE DR	MADISON, WI 53713
NVESTMENT 468 LLC	VH ROSEWOOD FIELDS LLC		6801 SOUTH TOWNE DR	MADISON, WI 53713
INVESTMENT 468 LLC 842 FOX RUN CT OREGON, WI 53575 INVESTMENT 468 LLC 842 FOX RUN CT OREGON, WI 53575 INVESTMENT 468 LLC 842 FOX RUN CT OREGON, WI 53575 INVESTMENT 468 LLC 842 FOX RUN CT OREGON, WI 53575 CHARLES CHUNG 5930 VINTAGE BIRCH WAY MCFARLAND, WI 53558	INVESTMENT 468 LLC		842 FOX RUN CT	OREGON, WI 53575
INVESTMENT 468 LLC 842 FOX RUN CT OREGON, WI 53575 INVESTMENT 468 LLC 842 FOX RUN CT OREGON, WI 53575 INVESTMENT 468 LLC 842 FOX RUN CT OREGON, WI 53575 CHARLES CHUNG 5930 VINTAGE BIRCH WAY MCFARLAND, WI 53558	INVESTMENT 468 LLC		842 FOX RUN CT	OREGON, WI 53575
INVESTMENT 468 LLC 842 FOX RUN CT OREGON, WI 53575 INVESTMENT 468 LLC 842 FOX RUN CT OREGON, WI 53575 CHARLES CHUNG 5930 VINTAGE BIRCH WAY MCFARLAND, WI 53558	INVESTMENT 468 LLC		842 FOX RUN CT	OREGON, WI 53575
INVESTMENT 468 LLC 842 FOX RUN CT OREGON, WI 53575 CHARLES CHUNG 5930 VINTAGE BIRCH WAY MCFARLAND, WI 53558	INVESTMENT 468 LLC		842 FOX RUN CT	OREGON, WI 53575
CHARLES CHUNG 5930 VINTAGE BIRCH WAY MCFARLAND, WI 53558	INVESTMENT 468 LLC		842 FOX RUN CT	OREGON, WI 53575
	INVESTMENT 468 LLC		842 FOX RUN CT	OREGON, WI 53575
VH ROSEWOOD FIELDS LLC 6801 SOUTH TOWNE DR MADISON, WI 53713	CHARLES CHUNG		5930 VINTAGE BIRCH WAY	MCFARLAND, WI 53558
	VH ROSEWOOD FIELDS LLC		6801 SOUTH TOWNE DR	MADISON, WI 53713





September 13, 2022

Mr. Grant Phillips President TowerKing

RE: Proposed 170' Monopole for McFarland, MN

Dear Mr. Phillips,

Upon receipt of order, we propose to design and supply the above-referenced monopole for a Basic Wind Speed of 107 mph without ice and 40 mph with 1.5" ice, Risk II, Structure Classification II, Exposure Category C, and Topographic Category 1, in accordance with the Telecommunications Industry Association Standard ANSI/TIA-222-H, "Structural Standard for Antenna-Supporting Structures and Antennas and Small Wind Turbine Support Structures".

When designed according to this standard, the wind pressures and steel strength capacities include several safety factors. Therefore, it is highly unlikely that the monopole will fail structurally in a wind event where the design wind speed is exceeded within the range of the built-in safety factors.

Should the wind speed increase beyond the capacity of the built-in safety factors, to the point of failure of one or more structural elements, the most likely location of the failure would be within the monopole shaft, above the base plate. Assuming that the wind pressure profile is similar to that used to design the monopole, the monopole will buckle at the location of the highest combined stress ratio within the monopole shaft. This is likely to result in the portion of the monopole above leaning over and remaining in a permanently deformed condition. *Please note that this letter only applies to the above-referenced monopole designed and manufactured by Sabre Industries.* This would effectively result in a fall radius less than or equal to 35 feet.

Sincerely,

Amy R. Herbst, P.E. Senior Design Engineer

PROFESSIONAL ENGINEER

I hereby certify that this plan, specification, or report was prepared by me or under my direct supervision and that I am a duly Licensed Professional Engineer under the Laws of the State of Minnesota.

Print Name AMY R. HERBST

Signature_

ate 4/13/P4 License #4486





Subject: FW: Notice - Dane County New Tower MLA Partner Towerking / McFarland

From: Derek McGrew <derek@cellusite.net> Sent: Tuesday, October 11, 2022 2:39 PM

To: >; @att.com>

Subject: Notice - Dane County New Tower MLA Partner Towerking / McFarland

Hello Kent, I have one more site in development in Dane County that I'm required to provide notice to you -

NOTICE

You are receiving this Notice per Dane County, Wisconsin Ordinance.

Please be aware that Towerking, an AT&T Wireless MLA partner has proposed a new tower at the following location. The tower has available heights of 150' and below. Please contact me should you have any interest in leasing this tower at this location.

This location is being used by our anchor tenant to cover the Eastern portion of McFarland Wisconsin and surrounding area.

Towerking would greatly appreciate your support for this application

43.0169 -89.2709 3486 County Highway MN, McFarland, WI 53558

Appreciate it!

Derek B. McGrew VP / CelluSite, LLC 103 Wilshire Court Noblesville, IN 46062 317-507-4541 derek@cellusite.net www.cellusite.net

1

Derek McGrew

Subject: FW: Notice - Dane County New Tower Towerking / T-Mobile / McFarland

From: Derek McGrew <derek@cellusite.net> Sent: Tuesday, October 11, 2022 2:35 PM

To: @T-Mobile.com>

Subject: Notice - Dane County New Tower Towerking / T-Mobile / McFarland

Good afternoon Mike, sending you the required notice per Dane County, WI.

NOTICE

You are receiving this Notice per Dane County, Wisconsin Ordinance.

Please be aware that Towerking has proposed a new tower at the following location. The tower has available heights of 150' and below. Please contact me should you have any interest in leasing this tower at this location.

This location is being used by our anchor tenant to cover the Eastern portion of McFarland Wisconsin and surrounding area. This anchor tenant is using the same towers as T-Mobile in the area, so it would seemingly make sense that this new tower would be placed well.

Towerking would greatly appreciate your support for this application

43.0169 -89.2709 3486 County Highway MN, McFarland, WI 53558

Appreciate it!

Derek B. McGrew VP / CelluSite, LLC 103 Wilshire Court Noblesville, IN 46062 317-507-4541 derek@cellusite.net www.cellusite.net

Derek McGrew

Subject: FW: Notice - Dane County New Tower Towerking / McFarland

From: Derek McGrew <derek@cellusite.net> Sent: Monday, October 17, 2022 1:58 PM

To: @uscellular.com>

Subject: Notice - Dane County New Tower Towerking / McFarland

Brandi,

NOTICE

You are receiving this Notice per Dane County, Wisconsin Ordinance.

Please be aware that Towerking, has proposed a new tower at the following location. The tower has available heights of 150' and below. Please contact me should you have any interest in leasing this tower at this location. Towerking is a carrier friendly tower company with reasonable lease rates, flexible lease language and FAST Speed to market!

This location is being used by our anchor tenant to cover the Eastern portion of McFarland Wisconsin to cover the population there and surrounding area.

Towerking would greatly appreciate your support for this application

43.0169 -89.2709 3486 County Highway MN, McFarland, WI 53558

Appreciate it!

Derek B. McGrew VP / CelluSite, LLC 103 Wilshire Court Noblesville, IN 46062 317-507-4541 derek@cellusite.net www.cellusite.net

Derek McGrew

Subject: FW: Notice - Dane County New Tower Towerking / McFarland

From: Derek McGrew <derek@cellusite.net> Sent: Tuesday, October 11, 2022 2:41 PM

To: < @verizonwireless.com> **Cc:** < @VerizonWireless.com>

Subject: Notice - Dane County New Tower Towerking / McFarland

Hello again Allen, I have one more site in development in Dane County that I'm required to provide notice to you -

NOTICE

You are receiving this Notice per Dane County, Wisconsin Ordinance.

Please be aware that Towerking, an AT&T Wireless MLA partner has proposed a new tower at the following location. The tower has available heights of 150' and below. Please contact me should you have any interest in leasing this tower at this location.

This location is being used by our anchor tenant to cover the Eastern portion of McFarland Wisconsin to cover the population there and surrounding area.

Towerking would greatly appreciate your support for this application

43.0169 -89.2709 3486 County Highway MN, McFarland, WI 53558

Appreciate it!

Derek B. McGrew VP / CelluSite, LLC 103 Wilshire Court Noblesville, IN 46062 317-507-4541 derek@cellusite.net www.cellusite.net

CUP 2583 Legal Description

Lot 1 of Certified Survey Map #12538, Section 2, Town 6 North, Range 10 East, Town of Dunn, Dane County, Wisconsin.